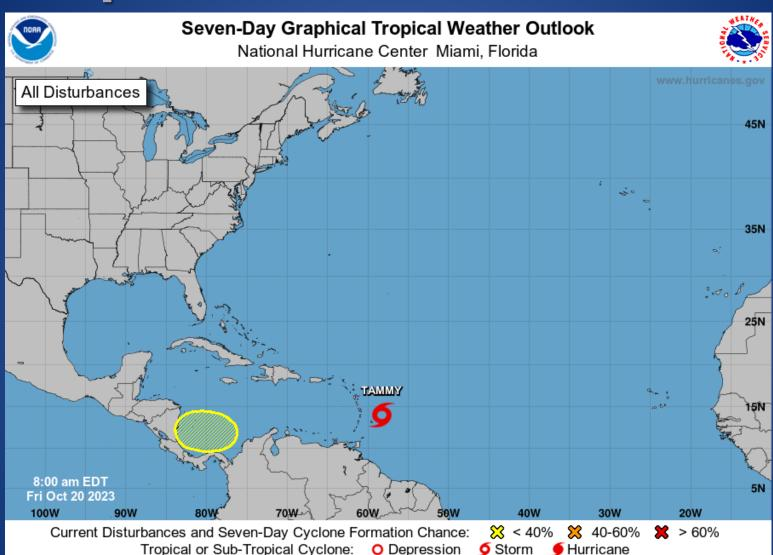
Texas Division of Emergency Management Texas State Operations Center



Friday, October 20th, 2023 As of 0900 CDT

Tropical Weather Awareness



Post-Tropical Cyclone or Remnants

Incidents Reported to the State Operations Center (last 24 hours)

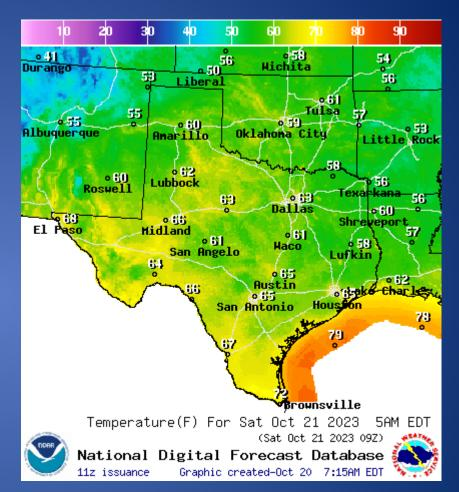
DATE	SUBJECT	LOCATION
10/19/23	Initial Report of a Road Closure	Atascosa County
10/19/23	Final Report of the Moore's Mill Road Fire	Bell County
10/19/23	Initial Report of a Communications Outage	Wilson County
	Final Report of a Road Closure	Atascosa County
10/19/23	Final Report of a Water Outage and a Boil Water Notice	Brewster County
10/19/23	Final Report of a Communications Outage	Wilson County
10/19/23	Initial Report of a Road Closure (IH-10) with Fuel Spill	El Paso County
10/19/23	Preliminary Earthquake Report (M3.0)	Culberson County
10/20/23	Initial Report of a Road Closure (US-83)	Dimmit County

Informational Products Distributed by the State Operations Center

DATE	SUBJECT	
10/19/23	NWS El Paso, TX/Santa Teresa, NM: Weather Hazards Outlook	
10/19/23	NWS Midland/Odessa: Multi-Day Rain Event	
10/19/23	FEMA Region 6 Daily Situational Awareness Report	
10/19/23	Silver Alert Activation - Kaufman CO SO - Stallworth	
10/19/23	Silver Alert Discontinuation - Kaufman County Sheriff's Office - Stallworth	
10/20/23	Daily NWS Threat Brief for Friday, October 20, 2023 for FEMA Region 6	

Weather Forecast

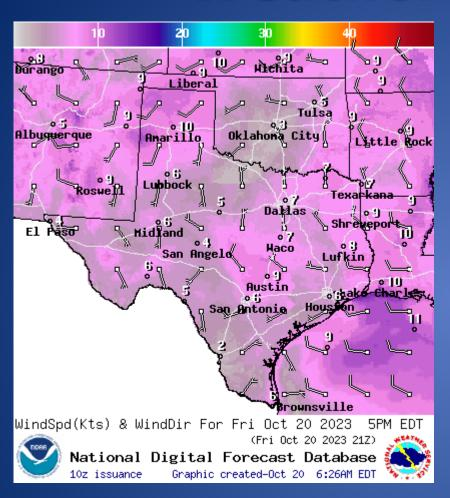


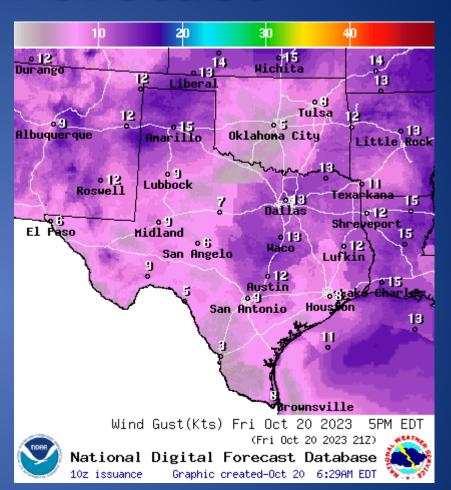


Highs

Lows

Weather Forecast

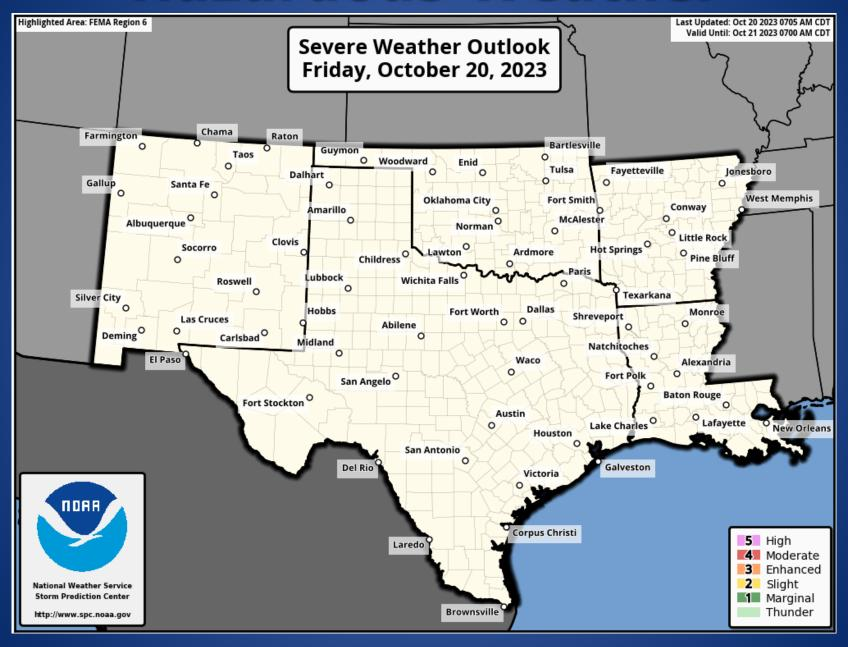





Wind Speeds

Gusts

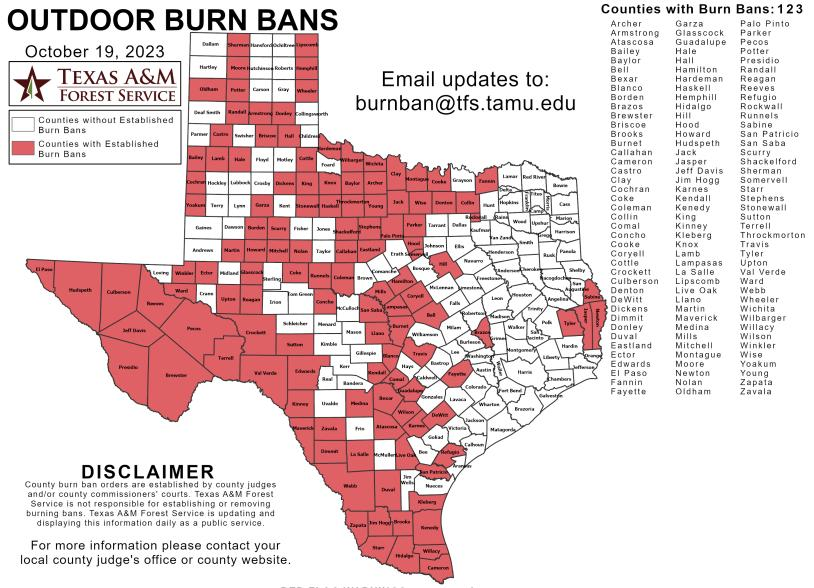
Hazardous Weather



Fire Danger Forecast

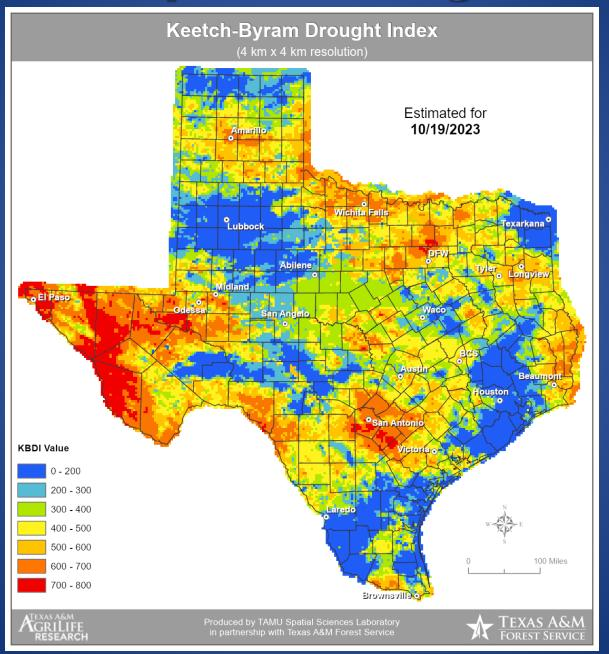


Burn Ban



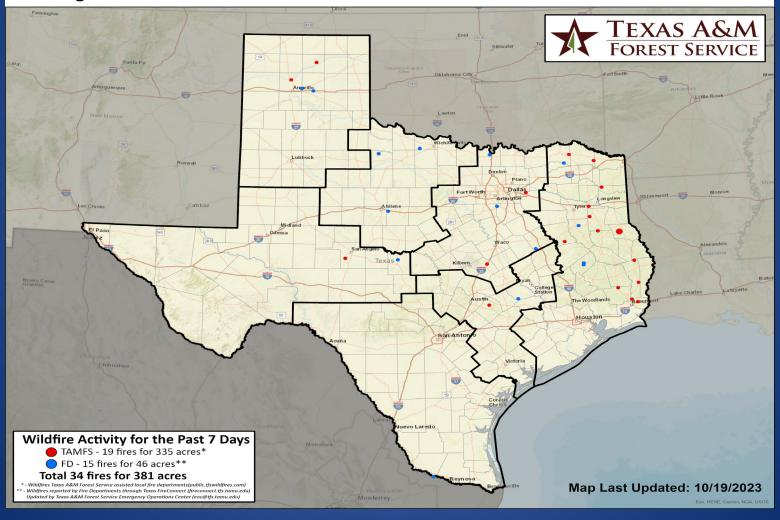
RED FLAG WARNINGS: www.weather.gov Additional map formats available at https://tfsweb.tamu.edu/Burnbans/

Keetch-Byram Drought Index



Fire Activity (*Last 24 Hours)

Report of 1,164 (+7) fires and 130,065 (+225) acres have been burned this year. There are 123 (-3) counties with burn bans. The Keetch–Byram Drought Index list contains 120 (+2) counties with an average over 400.



Fire Weather Warnings/Watches/Statements

DATE	WARNING TYPE	LOCATION
10/19/23	Fire Danger Statement	Jasper and Newton Counties
10/20/23	Fire Danger Statement	Jasper, Newton, Sabine, San Augustine, and Shelby Counties

Training

DATES		TITLE	COURSE	LOCATION
09/14/23	11/09/23	Community Emergency Response Team (CERT) Course	G-317	Richmond
09/07/23	10/28/23	Community Emergency Response Team (CERT) Course	G-317	Belton
10/16/23	10/20/23	Incident Command System (ICS) Curricula (Train-the-Trainer)	G-449	Arlington
10/19/23	10/20/23	Advanced Incident Command System, Command and General Staff	G/ICS-400	El Paso
10/19/23	10/20/23	Advanced Incident Command System, Command and General Staff	G/ICS-400	Dallas
10/19/23	10/20/23	Advanced Incident Command System, Command and General Staff	G/ICS-400	Houston
10/19/23	10/20/23	Advanced Incident Command System, Command and General Staff	G/ICS-400	Pharr

Statewide Significant Events

DA ⁻	TES	LOCATION	EVENT
09/29/23	10/22/23	Dallas	Texas State Fair
10/09/23	11/01/23	Round Top	Fall Antique Show
10/20/23	10/22/23	Austin	COTA - Formula 1 Race