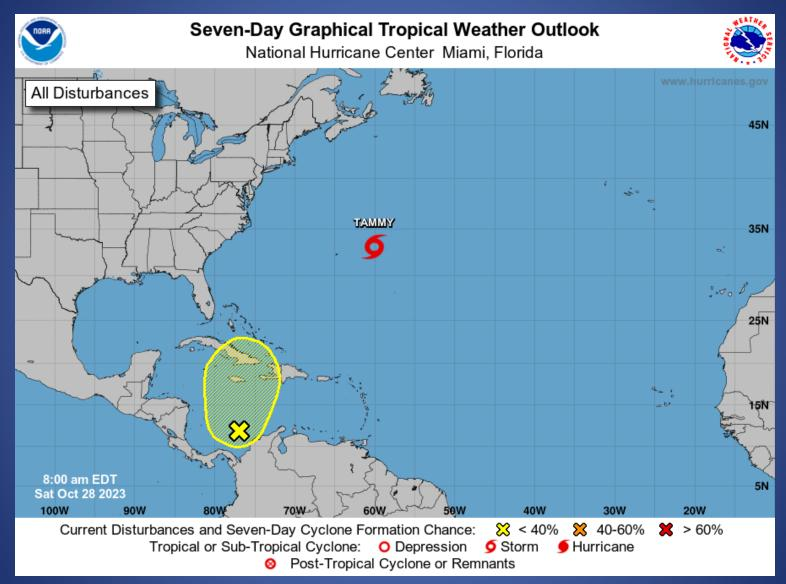
Texas Division of Emergency Management Texas State Operations Center

Situation Awareness Brief



Saturday, October 28th 2023 As of 0900 CDT

Tropical Weather Awareness



Incidents Reported to the State Operations Center (last 24 hours)

DATE	SUBJECT	LOCATION
10/27/23	Final Report of a Road Closure with HAZMAT	Denton County
10/27/23	Updated Report of an Evacuation	Reeves County
10/27/23	Initial Report of a Boil Water Notice	Coryell County
10/27/23	Initial Report of a Boil Water Notice	Anderson County
10/27/23	Final Report of a Water Outage	Coryell County
10/27/23	Initial Report of a Road Closure (SH-72) and Petroleum Spill	DeWitt County
10/28/23	Update Report of a Road Closure (SH-72) and Petroleum Spill	DeWitt County
10/28/23	Final Report of a Road Closure (SH-72) and Petroleum Spill	DeWitt County

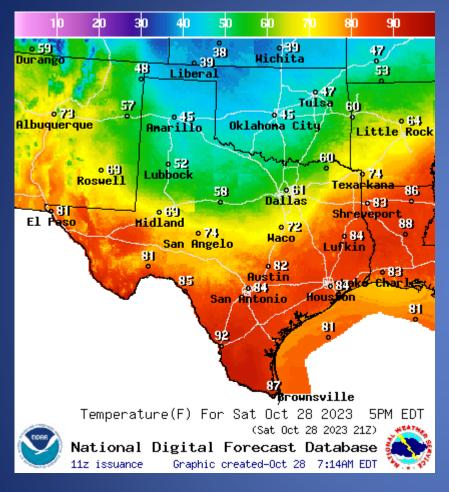
Informational Products Distributed by the State Operations Center

DATE	SUBJECT		
10/27/23	NWS Amarillo: Weather Briefing		
10/27/23	A Cold Front Will Serve as the Focus for Rainfall This Weekend		
10/27/23	Silver Alert Continuation - Jefferson County Sheriff's Office – Davis		
10/27/23	NWS Lake Charles, LA: Friday Football Forecast		
10/27/23	NWS Midland/Odessa: Cold Temperatures and Light Wintry Precipitation Sunday/Monday		
10/27/23	Silver Alert Discontinuation - Wylie Police Department - Miranda		
10/27/23	NWS Brownsville/Rio Grande Valley: First Major Cold Front Arrives Early Monday		
10/27/23	CLEAR Alert Discontinuation - Fort Bend County Sheriff's Office - Hodge		
10/27/23	Silver Alert Continuation - Jefferson County Sheriff's Office - Davis		
10/27/23	NWS Lake Charles, LA: Friday Football Forecast		
10/27/23	National Hurricane Center Tropical Weather Outlook 7:00PM CDT		
10/28/23	Silver Alert Activation - Brownsville Police Department – Nunez		
10/28/23	National Hurricane Center Tropical Weather Outlook 01:00AM CDT		
10/28/23	National Hurricane Center Tropical Weather Outlook 07:00 AM CDT		

Informational Products Distributed by the State Operations Center

DATE	SUBJECT	
10/28/23	Daily NWS Threat Brief for FEMA Region 6	

Weather Forecast

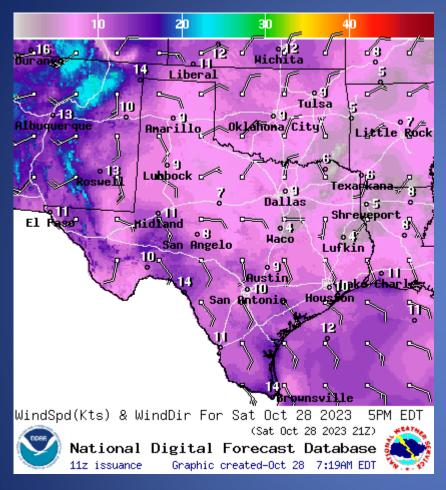


Highs





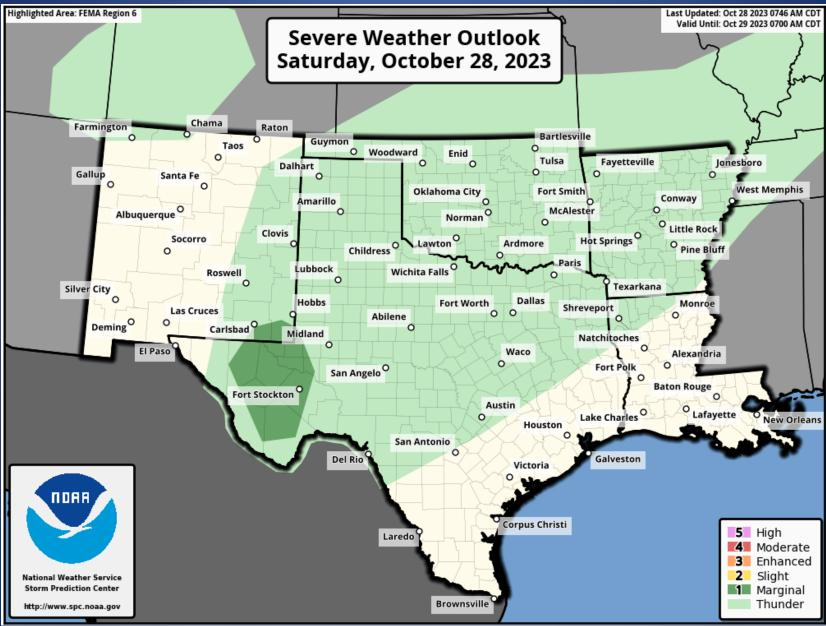
Weather Forecast



Wind Speeds









The Flood Watch has been extended for the same areas through Sunday morning. Previous heavy to isolated torrential rainfall in spots has led to antecedent soil conditions conducive for rapid run-off and flooding with any additional rounds of very heavy rainfall.



A few more rounds of widespread showers with embedded, isolated thunderstorms is expected through Sunday. Current soils across parts of the area are super-saturated, so any additional heavy to torrential rainfall would support minor flooding, with very localized instances of lifethreatening flash flooding. Rainfall will average 1 to 4 inches, with isolated higher amounts to 6"+ across areas within the warmer colors on the map.

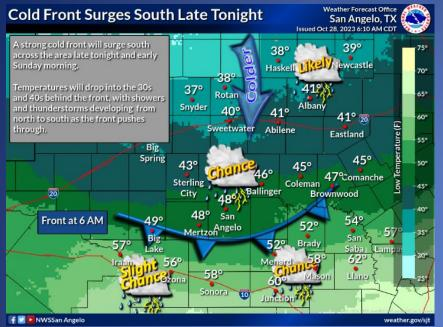


f

Rain chances are lower today due to slightly drier air in place. Temperatures still topping out in the mid to upper 80s



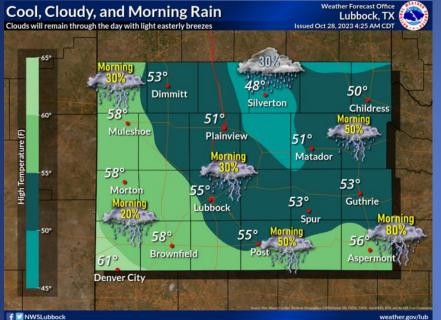
Isolated scattered showers to and thunderstorms possible today over portions of Coastal Bend Victoria and the northern Crossroads. Otherwise, expect highs in the mid 80s to low 90s under partly cloudy skies.



Weather Forecast Office One More "Nice" Day, Storms Possible Midland/Odessa, TX Some Late Afternoon/Evening Storms May Be Strong Issued October 28, 2023 2:56 AM CT 52° Fatum 64 59 90 Artesta 75 53° 20 Carlsbar Sprin High Temperature (F) Ahead of Sunday's strong 11)#5 front and after a cloudy and 75 foggy start, temperatures 75 Big today will be mild, with late Lake afternoon storms possible. 70° These storms will develop to the west and gradually 65° Sanderson move east into early evening, and may produce Presidi 86 locally heavy rain, hail, and wind gusts. Junction f 💟 🔽 NWSMidland

weather.gov/maf

One more nice day is expected today, with afternoon storms possible. Storms will develop west of the Pecos River and move east late afternoon and early evening, some of which may be strong, capable of producing locally heavy rain, hail, and wind gusts. Temperatures will be in the upper 50s and 60s north to 70s and lower 80s elsewhere ahead of the strong cold front that brings much colder temperatures starting late tonight.



F NWSLubbock

Showers and thunderstorms will be possible area wide this morning with the best chance to see this activity across the Rolling Plains. Precipitation chances will diminish this afternoon but clouds will remain with us through the day keeping temperatures cool mainly in the 50s.



A Winter Weather Advisory has been issued for portions of the far southern Texas Panhandle and South Plains from 4 am Sunday until 10 am Monday. A light glazing of ice may make travel difficult especially on bridges and overpasses.

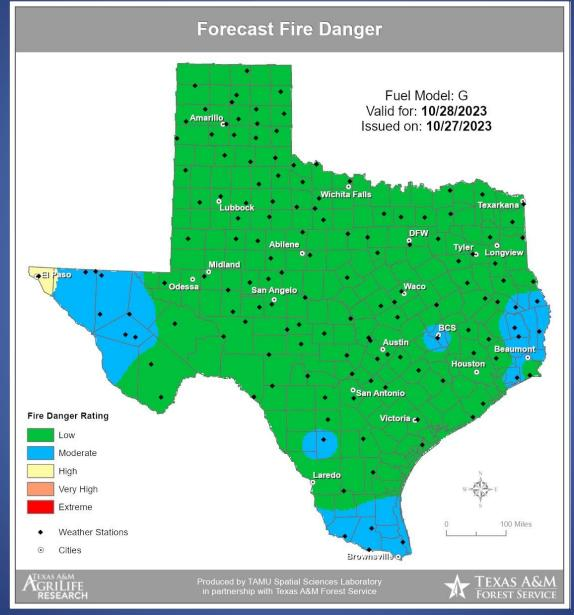
Weather Warnings/Advisories Issued

DATE	WARNING TYPE	LOCATION	
10/27/23	Flood Watch	Bosque, Collin, Comanche, Coryell, Dallas, Denton, Delta, Ellis, Erath, Fannin, Hamilton, Henderson, Hill, Hopkins, Hood, Hunt, Johnson, Kaufman, Lamar, Lampasas, McLennan, Mills, Navarro, Rains, Rockwall, Somervell, Tarrant, and Van Zandt Counties	
10/27/23	Flood Advisory	Caldwell, Dallas, Gonzales, Guadalupe, Kaufman, Limestone, McLennan, Rockwall, Travis, Williamson, and Victoria Counties	
10/27/23	Flash Flood Warning	Anderson, Bosque, Dallas, Ellis, Freestone, Henderson, Hunt, Kaufman, Navarro, and Rockwall Counties	
10/27/23	Flood Warning	Dallas, Ellis, Hunt, Henderson, Kaufman, Navarro, and Rockwall Counties	
10/28/23	Flood Advisory	Aransas, Calhoun, Dallas, Edwards, Ellis, Johnson, Kleberg, Nueces and Tarrant Counties	

Weather Warnings/Advisories Issued

DATE	WARNING TYPE	LOCATION
10/28/23	Flash Flood Warning	Ellis and Kaufman Counties
10/28/23	Coastal Flood Advisory	Aransas, Calhoun, Kleberg, and Nueces Counties
10/28/23	Flood Warning	Bosque, Ellis, Henderson, Hunt, Kaufman, Navarro, Rockwell and Tarrant Counties

Fire Danger Forecast



Burn Ban

OUTDOOR BURN BANS

Armstrong Atascosa Dallam October 27, 2023 Bailey Baylor Hartley Bexar TEXAS A&M Email updates to: Borden Brazos Oldham otte Carso Gray FOREST SERVICE burnban@tfs.tamu.edu Brewster Briscoe Deaf Smith Brooks Counties without Established Cameron Burn Bans Parme wich Castro Hall Counties with Established Cochran Collin Burn Bans Lamb Hale Floyd Motley Cott Comal Foard Cooke Clay Crockett Hockle ubbo Crosby King Knox cken Culberson Dickens lack Terry Lynn Kent Dimmit Donley arke Duval Gaines Fisher Ector Edwards Ellis Andrews Howard Taylor El Paso Fannin Coke Fayette oving Ector Garza Glasscock Ward Mill Crane Upton Leo Hale Reaga Irion Falls Hall Bell Schleicher Polk Milam Nalk Pecos Jeff Davis Lland William Sutton Kimble Gillespie Travi Presidie Val Verde Real Bander Uvalde Medin Frio Zavala Matan Goliad Dimmit a Salle DISCLAIMER County burn ban orders are established by county judges and/or county commissioners' courts. Texas A&M Forest Service is not responsible for establishing or removing burning bans. Texas A&M Forest Service is updating and displaying this information daily as a public service. Kened For more information please contact your Willacy local county judge's office or county website.

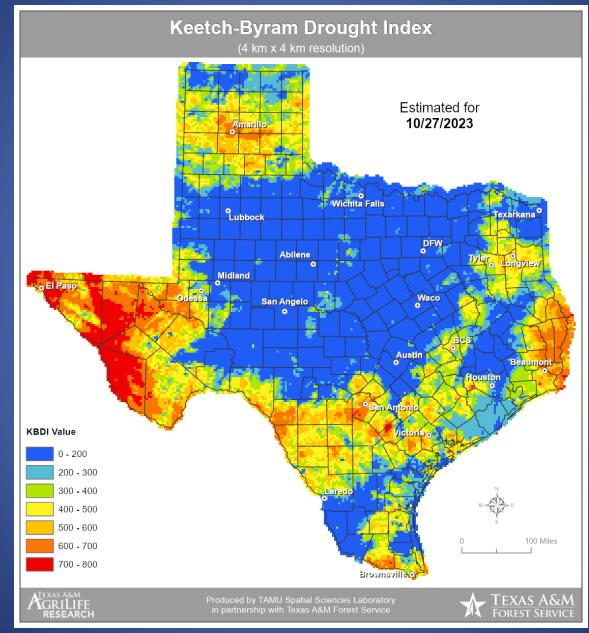
RED FLAG WARNINGS: www.weather.gov Additional map formats available at https://tfsweb.tamu.edu/Burnbans/

Counties with Burn Bans: 94

Archer

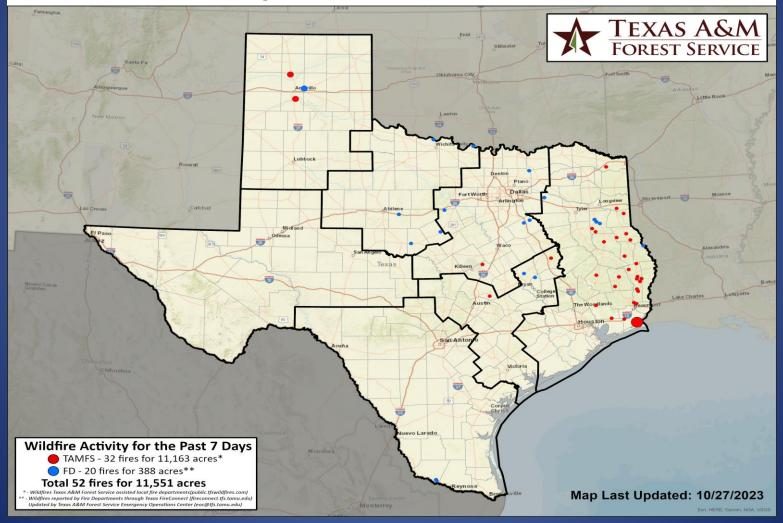
Haskell Hemphill Hidalgo Hudspeth Jack Jasper Jeff Davis Jefferson Jim Hogg Karnes Kendall Kenedy King Kiney Kleberg Knox Lamb La Salle Lavaca Lipscomb Live Oak	Presidio Randall Reagan Reeves Refugio Roberts San Patricio Scurry Shackelford Sherman Starr Stonewall Sutton Terrell Throckmorton Tyler Upton Val Verde Ward Wheeler
	Tyler
Lamb	
La Salle	Val Verde
Lavaca	Ward
Lipscomb	Webb
Live Oak	Wheeler
Martin	Wichita
Maverick	Wilbarger
Medina	Willacy
Mitchell	Wilson
Moore	Winkler
Newton	Wise
Nolan	Yoakum
Oldham	Zapata
Orange	Zavala
Pecos	
Potter	

Keetch-Byram Drought Index



Fire Activity (*Last 24 Hours)

Report of 1,194 (no change) fires and 141,842 (no change) acres have been burned this year. There are 94 (-11) counties with burn bans. The Keetch–Byram Drought Index list contains 61 (-22) counties with an average over 400.



Training

DATES		TITLE	COURSE	LOCATION
09/07/23	10/28/23	Community Emergency Response Team (CERT) Course	G-317	Belton
09/14/23 11/09/23 Community Emergency Response G-317 Ri Team (CERT) Course		Richmond		
10/21/23	11/18/23	Community Emergency Response Team (CERT) Course	G-317	West Orange
10/27/2310/29/23Community Emergency Response Team (CERT) CourseG-317		G-317	Tyler	

Statewide Significant Events

DATES		LOCATION	EVENT
10/09/23	11/01/23	Round Top	Fall Antique Show
10/28/23	10/28/23	Dallas	NCAA Division 1 FBS: 2023-2024 Southern Methodist University Game 4
10/28/23	10/28/23	Denton	NCAA Division 1 FBS: 2023-2024 University of North Texas Game 4
10/28/23	10/30/23	Baytown	Freaky Deaky Music Festival
10/28/23	10/28/23	Houston	NCAA Division 1 FBS: 2023-2024 Rice University Game 5
10/28/23	10/28/23	San Antonio	NCAA Division 1 FBS: 2023-2024 University of Texas at San Antonio Game 4
10/27/23	10/29/23	Waco	Silobration
10/28/23	10/28/23	College Station	NCAA Division 1 FBS: 2023-2024 Texas A&M University Game 5
10/28/23	10/28/23	San Marcos	NCAA Division 1 FBS: 2023-2024 Texas State University Game 4
10/28/23	10/28/23	Waco	NCAA Division 1 FBS: 2023-2024 Baylor University Game 6

Statewide Significant Events

DATES		LOCATION	EVENT
10/28/23	10/28/23	Διιςτίη	NCAA Division 1 FBS: 2023-2024 University of Texas at Austin Game 4