### Texas Division of Emergency Management Texas State Operations Center

## Situation Awareness Brief



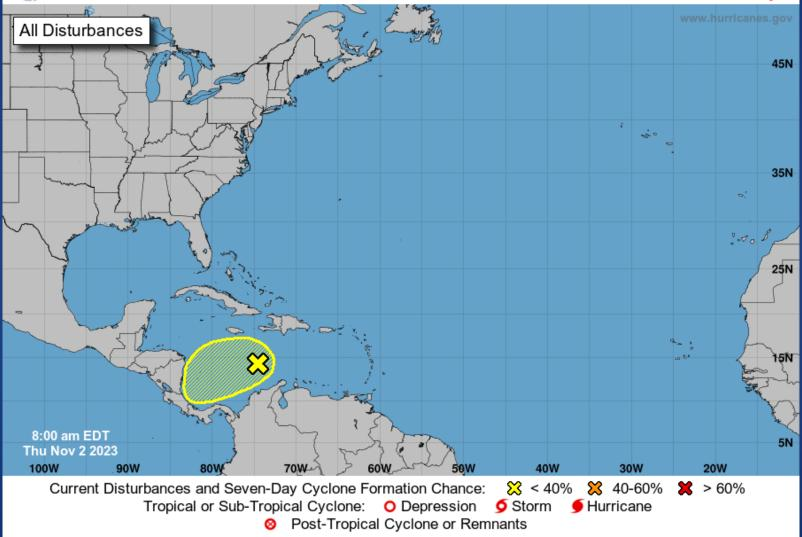
Thursday, November 2<sup>nd</sup>, 2023 As of 0900 CDT

#### **Tropical Weather Awareness**



#### Seven-Day Graphical Tropical Weather Outlook

National Hurricane Center Miami, Florida



# Incidents Reported to the State Operations Center (last 24 hours)

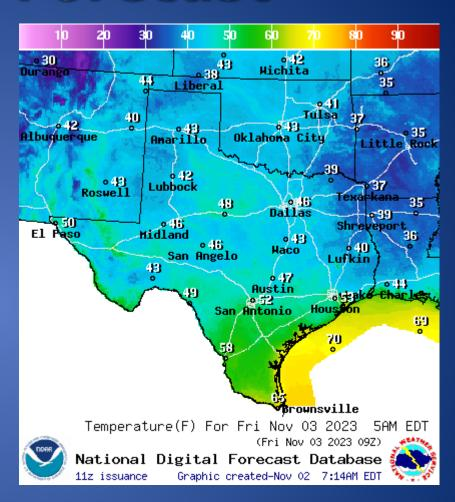
DATE	SUBJECT	LOCATION
11/01/23	Initial Report of a Boil Water Notice	Hunt County
11/01/23	Initial Report of an Oil Well Fire	Newton County
11/01/23	Report of a School Bus Accident	Upshur County
11/01/23	Update Report of a Boil Water Notice Lampasas Cou	

# Informational Products Distributed by the State Operations Center

DATE	SUBJECT
11/02/23	Daily NWS Threat Brief for FEMA Region 6
11/02/23	NWS Lake Charles, LA: Final Football Forecast

#### Weather Forecast

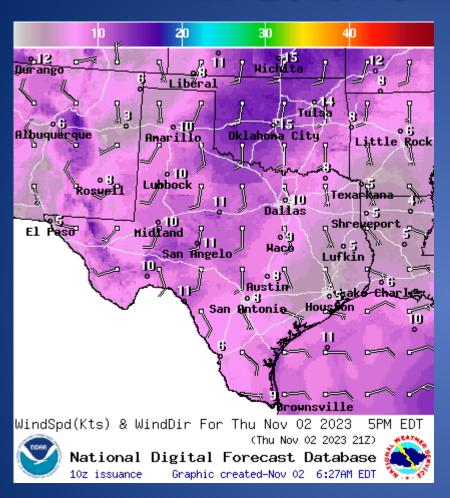
#### 30 60 90 · 64 ∘63 Hichita Durango Liberal 0 57 0.70 Amarillo Albuquerque Oklahoma City Little Rock ្រ ម្រ Lubbock ∘75 Roswell Texa<mark>rkana (3)</mark> 66 Dallas 0 53 Shreveport El Peso Midland 064 0 57 Haco San Angelo Lufkin 67 0 665 Austin o 57 San Antonio 70 Brownsville Temperature(F) For Thu Nov 02 2023 (Thu Nov 02 2023 21Z) National Digital Forecast Database Graphic created-Nov 02 7:13AM EDT 11z issuance



Highs

Lows

#### Weather Forecast

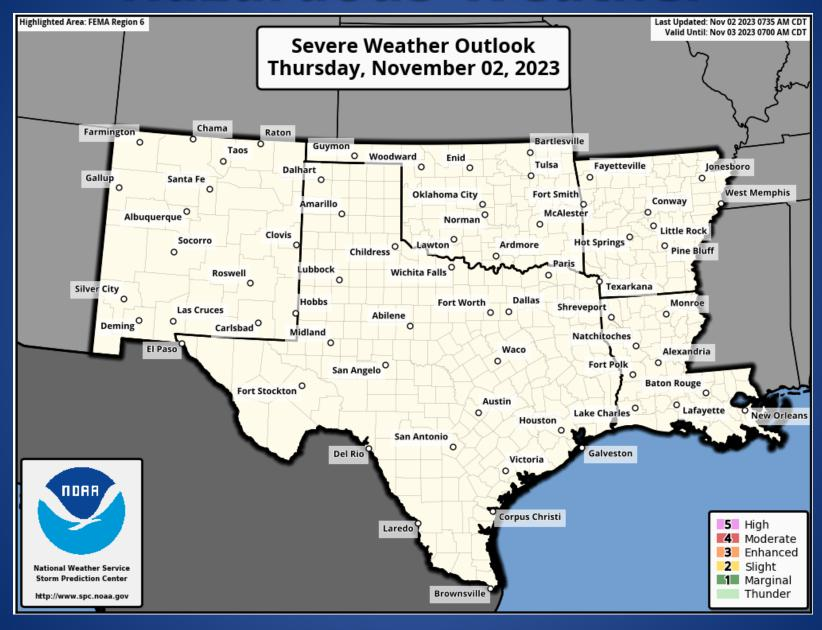




**Wind Speeds** 

**Gusts** 

### **Hazardous Weather**



### **Hazardous Weather**



A freeze warning remains in effect and is valid from 1 AM CDT through 8 AM CDT. Temperatures from 29 degrees to 32 degrees will be possible.



National Oceanic and Atmospheric Administration U.S. Department of Comments

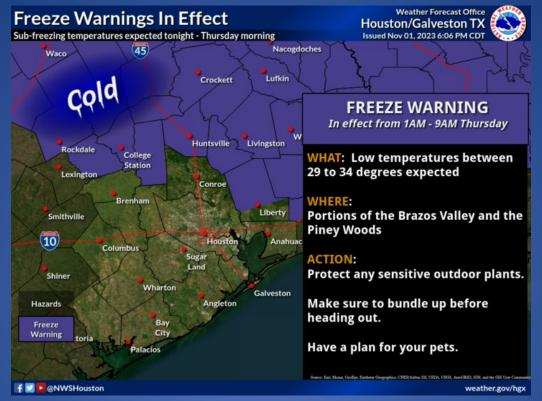
check trailers for dragging chains.

discard of cigarettes. Avoid parking on dry grass and

National Weather Service Lake Charles, LA

Very dry relative humidity on Thursday will lead to elevated fire weather conditions.

#### **Hazardous Weather**

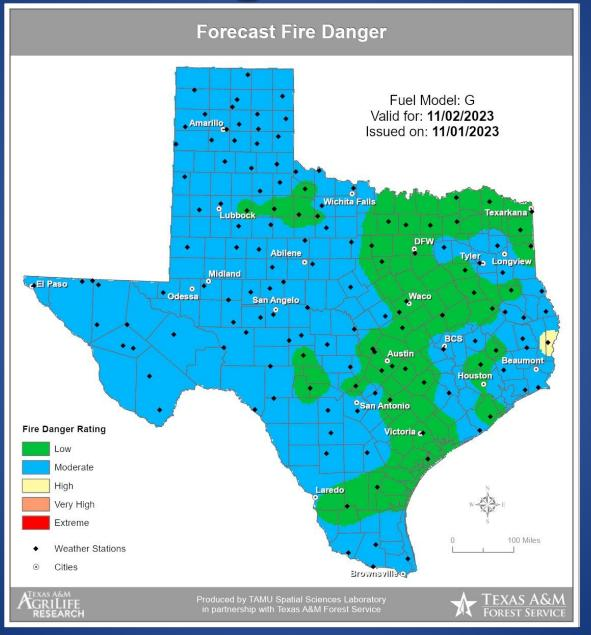


A Freeze Warning is in effect for portions of the Brazos Valley and the Piney Woods with sub-freezing temperatures expected tonight into Thursday morning.

#### Weather Warnings/Advisories Issued

DATE	WARNING TYPE	LOCATION
11/01/23	Freeze Warning	Anderson, Angelina, Bell, Cherokee, Coryell, Falls, Freestone, Gregg, Harrison, Henderson, Lampasas, Leon, Limestone, McLennan, Milam, Nacogdoches, Navarro, Panola, Robertson, Rusk, Sabine, San Augustine, Shelby, and Smith Counties
11/01/23	Flood Warning	Henderson and Navarro Counties

## Fire Danger Forecast



#### Burn Ban

#### **OUTDOOR BURN BANS** Bailey Baylor November 01, 2023 Bexar Borden Hartley TEXAS A&M Email updates to: Brooks burnban@tfs.tamu.edu Castro Randall Deaf Smith Counties without Established Collin Burn Bans Cooke Counties with Established Burn Bans Floyd Motley Dimmit Donley Duval Crosby Dicken Ector Lynn Garza Hale Fisher Hall Ellis Andrews Hudspeth Ector Hudspeth Irion Schleicher Bandera Uvalde DISCLAIMER County burn ban orders are established by county judges and/or county commissioners' courts. Texas A&M Forest Service is not responsible for establishing or removing burning bans. Texas A&M Forest Service is updating and displaying this information daily as a public service. For more information please contact your Willacy local county judge's office or county website. Camer

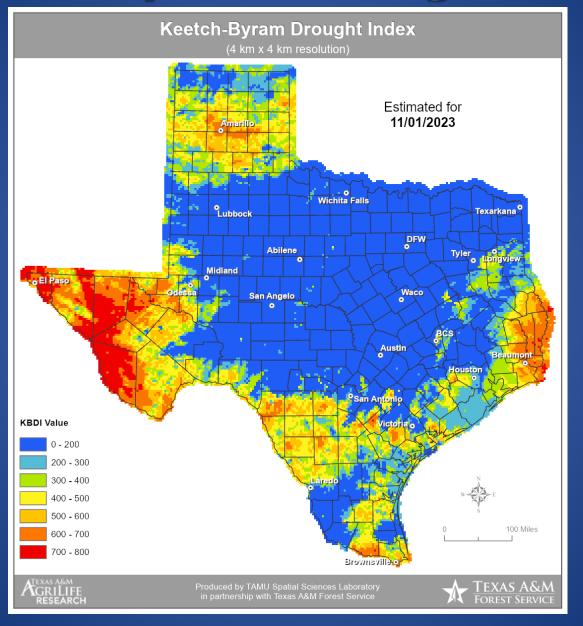
#### Counties with Burn Bans: 83

Armstrona Jack Reagan Jasper Reeves Jeff Davis Refugio Jefferson Roberts Jim Hogg San Patricio Brewster Karnes Scurry Shackelford Briscoe Kendall Kenedy Sherman Cameron King Starr Kinney Stonewall Cochran Klebera Sutton Knox Terrell Lamb Throckmorton Crockett La Salle Tyler Culberson Lipscomb Upton Live Oak Val Verde Martin Ward Maverick Webb Medina Wheeler El Paso Mitchell Wilbarger Moore Willacy Glasscock Newton Wilson Nolan Winkler Oldham Wise Haskell Orange Yoakum Hemphill Pecos Zapata Hidalgo Potter Zavala

Presidio

RED FLAG WARNINGS: www.weather.gov
Additional map formats available at https://tfsweb.tamu.edu/Burnbans/

### **Keetch-Byram Drought Index**

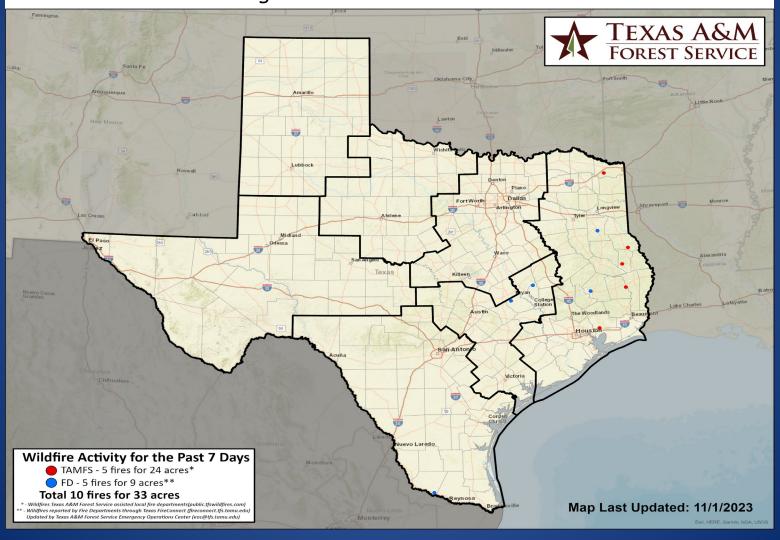


# Fire Weather Warnings/Watches/Statements

DATE	WARNING TYPE	LOCATION
11/02/23	Fire Danger Statement	Hardin, Jasper, Jefferson, Newton, Orange, and Tyler Counties

## Fire Activity (\*Last 24 Hours)

Report of 1,204 (no change) fires and 141,390 (no change) acres have been burned this year. There are 83 (-4) counties with burn bans. The Keetch–Byram Drought Index list contains 45 (no change) counties with an average over 400.



# **Training**

DAT	ΓES	TITLE	COURSE	LOCATION
09/14/23	11/09/23	Community Emergency Response G-317 Geam (CERT) Course		Richmond
10/21/23	11/18/23	Community Emergency Response G-317 Geam (CERT) Course		West Orange
10/30/23	11/02/23	NIMS ICS All-Hazards Operations E/L-958 Section Chief (OSC) Course		Austin
11/01/23	11/02/23	Radiological Dispersal Device (RDD) Response Guidance – Train MGT-469 the Planner		Houston
11/01/23	11/03/23	Texas Disaster Accounting 101	T-600	Rockport
11/01/23	11/03/23	Advanced Incident Command System for Complex Incidents G-400		Houston
11/02/23	11/03/23	STAM - Staging Area Manager	STAM	Abilene
11/02/23	11/02/23	3 Texas Public Officials Workshop G-200 Tem		Temple
11/02/23	11/04/23	HAM Technician License Course	HAM	Waco

### Statewide Significant Events

DATES		LOCATION	EVENT
11/02/23	11/02/23	Lubbock	2023-2024 Texas Tech University Game 5
11/02/23	11/02/23	Galveston	Lone Star Rally