Texas Division of Emergency Management Texas State Operations Center

Situation Awareness Brief



Friday, November 17th, 2023 As of 0900 CDT

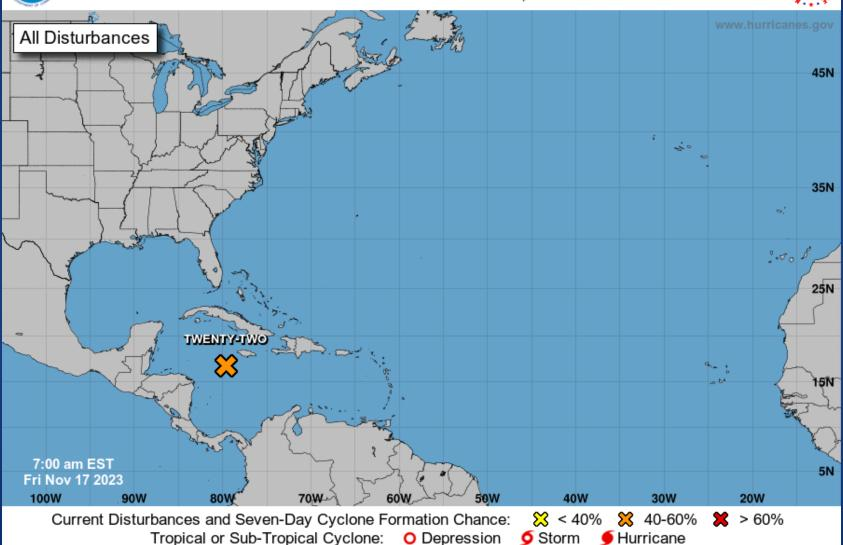
Tropical Weather Awareness



Seven-Day Graphical Tropical Weather Outlook



National Hurricane Center Miami, Florida



Post-Tropical Cyclone or Remnants

Incidents Reported to the

State Operations Center (last 24 hours)			
DATE	SUBJECT	LOCATION	
11/17/23	Initial Report of a Road Closure (US-281)	Live Oak County	
11/17/23	Update Report of the Road Closure (US-281)	Live Oak County	

. 1 / 1 / 2 3	opulate Report of the Roda closure (05 201)	Live Oak County
	ormational Products Dist y the State Operations C	
DATE	SUBJECT	
	SUBJECT NWS El Paso, TX/Santa Teresa, NM: Weather Hazards	Outlook

b	by the State Operations Center			
DATE	SUBJECT			
11/16/23	NWS El Paso, TX/Santa Teresa, NM: Weather Hazards Outlook			
11/16/23	Amber Alert Continuation - Wilmer PD - Aguilar			
11/16/23	NWS Brownsville: Announcement - New National Water Prediction Service			

is Under Evaluation through December 15th National Hurricane Center

National Hurricane Center Potential Tropical Cyclone Twenty-Two Advisory

National Hurricane Center Potential Tropical Cyclone Twenty-Two Advisory

Tropical Cyclone Twenty-Two Intermediate Advisory 2A

Daily NWS Threat Brief for FEMA Region 6

11/17/23

11/17/23

11/17/23

11/17/23

3 03:00 AM CST

3A 06:00 AM CST

30 60 90 ∘6Ó Hichita · 62 Durango 63 Liberal o (j() Tulsa 63 0 55 Amarillo o 70 Albuquerque Oklahoma City Little Rock o ijij Lubbock o 70 Roswell Texarkana 74 66 Dallas 0 70 Shreveport El Paso Midland 0 72 0.73 676 Lufkin Haco San Angelo 79 ø 80 Austin San Antonio 73 81 Brownsville Temperature(F) For Fri Nov 17 2023 (Fri Nov 17 2023 21Z) National Digital Forecast Database

Weather Forecast



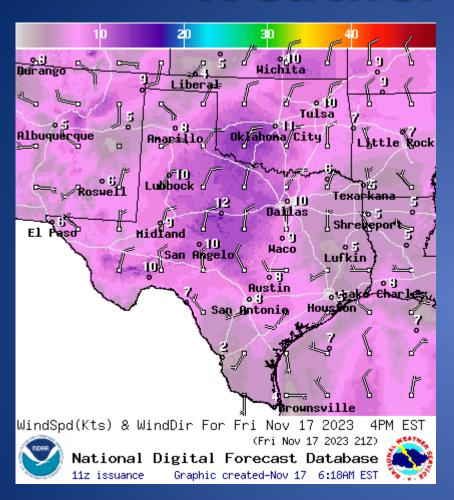
Highs

Graphic created-Nov 17 6:13AM EST

11z issuance

Lows

Weather Forecast

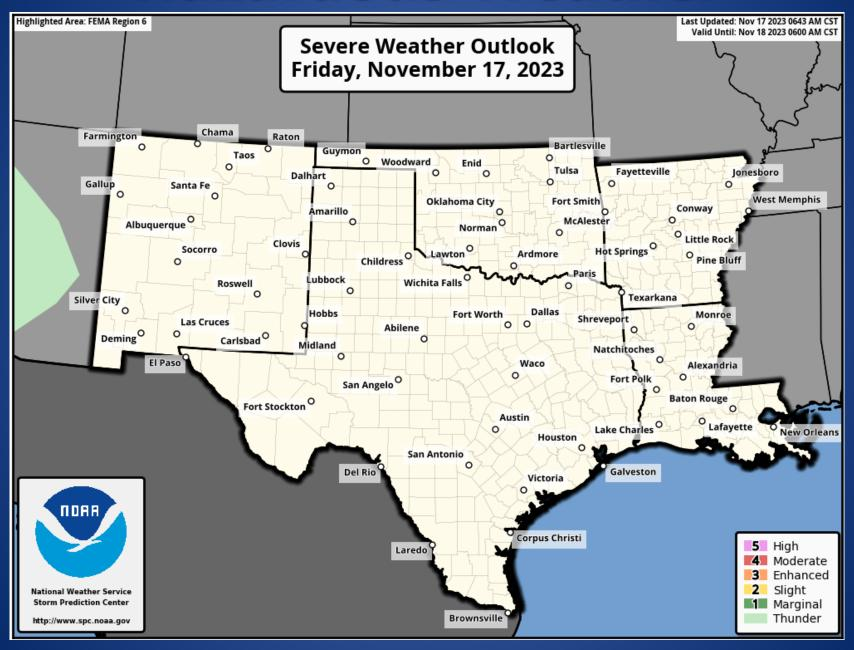




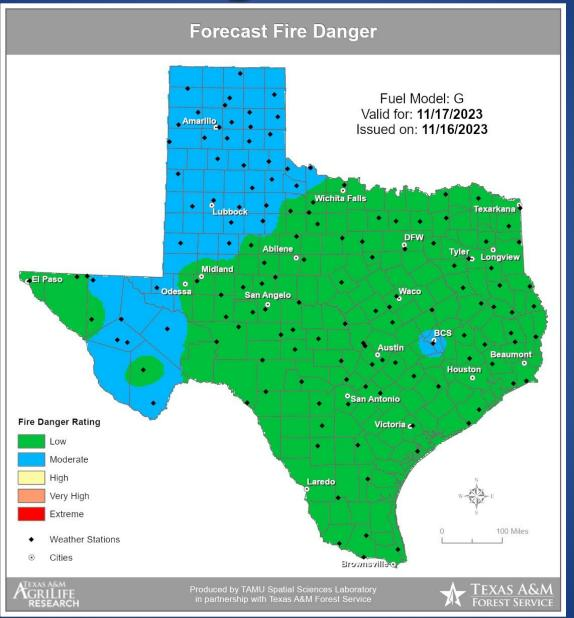
Wind Speeds

Gusts


Hazardous Weather



Fire Danger Forecast

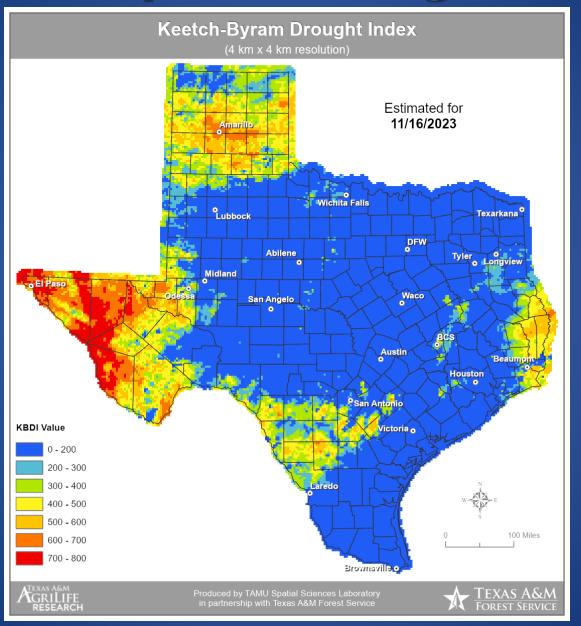


Burn Ban



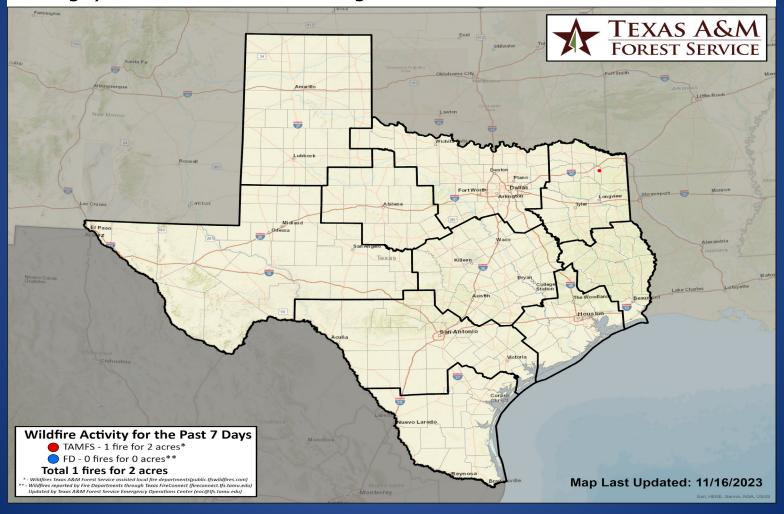
RED FLAG WARNINGS: www.weather.gov Additional map formats available at https://tfsweb.tamu.edu/Burnbans/

Keetch-Byram Drought Index



Fire Activity (*Last 24 Hours)

Report of 1,217 (no change) fires and 141,455 (no change) acres have been burned this year. There are 71 (no change) counties with burn bans. The Keetch–Byram Drought Index list contains 31 (no change) counties with an average over 400.



Training

DATES		TITLE	COURSE	LOCATION
10/21/23	11/18/23	Community Emergency Response Team (CERT) Course	G-317	West Orange
11/09/23	12/19/23	Community Emergency Response Team (CERT) Course	G-317	Dripping Springs
11/13/23	11/17/23	NIMS ICS All-Hazards Situation Unit Leader (SITL) Course	E/L-964	Saginaw
11/13/23	11/17/23	Advanced I – Application of Advanced Individual Concepts in EM	E/L-451	Austin
11/13/23	11/17/23	Incident Command System (ICS) Curricula (Train-the-Trainer)	G-449	El Paso
11/13/23	11/17/23	Debris Management	G-202	Longview
11/13/23	11/17/23	All-Hazards Incident Management Team	O-305	Houston
11/15/23	11/17/23	Intermediate Incident Command System for Expanding Incidents, ICS 300	G/ICS-300	Austin
11/16/23	11/17/23	Sport Venue Evacuation and Protective Actions	MGT-412	Weslaco
11/16/23	11/17/23	Personal Protective Measures for Biological Events	PER-320	College Station

Training

DAT	ΓES	TITLE	COURSE	LOCATION
11/16/23	11/17/23	Advanced Incident Command System for Complex Incidents, ICS 400	G/ICS-400	Waxahachie
11/16/23	11/17/23	Advanced Incident Command System for Complex Incidents, ICS 400	G/ICS-400	Houston
11/17/23	11/19/23	Community Emergency Response Team (CERT) Course	G-317	El Paso