#### Texas Division of Emergency Management Texas State Operations Center

# Situation Awareness Brief



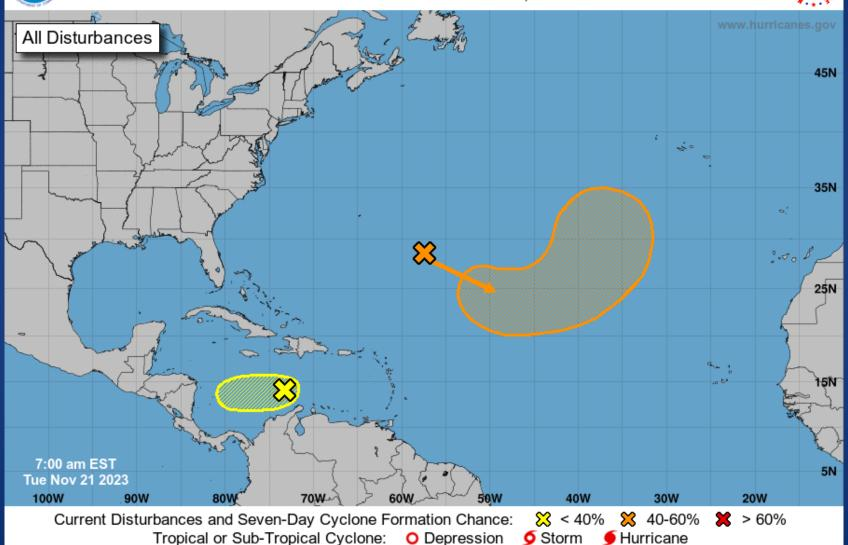
Tuesday, November 21st, 2023 As of 0900 CDT

#### **Tropical Weather Awareness**



#### Seven-Day Graphical Tropical Weather Outlook

National Hurricane Center Miami, Florida



Post-Tropical Cyclone or Remnants

# **Incidents Reported to the**

State Operations Center (last 24 nours)			
DATE	SUBJECT	LOCATION	
11/20/23	PLB Incident 23I11521 Has Been Closed	Harris County	
11/20/23	Final Report of a Boil Water Notice	Culberson County	
11/20/23	Preliminary Earthquake Report (M3.1)	Culberson County	

Initial Report of a Road Closure (US 183) with

11/21/23

11/20/23

11/20/23

11/21/23

11/21/23

Alexander

# **HAZMAT**

Gonzales County

1/21/23	Final Report of a Road Closure (US 183) with HAZMAT Gonzalez County		
Informational Products Distributed			
by the State Operations Center			
DATE	SUBJECT		
1/20/23	NWS El Paso, TX/Santa Teresa, NM: Hazards Outlook		

DATE	ATE SUBJECT	
11/20/23	NWS El Paso, TX/Santa Teresa, NM: Hazards Outlook	
11/20/22	Clear Alert Discontinuation - College Station Police Department -	

Amber Alert Continuation #5 - Wilmer Police Department - Aguilar

Amber Alert Continuation #6 - Wilmer Police Department – Aguilar

Daily NWS Threat Brief for Tuesday, Nov. 21, 2023, for FEMA Region 6

#### Weather Forecast





Highs

Lows

#### Libera. **Tulsa** Oklahoma City 03 Little Rock Albuquerque Shreveport San Angelo San Antonia WindSpd(Kts) & WindDir For Tue Nov 21 2023 4PM EST (Tue Nov 21 2023 21Z) National Digital Forecast Database Graphic created-Nov 21 6:18AM EST 11z issuance

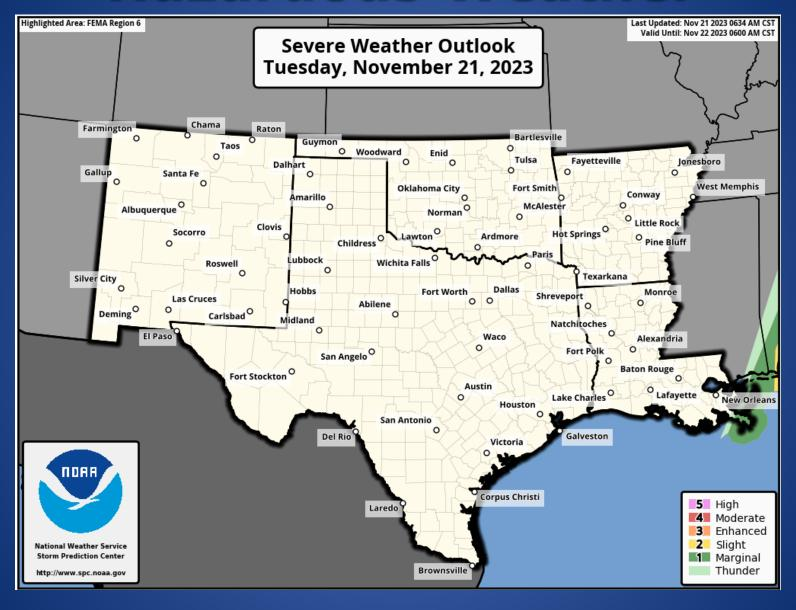
Wind Speeds

#### Weather Forecast



Gusts

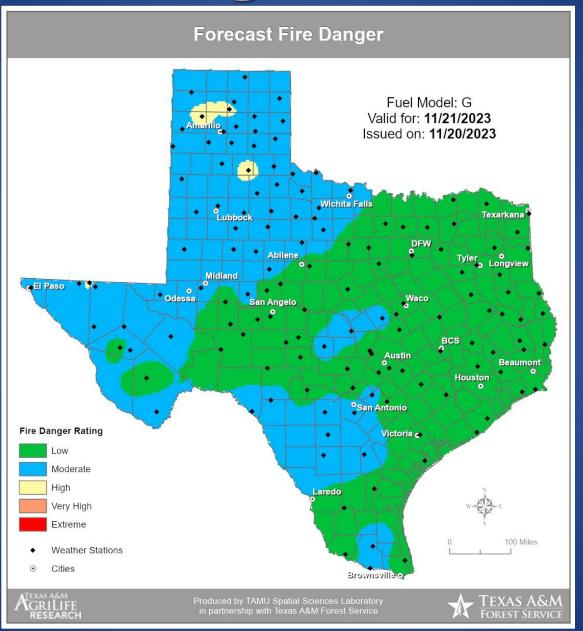
#### **Hazardous Weather**



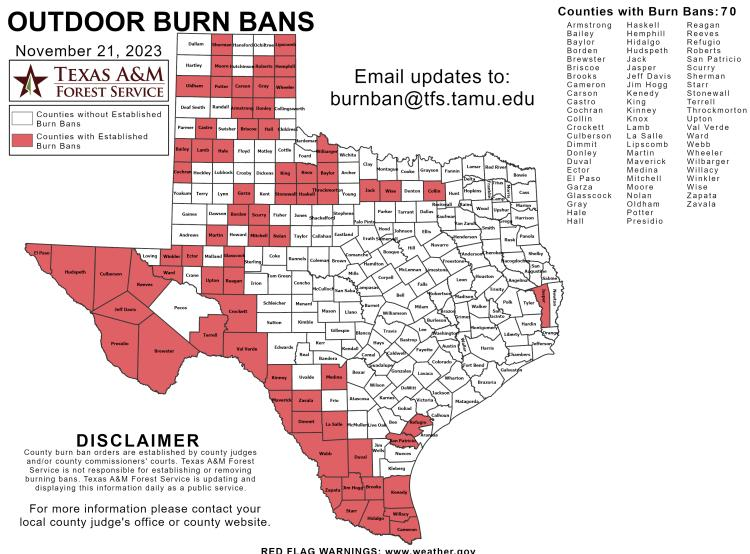
#### Weather Warnings/Advisories Issued

DATE	WARNING TYPE	LOCATION
11/20/23	Severe Thunderstorm Warning	Newton and Jasper Counties
11/20/23	Tornado Watch	Angelina, Cherokee, Gregg, Hardin, Harrison, Houston, Jasper, Liberty, Marion, Polk, Nacogdoches, Newton, Orange, Panola, Polk, Rusk, Sabine, San Augustine, San Jacinto, Shelby, Smith, Trinity and Tyler Counties

### Fire Danger Forecast

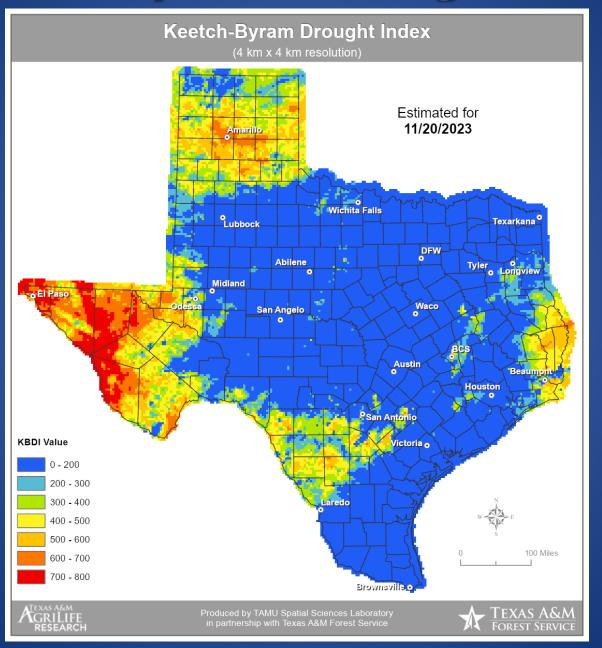


#### **Burn Ban**



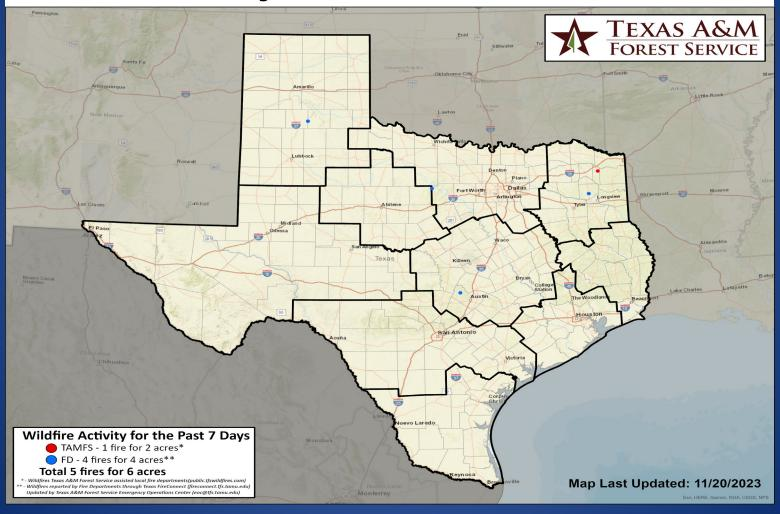
RED FLAG WARNINGS: www.weather.gov Additional map formats available at https://tfsweb.tamu.edu/Burnbans/

#### **Keetch-Byram Drought Index**



#### Fire Activity (\*Last 24 Hours)

Report of 1,217 (no change) fires and 141,455 (no change) acres have been burned this year. There are 70 (no change) counties with burn bans. The Keetch–Byram Drought Index list contains 33 (+1) counties with an average over 400.



# **Training**

DAT	ΓES	TITLE	COURSE	LOCATION
11/04/23	12/02/23	Community Emergency Response Team (CERT) Course	G-317	Wimberley
11/21/23	11/21/23	Rapid Needs Assessment	G-557	Austin

#### **Exercises**

DATES		AGENCY/LOCATION	TYPE: EXERCISE NAME
11/19/23	11/22/23	Texas Emergency Medical Services/Austin	Conference: Texas EMS Conference 2023