#### Texas Division of Emergency Management Texas State Operations Center

# Situation Awareness Brief



Monday, December 11<sup>th</sup>, 2023 As of 0900 CDT

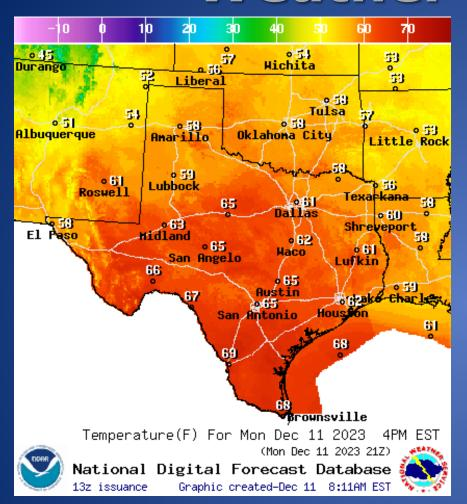
## Incidents Reported to the State Operations Center (last 24 hours)

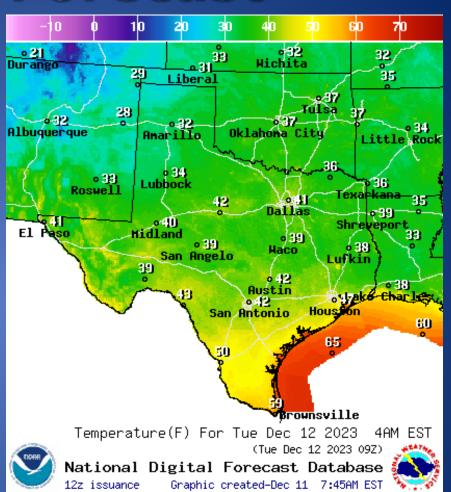
DATE	SUBJECT	LOCATION	
12/10/23	Final Report of a Road Closure (US-281)	Live Oak County	
12/10/23	Initial Report of a Road Closure	Calhoun and Jackson Counties	
12/10/23	Final Report of a Road Closure	Calhoun and Jackson Counties	
12/10/23	Final Report of a Water Outage	Red River County	
12/10/23	Initial Report of a Road Closure (US-90 Alt)	Lavaca County	
12/11/23	Final Report of the Road Closure (US-90 Alt)	Lavaca County	
12/11/23	Preliminary Earthquake Report (M3.0)	Culberson County	

## Informational Products Distributed by the State Operations Center

DATE	SUBJECT		
12/11/23	Daily NWS Threat Brief for Monday, Dec. 11, 2023, for FEMA Region 6		

#### Weather Forecast



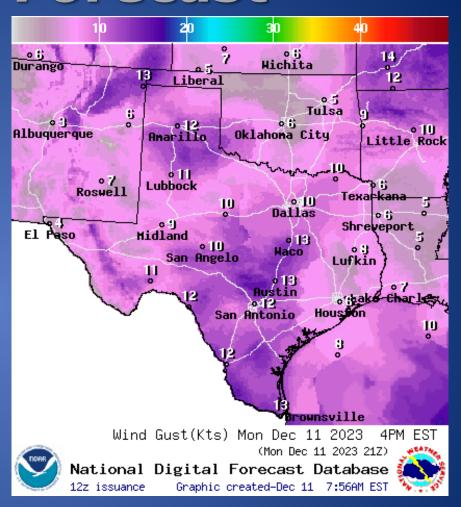


Highs

Lows

#### Weather Forecast

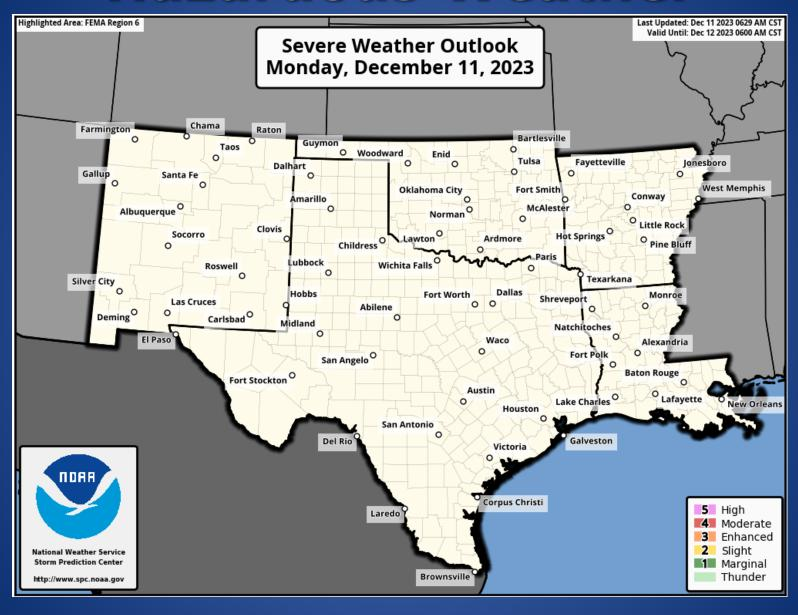
#### uichita <sub>≫</sub> \_\_<u>e.l</u> Durjango iberal Tulsa **Albuquerque** Amariilo Oklahona City Little Rock ەر كىلەلەت خەركىلىك Rosuell Dallas El Pase Shreyeport Hidland San Angelo Lufkin Austin San Antonia WindSpd(Kts) & WindDir For Mon Dec 11 2023 4PM EST (Mon Dec 11 2023 21Z) National Digital Forecast Database Graphic created-Dec 11 7:52AM EST 12z issuance



**Wind Speeds** 

**Gusts** 

#### **Hazardous Weather**



#### **Hazardous Weather**

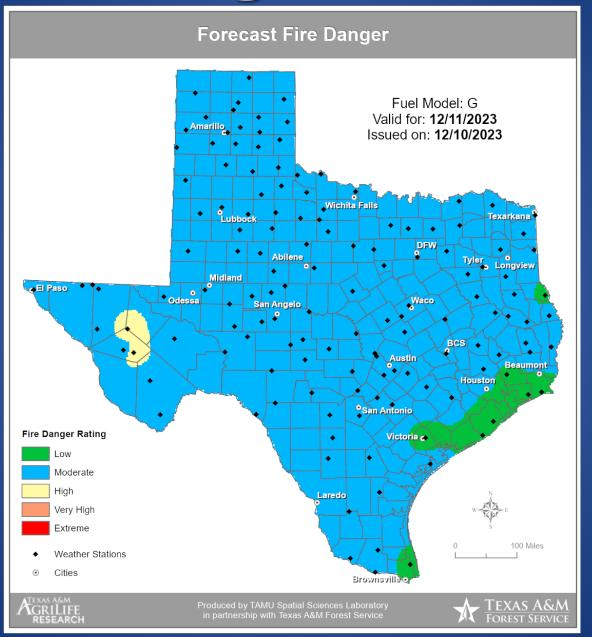


A mostly clear and pleasant night is expected with light winds and temperatures below freezing for most locations.

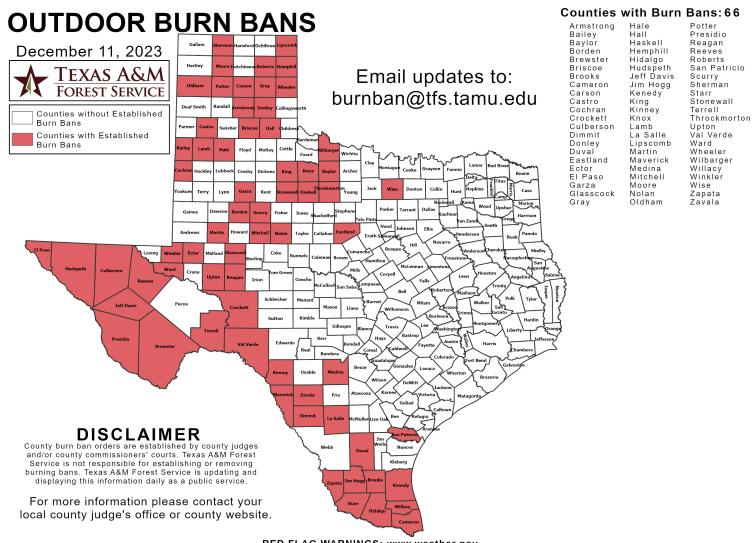
#### Weather Warnings/Advisories Issued

DATE	WARNING TYPE	LOCATION
12/10/23	Freeze Warning	Atascosa, Austin, Bandera, Bastrop, Bexar, Blanco, Burnet, Caldwell, Colorado, Comal, DeWitt, Fayette, Frio, Gillespie, Gonzales, Guadalupe, Hays, Karnes, Kendall, Llano, Lavaca, Lee, Live Oak, Medina, McMullen, Montgomery, Real, Travis, Uvalde, Waller, Washington, Williamson, Wilson and Zavala Counties
12/11/23	Freeze Warning	Bee, Dimmit, Goliad, Kinney, Maverick, Refugio, San Patricio and Victoria Counties

### Fire Danger Forecast

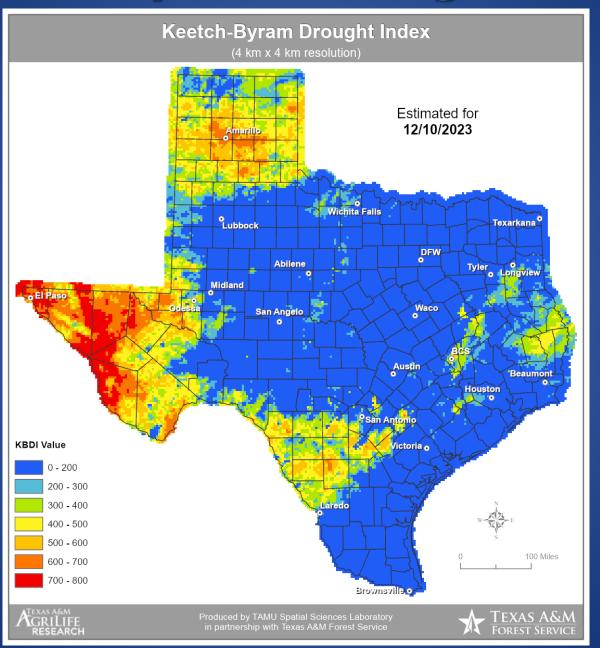


#### **Burn Ban**



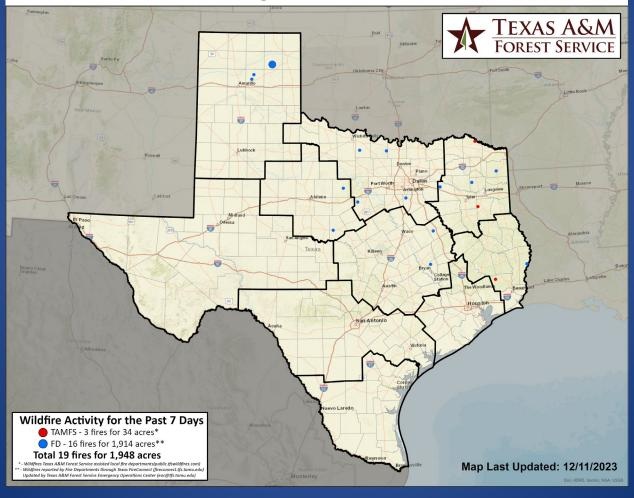
RED FLAG WARNINGS: www.weather.gov Additional map formats available at https://tfsweb.tamu.edu/Burnbans/

#### **Keetch-Byram Drought Index**



### Fire Activity (\*Last 24 Hours)

Report of 1,226 (no change) fires and 142,167 (no change) acres have been burned this year. There are 66 (no change) counties with burn bans. The Keetch–Byram Drought Index list contains 33 (no change) counties with an average over 400.



## **Training**

DATES		TITLE	COURSE	LOCATION
12/11/23		Local Volunteer and Donations Management	G-288	Abilene
12/11/23	12/13/23	Texas Disaster Accounting 101	T-600	Austin
12/11/23		Intermediate Incident Command System for Expanding Incidents, ICS 300	G/ICS-300	San Angelo
12/11/23	12/14/23	sUAS for Public Safety Personnel	H-600	Alice