#### Texas Division of Emergency Management Texas State Operations Center

## Situation Awareness Brief



Saturday, January 20<sup>th</sup>, 2024 As of 0900 CDT

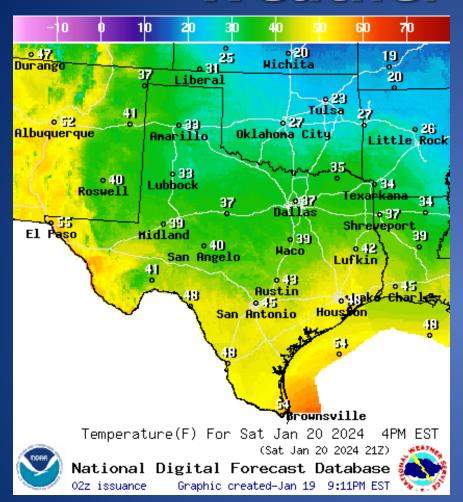
## Incidents Reported to the State Operations Center (last 24 hours)

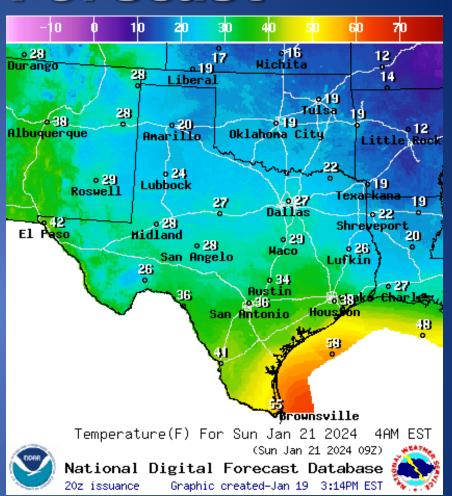
DATE	SUBJECT	LOCATION
	•	Cass County
01/19/24	Initial Report of a Water Shortage and Boil Water Notice	Kaufman County
01/19/24	Preliminary Earthquake Report (M3.4)	Culberson County

# Informational Products Distributed by the State Operations Center

DATE	SUBJECT		
01/19/24	NWS Lake Charles, LA: Drought Statement and Briefing		
01/19/24	NWS West Gulf RFC: Widespread Precipitation Expected Starting SundayExpect Rivers to Respond		
01/19/24	NWS Norman, OK: Winter Weather Update for January 21st-22nd		
01/19/24	NWS Lake Charles, LA: Decision Support Packet Jan 19 11:19 AM		
01/19/24	SERC and Emergency Management Council Meetings		
01/19/24	NWS Amarillo: Drought Information Statement		
01/20/24	NWS Shreveport, LA: Extreme Cold Now, Heavy Rain Coming Next Week		
01/20/24	NWS Lake Charles, LA: Upcoming Excessive Rainfall Potential		
01/20/24	Daily NWS Threat Brief for FEMA Region 6		
01/20/24	NWS Fort Worth: Freezing Rain Potential During Monday Morning Commute		

#### Weather Forecast



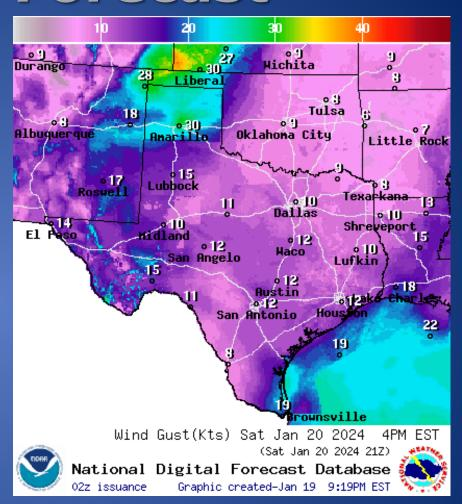


Highs

Lows

#### Weather Forecast

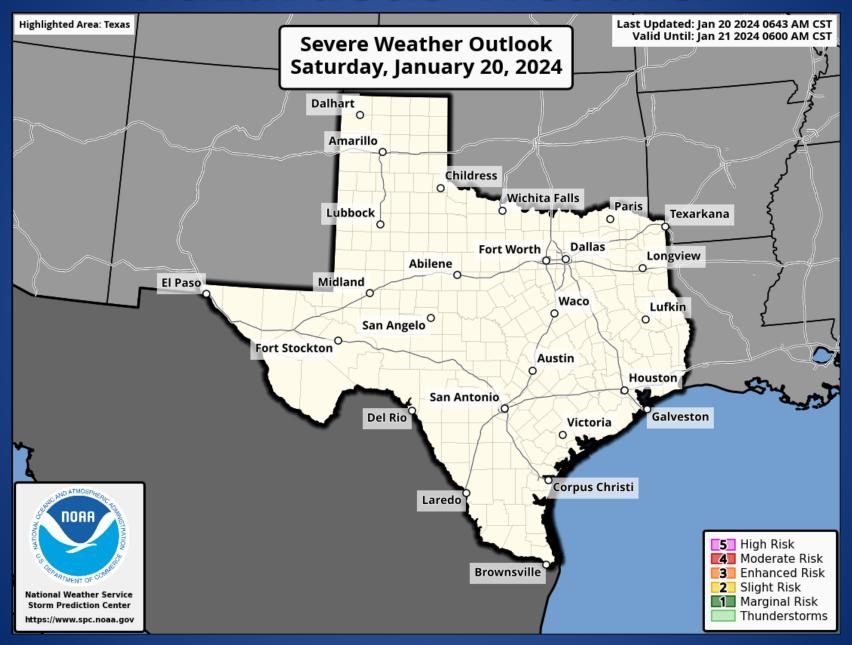
#### وال Wichita rulsa Little Rock **Albuquerque** Oklahoma City o 12 Lubbock c • 13 Rosue N Texarkana Dallas Shreveport Midfand Haco San Angelo Lufkin Austin \_San Ontonie WindSpd(Kts) & WindDir For Sat Jan 20 2024 4PM EST (Sat Jan 20 2024 21Z) National Digital Forecast Database Graphic created-Jan 19 3:21PM EST 20z issuance



**Wind Speeds** 

**Gusts** 

#### **Hazardous Weather**



#### **Hazardous Weather**

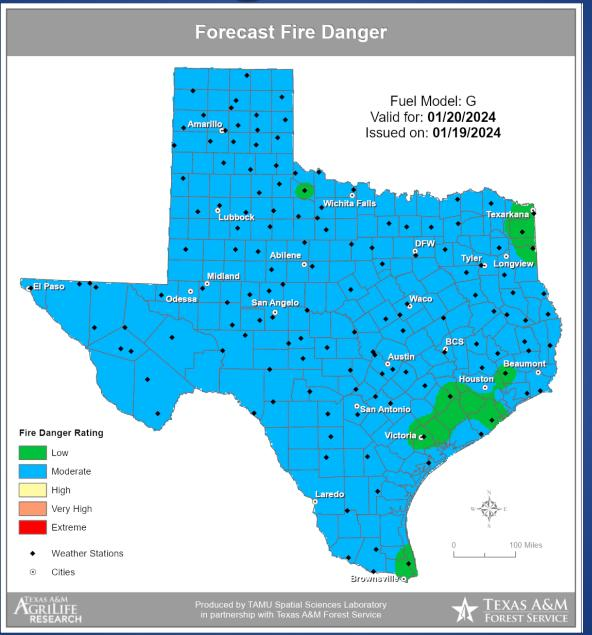


A Hard Freeze Warning remains in effect for Saturday Night


#### Weather Warnings/Advisories Issued

DATE	WARNING TYPE	LOCATION
01/19/24	Hard Freeze Warning	Angelina, Cherokee, Gregg, Nacogdoches, Panola, Rusk, Sabine, San Augustine, Shelby, Smith and Wharton Counties.

### Fire Danger Forecast

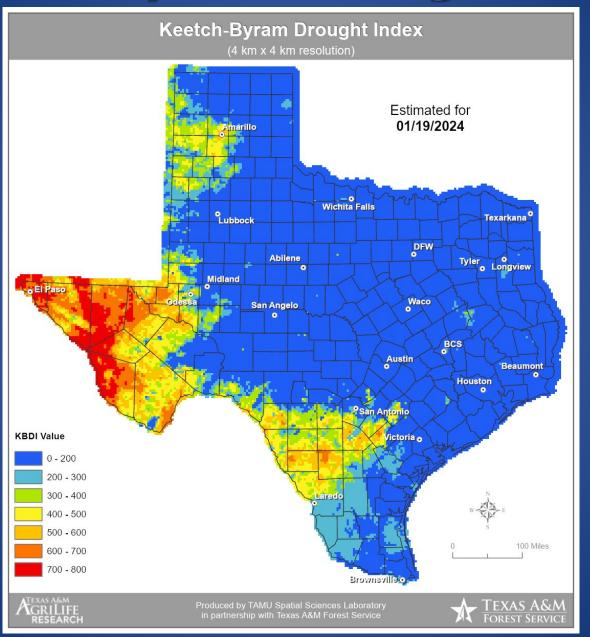


#### **Burn Ban**



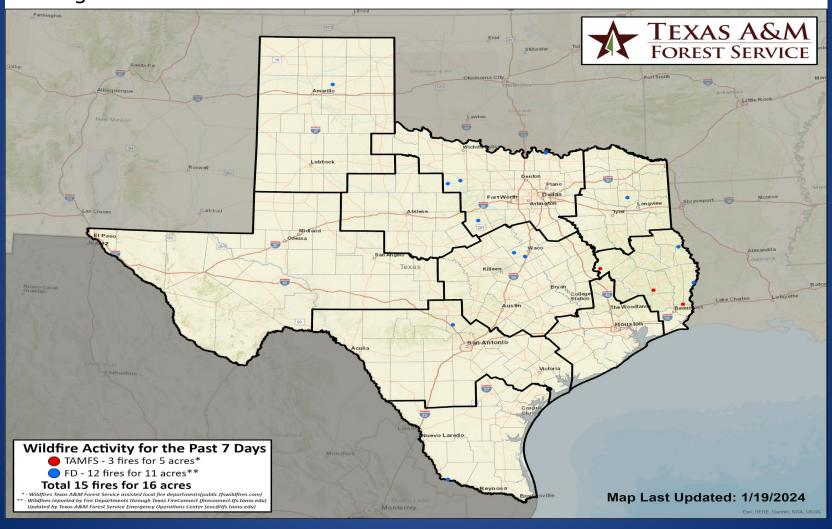
RED FLAG WARNINGS: www.weather.gov Additional map formats available at https://tfsweb.tamu.edu/Burnbans/

#### **Keetch-Byram Drought Index**



### Fire Activity (\*Last 24 Hours)

Report of 3 (no change) fires and 5 (no change) acres have been burned this year. There are 60 (no change) counties with burn bans. The Keetch–Byram Drought Index list contains 18 (no change) counties with an average over 400.



**Training** 

DATES		TITLE	COURSE	LOCATION
01/20/24	01/20/24	HazMat Awareness (Certification Course)	H-511	Wills Point
01/20/24	01/20/24	Community Emergency Response Team (CERT) Course G-317 San Marcos		San Marcos
01/19/24	01/21/24	Community Emergency Response Team (CERT) Course G-317 Tyler		Tyler
01/20/24	01/21/24	Advanced Incident Command System for Complex Incidents, ICS-400	G/ICS-400	Austin

#### Statewide Significant Events

DATES		LOCATION	EVENT	
01/11/24	02/02/24	Fort Worth	Stock Show Parade	
01/12/24	02/03/24	Fort Worth	Fort Worth Stocks Show and Rodeo	