Texas Division of Emergency Management Texas State Operations Center

Situation Awareness Brief



Saturday, January 27th, 2024 As of 0900 CDT

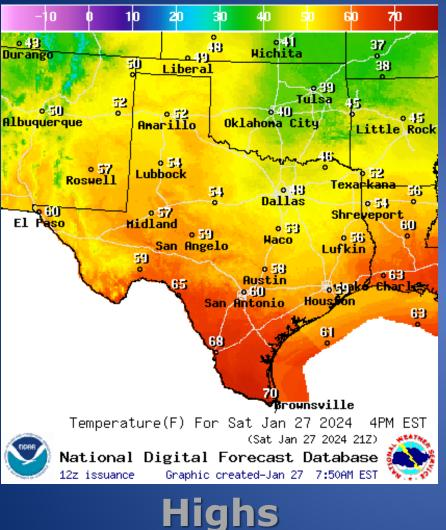
Incidents Reported to the State Operations Center (last 24 hours)

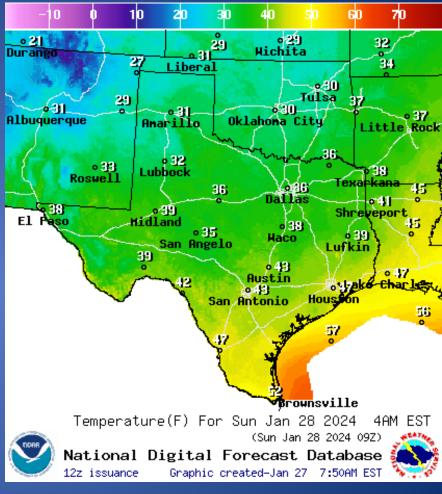
DATE	SUBJECT	LOCATION
01/26/24	Initial Report of a Water Outage	Cameron County
01/26/24	Final Report of a Water Outage	Cameron County
01/26/24 Update Report of a RV Park Evacuation due to Flooding		Liberty County

Informational Products Distributed by the State Operations Center

DATE	SUBJECT		
01/26/24	NWS West Gulf RFC: One Last Glancing Blow of PrecipitationThen Dry Weather		
01/26/24	NWS Brownsville: February to April Outlook for the Rio Grande Valley/Deep S. Texas Ranchlands: Temperature and Rainfall Trends Uncertain; Equal Chances for Wet or Dry, Warm or Cool		

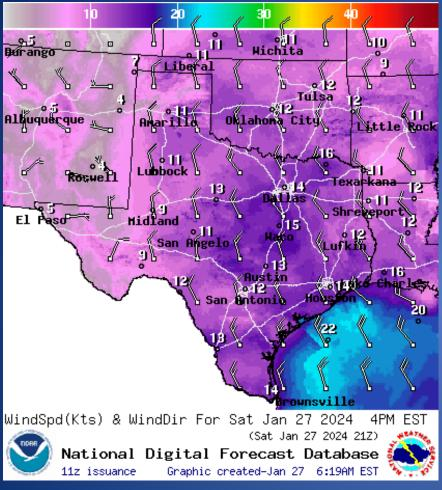
Weather Forecast



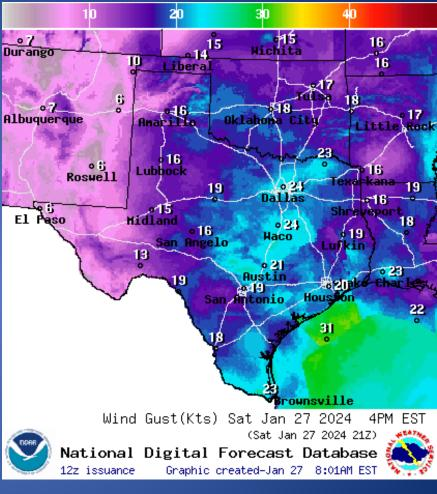


Lows

Weather Forecast

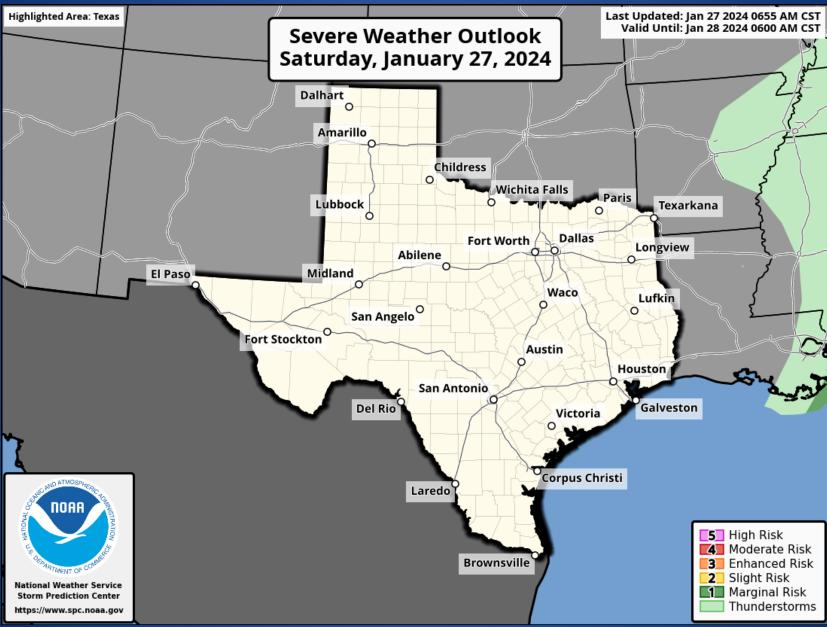


Wind Speeds



Gusts

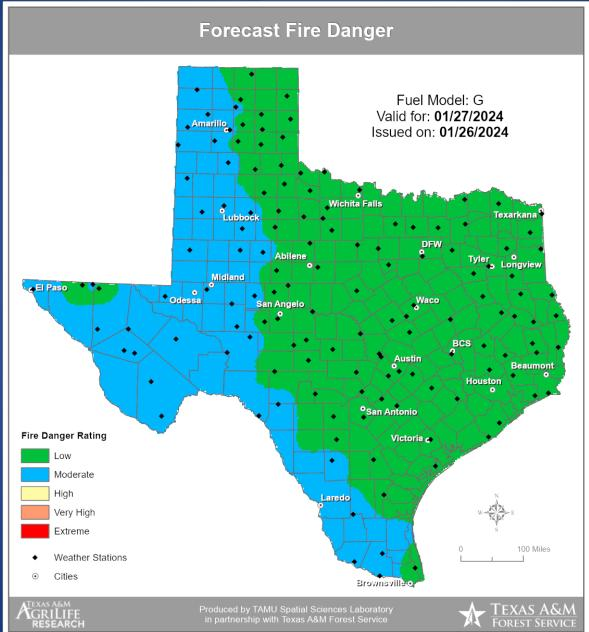
Hazardous Weather



Weather Warnings/Advisories Issued

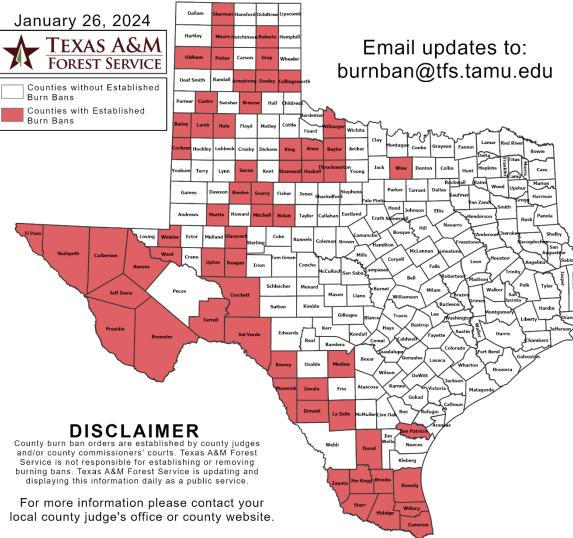
DATE	WARNING TYPE	LOCATION	
01/26/24	Flood Warning	Angelina, Brazoria, Cherokee, Fort Bend, Hardin, Harris, Hunt, Jasper, Liberty, Nacogdoches, Polk, Rockwall, and Tyler Counties	
01/26/24	Flood Advisory	Harris and Wichita Counties	
01/26/24	Severe Thunderstorm Warning	Coke, Jasper, Newton, Runnels and Tom Green Counties	

Fire Danger Forecast



Burn Ban

OUTDOOR BURN BANS

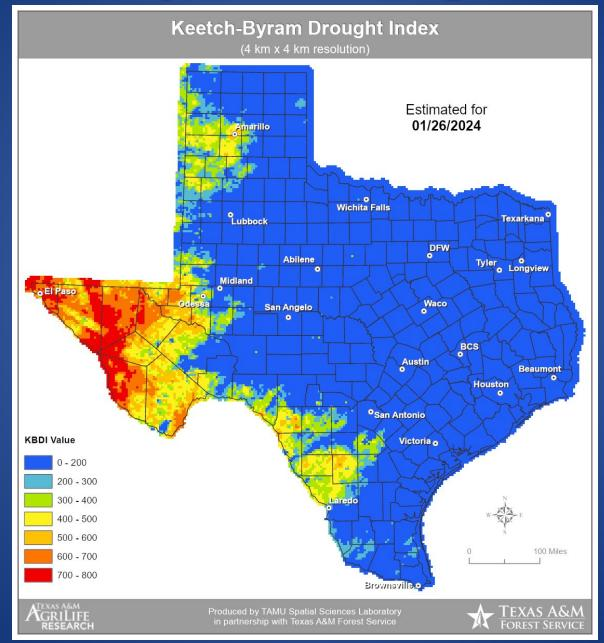


Counties with Burn Bans: 60

-	ounties v	VILLI DUITI	Dal13.00
	Armstrong	Hale	Presidio
	Bailey	Haskell	Reagan
	Baylor	Hidalgo	Reeves
	Borden	Hudspeth	Roberts
	Brewster	Jeff Davis	San Patricio
	Briscoe	Jim Hogg	Scurry
	Brooks	Kenedy	Sherman
	Cameron	King	Starr
	Castro	Kinney	Stonewall
	Cochran	Knox	Terrell
	Collingswort	hLamb	Throckmorton
	Crockett	La Salle	Upton
	Culberson	Martin	Val Verde
	Dimmit	Maverick	Ward
	Donley	Medina	Wilbarger
	Duval	Mitchell	Willacy
	El Paso	Moore	Winkler
	Garza	Nolan	Wise
	Glasscock	Oldham	Zapata
	Gray	Potter	Zavala

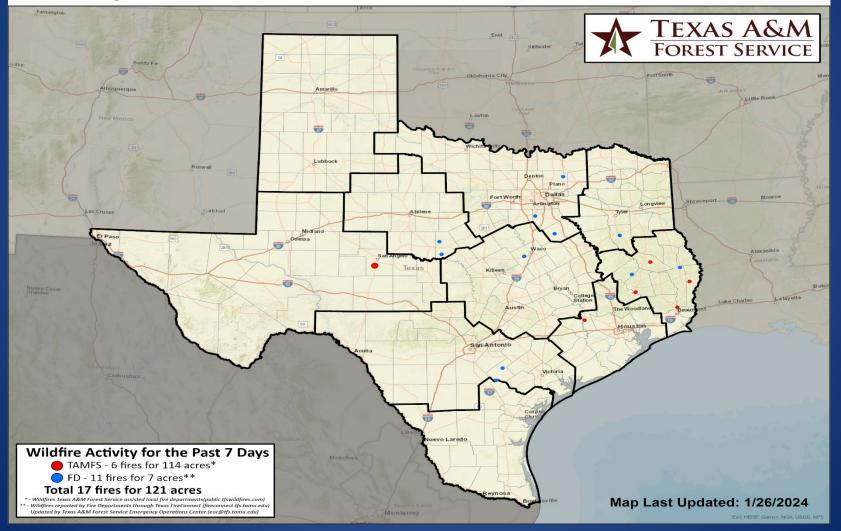
RED FLAG WARNINGS: www.weather.gov Additional map formats available at https://tfsweb.tamu.edu/Burnbans/

Keetch-Byram Drought Index



Fire Activity (*Last 24 Hours)

Report of 9 (no change) fires and 118 (no change) acres have been burned this year. There are 60 (no change) counties with burn bans. The Keetch–Byram Drought Index list contains 15 (no change) counties with an average over 400.



Training

DATES		TITLE	COURSE	LOCATION
01/20/24	02/03/24	Community Emergency Response Team (CERT) Course	G-317	San Marcos

Statewide Significant Events

DATES		LOCATION	EVENT
01/12/24	02/03/24	Fort Worth	Fort Worth Stock Show & Rodeo