





FEMA Region 6 Weather Threat Briefing Sunday, March 03, 2024

Disclaimer: The purpose of this briefing is to provide a <u>**Regional**</u> weather threat assessment and is meant as a general overview. County/Parish decision makers should consult their local NWS forecast offices for the latest detailed, local weather information. To find your local NWS forecast office, go to <u>www.weather.gov/srh</u>.



National Oceanic and Atmospheric Administration U.S. Department of Commerce





- Critical fire weather threat for E/NE NM, OK/TX Panhandles, and W OK through this evening with an elevated fire weather threat continuing on Monday
- Marginal risk for severe storms over SE OK, E/SETX, AR and LA on Monday afternoon into Tuesday morning with large hail/damaging winds the main threats
- Marginal risk for heavy rainfall over LA on Monday and SE LA on Tuesday
- Isolated minor river flooding in SETX and N LA





FEMA Region 6 Threat Matrix

Next 5 Days

	Sunday, Mar 3	Monday, Mar 4	Tuesday, Mar 5	Wednesday, Mar 6	Thursday, Mar 7
Severe Storms		SE OK, E/SE TX, AR, LA	SAR, ETX, LA (A.M.)		
Heavy Rain / Flash Flooding		LA	SE LA		
Fire Weather	E/NE NM, OK/TX Panhandles W OK	E/NE NM, OK/TX Panhandles W OK			
Cold					
Winter Weather					
River Flooding	SETX, N LA	SETX, N LA	SETX, N LA	SETX, N LA	SETX, N LA

No Weather Threats Expected
Very Common – Happens Often
Common – Happens Frequently
Uncommon – A Few Times a Year
Rare – Once Every 1-5 Years
Very Rare – Once Every 5-10 Years



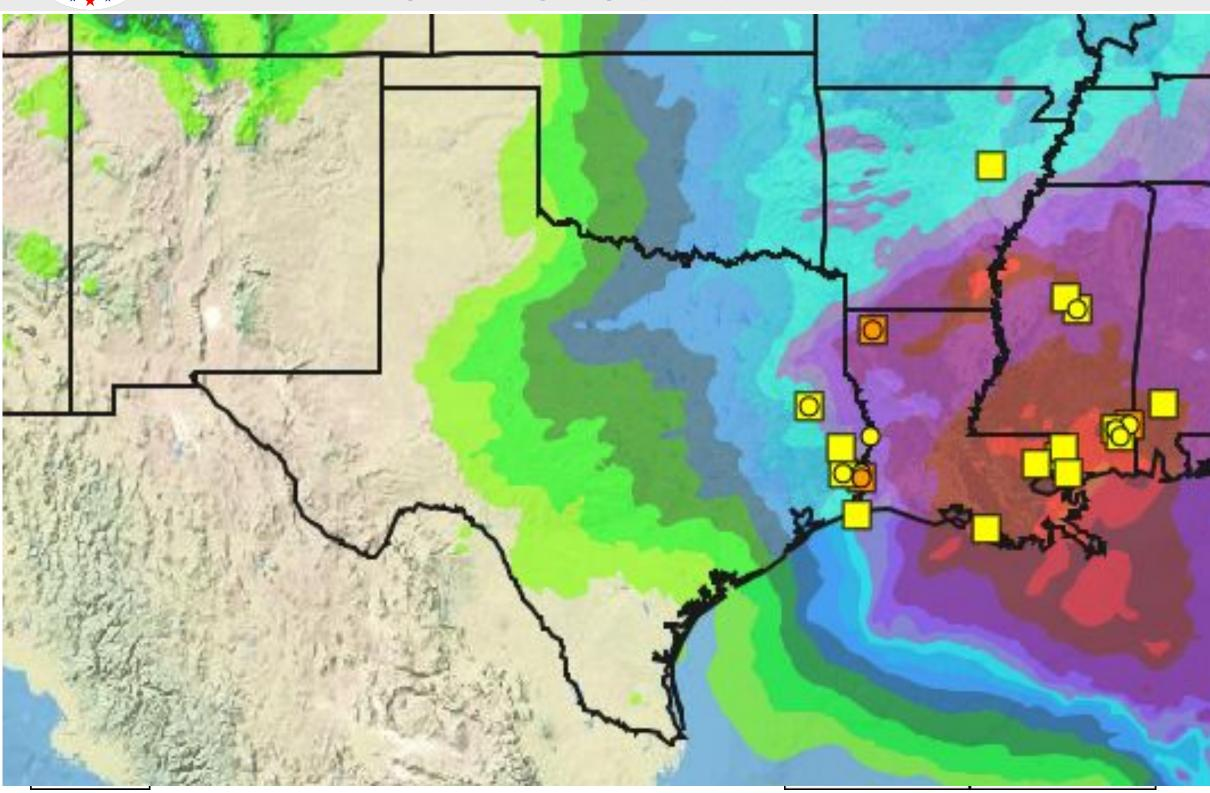
National Oceanic and Atmospheric Administration U.S. Department of Commerce *Threat levels are based on FEMA Region 6 criteria.

For more details on the colors in the threat matrix refer to the last slide in this briefing.

State or local threat level criteria may differ.*



Note: Even though the image displays 5 days of forecasted rainfall, river forecasts only include 1-2 days of rainfall



See <u>http://water.weather.gov/ahps</u> for latest river flooding

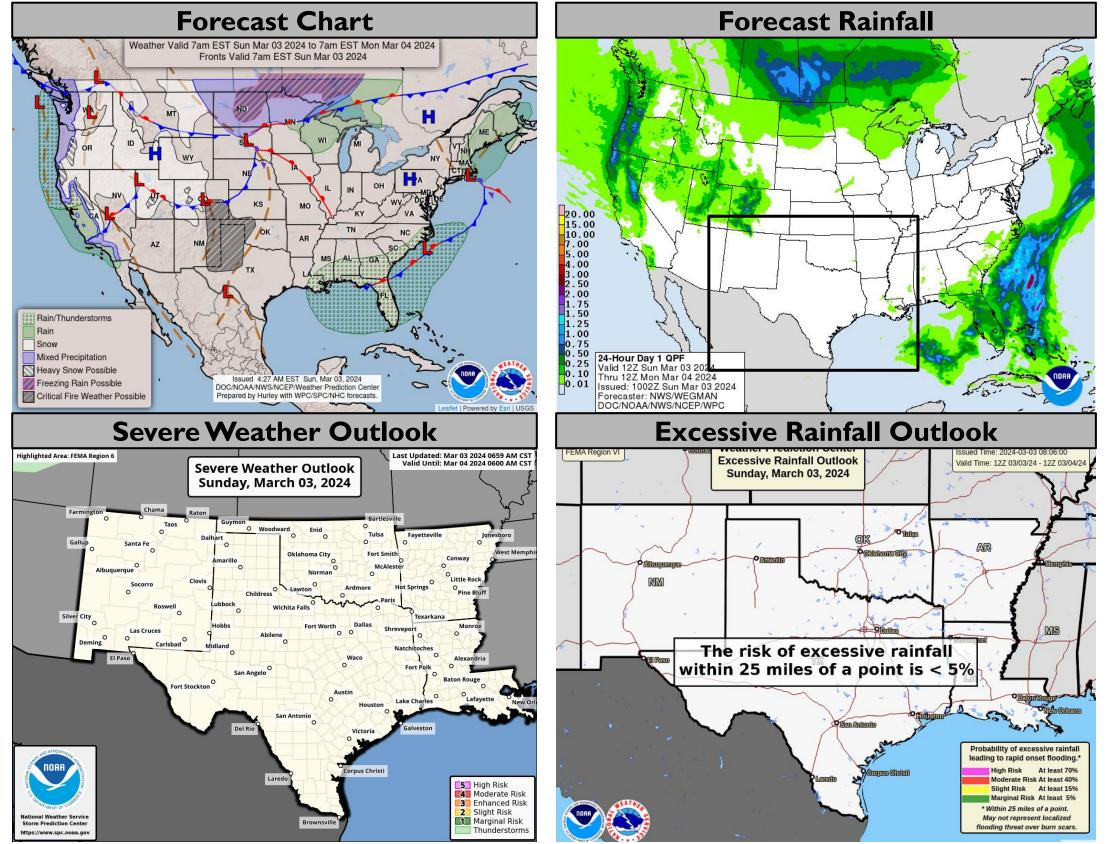


National Oceanic and Atmospheric Administration U.S. Department of Commerce

Isolated minor river flooding in SE TX and N LA. No significant impacts to structures or population.



Today's Weather





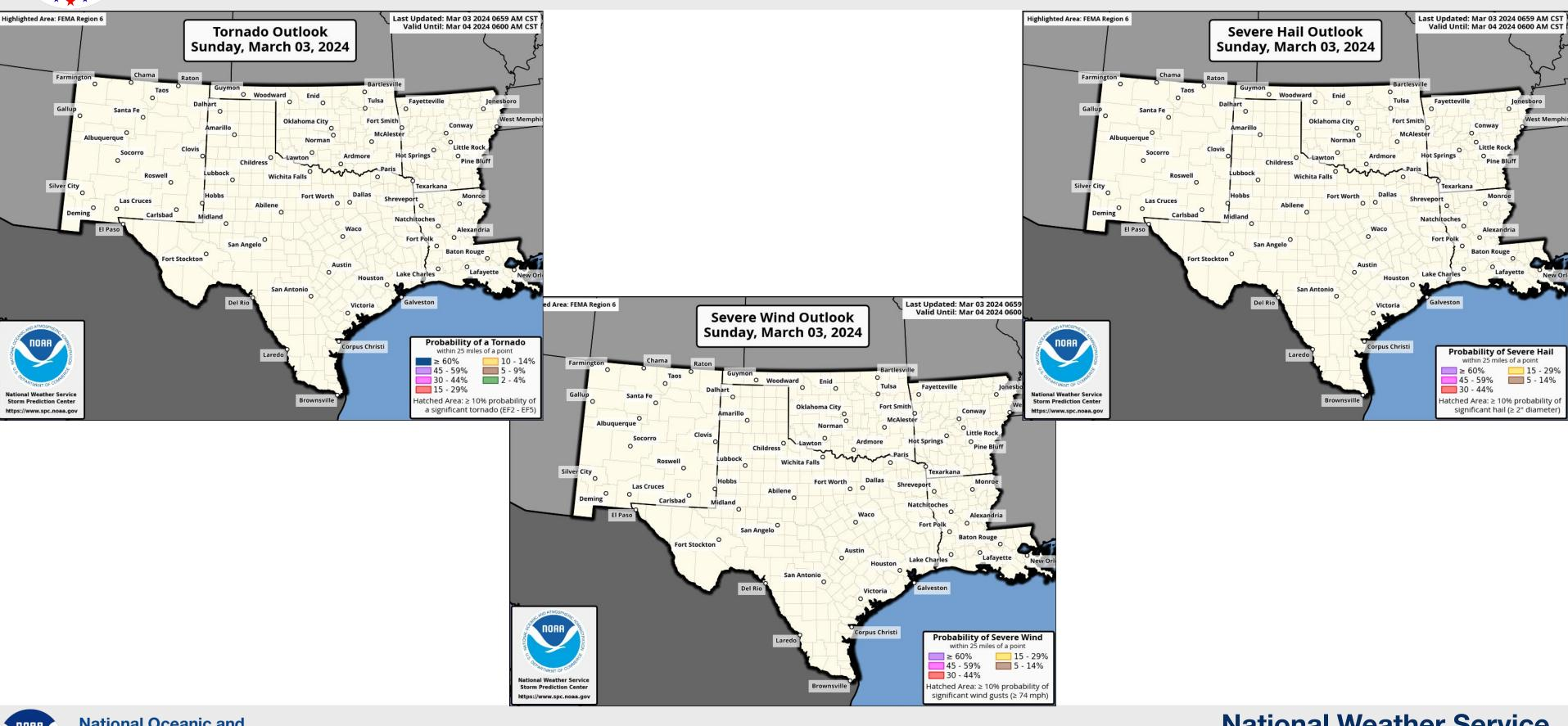
National Oceanic and Atmospheric Administration

U.S. Department of Commerce

Critical fire weather conditions over E/NE NM, OK/TX Panhandles, W OK



Today's Tornado & Severe Wind / Hail Probabilities

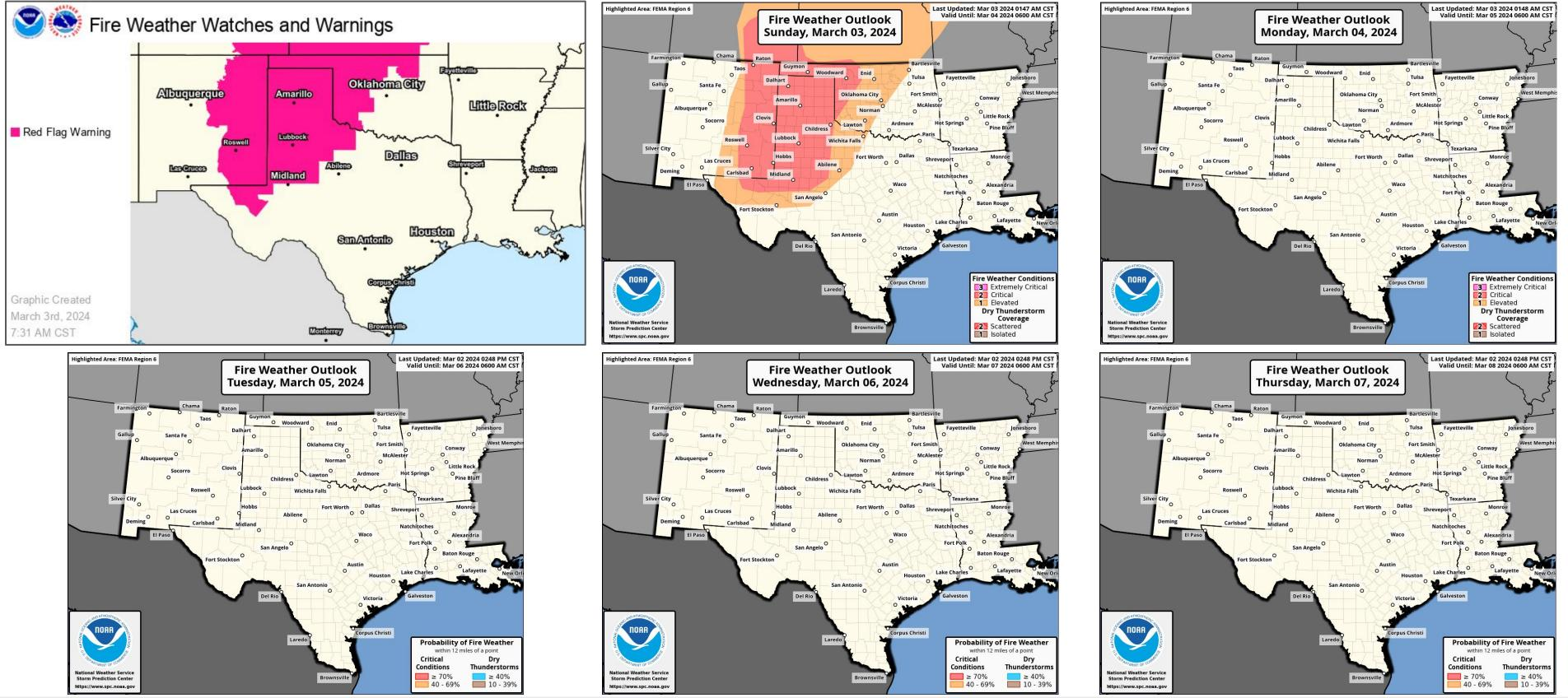




March 3, 2024



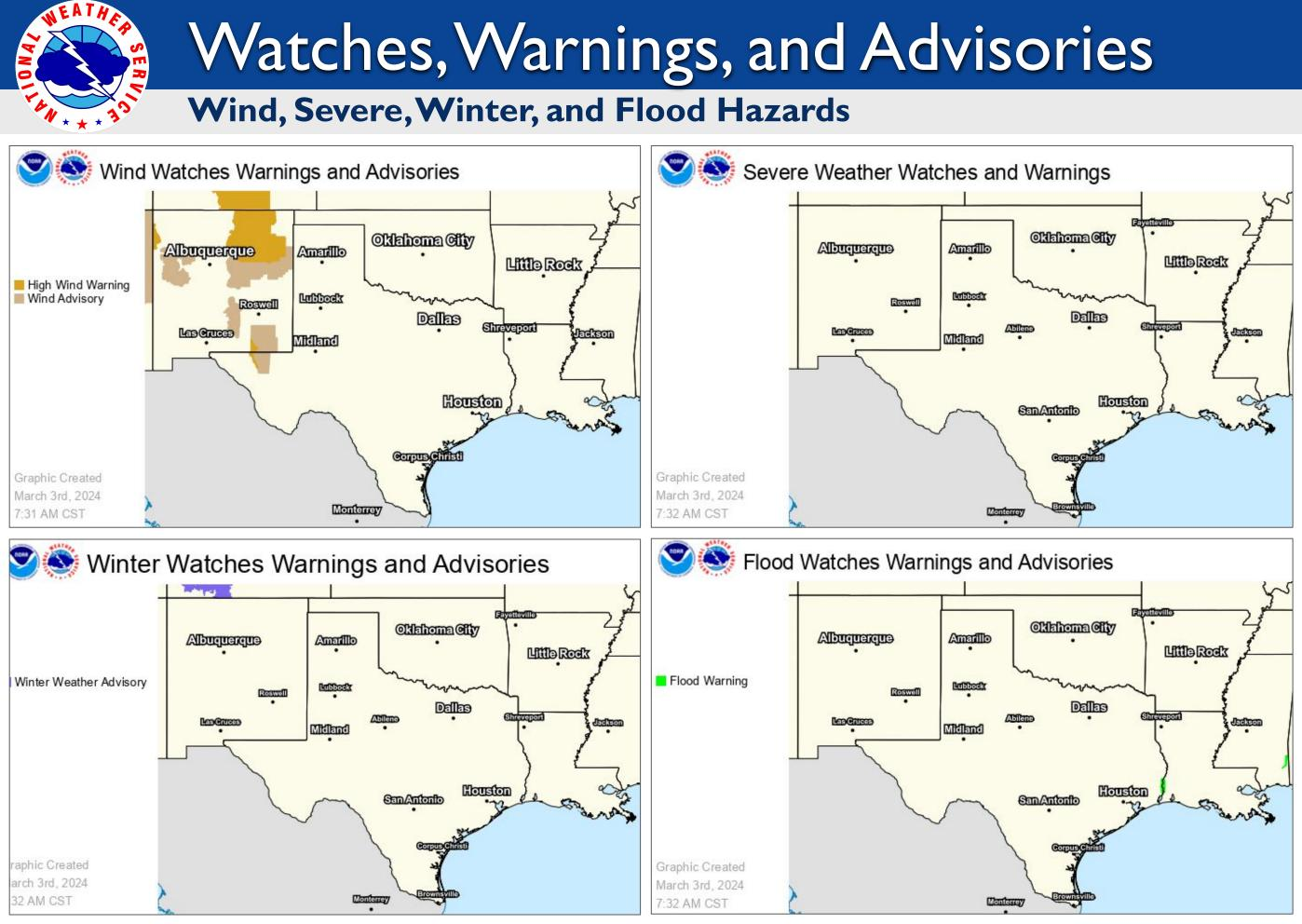
Fire Weather Outlooks





National Oceanic and Atmospheric Administration

U.S. Department of Commerce





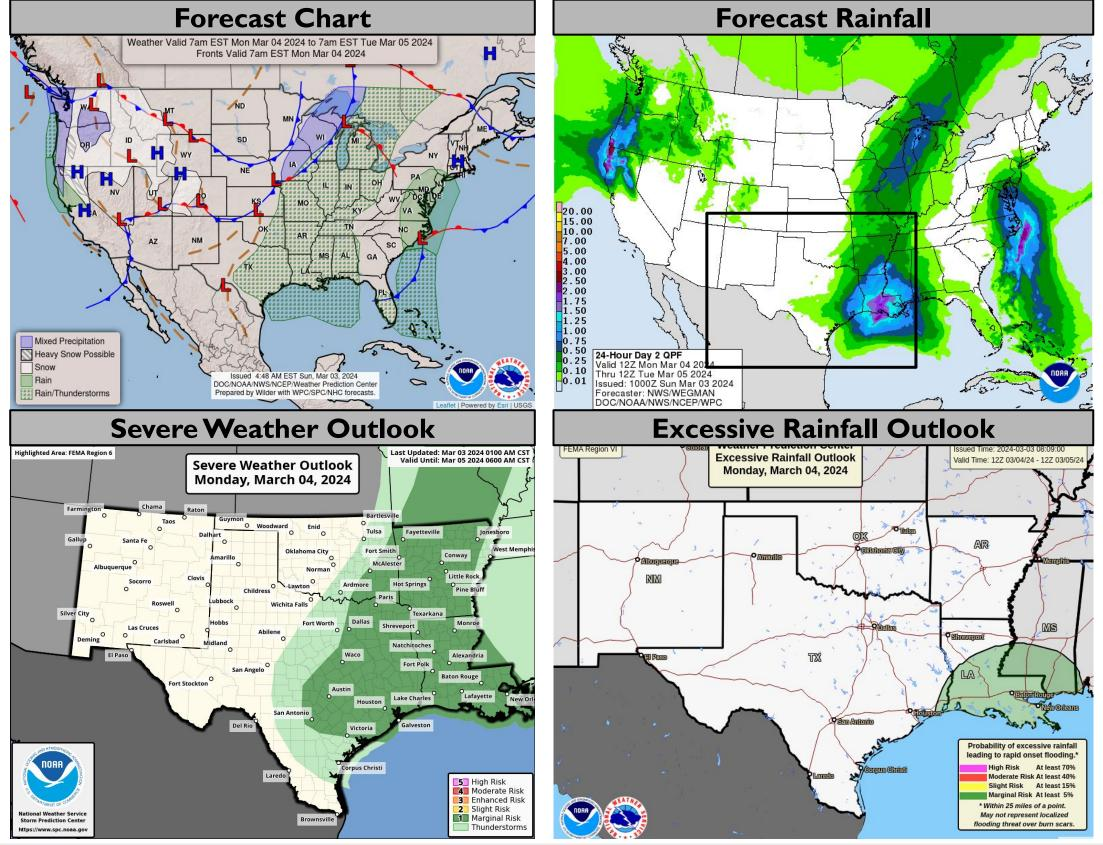
National Oceanic and Atmospheric Administration

U.S. Department of Commerce

High Wind Advisories/Warnings over NM with blowing dust possible



Tomorrow's Weather





National Oceanic and Atmospheric Administration

U.S. Department of Commerce

Elevated fire weather conditions over E/NE NM, OK/TX Panhandles, W OK

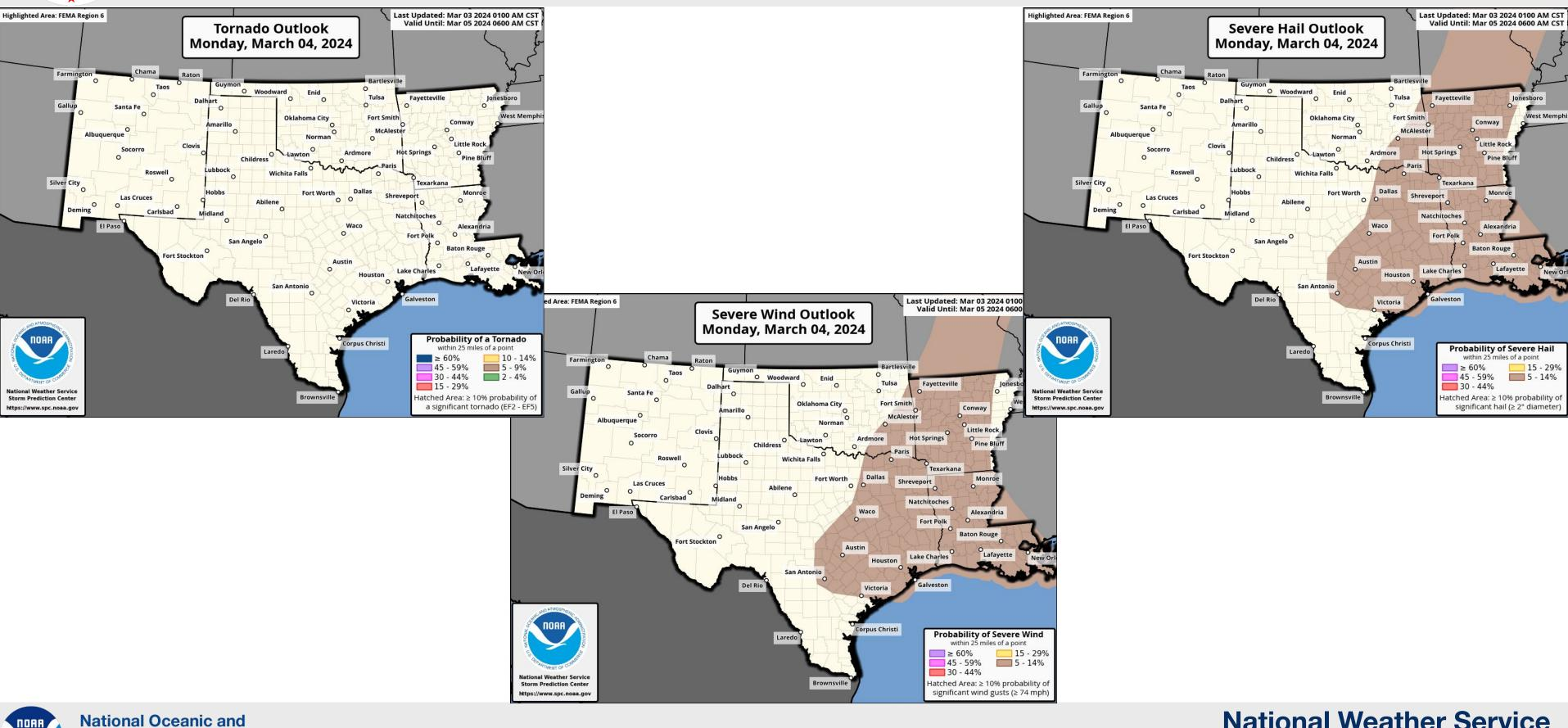
Marginal risk for severe storms over SE OK, E/SE TX, AR and LA

with damaging winds/hail the main threats

Marginal risk for heavy rainfall over LA



Tomorrow's Tornado & Severe Wind / Hail Probabilities

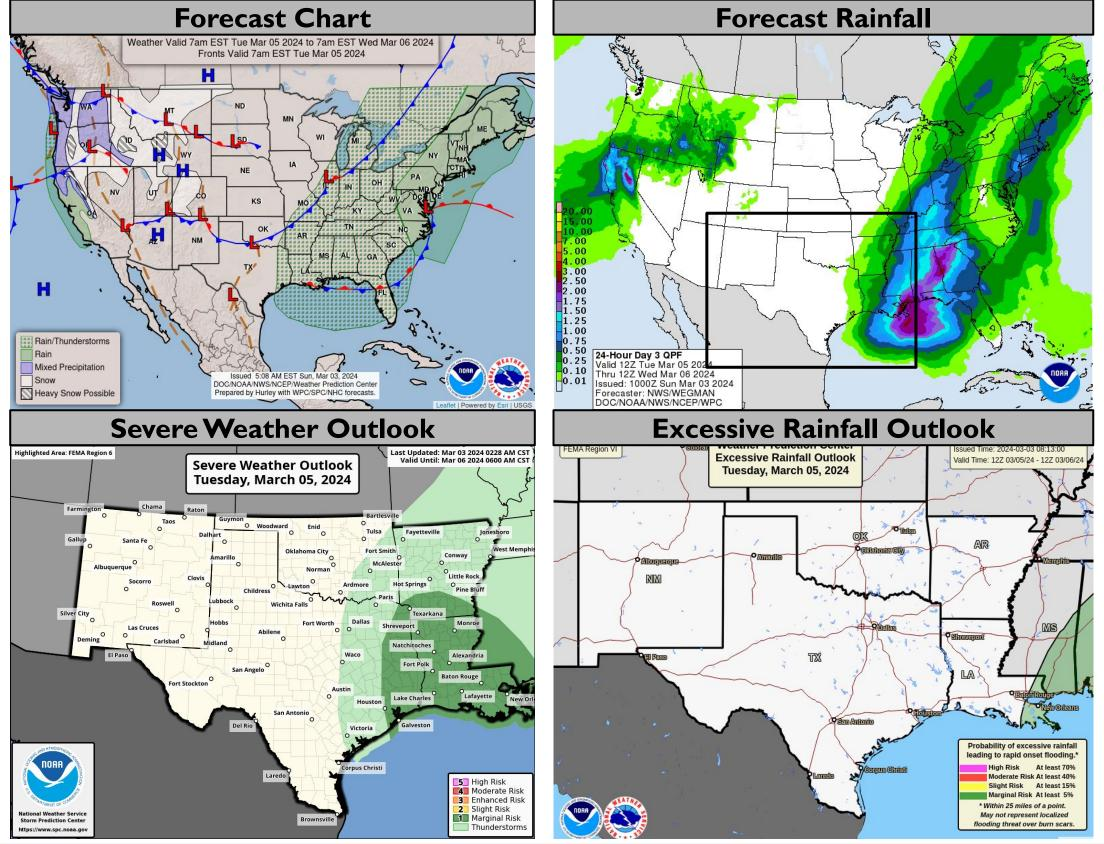


Atmospheric Administration

U.S. Department of Commerce



Tuesday's Weather





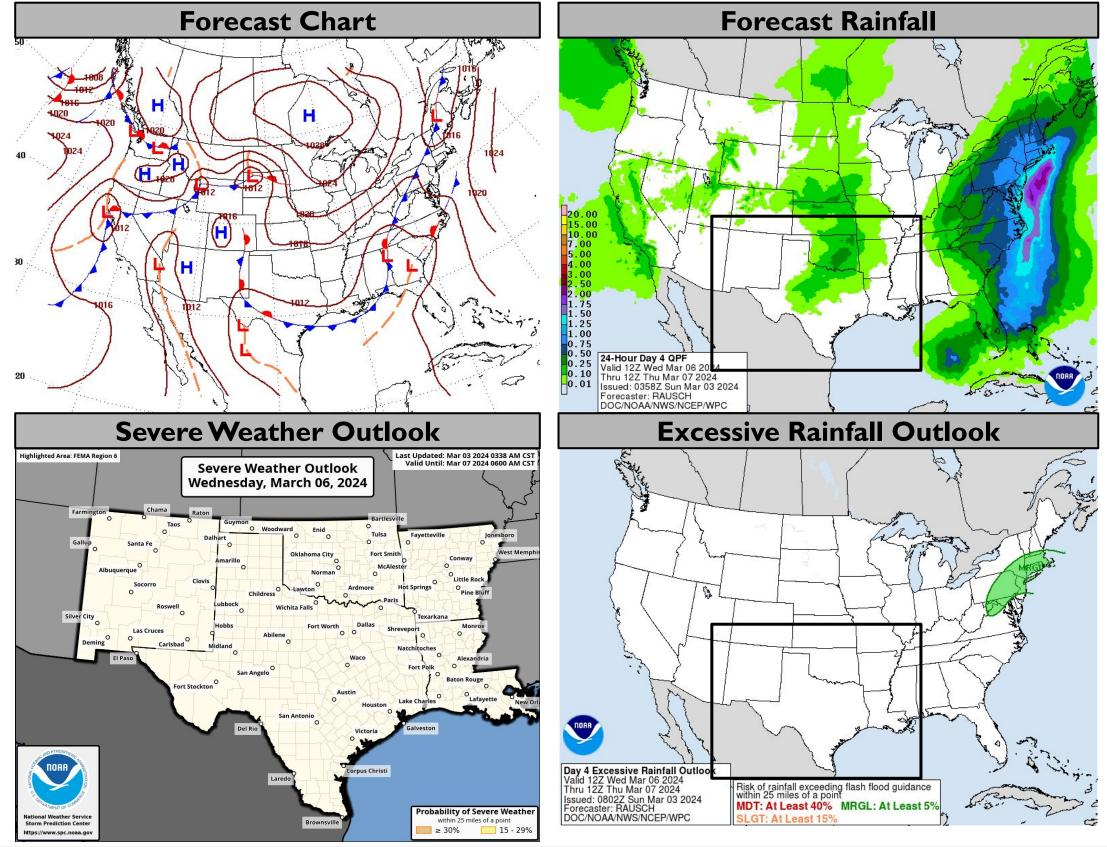
National Oceanic and Atmospheric Administration

U.S. Department of Commerce

Marginal risk for severe storms over E/SETX, S AR and LA in the morning with damaging winds/hail the main threats



Wednesday's Weather





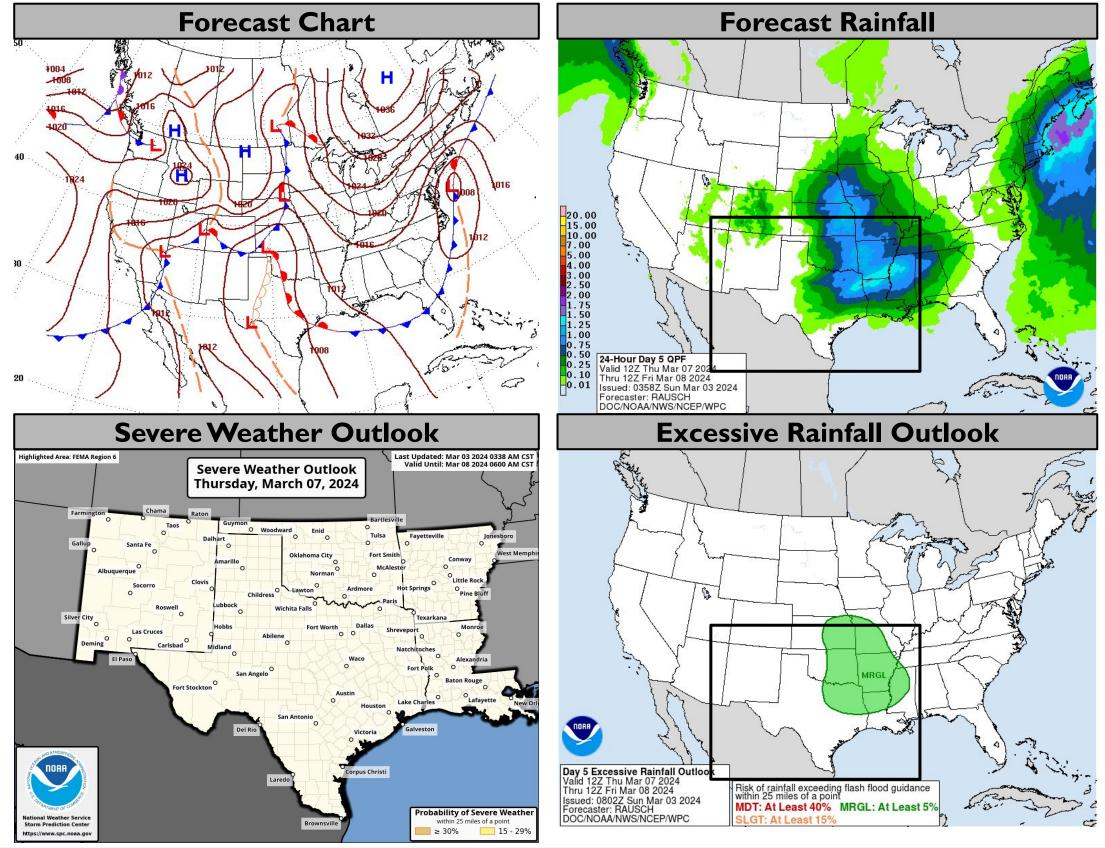
National Oceanic and Atmospheric Administration

U.S. Department of Commerce

No significant weather expected.



Thursday's Weather





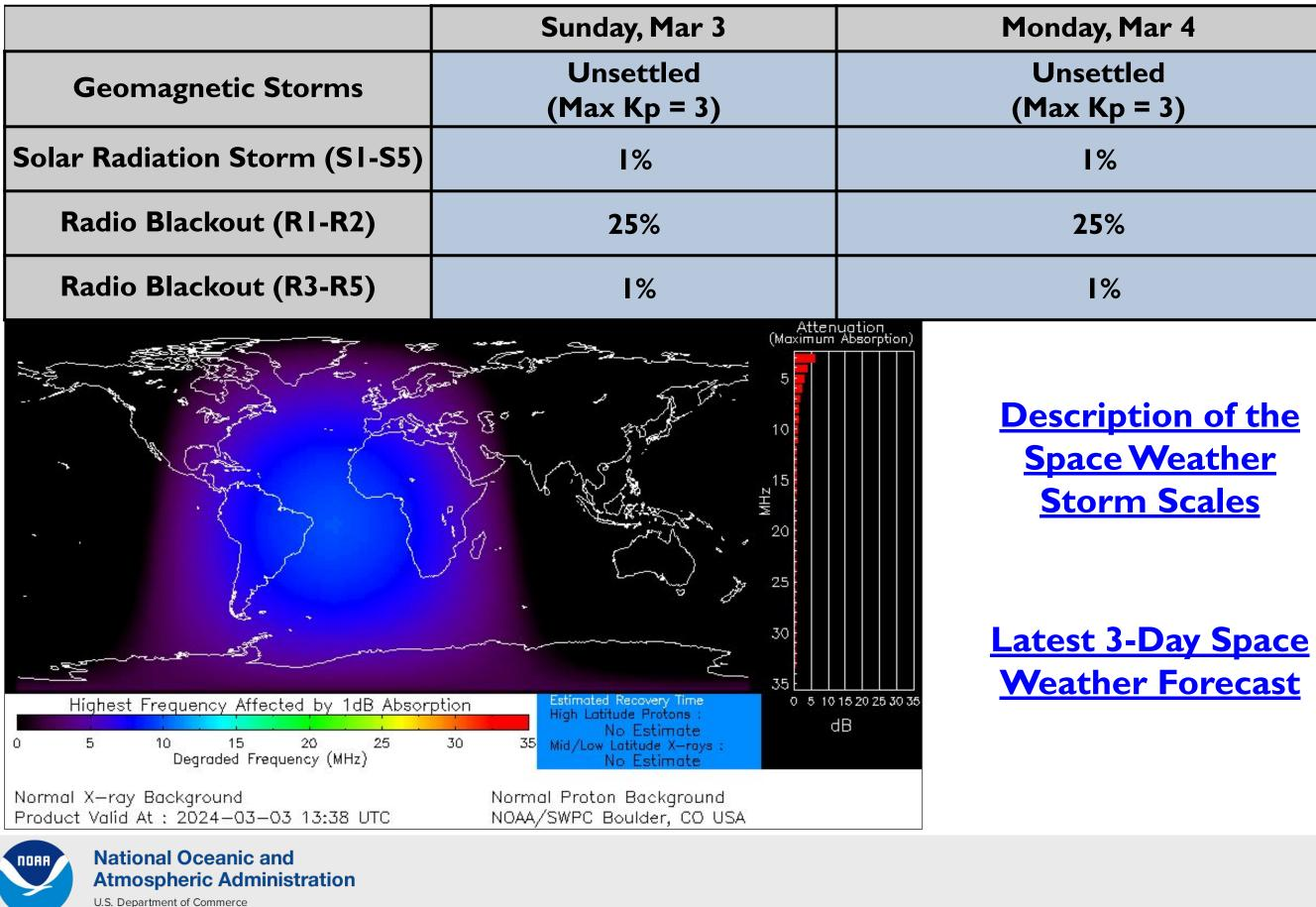
National Oceanic and Atmospheric Administration

U.S. Department of Commerce


No significant weather expected.



Space Weather 3-Day Forecast



4	Tuesday, Mar 5
	Quiet (Max Kp = 2)
)	(Max Kp = 2)
	١%
	25%
	١%



	Weather "Threat" Matrix					
Color	Definition	Criteria				
Green	Very Common Safety: Rarely a Direct Threat to Life and Property Impact Potential: Typically Results in Little to No Inconvenience to Daily Routines	Severe: Marginal Risk from SPC Flooding: Minor flooding expected over localized areas Tropical: None Fire Weather: No Watches/Warnings, fuel moisture above 10% or green up active	 Thunder afternoo knock d Someth in a part storms i 			
Yellow	Somewhat Common – Happens Frequently Safety: Rarely a Direct Threat to Life and Property Impact Potential: Typically Results in Some Inconvenience to Daily Life	Severe: Slight Risk from SPC Flooding: Nuisance flooded expected for a widespread area, or Minor flooding expected over isolated areas Tropical: A weak tropical wave expected to move towards or near any coastline Fire Weather: Red Flag Watches/Warnings and/or SPC outlines enhanced or critical fire outlook	 2-3 inch AL today street fl Scattere two torn reports ~1" hail 			
Orange	Uncommon – A Few Times a Year Safety: Often Threatening to Life and Property, Some Damage Unavoidable Impact Potential: Typically Results in Minor Disruption to Daily Life	Severe: Enhanced Risk from SPC Flooding: Minor flooding expected over a widespread area (including urban locations), or Moderate flooding expected over isolated areas Tropical: A Tropical Storm expected to move towards or near any coastline Fire: Critical fire outlook for more than 2 consecutive days, Warnings for 2 or more consecutive days, D3-D4 drought conditions	 A snow/ through tomorro Numero tornado reports damagin Some la advertis 			
Red	Rare – Once every 1-5 Years Safety: Extensive Property Damage Likely, Life Saving Actions Also will be Needed Impact Potential: Will likely result in Large Disruption to Daily Life	Severe: Moderate Risk from SPC Flooding: Moderate flooding expected over a widespread area (including urban locations) Tropical: A Hurricane expected to move towards or near any coastline Fire: Large areas of critical conditions for 2 or more days, Warnings for 3 or more days, Severe to extreme drought	 A Catego towards Widesport tornado destruct Large fin with critic expected 			
Purple	Very Rare – Once Every 5-10 Years Safety: Property Damage Unavoidable, Immediate Action to Save Life will be Needed Impact Potential: Typically results in Long-Lived Widespread Major Disruption to Daily Life	Severe: High Risk from SPC Flooding: Major flooding expected over a widespread area (including urban locations) Tropical: A Major Hurricane (Cat3 or greater) expected to move towards or near any coastline Fire: Large area of critical conditions for 2 or more days, Warnings for 3 or more days, long term (months) of severe to extreme drought	 A Categ the Care and dan tomorre Widespi tornado lived, ve intense 			

Example(s)

torms expected over MS this n; a few may produce winds to wn a few trees

g that happens almost every day cular season such as sea breeze FL

s of rainfall expected over central and tonight; some minor (brief) oding possible

severe storms possible, one or adoes expected, along with

f strong winds/wind damage and

leet mix is expected to move or near the Atlanta area or morning; travel impacts likely is severe storms possible, a few is possible along with several if wind damage along with ghail

ge fires reported, burn bans d, critical conditions expected

ry 1 hurricane will be moving the NE Gulf in the next few days ad severe storms likely, strong s, widespread wind damage, and ve hail

s ongoing throughout the area al fire weather conditions to continue

ry 4 hurricane is headed towards inas; major storm surge, flooding aging winds anticipated to begin v

ad severe storms expected, outbreak probable with longy widespread and particularly

y widespread and par corms

Criteria for the color codes in this briefing is to the left, please provide any feedback to

sr-srh.roc@noaa.gov



National Weather Service

Southern Region Headquarters Regional Operations Center Fort Worth, TX





ters

Facebook: NWSSouthern

Twitter: NWSSouthern