



# Prepared by Mark Wiley

# FEMA Region 6 Weather Threat Briefing

Wednesday, March 13, 2024

**Disclaimer:** The purpose of this briefing is to provide a <u>Regional</u> weather threat assessment and is meant as a general overview. County/Parish decision makers should consult their local NWS forecast offices for the latest detailed, local weather information.

To find your local NWS forecast office, go to <u>www.weather.gov/srh</u>.





# Summary of the Upcoming Week

- Critical/extremely critical fire weather conditions today across E NM, WTX,W OK.
- Marginal risk of severe thunderstorms across OK and NTX today.
- Slight to enhanced risk of severe thunderstorms with heavy rain across E OK, NETX, AR, N LA developing Thursday.
  - Very large hail/damaging wind/isolated tornado threat from late afternoon into late Thursday night/early Friday morning.
- Marginal risk of severe storms with heavy rain from ETX and LA on Friday with heavy rain threat continuing over SETX/W LA on Saturday.
- Minor river flooding lingers in NW/SE LA.





# FEMA Region 6 Threat Matrix

**Next 5 Days** 

	Wednesday, Mar 13	Thursday, Mar 14	Friday, Mar 15	Saturday, Mar 16	Sunday, Mar 17	
Severe Storms	OK, NTX	E OK,W AR	ETX, LA			
		N/NETX, NW LA,AR	<b>,</b>			
Heavy Rain / Flash Flooding		SE OK, NETX, AR, N LA	ETX, SE AR, LA	SETX,W LA		
Fire Weather	E NM,WTX,W OK					
Cold						
Winter Weather	NM	NM	NM			
River Flooding	NW/SE LA	NW/SE LA	NW/SE LA	NW/SE LA	NW/SE LA	
No Weather Threats Expected						
Very Common - Happens Often  *Threat levels are based on FEMA Region 6 criteria.						
Common – Happens Frequently						
Uncommon – A Few Tin	nes a Year	State or local threat level criteria may differ.*				

For more details on the colors in the threat matrix refer to the last slide in this briefing.



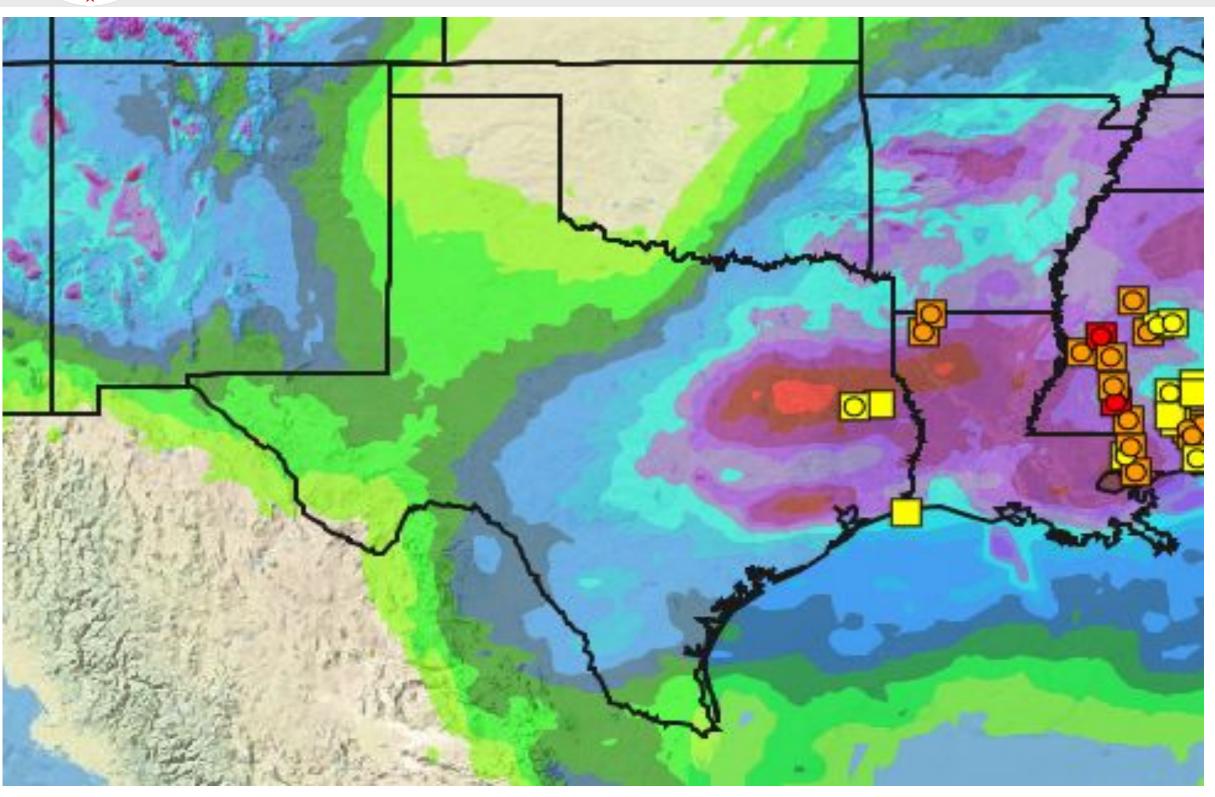
Rare - Once Every I-5 Years

**Very Rare – Once Every 5-10 Years** 



#### 5-Day Precipitation Forecast & River Flood Status

Note: Even though the image displays 5 days of forecasted rainfall, river forecasts only include 1-2 days of rainfall



Minor river flooding in

NW LA and SE LA.

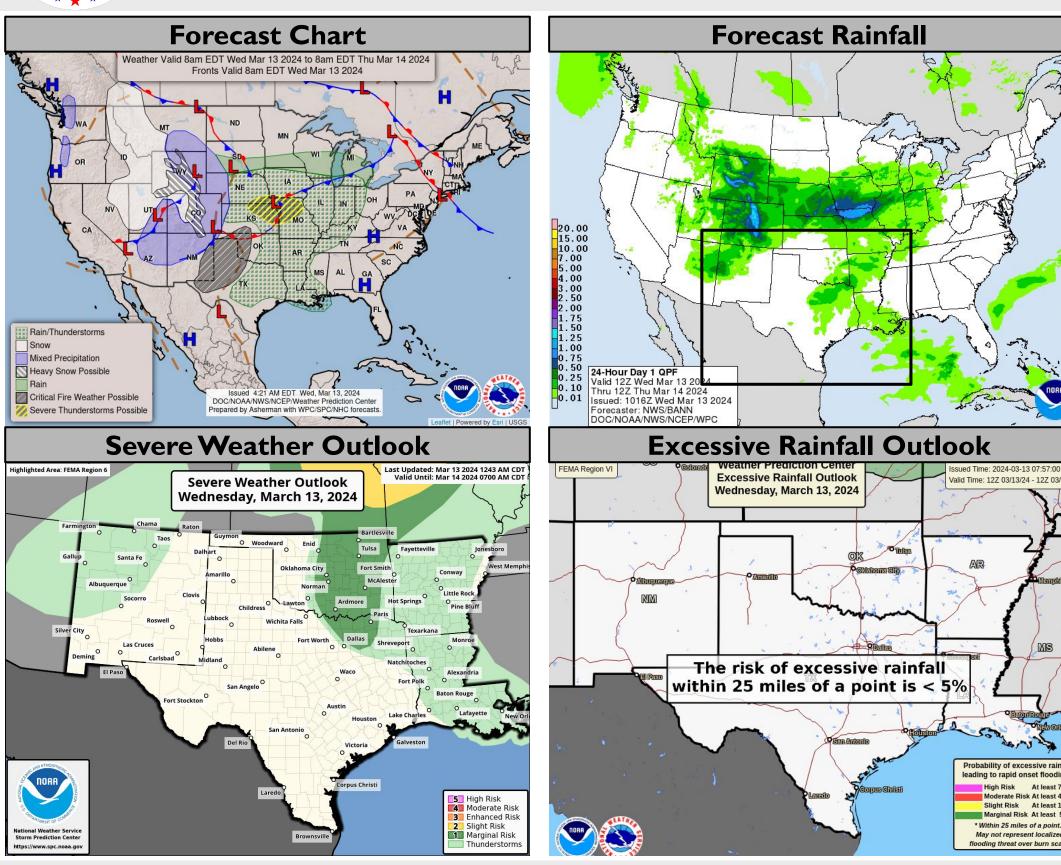
Approximately 20 homes
threatened near the gauge along
the Pearl River in SE LA.

See <a href="http://water.weather.gov/ahps">http://water.weather.gov/ahps</a> for latest river flooding





## Today's Weather



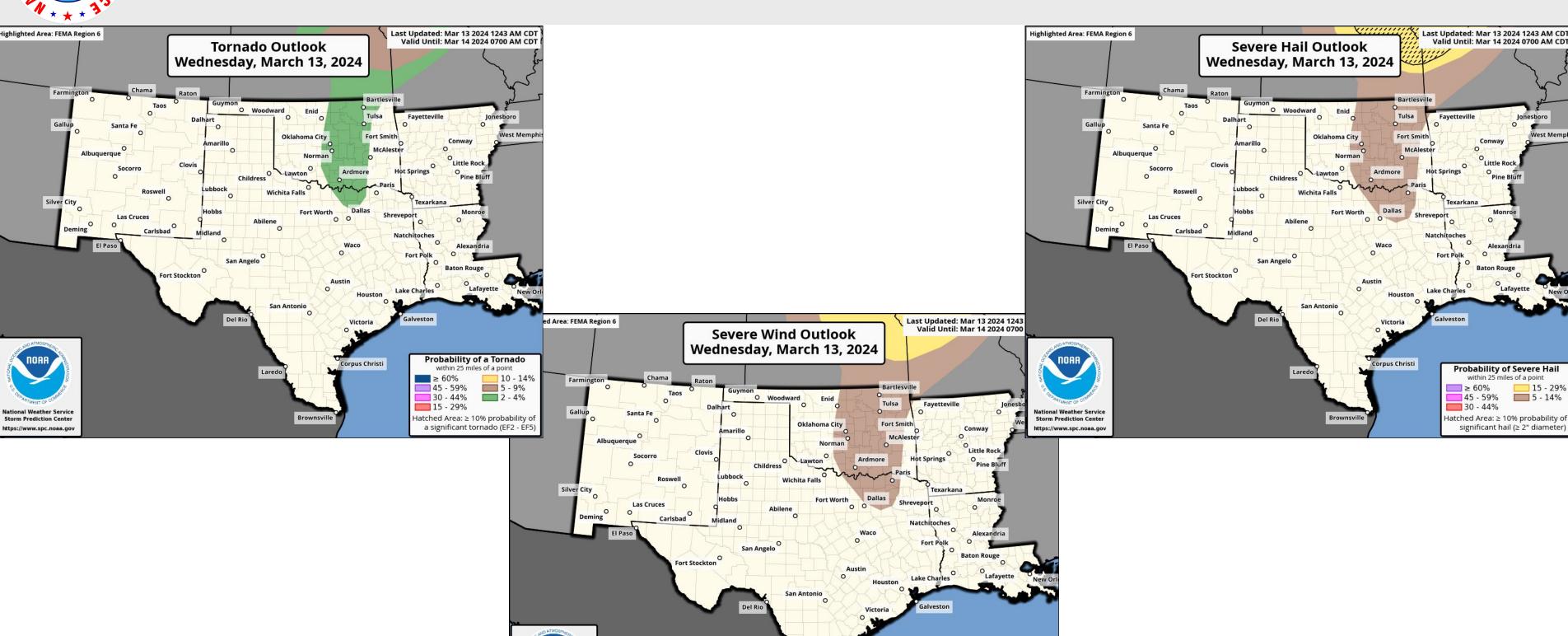
Critical/Extremely critical fire weather conditions over E NM, W TX, W OK.

Marginal risk of severe storms in E OK, NTX.



#### Today's Tornado & Severe Wind / Hail Probabilities

March 13, 2024



≥ 60%

45 - 59% 30 - 44%

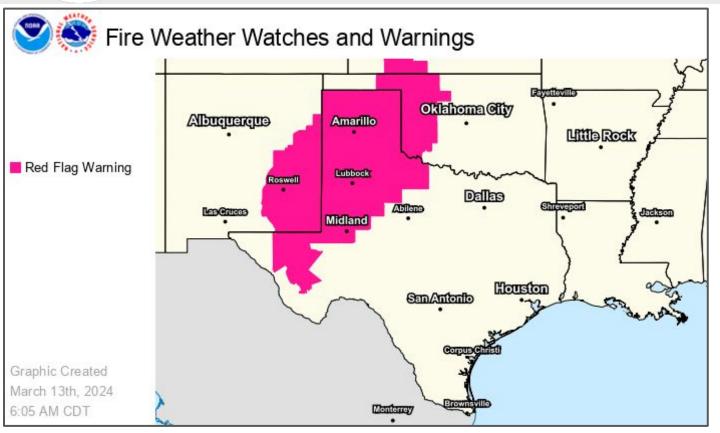
Hatched Area: ≥ 10% probability o

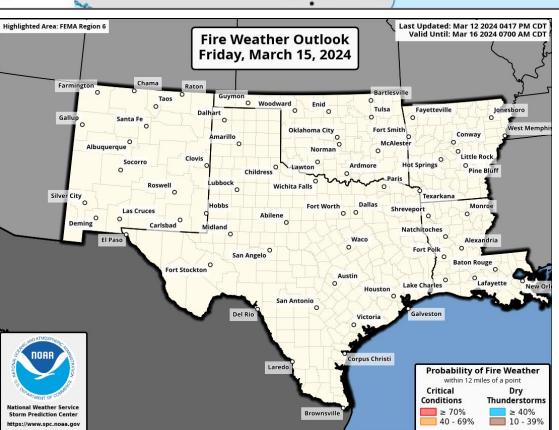
15 - 29% 5 - 14%

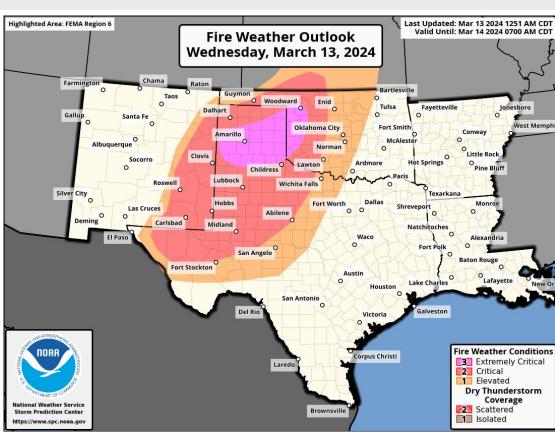


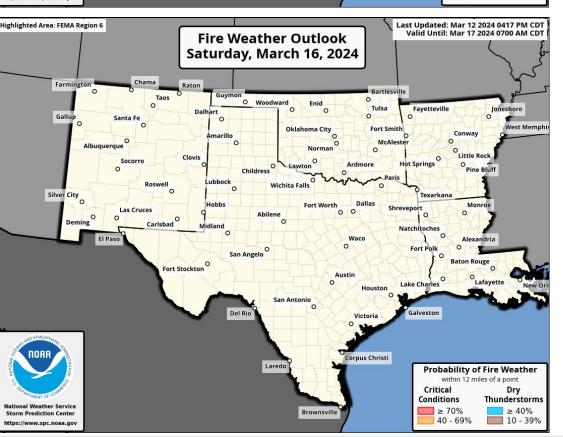


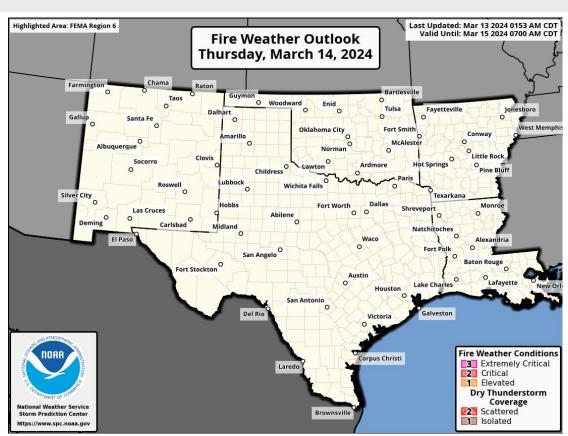
#### Fire Weather Outlooks

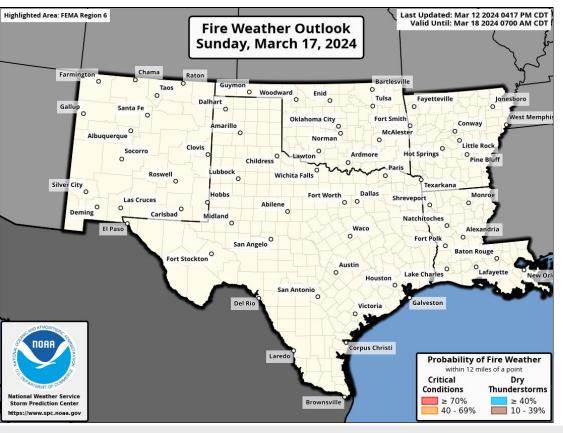












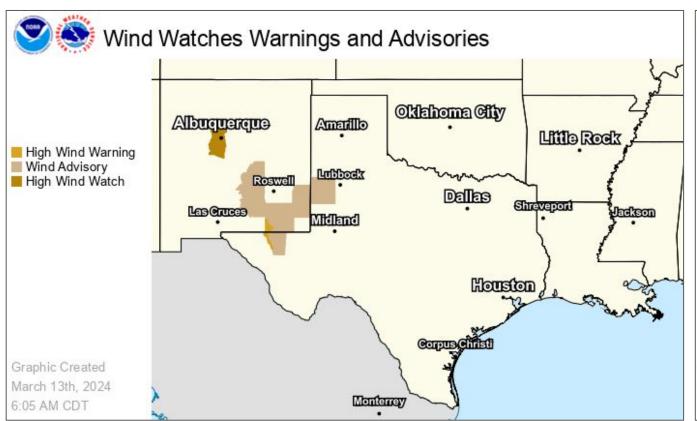


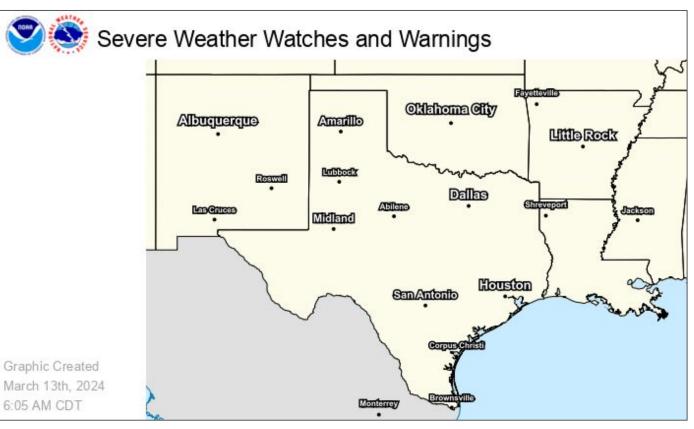
National Weather Service Southern Region



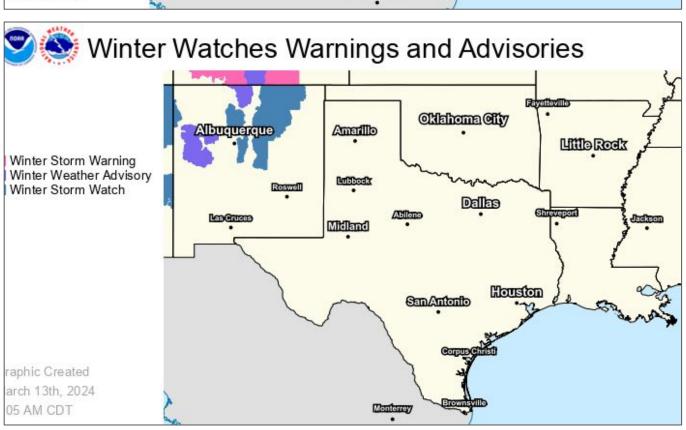
# Watches, Warnings, and Advisories

#### Wind, Severe, Winter, and Flood Hazards





High Wind
Advisories/Warnings
over NM,WTX with
blowing dust possible

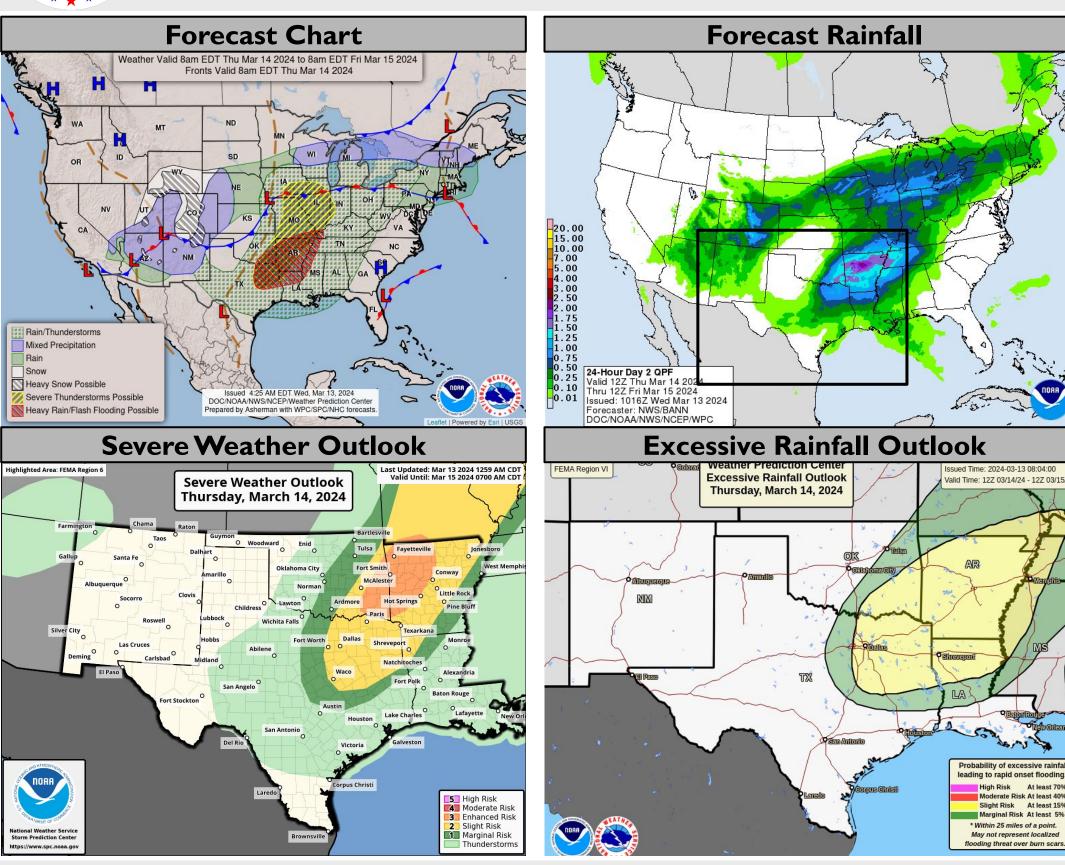








#### Tomorrow's Weather

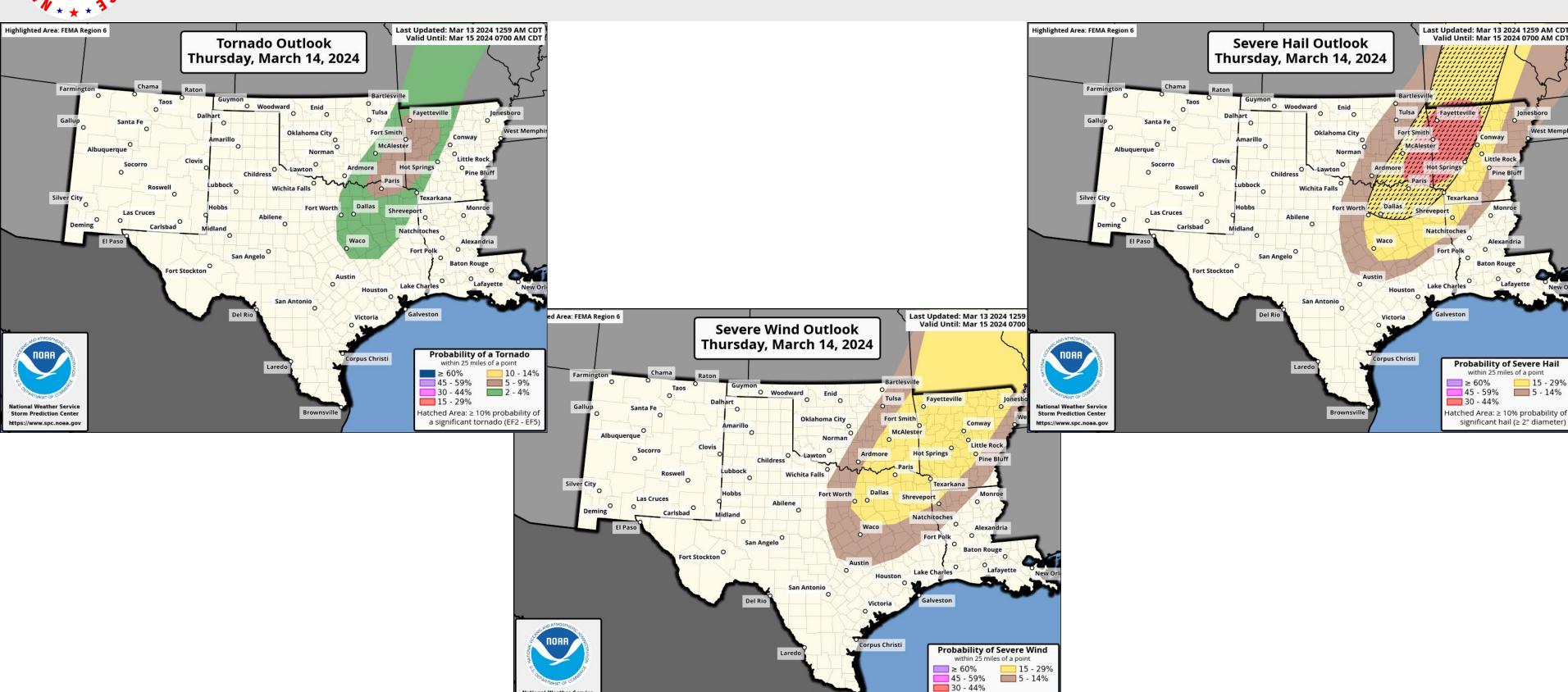


Slight to enhanced risk of severe thunderstorms across E OK, N/NE TX, AR, NW LA. Very large hail/damaging wind/isolated tornado threat from late afternoon into late Thursday night.

Slight risk of heavy rain/flash flooding across SE OK, NETX, AR, N LA.



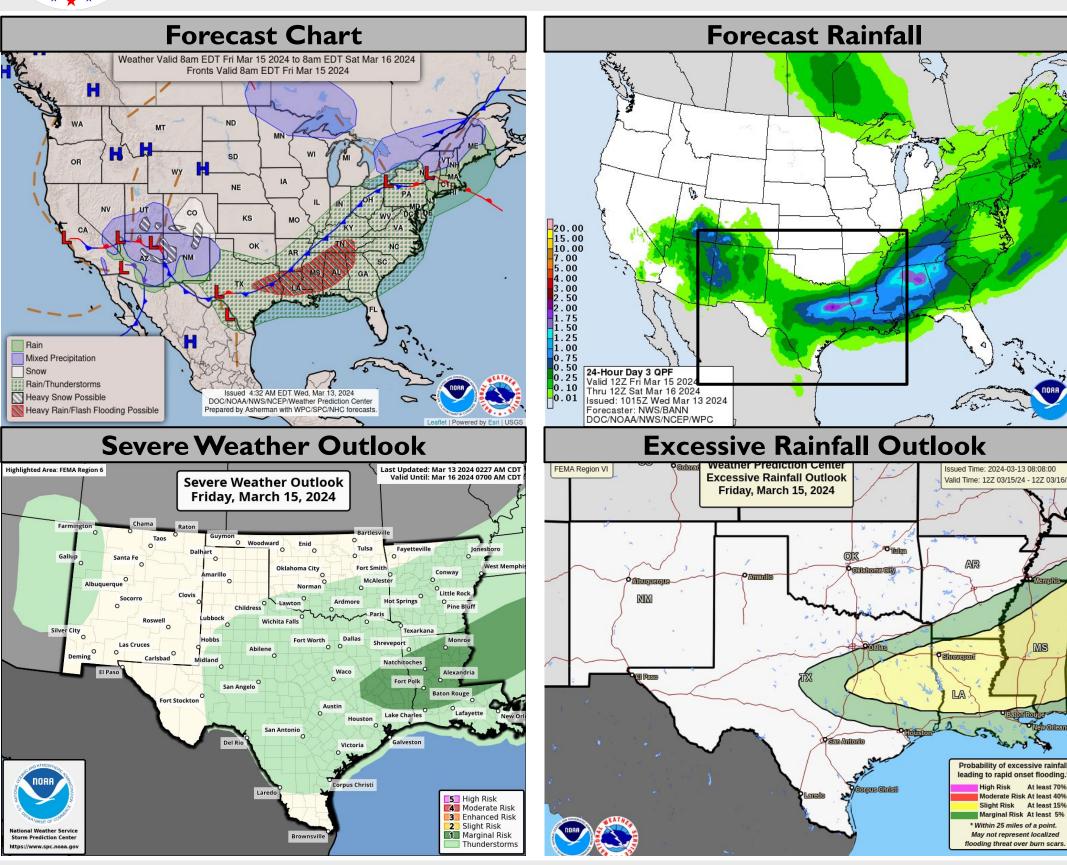
#### Tomorrow's Tornado & Severe Wind / Hail Probabilities



Hatched Area: ≥ 10% probability of



# Friday's Weather

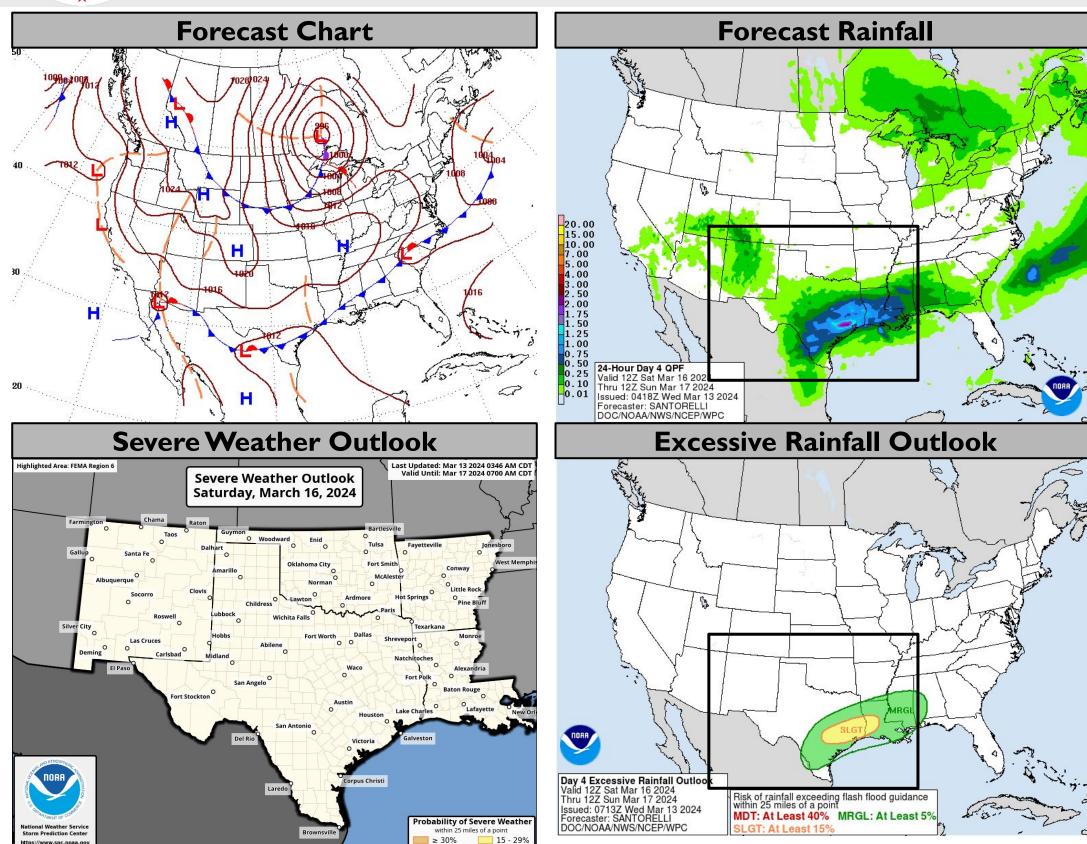


Slight risk for heavy rain/flash flooding across ETX, SEAR, LA.

Marginal risk for severe storms over ETX, LA



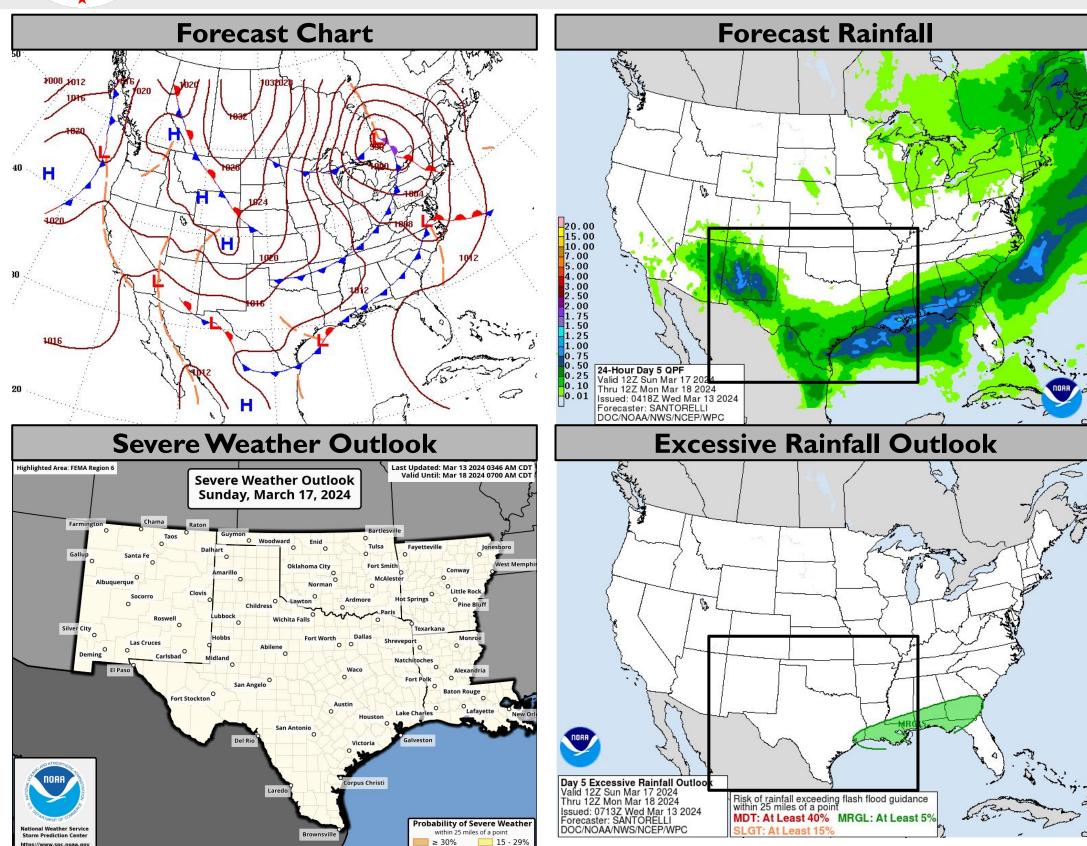
# Saturday's Weather



Slight risk for heavy rain/flash flooding across SETX,W LA.



# Sunday's Weather

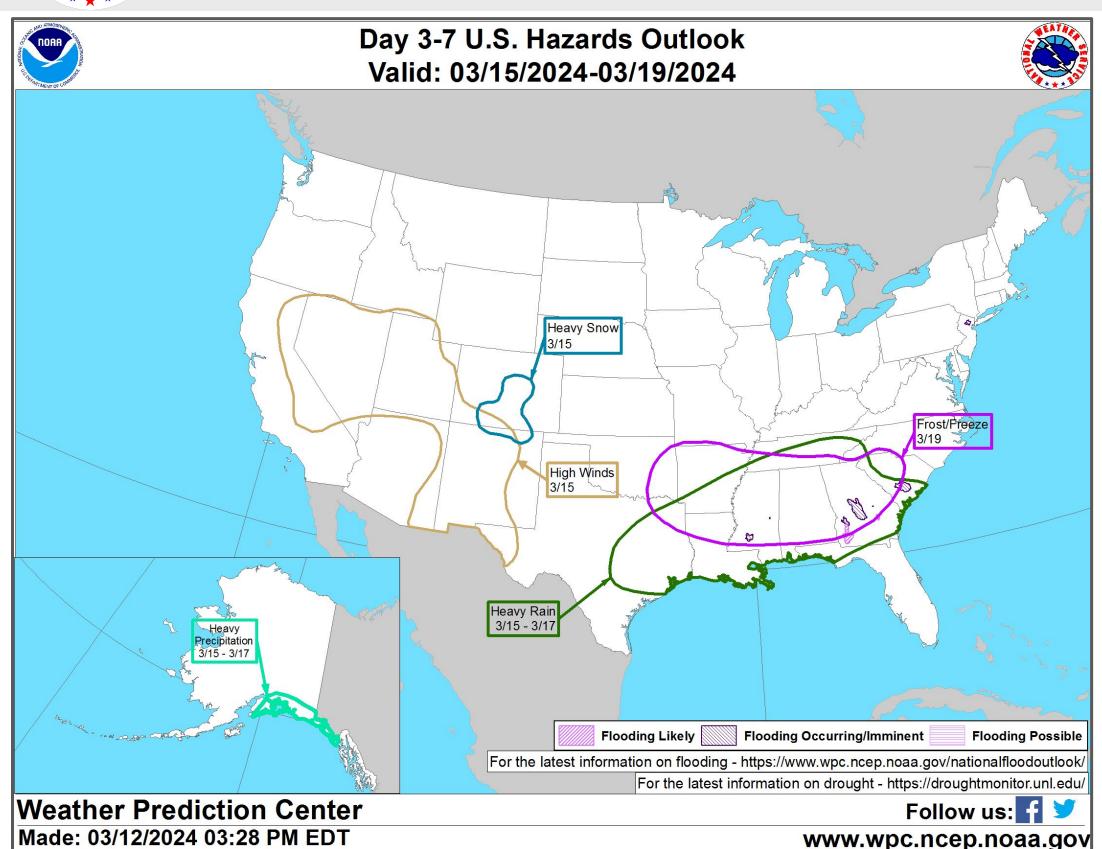


No significant weather expected.





#### "Day 3-7" Hazards Outlook



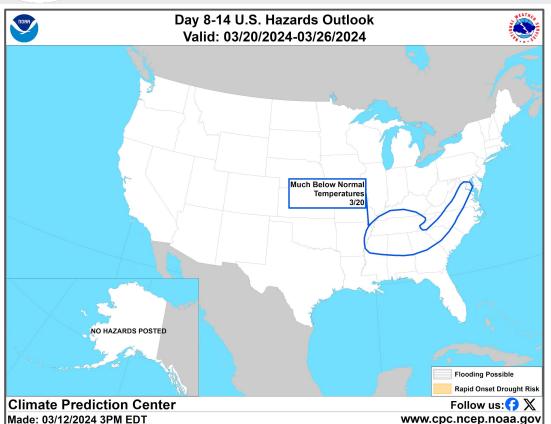
NOTE: These outlooks are issued in the afternoon and only issued on weekdays. Because of that and the fact that these slides are issued in the mornings:

- I. The "day 3-7" will really be days 2-6
- 2. This slide will be hidden on Mondays and Sundays so the data/information is not too old

For additional information on this outlook go to <a href="https://origin.wpc.ncep.noaa.gov/threats/threats.php">https://origin.wpc.ncep.noaa.gov/threats/threats.php</a>



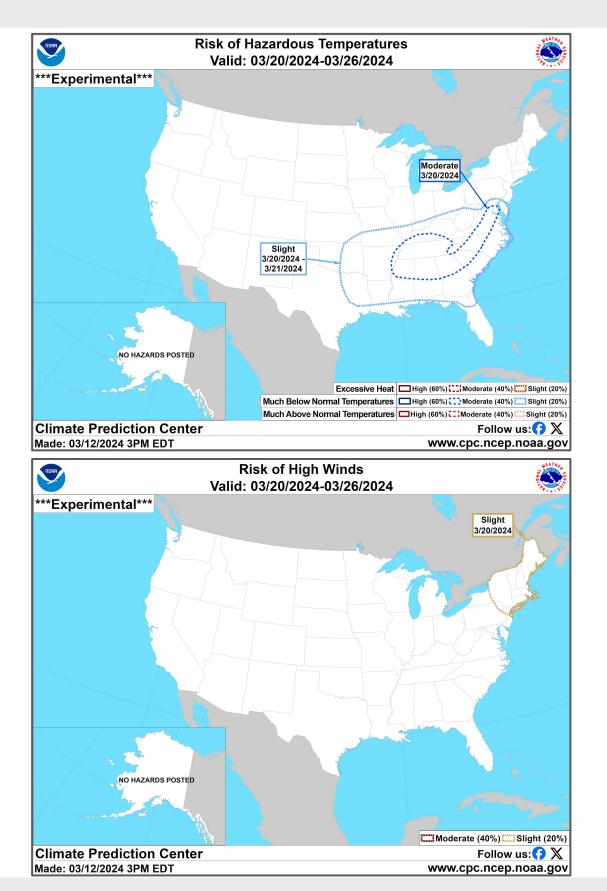
## "Day 8-14" Hazards Outlook

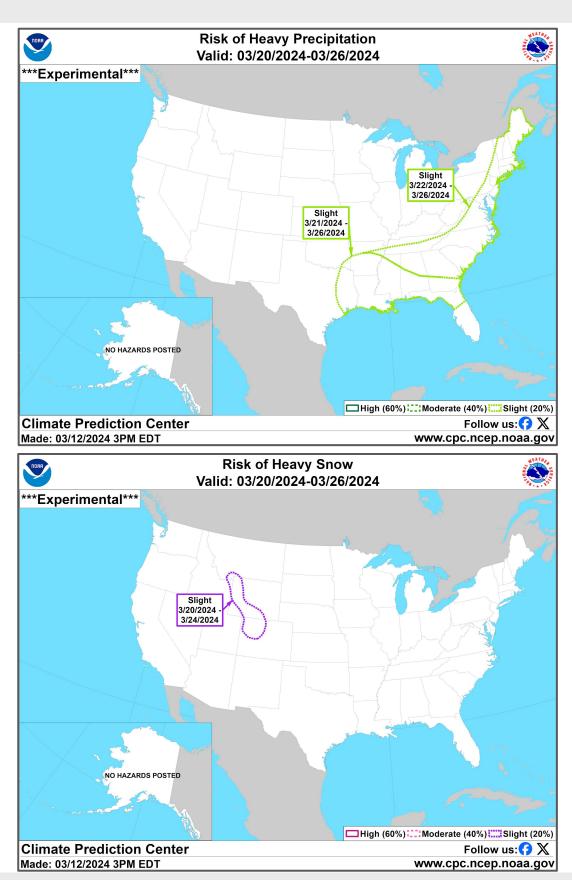


NOTE: These outlooks are issued in the afternoon and only issued on weekdays. Because of that and the fact that these slides are issued in the mornings:

- I. The "day 8-14" will really be days 7-13
- 2. This slide will be hidden on Mondays and Sundays so the data/information is not too old

For additional information on this outlook go to <a href="https://www.cpc.ncep.noaa.gov/products/predictio">https://www.cpc.ncep.noaa.gov/products/predictio</a> <a href="mailto:ns/threats/threat.php">ns/threats/threat.php</a>



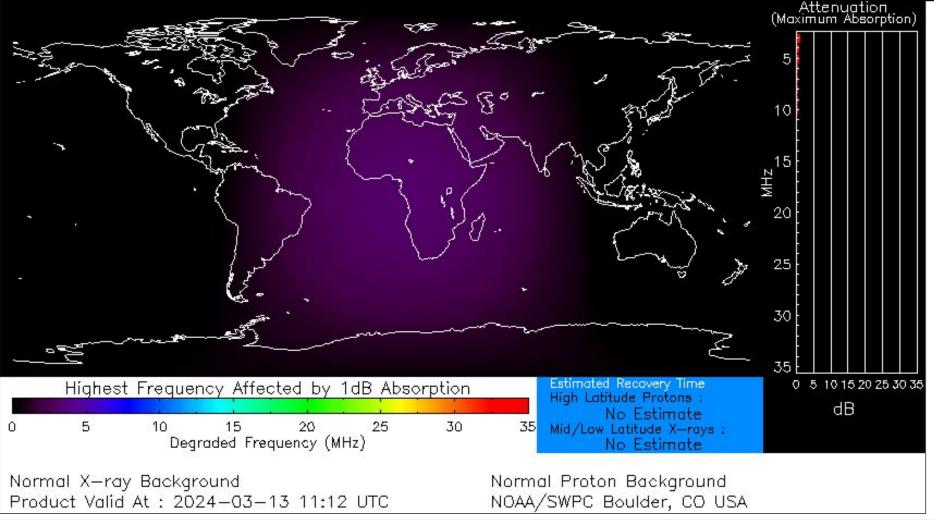







# Space Weather 3-Day Forecast

	Wednesday, Mar 13	Thursday, Mar 14	Friday, Mar 15
Geomagnetic Storms	Quiet (Max Kp = 2)	Quiet (Max Kp = 2)	Unsettled (Max Kp = 3)
Solar Radiation Storm (S1-S5)	5%	5%	1%
Radio Blackout (R1-R2)	20%	20%	10%
Radio Blackout (R3-R5)	5%	5%	1%



**Space Weather Storm Scales** 

**Latest 3-Day Space Weather Forecast** 



Weather "Threat" Matrix							
Color	Definition	Criteria	Example(s)				
Green	Very Common Safety: Rarely a Direct Threat to Life and Property Impact Potential: Typically Results in Little to No Inconvenience to Daily Routines	Severe: Marginal Risk from SPC Flooding: Minor flooding expected over localized areas Tropical: None Fire Weather: No Watches/Warnings, fuel moisture above 10% or green up active	Thunderstorms expected over MS this afternoon; a few may produce winds to knock down a few trees  Something that happens almost every day in a particular season such as sea breeze storms in FL				
Yellow	Somewhat Common — Happens Frequently Safety: Rarely a Direct Threat to Life and Property Impact Potential: Typically Results in Some Inconvenience to Daily Life	Severe: Slight Risk from SPC Flooding: Nuisance flooded expected for a widespread area, or Minor flooding expected over isolated areas Tropical: A weak tropical wave expected to move towards or near any coastline Fire Weather: Red Flag Watches/Warnings and/or SPC outlines enhanced or critical fire outlook	<ul> <li>2-3 inches of rainfall expected over central AL today and tonight; some minor (brief) street flooding possible</li> <li>Scattered severe storms possible, one or two tornadoes expected, along with reports of strong winds/wind damage and ~1" hail</li> </ul>				
Orange	Uncommon — A Few Times a Year Safety: Often Threatening to Life and Property, Some Damage Unavoidable Impact Potential: Typically Results in Minor Disruption to Daily Life	Severe: Enhanced Risk from SPC Flooding: Minor flooding expected over a widespread area (including urban locations), or Moderate flooding expected over isolated areas Tropical: A Tropical Storm expected to move towards or near any coastline Fire: Critical fire outlook for more than 2 consecutive days, Warnings for 2 or more consecutive days, D3-D4 drought conditions	A snow/sleet mix is expected to move through or near the Atlanta area tomorrow morning; travel impacts likely     Numerous severe storms possible, a few tornadoes possible along with several reports of wind damage along with damaging hail     Some large fires reported, burn bans advertised, critical conditions expected				
Red	Rare – Once every 1-5 Years  Safety: Extensive Property Damage Likely, Life Saving  Actions Also will be Needed  Impact Potential: Will likely result in Large Disruption to  Daily Life	Severe: Moderate Risk from SPC Flooding: Moderate flooding expected over a widespread area (including urban locations) Tropical: A Hurricane expected to move towards or near any coastline Fire: Large areas of critical conditions for 2 or more days, Warnings for 3 or more days, Severe to extreme drought	A Category 1 hurricane will be moving towards the NE Gulf in the next few days     Widespread severe storms likely, strong tornadoes, widespread wind damage, and destructive hail     Large fires ongoing throughout the area with critical fire weather conditions expected to continue				
Purple	Very Rare – Once Every 5-10 Years  Safety: Property Damage Unavoidable, Immediate Action to Save Life will be Needed  Impact Potential: Typically results in Long-Lived Widespread Major Disruption to Daily Life	Severe: High Risk from SPC Flooding: Major flooding expected over a widespread area (including urban locations) Tropical: A Major Hurricane (Cat3 or greater) expected to move towards or near any coastline Fire: Large area of critical conditions for 2 or more days, Warnings for 3 or more days, long term (months) of severe to extreme drought	A Category 4 hurricane is headed towards the Carolinas; major storm surge, flooding and damaging winds anticipated to begin tomorrow     Widespread severe storms expected, tornado outbreak probable with long- lived, very widespread and particularly intense storms				

Criteria for the color codes in this briefing is to the left, please provide any feedback to

sr-srh.roc@noaa.gov



#### **National Weather Service**

Southern Region Headquarters Regional Operations Center Fort Worth, TX



Phone: (682) 703-3747



Facebook: NWSSouthern



E-mail: sr-srh.roc@noaa.gov



**Twitter:** NWSSouthern



Web: www.weather.gov/srh