



Prepared by Mark Wiley

FEMA Region 6 Weather Threat Briefing

Monday, March 18, 2024

Disclaimer: The purpose of this briefing is to provide a <u>Regional</u> weather threat assessment and is meant as a general overview. County/Parish decision makers should consult their local NWS forecast offices for the latest detailed, local weather information.

To find your local NWS forecast office, go to <u>www.weather.gov/srh</u>.





Summary of the Upcoming Week

• Marginal risk for severe thunderstorms over the TX Panhandle, W OK and central TX on Wednesday.

• Isolated minor river flooding in E/SETX, LA, AR.





FEMA Region 6 Threat Matrix

Next 5 Days

	Monday, Mar 18	Tuesday, Mar 19	Wednesday, Mar 20	Thursday, Mar 21	Friday, Mar 22
Severe Storms			TX Panhandle,W OK, Central TX		
Heavy Rain / Flash Flooding					
Fire Weather					
Cold					
Winter Weather					
River Flooding	E/SETX, LA, AR	E/SETX, LA, AR	E/SETX, LA, AR	E/SETX, LA, AR	E/SETX, LA, AR

No Weather Threats Expected

Very Common – Happens Often

Common – Happens Frequently

Uncommon – A Few Times a Year

Rare – Once Every 1-5 Years

Very Rare – Once Every 5-10 Years

*Threat levels are based on FEMA Region 6 criteria.

State or local threat level criteria may differ.*

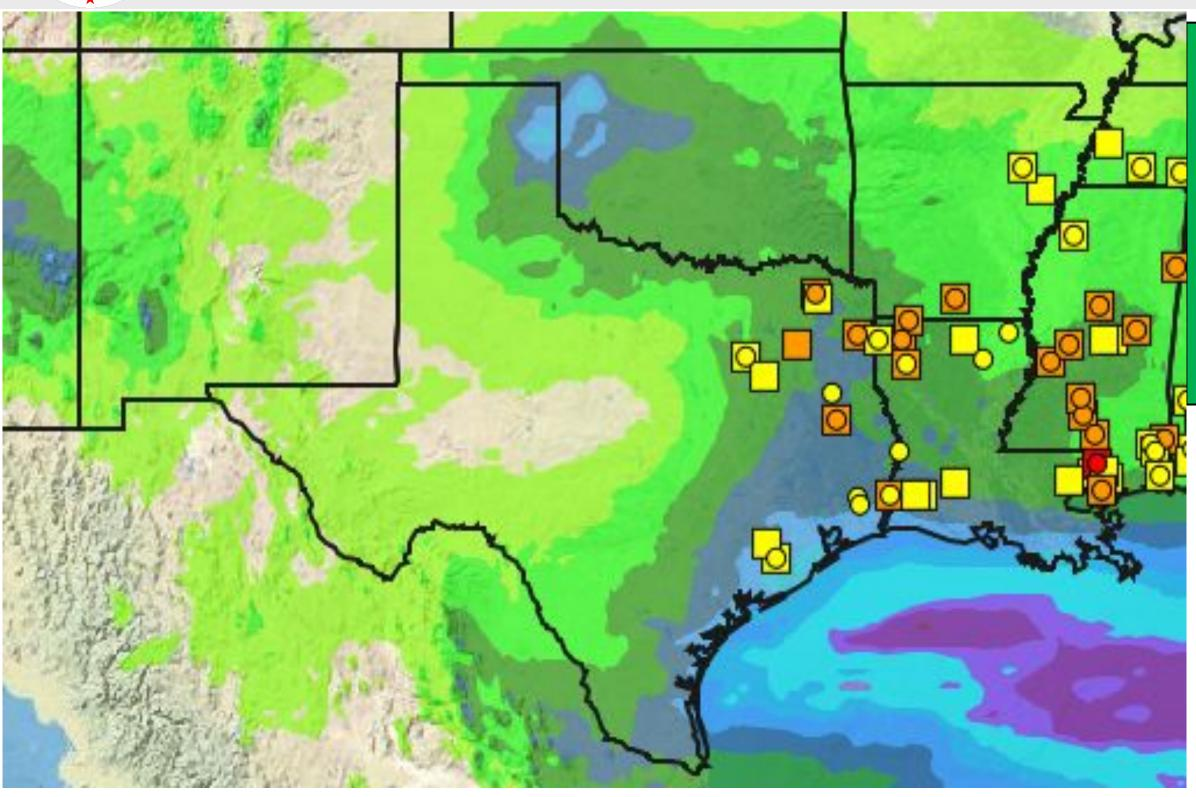
For more details on the colors in the threat matrix refer to the last slide in this briefing.





5-Day Precipitation Forecast & River Flood Status

Note: Even though the image displays 5 days of forecasted rainfall, river forecasts only include 1-2 days of rainfall



Isolated minor river flooding in E/SE TX, LA, and AR.

Flooding of lowlands, agricultural lands, and secondary roads.

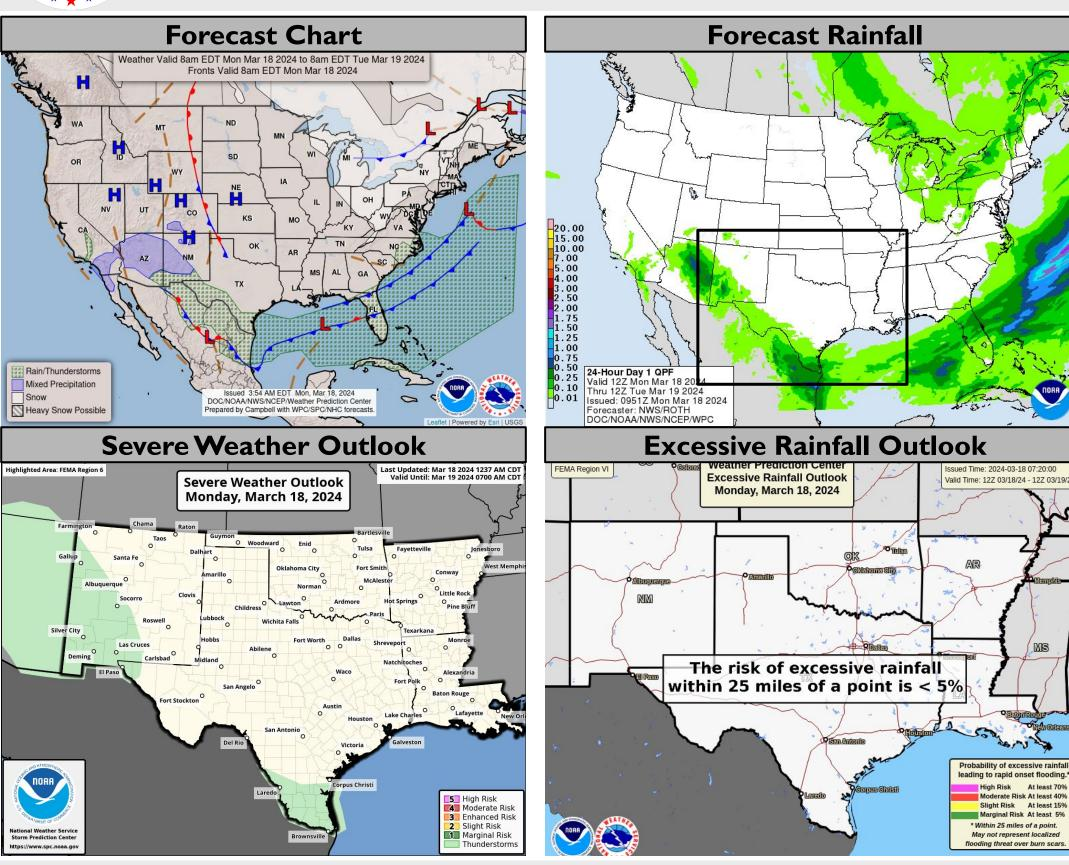
Approximately 20 homes threatened near the gauge along the Pearl River in SE LA.

See http://water.weather.gov/ahps for latest river flooding





Today's Weather

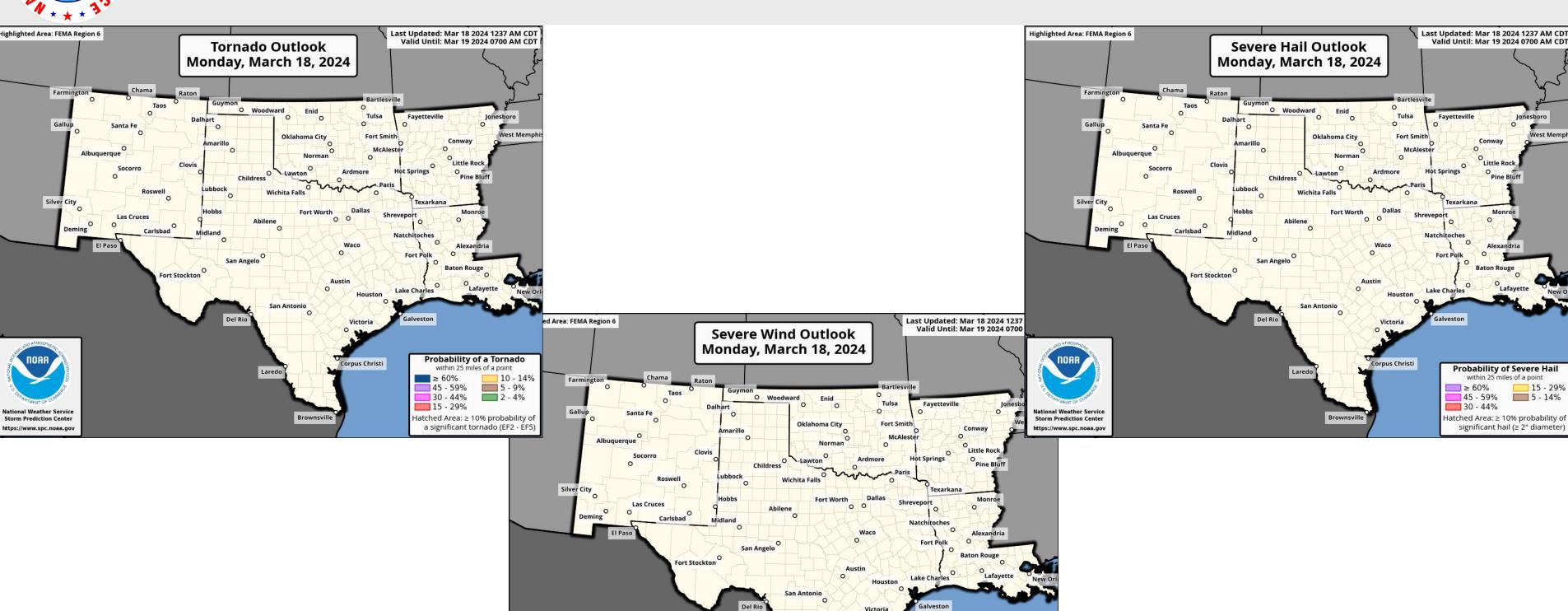


No significant weather expected.



Today's Tornado & Severe Wind / Hail Probabilities

March 18, 2024



≥ 60%

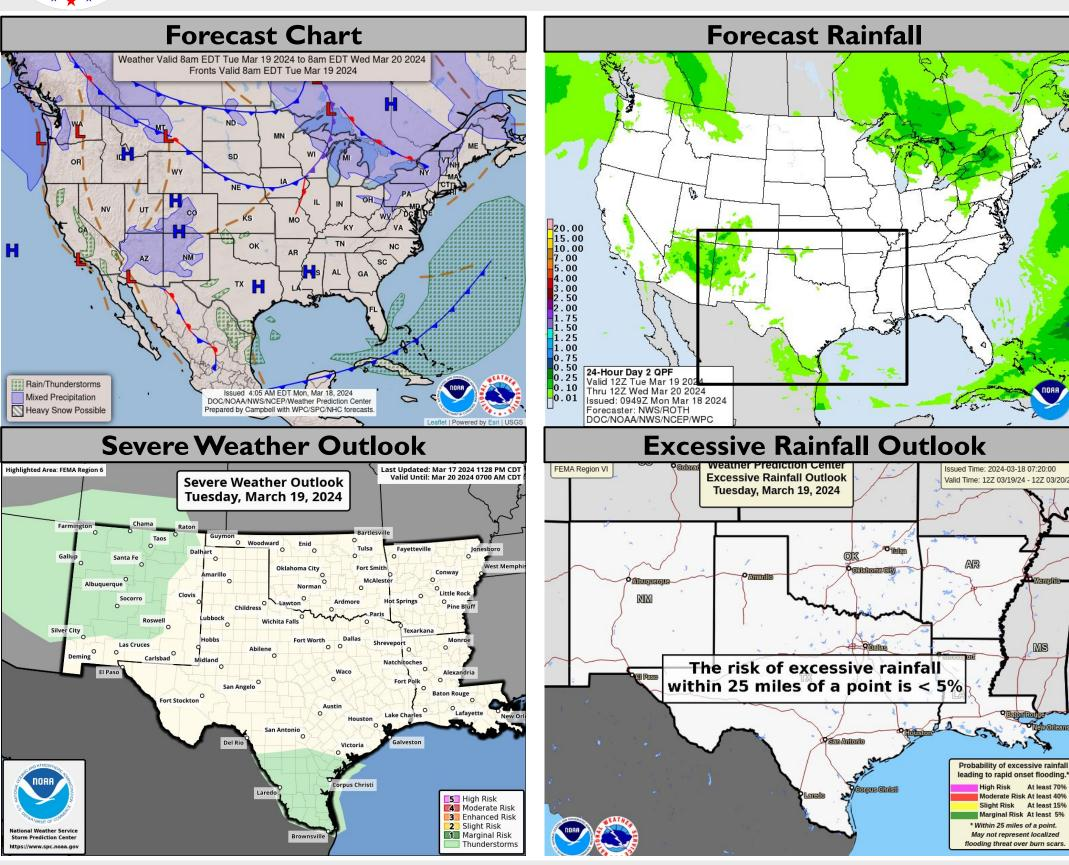
45 - 59% 30 - 44%

Hatched Area: ≥ 10% probability o

15 - 29% 5 - 14%



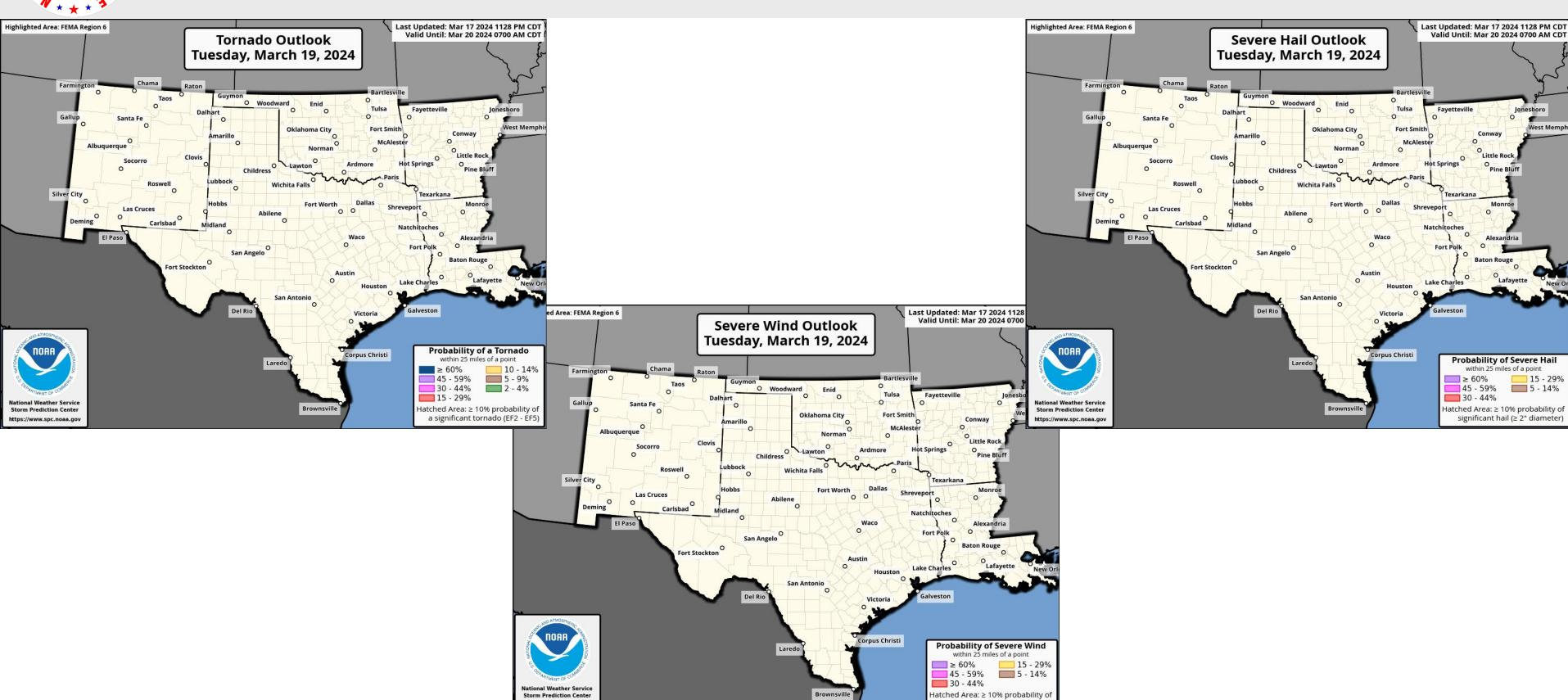
Tomorrow's Weather



No significant weather expected.



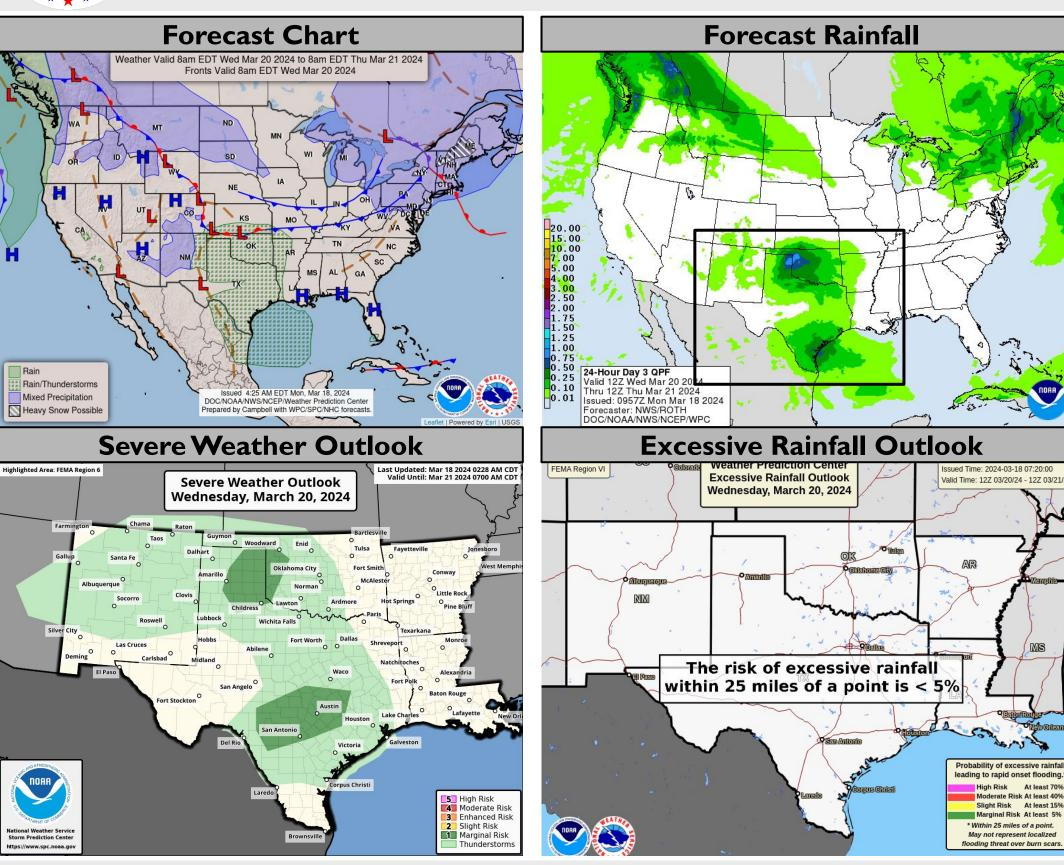
Tomorrow's Tornado & Severe Wind / Hail Probabilities







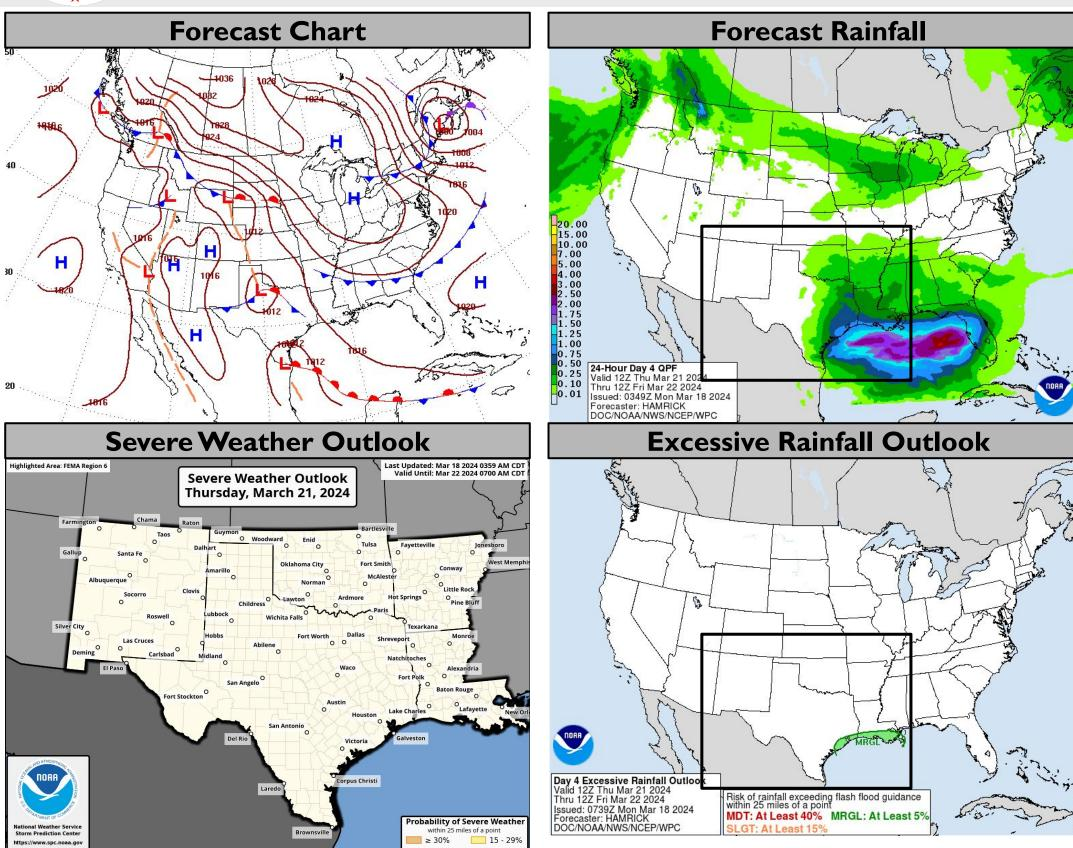
Wednesday's Weather



Marginal risk for severe storms over the TX Panhandle, W OK and Cntrl TX



Thursday's Weather

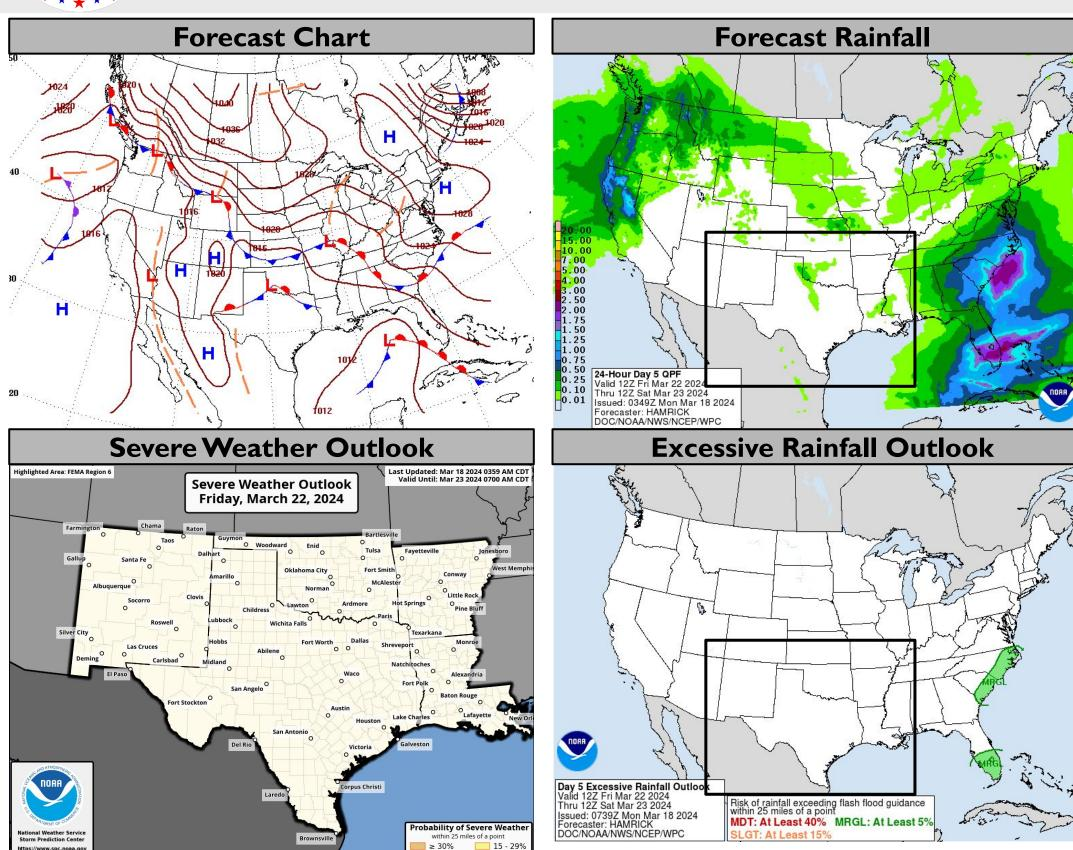


No significant impacts





Friday's Weather

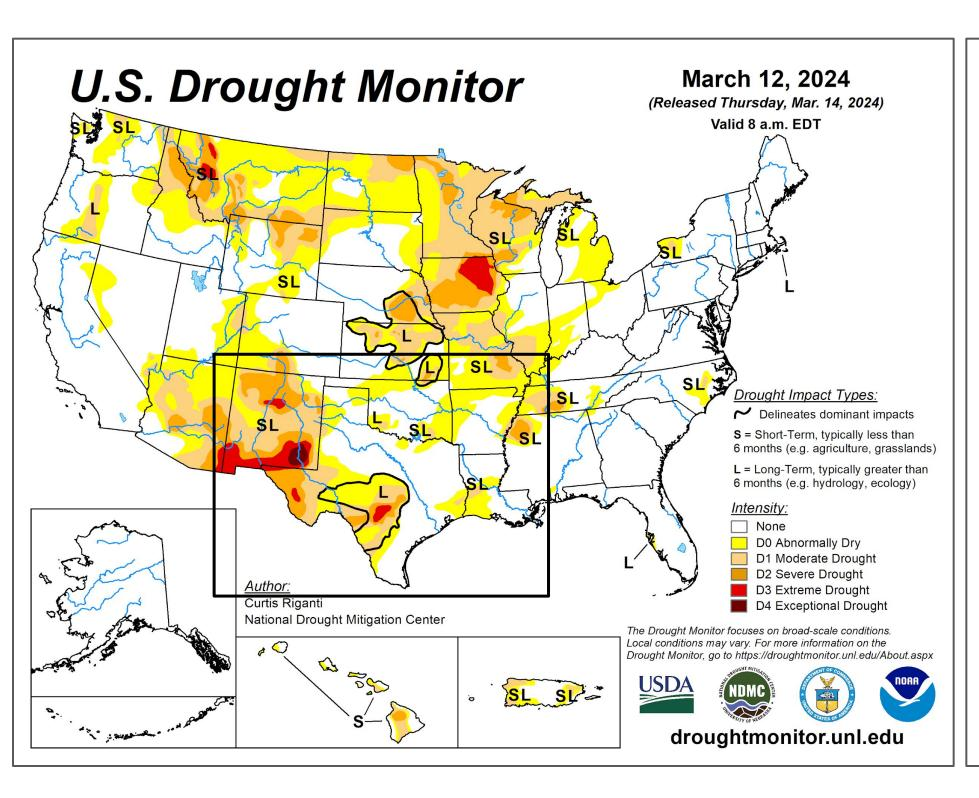


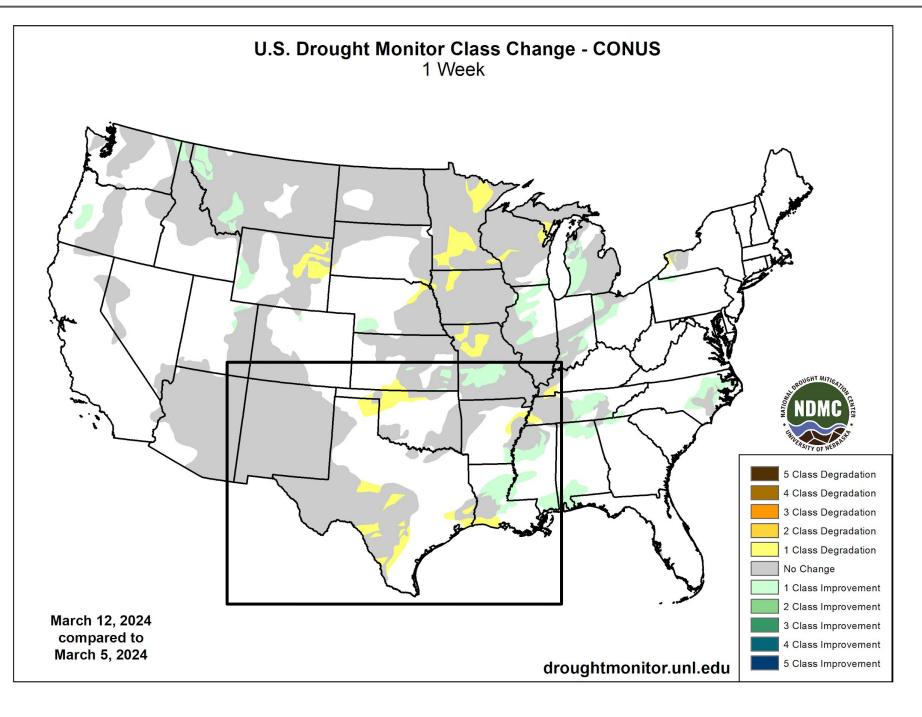
No significant weather expected.





Drought Monitor



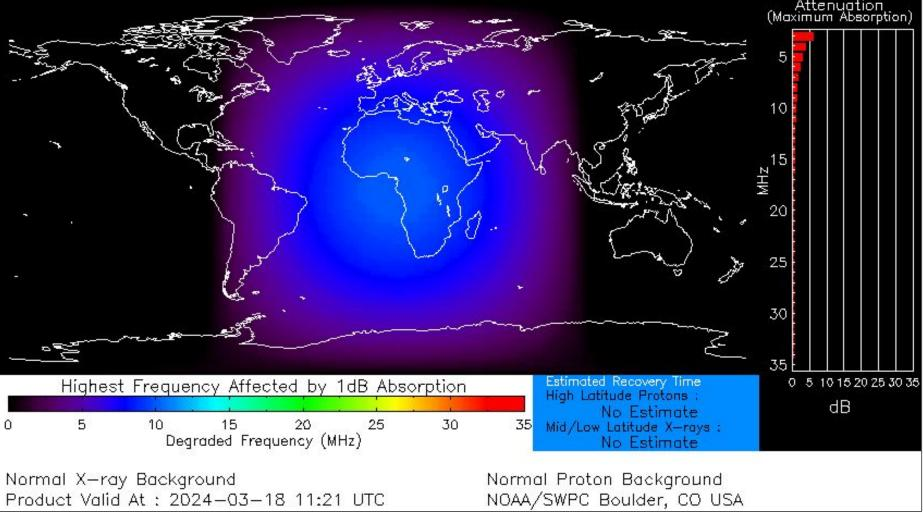







Space Weather 3-Day Forecast

	Monday, Mar 18	Tuesday, Mar 19	Wednesday, Mar 20
Geomagnetic Storms	Quiet (Max Kp = 2)	Quiet (Max Kp = 2)	Minor (Max Kp = 5)
Solar Radiation Storm (S1-S5)	5%	5%	5%
Radio Blackout (R1-R2)	30%	30%	30%
Radio Blackout (R3-R5)	5%	5%	5%



Space Weather Storm Scales

Latest 3-Day Space Weather Forecast





Weather "Threat" Matrix							
Color	Definition	Criteria	Example(s)				
Green	Very Common Safety: Rarely a Direct Threat to Life and Property Impact Potential: Typically Results in Little to No Inconvenience to Daily Routines	Severe: Marginal Risk from SPC Flooding: Minor flooding expected over localized areas Tropical: None Fire Weather: No Watches/Warnings, fuel moisture above 10% or green up active	Thunderstorms expected over MS this afternoon; a few may produce winds to knock down a few trees Something that happens almost every day in a particular season such as sea breeze storms in FL				
Yellow	Somewhat Common — Happens Frequently Safety: Rarely a Direct Threat to Life and Property Impact Potential: Typically Results in Some Inconvenience to Daily Life	Severe: Slight Risk from SPC Flooding: Nuisance flooded expected for a widespread area, or Minor flooding expected over isolated areas Tropical: A weak tropical wave expected to move towards or near any coastline Fire Weather: Red Flag Watches/Warnings and/or SPC outlines enhanced or critical fire outlook	 2-3 inches of rainfall expected over central AL today and tonight; some minor (brief) street flooding possible Scattered severe storms possible, one or two tornadoes expected, along with reports of strong winds/wind damage and ~1" hail 				
Orange	Uncommon — A Few Times a Year Safety: Often Threatening to Life and Property, Some Damage Unavoidable Impact Potential: Typically Results in Minor Disruption to Daily Life	Severe: Enhanced Risk from SPC Flooding: Minor flooding expected over a widespread area (including urban locations), or Moderate flooding expected over isolated areas Tropical: A Tropical Storm expected to move towards or near any coastline Fire: Critical fire outlook for more than 2 consecutive days, Warnings for 2 or more consecutive days, D3-D4 drought conditions	A snow/sleet mix is expected to move through or near the Atlanta area tomorrow morning; travel impacts likely Numerous severe storms possible, a few tornadoes possible along with several reports of wind damage along with damaging hail Some large fires reported, burn bans advertised, critical conditions expected				
Red	Rare – Once every 1-5 Years Safety: Extensive Property Damage Likely, Life Saving Actions Also will be Needed Impact Potential: Will likely result in Large Disruption to Daily Life	Severe: Moderate Risk from SPC Flooding: Moderate flooding expected over a widespread area (including urban locations) Tropical: A Hurricane expected to move towards or near any coastline Fire: Large areas of critical conditions for 2 or more days, Warnings for 3 or more days, Severe to extreme drought	A Category 1 hurricane will be moving towards the NE Gulf in the next few days Widespread severe storms likely, strong tornadoes, widespread wind damage, and destructive hail Large fires ongoing throughout the area with critical fire weather conditions expected to continue				
Purple	Very Rare – Once Every 5-10 Years Safety: Property Damage Unavoidable, Immediate Action to Save Life will be Needed Impact Potential: Typically results in Long-Lived Widespread Major Disruption to Daily Life	Severe: High Risk from SPC Flooding: Major flooding expected over a widespread area (including urban locations) Tropical: A Major Hurricane (Cat3 or greater) expected to move towards or near any coastline Fire: Large area of critical conditions for 2 or more days, Warnings for 3 or more days, long term (months) of severe to extreme drought	A Category 4 hurricane is headed towards the Carolinas; major storm surge, flooding and damaging winds anticipated to begin tomorrow Widespread severe storms expected, tornado outbreak probable with long- lived, very widespread and particularly intense storms				

Criteria for the color codes in this briefing is to the left, please provide any feedback to

sr-srh.roc@noaa.gov



National Weather Service

Southern Region Headquarters Regional Operations Center Fort Worth, TX



Phone: (682) 703-3747



Facebook: NWSSouthern



E-mail: sr-srh.roc@noaa.gov



Twitter: NWSSouthern



Web: www.weather.gov/srh