



Prepared by Mark Wiley

FEMA Region 6 Weather Threat Briefing

Wednesday, March 27, 2024

Disclaimer: The purpose of this briefing is to provide a <u>Regional</u> weather threat assessment and is meant as a general overview. County/Parish decision makers should consult their local NWS forecast offices for the latest detailed, local weather information.

To find your local NWS forecast office, go to <u>www.weather.gov/srh</u>.





Summary of the Upcoming Week

• Elevated fire weather conditions across WTX, NM, and the TX/OK Panhandles through the weekend.

Marginal risk of severe thunderstorms for N and Ctrl TX today.

• Minor river flooding continues in ETX and LA.





FEMA Region 6 Threat Matrix

Next 5 Days

	Wednesday, Mar 27	Thursday, Mar 28	Friday, Mar 29	Saturday, Mar 30	Sunday, Mar 3 I
Severe Storms	N/CtrlTX				
Heavy Rain / Flash Flooding					
Fire Weather	SE NM,WTX	E NM,WTX,OK/TX Panhandles	NM,WTX,OK/ TX Panhandles	E NM, W TX, OK/TX Panhandles	E NM,WTX, OK/TX Panhandles
Cold					
Winter Weather					
River Flooding	ETX, LA	ETX, LA	ETX, LA	ETX, LA	ETX, LA



*Threat levels are based on FEMA Region 6 criteria.

State or local threat level criteria may differ.*

For more details on the colors in the threat matrix refer to the last slide in this briefing.

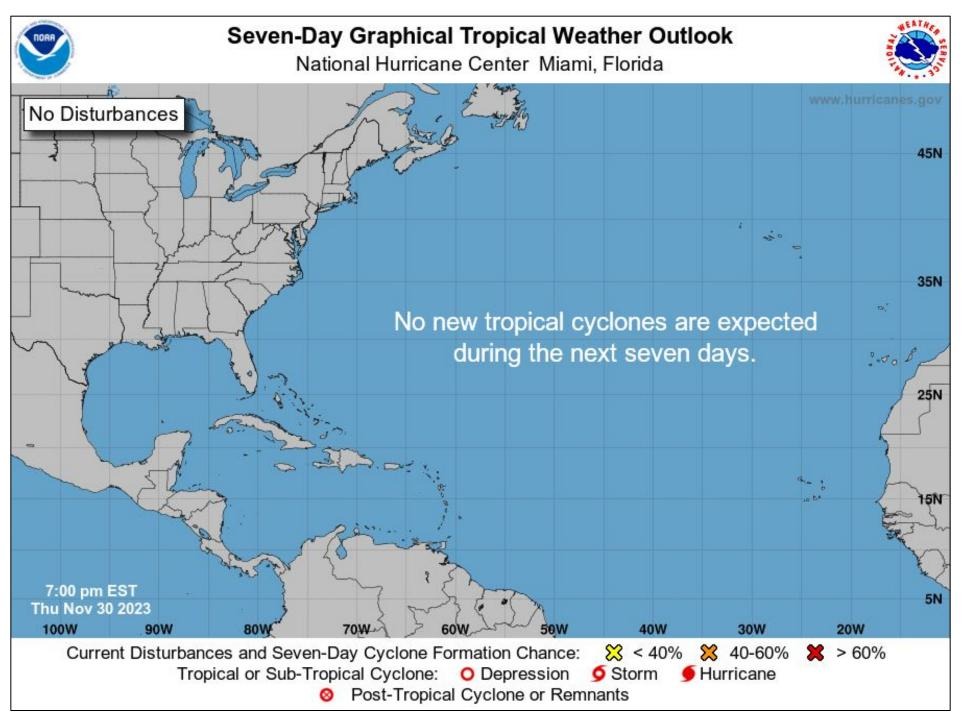




Tropical Weather Outlook – Atlantic/Gulf

	Areas of	Possible Development
Area	Chance of Development	Potential Impacts to FEMA 6

	Active Tropical Cyclones
Storm	Potential Impacts to FEMA 6



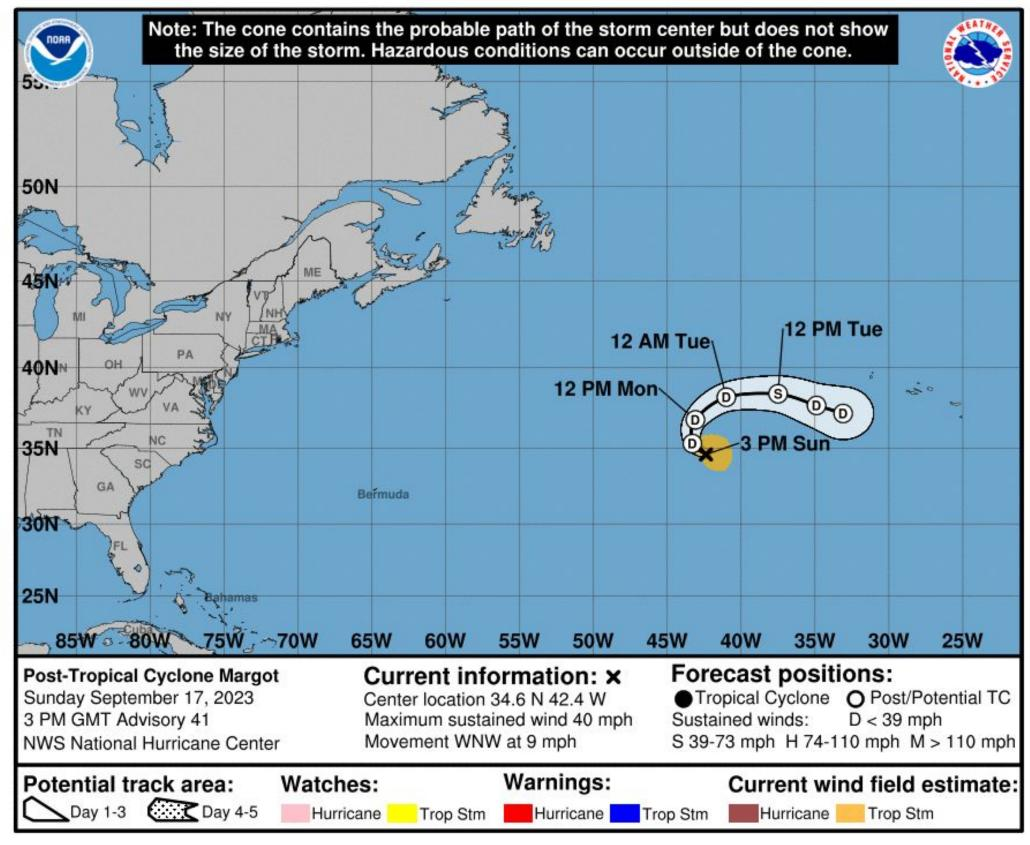
See http://www.hurricanes.gov for the latest on the tropics or any active storms





|***Storm Name***

See http://www.hurricanes.gov for the latest on the tropics or any active storms

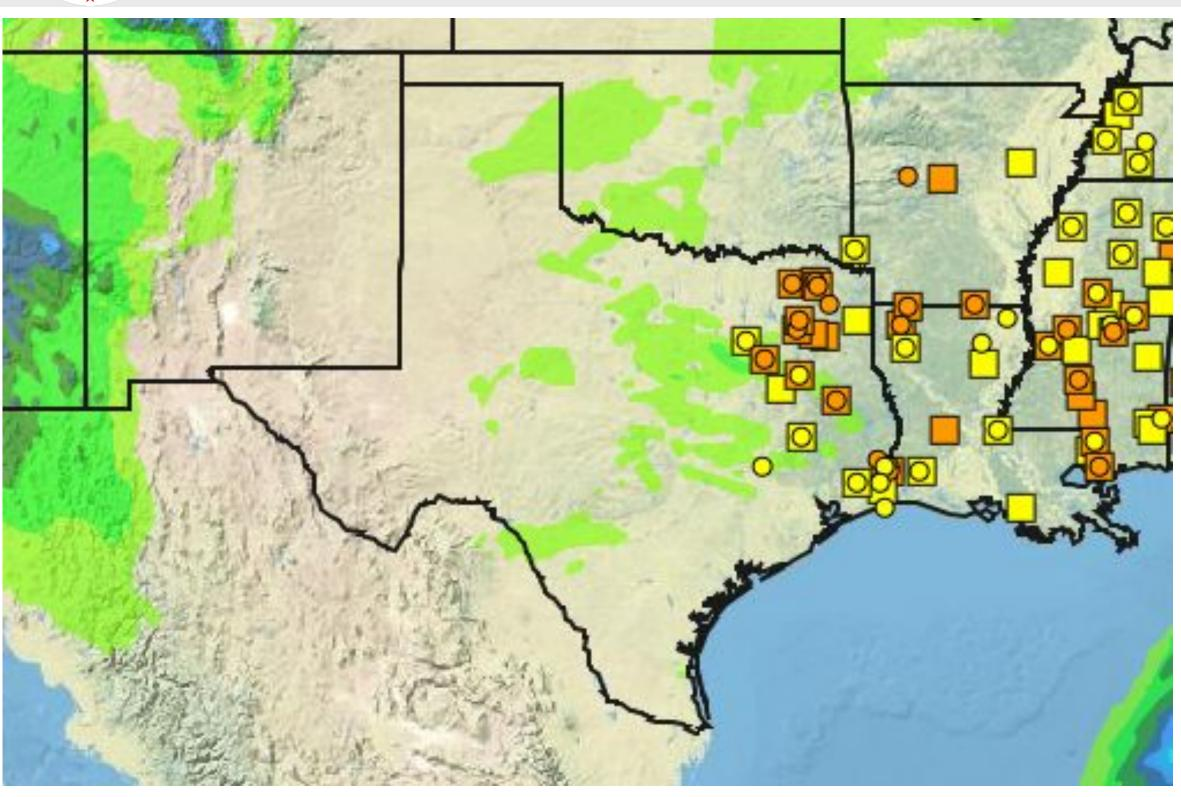


Insert text.
Insert impacts to FEMA 6.



5-Day Precipitation Forecast & River Flood Status

Note: Even though the image displays 5 days of forecasted rainfall, river forecasts only include 1-2 days of rainfall



Minor river flooding continues in ETX, LA.

Flooding of lowlands, agricultural lands, and secondary roads.

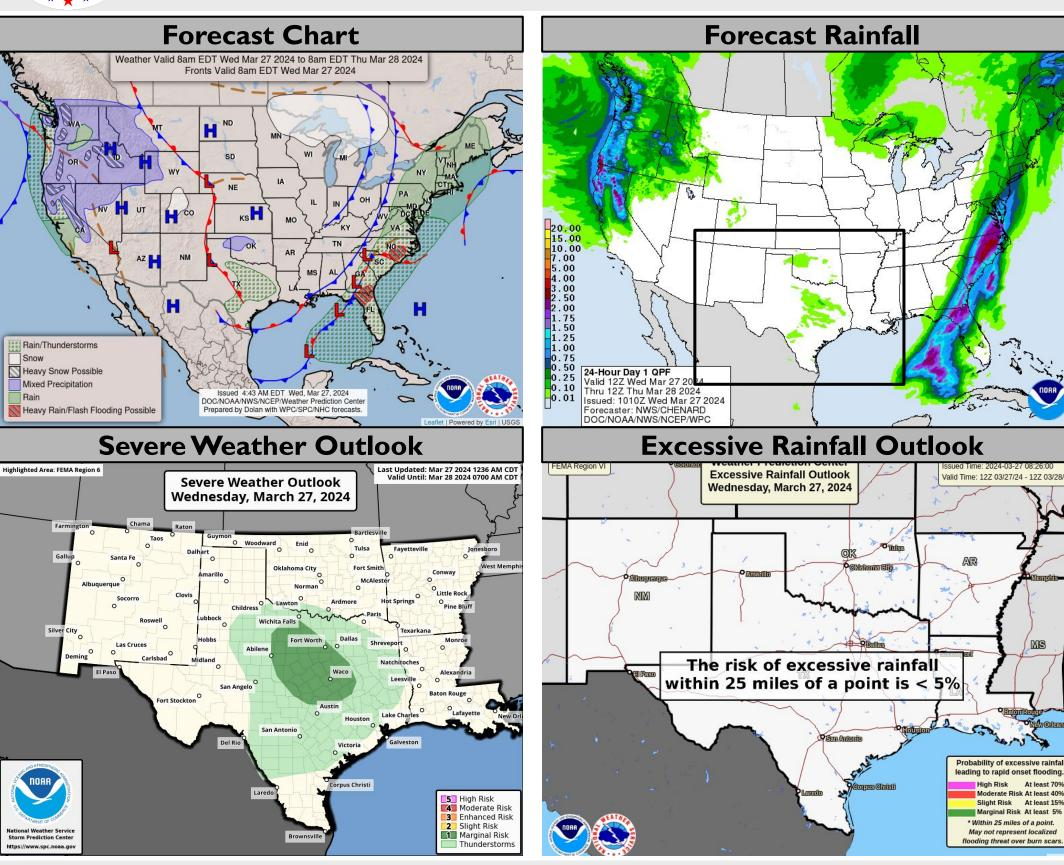
Approximately 20 homes threatened near the gauge along the Pearl River in SE LA.

See http://water.weather.gov/ahps for latest river flooding





Today's Weather



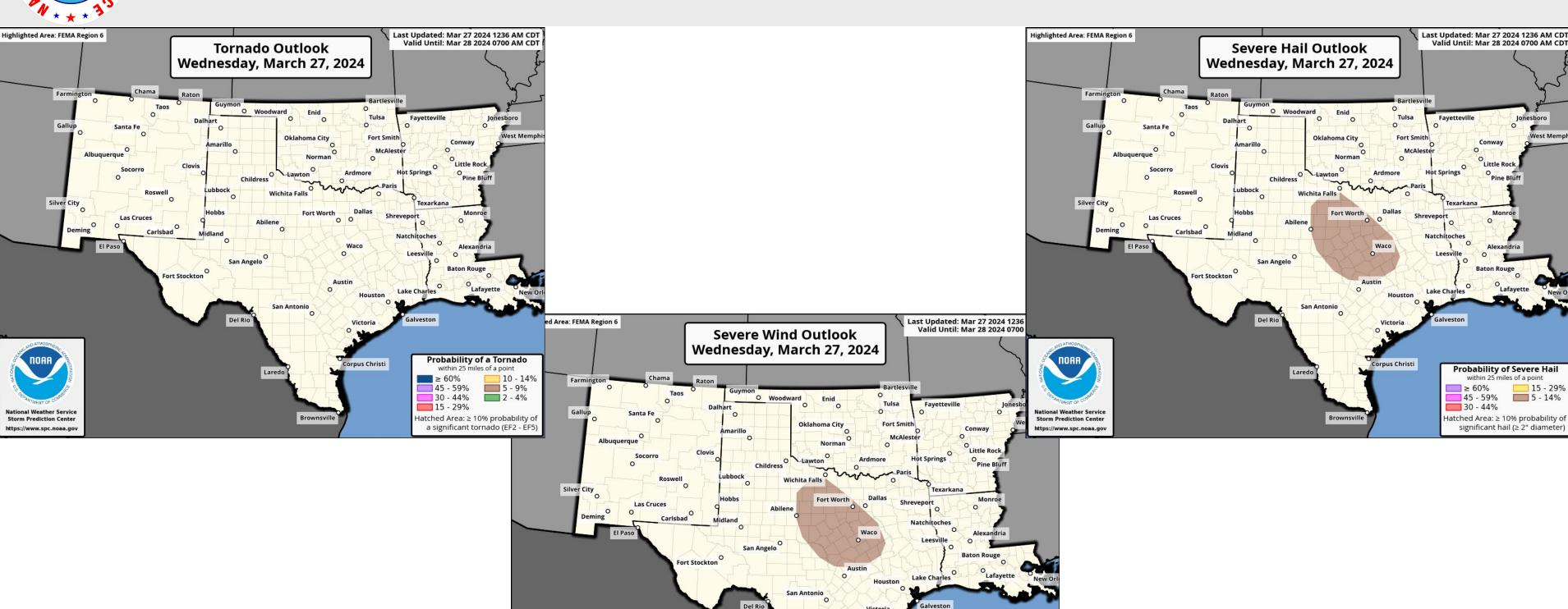
Elevated fire weather conditions for SE NM,WTX.

Marginal risk of severe thunderstorms for NTX.



Today's Tornado & Severe Wind / Hail Probabilities

March 27, 2024



≥ 60%

45 - 59% 30 - 44%

Hatched Area: ≥ 10% probability o

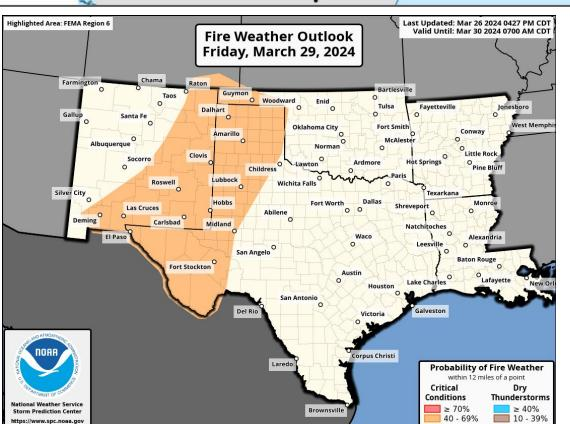
15 - 29% 5 - 14%

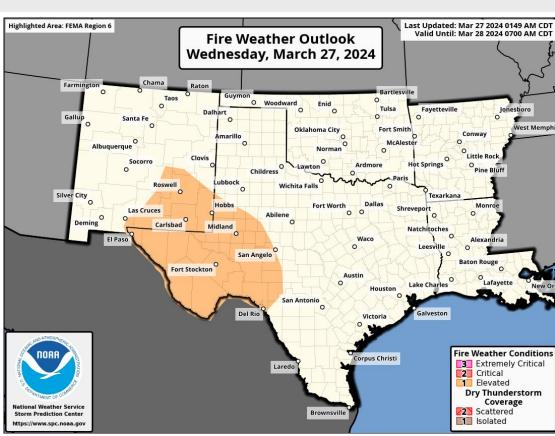


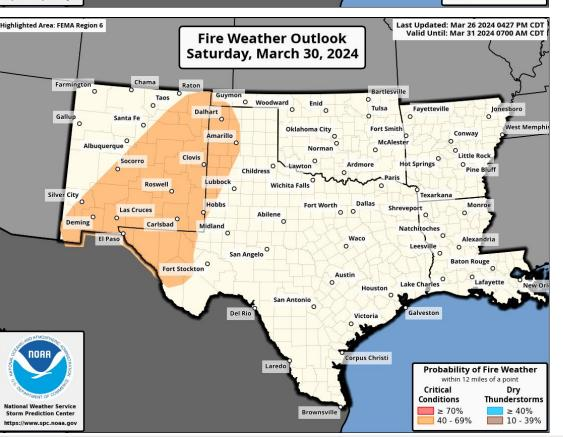


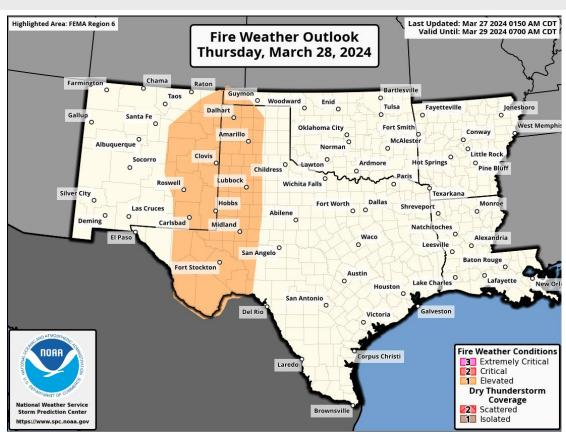
Fire Weather Outlooks

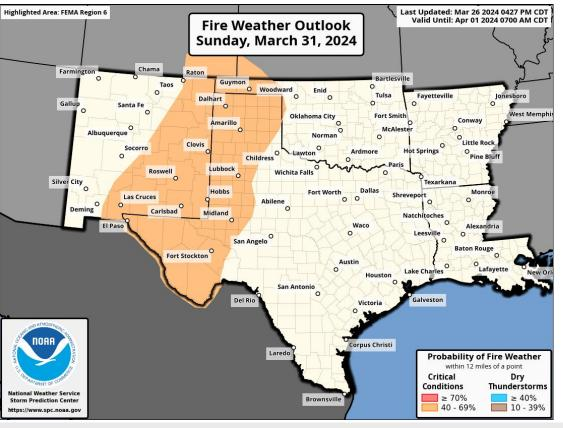












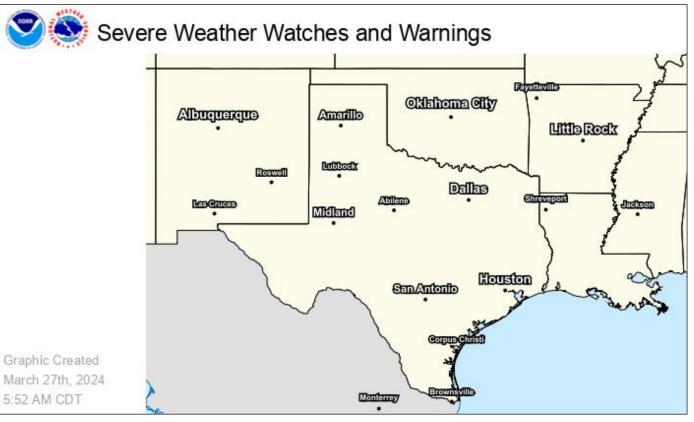




Watches, Warnings, and Advisories

Wind, Severe, Winter, and Flood Hazards





High Wind Warnings
and Advisories for NM,
TX Panhandle, WTX,
OK, AR, E LA today.
Winter Weather
Advisories in W/N NM
for today.

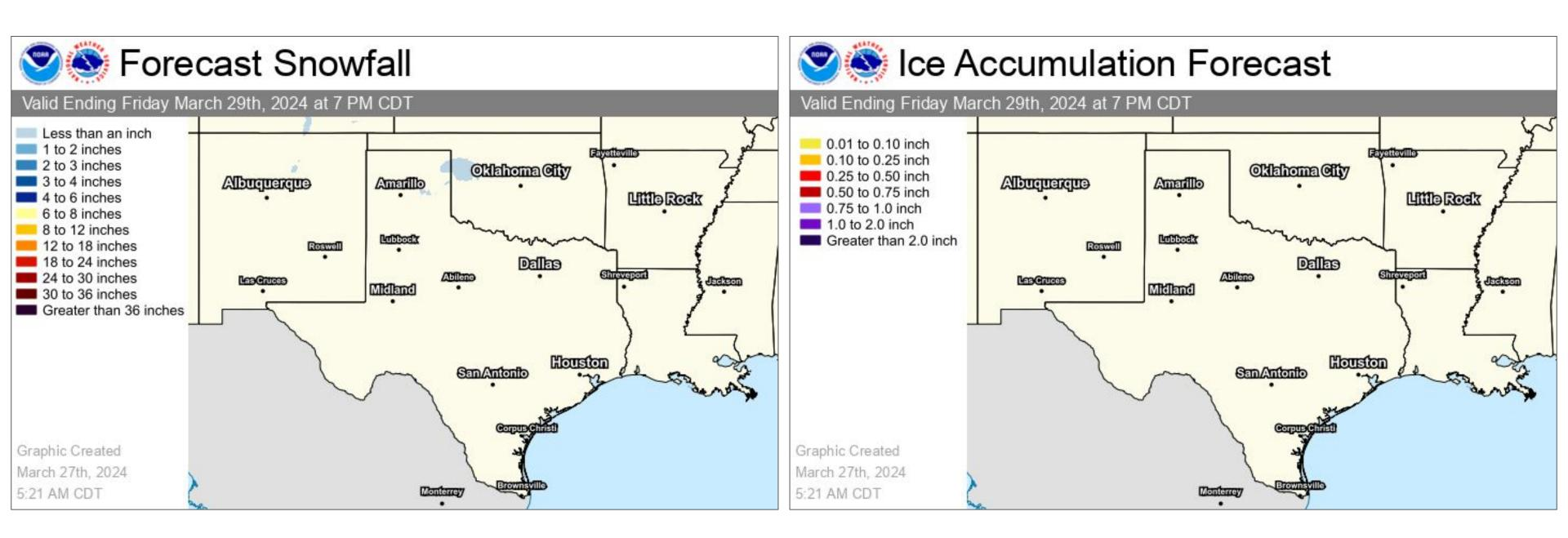






Winter Weather

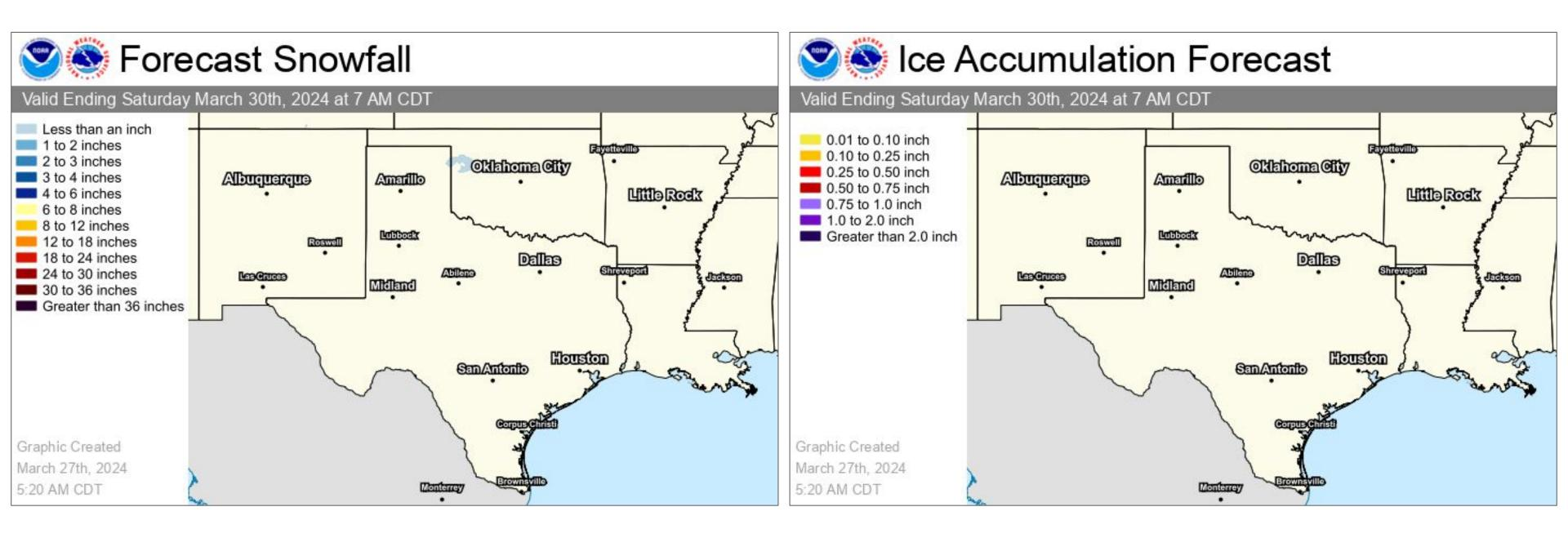
Through the next 3 days





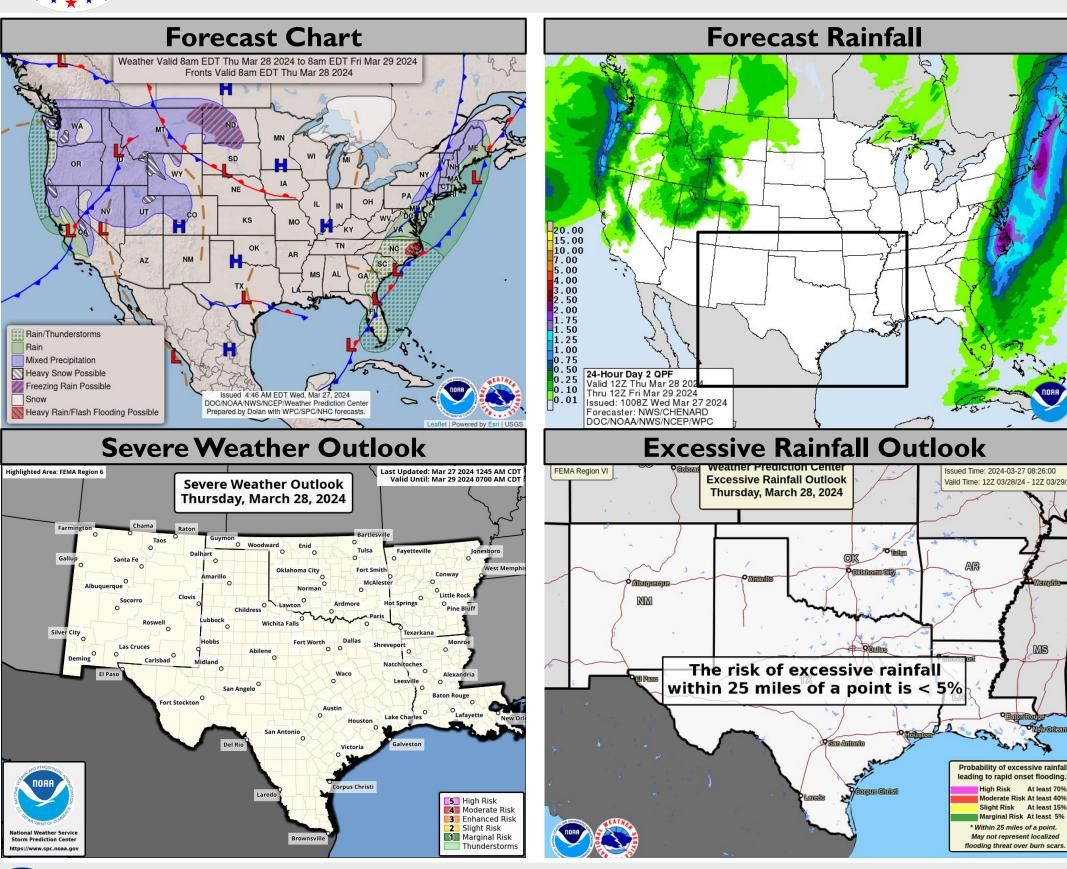
Winter Weather

Through the next 3 days





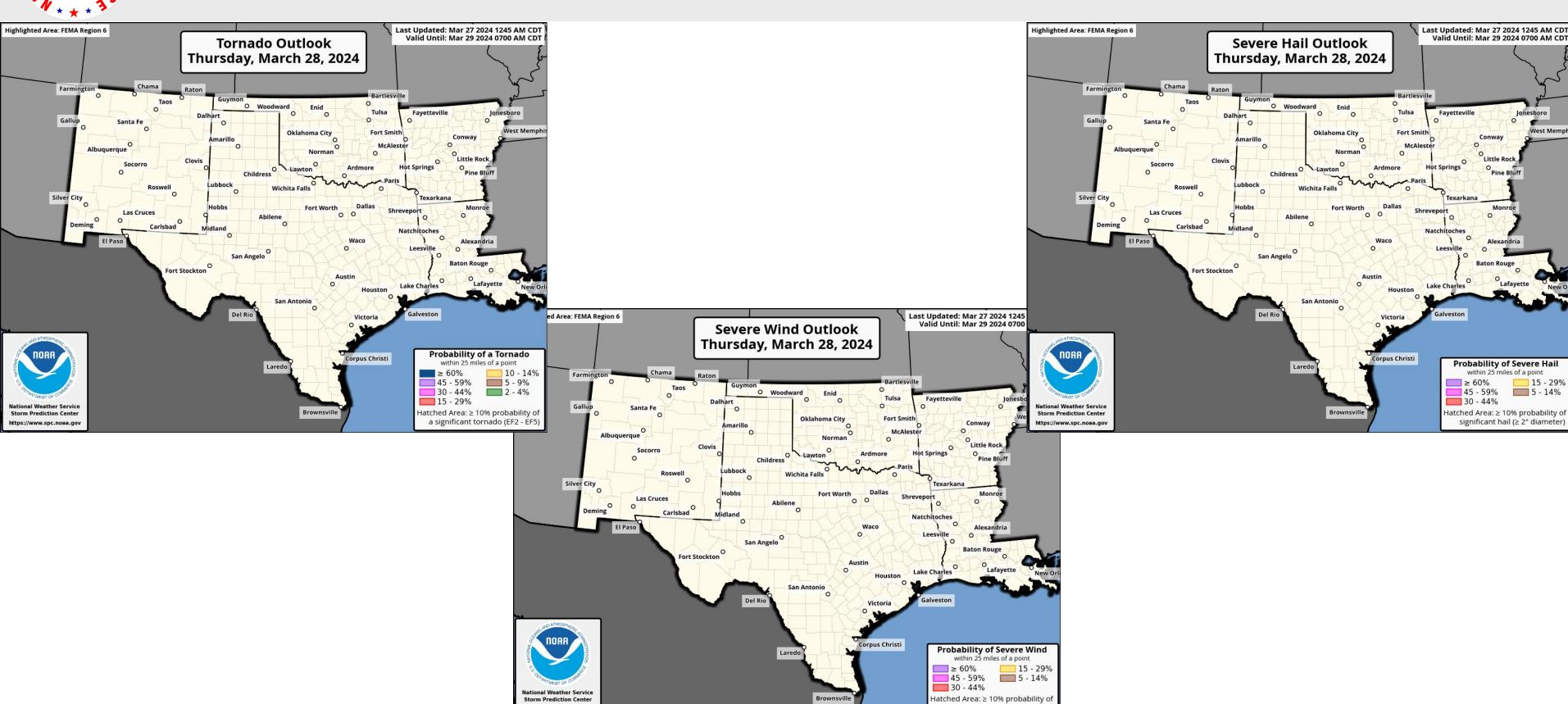
Tomorrow's Weather



Elevated fire weather conditions across E NM,W TX into the TX/OK Panhandles.



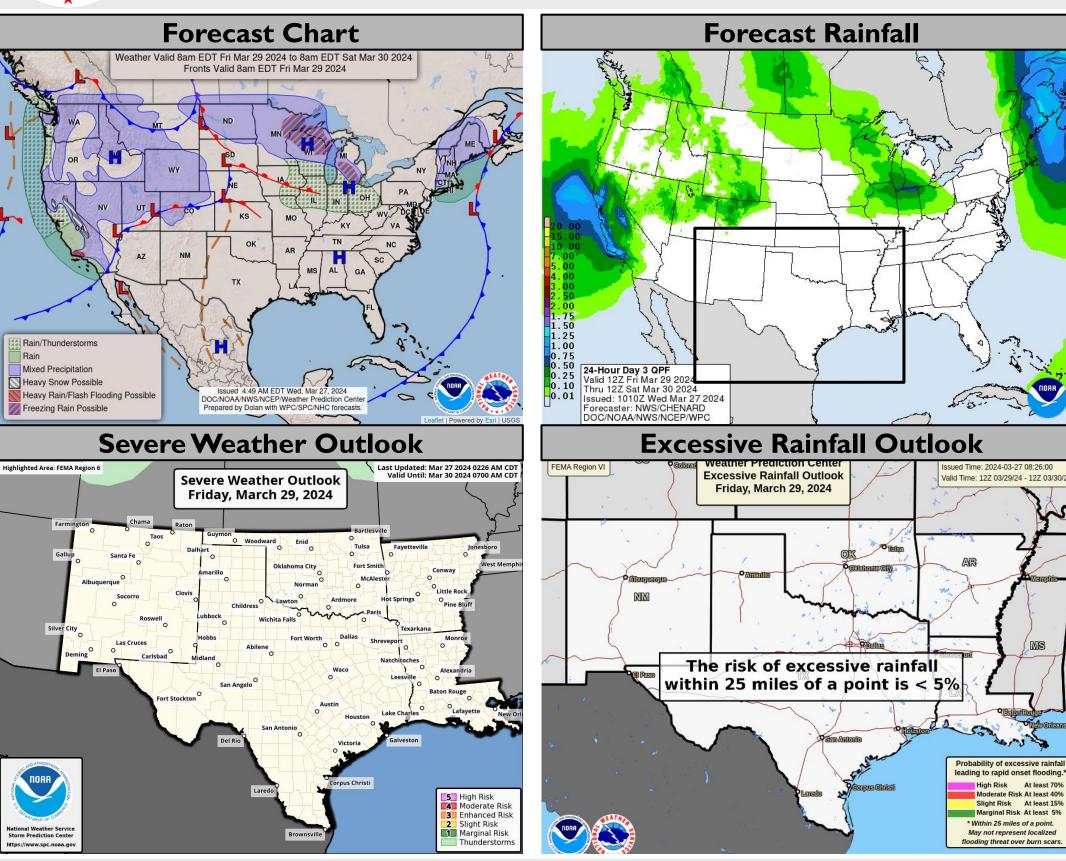
Tomorrow's Tornado & Severe Wind / Hail Probabilities







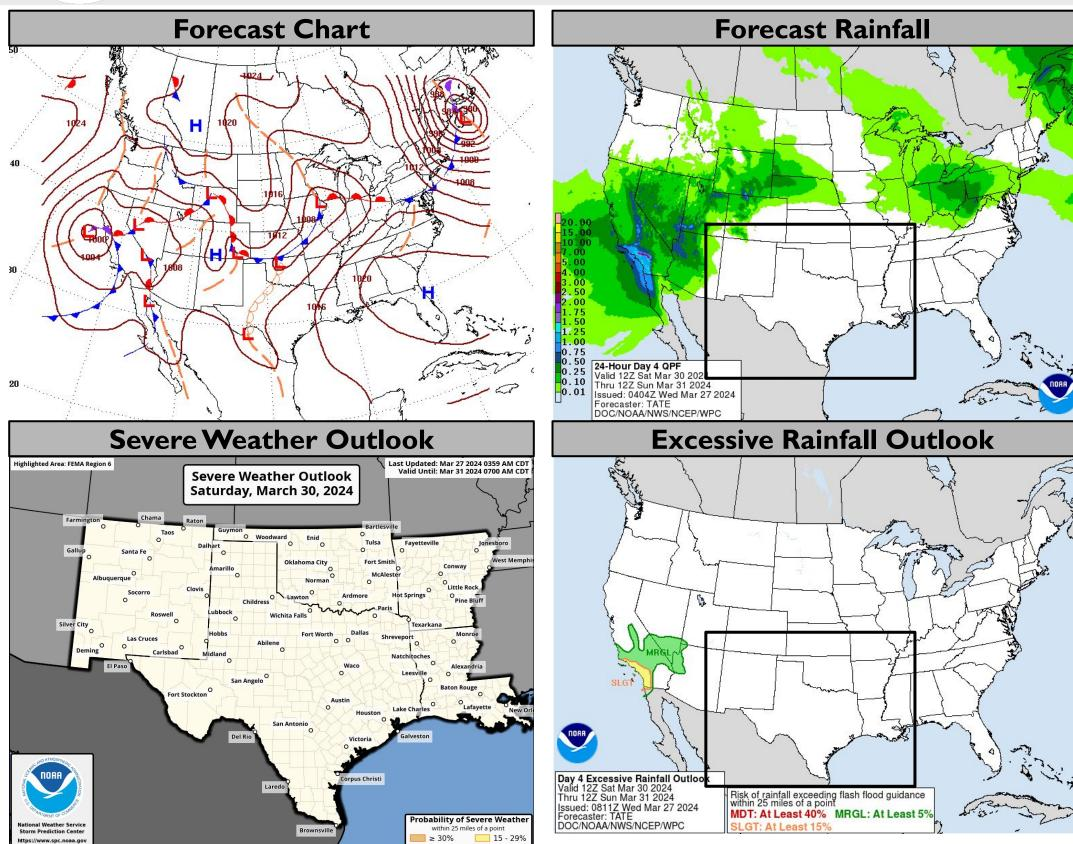
Friday's Weather



Elevated fire weather conditions across E NM,W TX into the TX/OK Panhandles.



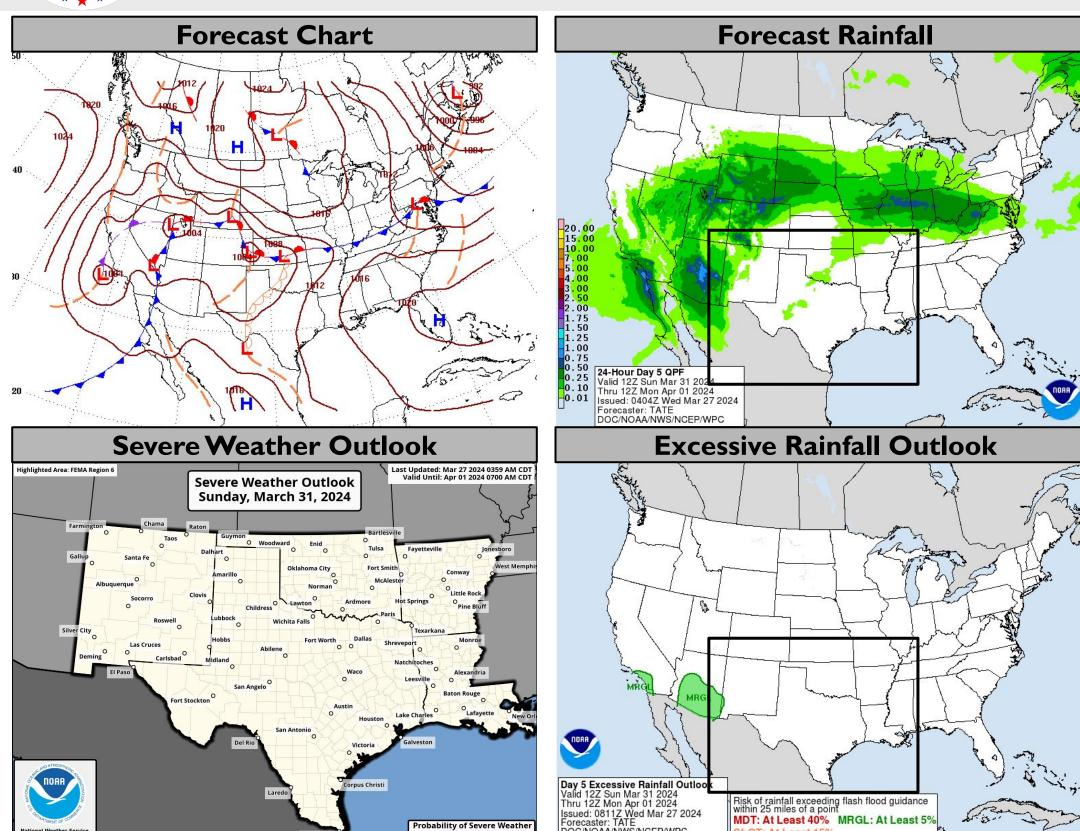
Saturday's Weather



Elevated fire weather conditions across E NM, W TX into the TX/OK Panhandles.



Sunday's Weather

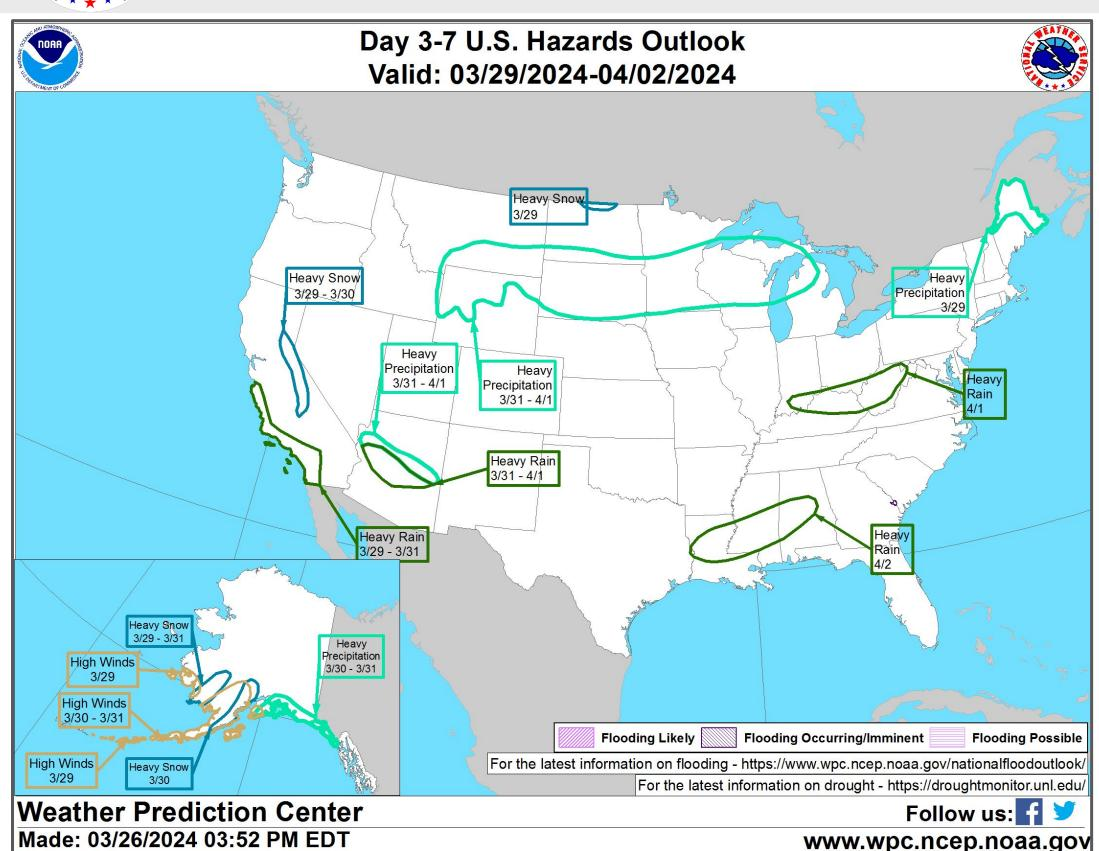


≥ 30%

Elevated fire weather conditions across E NM, W TX into the TX/OK Panhandles.



"Day 3-7" Hazards Outlook



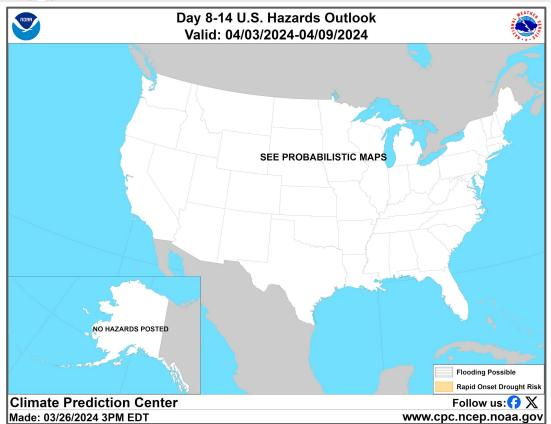
NOTE: These outlooks are issued in the afternoon and only issued on weekdays. Because of that and the fact that these slides are issued in the mornings:

- . The "day 3-7" will really be days 2-6
- 2. This slide will be hidden on Mondays and Sundays so the data/information is not too old

For additional information on this outlook go to https://origin.wpc.ncep.noaa.gov/threats/threats.php



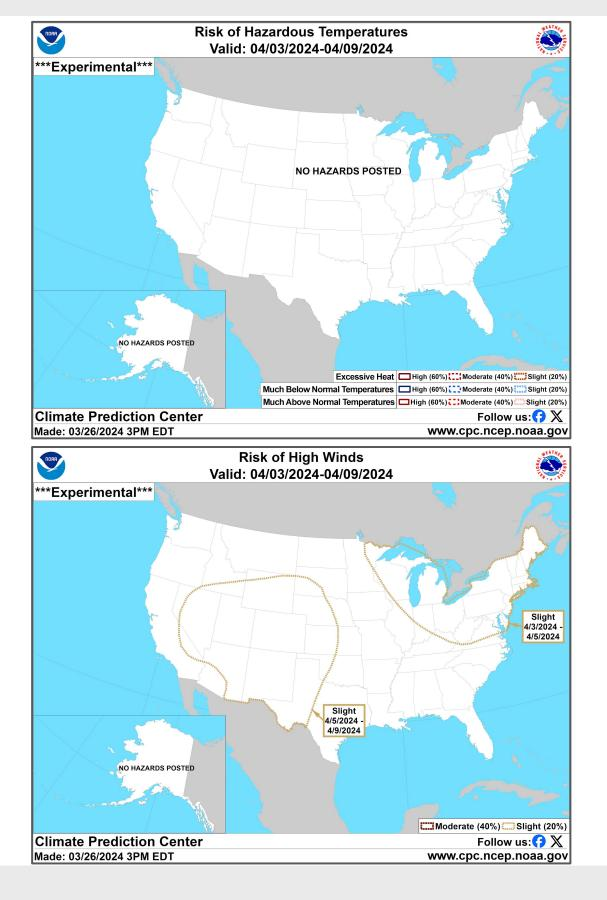
"Day 8-14" Hazards Outlook

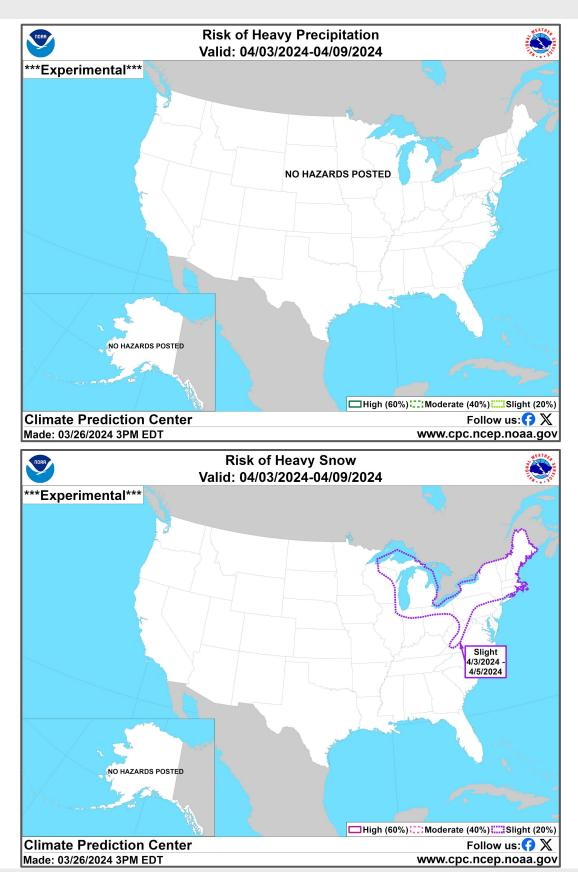


NOTE: These outlooks are issued in the afternoon and only issued on weekdays. Because of that and the fact that these slides are issued in the mornings:

- I. The "day 8-14" will really be days 7-13
- 2. This slide will be hidden on Mondays and Sundays so the data/information is not too old

For additional information on this outlook go to https://www.cpc.ncep.noaa.gov/products/predictio ns/threats/threat.php

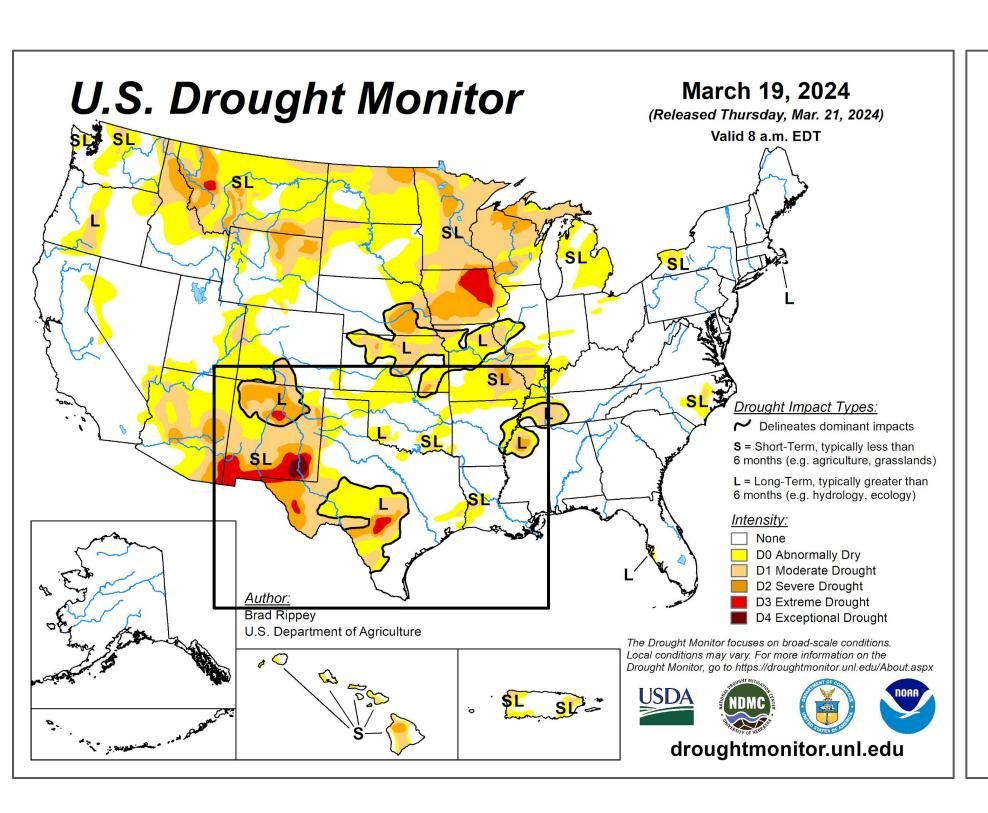


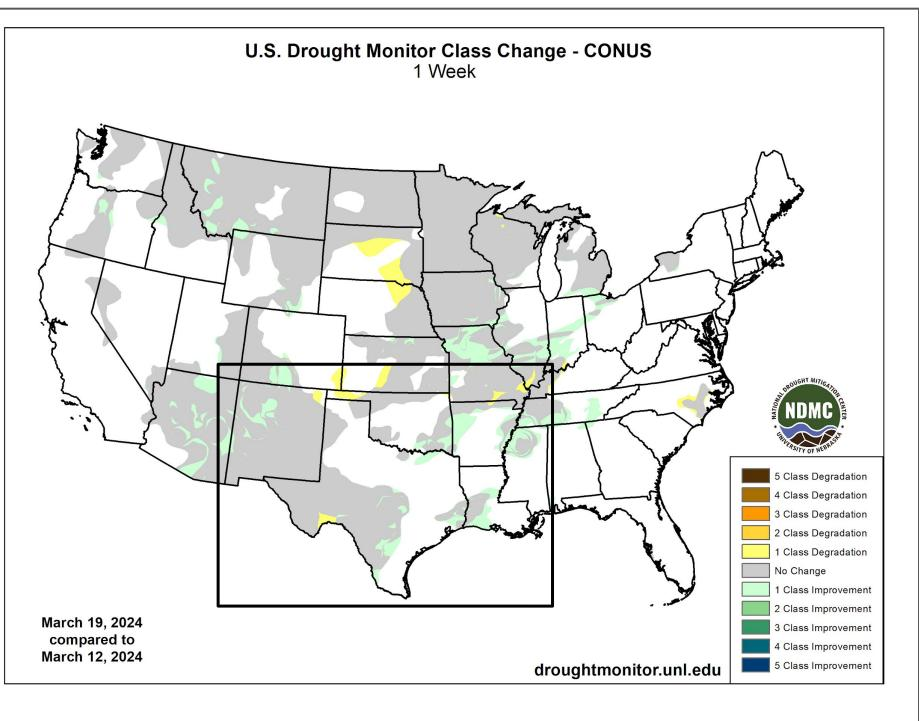






Drought Monitor



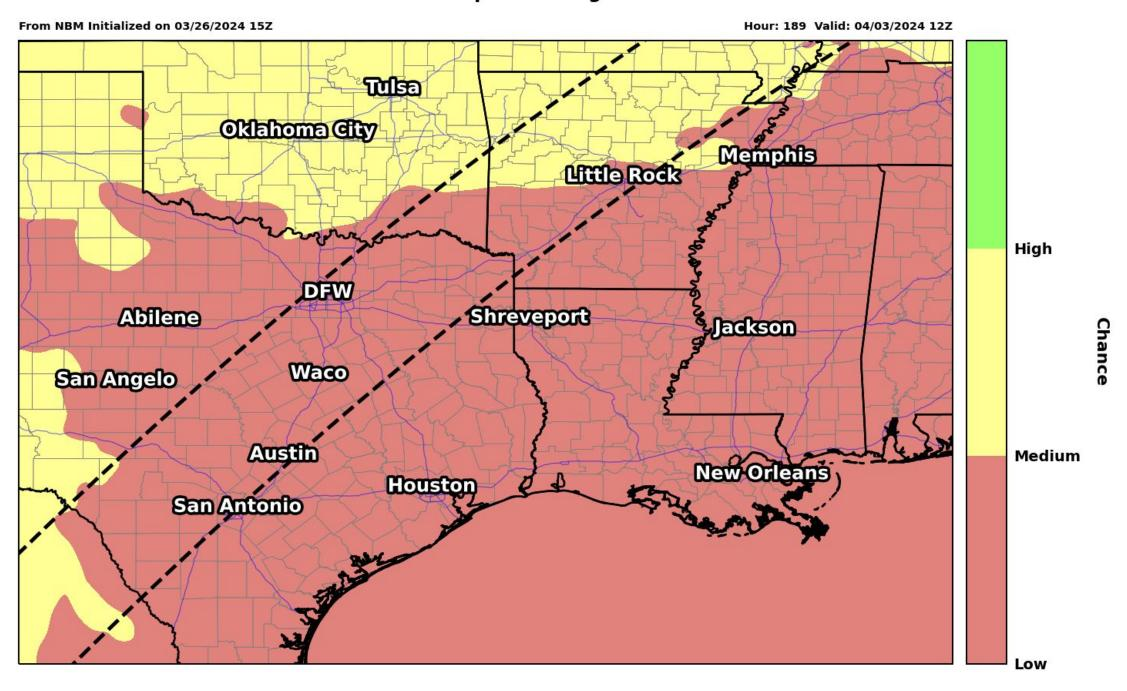






April 8, 2024 Eclipse Cloud Cover

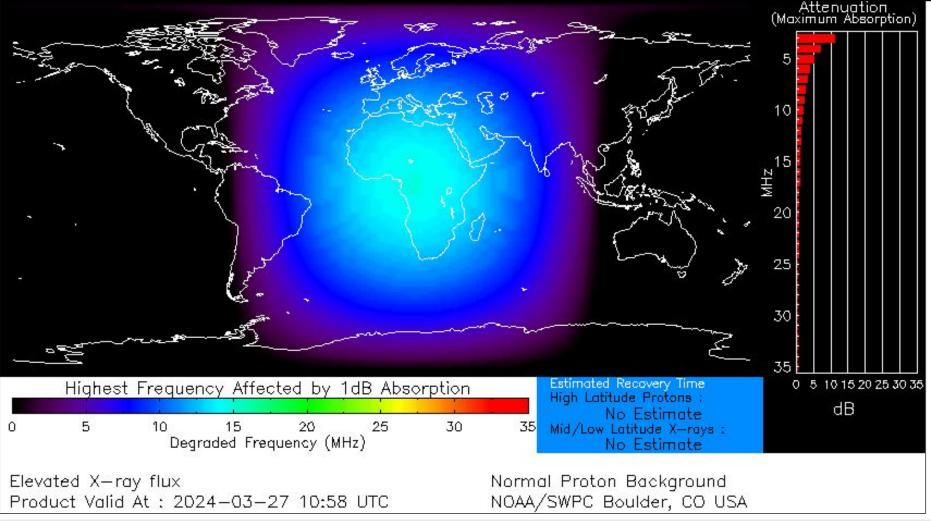
Chance of Favorable Eclipse Viewing Conditions






Space Weather 3-Day Forecast

	Wednesday, Mar 27	Thursday, Mar 28	Friday, Mar 29
Geomagnetic Storms	Quiet (Max Kp = 2)	Quiet (Max Kp = 2)	Quiet (Max Kp = 2)
Solar Radiation Storm (S1-S5)	30%	30%	30%
Radio Blackout (R1-R2)	75%	75%	75%
Radio Blackout (R3-R5)	25%	25%	25%



Space Weather Storm Scales

Latest 3-Day Space Weather Forecast



	We	ather "Threat" Matrix	
Color	Definition	Criteria	Example(s)
Green	Very Common Safety: Rarely a Direct Threat to Life and Property Impact Potential: Typically Results in Little to No Inconvenience to Daily Routines	Severe: Marginal Risk from SPC Flooding: Minor flooding expected over localized areas Tropical: None Fire Weather: No Watches/Warnings, fuel moisture above 10% or green up active	Thunderstorms expected over MS this afternoon; a few may produce winds to knock down a few trees Something that happens almost every day in a particular season such as sea breeze storms in FL
Yellow	Somewhat Common — Happens Frequently Safety: Rarely a Direct Threat to Life and Property Impact Potential: Typically Results in Some Inconvenience to Daily Life	Severe: Slight Risk from SPC Flooding: Nuisance flooded expected for a widespread area, or Minor flooding expected over isolated areas Tropical: A weak tropical wave expected to move towards or near any coastline Fire Weather: Red Flag Watches/Warnings and/or SPC outlines enhanced or critical fire outlook	 2-3 inches of rainfall expected over central AL today and tonight; some minor (brief) street flooding possible Scattered severe storms possible, one or two tornadoes expected, along with reports of strong winds/wind damage and ~1" hail
Orange	Uncommon — A Few Times a Year Safety: Often Threatening to Life and Property, Some Damage Unavoidable Impact Potential: Typically Results in Minor Disruption to Daily Life	Severe: Enhanced Risk from SPC Flooding: Minor flooding expected over a widespread area (including urban locations), or Moderate flooding expected over isolated areas Tropical: A Tropical Storm expected to move towards or near any coastline Fire: Critical fire outlook for more than 2 consecutive days, Warnings for 2 or more consecutive days, D3-D4 drought conditions	A snow/sleet mix is expected to move through or near the Atlanta area tomorrow morning; travel impacts likely Numerous severe storms possible, a few tornadoes possible along with several reports of wind damage along with damaging hail Some large fires reported, burn bans advertised, critical conditions expected
Red	Rare – Once every 1-5 Years Safety: Extensive Property Damage Likely, Life Saving Actions Also will be Needed Impact Potential: Will likely result in Large Disruption to Daily Life	Severe: Moderate Risk from SPC Flooding: Moderate flooding expected over a widespread area (including urban locations) Tropical: A Hurricane expected to move towards or near any coastline Fire: Large areas of critical conditions for 2 or more days, Warnings for 3 or more days, Severe to extreme drought	A Category 1 hurricane will be moving towards the NE Gulf in the next few days Widespread severe storms likely, strong tornadoes, widespread wind damage, and destructive hail Large fires ongoing throughout the area with critical fire weather conditions expected to continue
Purple	Very Rare – Once Every 5-10 Years Safety: Property Damage Unavoidable, Immediate Action to Save Life will be Needed Impact Potential: Typically results in Long-Lived Widespread Major Disruption to Daily Life	Severe: High Risk from SPC Flooding: Major flooding expected over a widespread area (including urban locations) Tropical: A Major Hurricane (Cat3 or greater) expected to move towards or near any coastline Fire: Large area of critical conditions for 2 or more days, Warnings for 3 or more days, long term (months) of severe to extreme drought	A Category 4 hurricane is headed towards the Carolinas; major storm surge, flooding and damaging winds anticipated to begin tomorrow Widespread severe storms expected, tornado outbreak probable with long- lived, very widespread and particularly intense storms

Criteria for the color codes in this briefing is to the left, please provide any feedback to

sr-srh.roc@noaa.gov



National Weather Service

Southern Region Headquarters Regional Operations Center Fort Worth, TX



Phone: (682) 703-3747



Facebook: NWSSouthern



E-mail: sr-srh.roc@noaa.gov



Twitter: NWSSouthern



Web: www.weather.gov/srh



Instructions: Auto-Update Dates/Tables

UPDATE CURRENT SLIDES

- I. Navigate to the top main menu and select Local > Update Slide Dates
- 2. Verify dates/tables are correct.
 - a. Note The tables only advance forward one day. If multiple days have passed since the last update, then you may need to run the script again to advance the tables to the correct slide.

No significant weather expected.

** DO NOT DELETE ABOVE TABLE**

THIS IS A STENCIL SLIDE TO POPULATE DAY 7 WITH A NEW TABLE.

CREATE NEW SLIDE

The script leverages the "alt text" properties to identify the target slide elements and run an action.

- I. Add your text box, table, etc, then right-click and select Format options.
- 2. Expand the **Alt Text** section.
- 3. Follow the guidelines below for the slide title and table.

Slide Title Text (left click/select text box in the title, then right click and select Alt Text)

Description: MUST follow the pattern |**Day#**|. The script keys on the frames |** and **| as well as the Day# without space to find the day and format the text string. No rules for text that lives outside of the frames.

Title: Set to dateTitle. This will flag the script to act on the text box.

**	Day6** 's Weather
Adv	anced options
арр	a title to your image. This will ear as the tooltip when published to web.
da	reTitle

Slide Table

Description: MUST follow the pattern Day#. No spaces.

Title: Set to date Table. This will flag the script to grab the table and move to another slide.

Day7	
Advano	ced options
Add a ti	tle to your image. This will as the tooltip when published to
dateTa	able

