Texas Division of Emergency Management Texas State Operations Center





Thursday, April 4th, 2024 As of 0900 CDT

Incidents Reported to the

State Operations Center (last 24 hours)				
DATE	SUBJECT	LOCATION		
04/03/24	Final Report of a Boil Water Notice	Garza County		
04/03/24	Initial Report of Powderhorn Refuge Wildfire	Calhoun County		
04/03/24	Final Report of the Powderhorn Refuge Wildfire	Calhoun County		

04/03/24

04/04/24

04/04/24

04/04/24

04/04/24

, ,						
04/04/24	-/24 Final Report of a Road Closure (Texas Spur 216) Maverick County					
Informational Products Distributed by the State Operations Center						
DATE	DATE SUBJECT					
04/03/24	NWS Amarillo: Fire Weather Briefing - For Saturday 4/6/2024					
		_				

NWS Fort Worth: Weather Update Highlights through April 9th

NWS El Paso, TX/Santa Teresa, NM: Weather Hazards Outlook

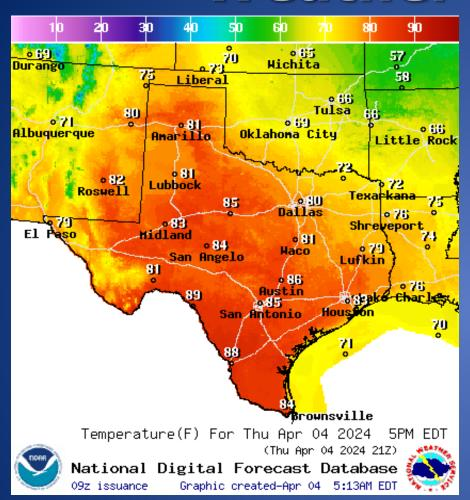
Daily NWS Threat Brief for Thursday, April 4, 2024, for FEMA Region 6

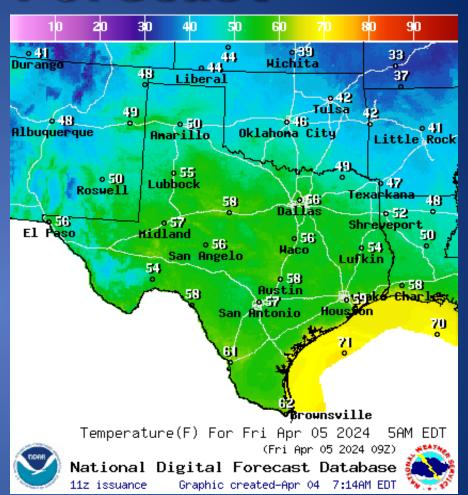
NWS Norman, OK: Seasonal Readiness Slides

NWS Shreveport, LA: Eclipse Forecast Update

Informational Products Distributed			
4/04/24 Final Report of a Road Closure (Texas Spur 216) Maverick County			
04/03/24	Initial Report of a Road Closure (Texas Spur 216)	Maverick County	
04/03/24	Final Report of the Powderhorn Refuge Wildfire	Calhoun County	
04/03/24	Initial Report of Powderhorn Refuge Wildfire	Calhoun County	

Weather Forecast



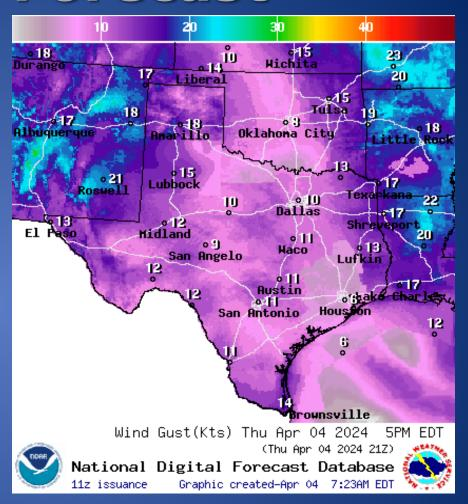


Highs

Lows

Weather Forecast

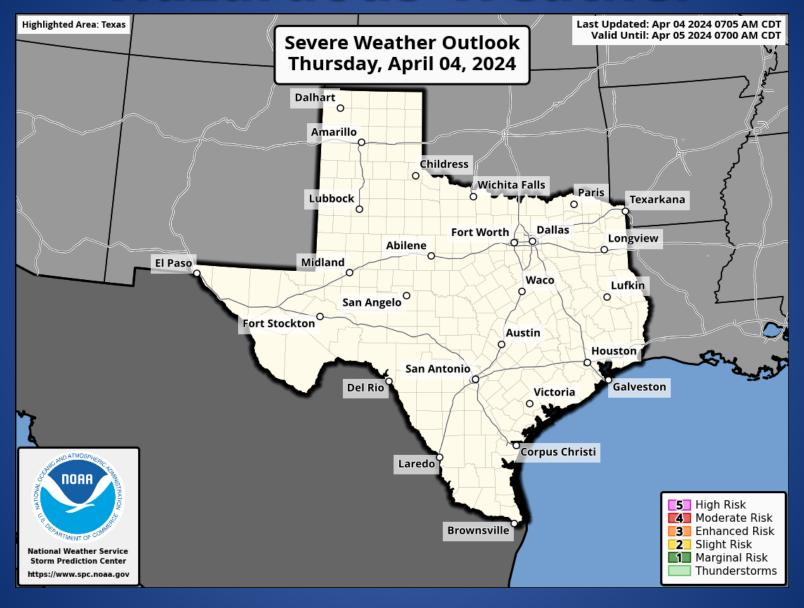
oji) Hichita 912 Liberal · 10 Tulsa 0|| Amarillo Oklahoma/City o 12 Little Rock Albuquerque o | | | Lubbock p ∘ 15 /Rosue/1 Texarkana Dallas Shreveport Hidland Hāco San Angelo Lufkin o:// Austīn San Antonia Brownsville WindSpd(Kts) & WindDir For Thu Apr 04 2024 (Thu Apr 04 2024 21Z) National Digital Forecast Database Graphic created-Apr 04 7:20AM EDT 11z issuance



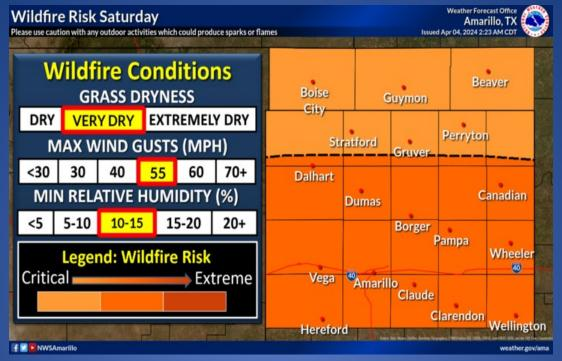
Wind Speeds

Gusts

Hazardous Weather

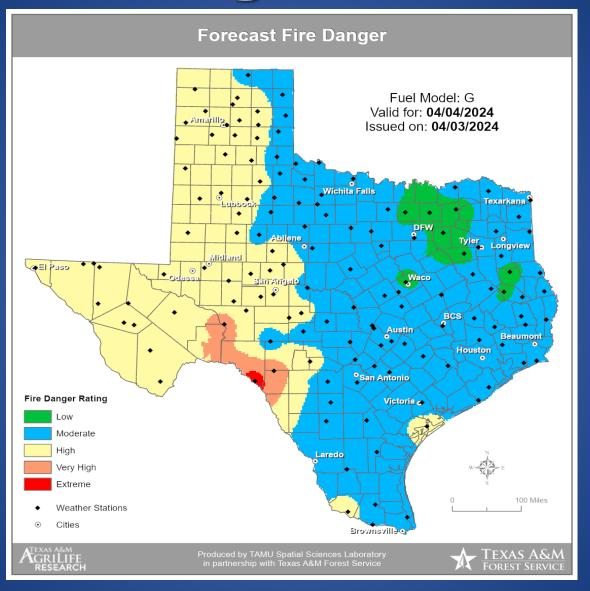


Hazardous Weather

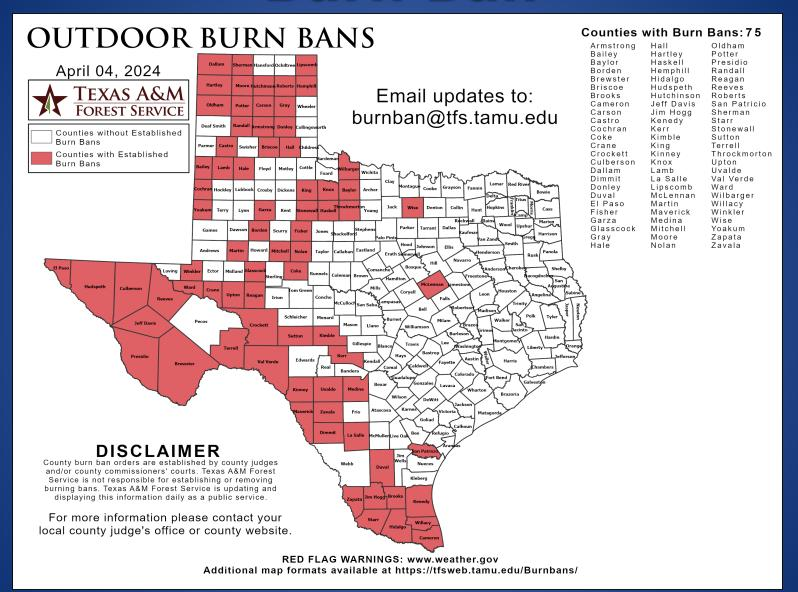


Dry and windy conditions will create critical fire weather concerns on Saturday, especially across the southern two thirds of the combined Panhandles.

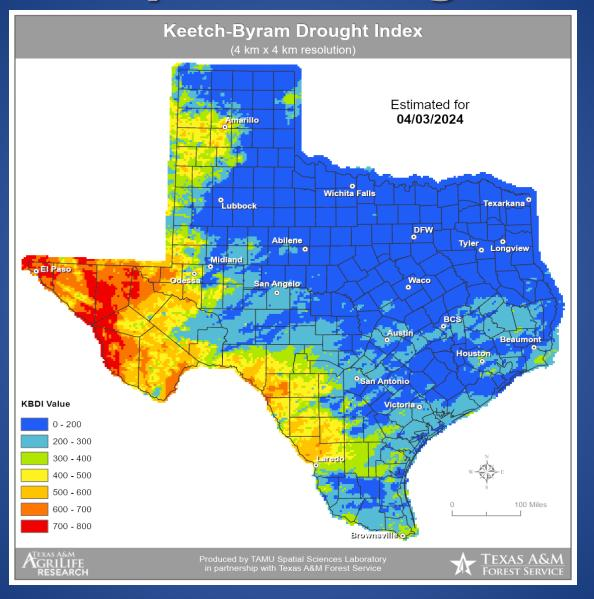
Fire Danger Forecast



Burn Ban

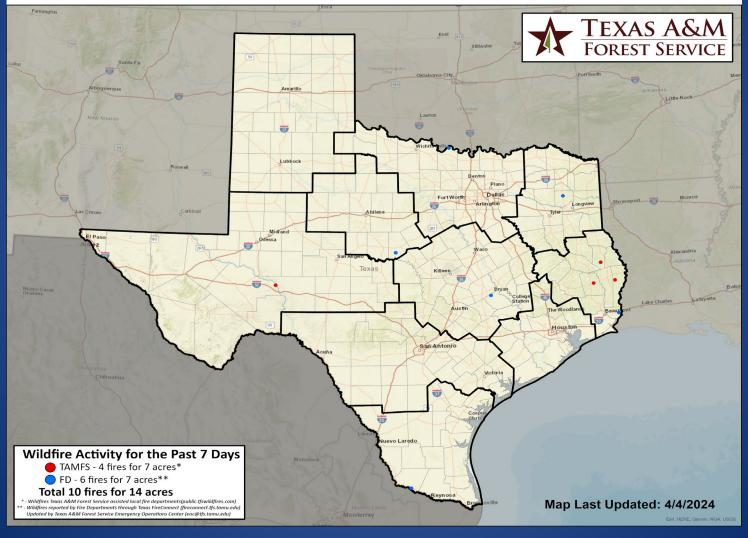


Keetch-Byram Drought Index



Fire Activity (*Last 24 Hours)

Report of 158 (No Change) fires and 1,251,806 (No Change) acres have been burned this year. There are 75 (+2) counties with burn bans. The Keetch–Byram Drought Index list contains 21 (No Change) counties with an average over 400.



Training

DATES		TITLE	COURSE	LOCATION
04/01/24	04/04/24	sUAS for Public Safety Personnel H-600		Belton
04/01/24	04/12/24	Rescue Specialists (Certification Course)	H-515 Texas City	
04/02/24	04/04/24	Public Information Basics	E/L-105 San Antonio	
04/02/24	04/04/24	Intermediate ICS for Expanding Incidents	MGT-904	Kyle
04/02/24	04/04/24	Intermediate Incident Command System for Expanding Incidents, ICS 300	G/ICS-300	Dallas
04/02/24	04/04/24	Intermediate Incident Command System for Expanding Incidents, ICS 300	G/ICS-300	Austin
04/02/24	04/04/24	Public Information Basics	E/L-105	Abilene
04/02/24	04/12/24	Texas EMC Response to Recovery	TX-2000	Bryan
04/03/24	04/04/24	HazMat Incident Command (Certification Course)	H-502	Stafford

Training

DAT	ΓES	TITLE	COURSE	LOCATION
04/04/24	04/04/24	Hurricane Awareness	AWR-343	Sinton
04/04/24	04/05/24	Advanced Incident Command System for Complex Incidents, ICS 400	G/ICS-400	El Paso

Statewide Significant Events

DA ⁻	TES	LOCATION	EVENT
04/01/24	04/05/24	Baytown	Baytown Youth Fair and Rodeo
04/04/24	04/07/24	San Antonio	Valero Texas Open PGA Tournament