Texas Division of Emergency Management Texas State Operations Center





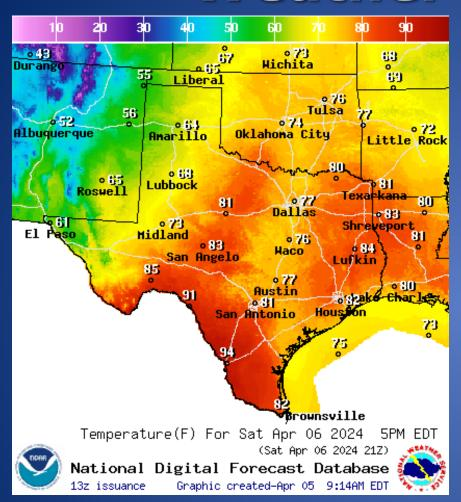
Saturday, April 6th, 2024 As of 0900 CDT

Incidents Reported to the State Operations Center (last 24 hours)

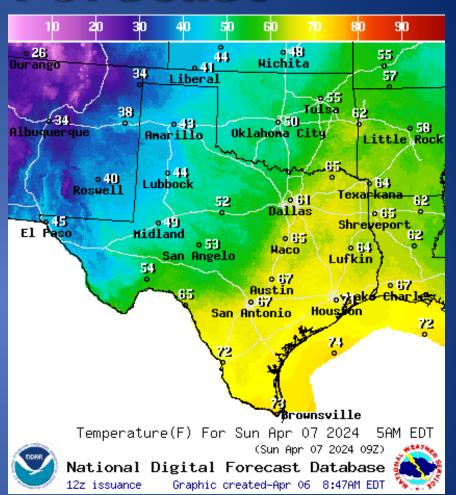
DATE	SUBJECT	LOCATION
04/05/24	Initial Report of a Road Closure (US 57)	Zavala County
04/05/24	Initial Report of a Wildfire	Presidio County
04/05/24	Report of the Foster Gin Fire	Swisher County
04/05/24	Update Report of the Dominguez Fire	Presidio County
04/05/24	Final Report of a Road Closure (US 57)	Zavala County
04/05/24	Update Report #2 of the Dominguez Fire Presidio County	
04/06/24	Initial Report of a Road Closure of Northbound US Live Oak County 281	
04/06/24	Final Report of the Road Closure of US 281 Live Oak County	

Informational Products Distributed by the State Operations Center

DATE	SUBJECT	
04/05/24	NWS Amarillo: Critical Fire Weather Conditions Saturday 4/6	
04/05/24	NWS West Gulf RFC: Heavy Rainfall Expected Next WeekExpect Renewed River Flooding	
04/05/24	NWS Fort Worth: Weather Highlights through April 9th	
04/05/24	NWS Midland/Odessa: Strong Winds and Fire Weather This Weekend	
04/05/24	NWS El Paso, TX/Santa Teresa, NM: NWS Situational Awareness Briefing for Fire Weather Concerns	
04/06/24	NWS Shreveport, LA: Eclipse Forecast Update for April 6th 2024	
04/06/24	NWS Lake Charles, LA: Severe Weather & Flooding Concerns This Week	
04/06/24	Daily NWS Threat Brief for FEMA Region 6	



Weather Forecast

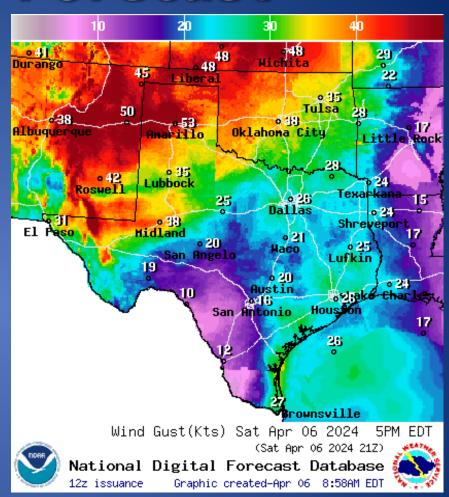


Highs

Lows

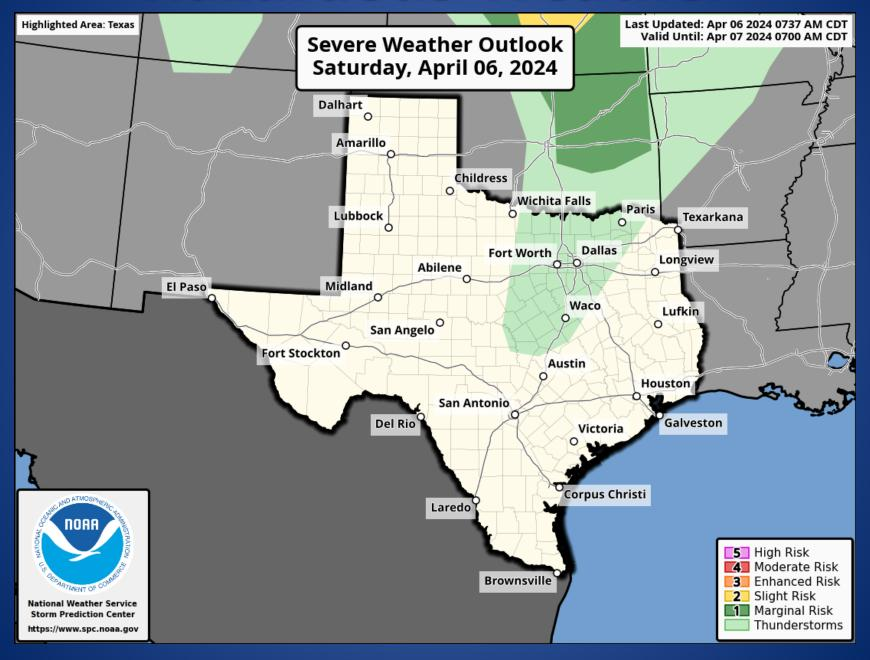
Weather Forecast

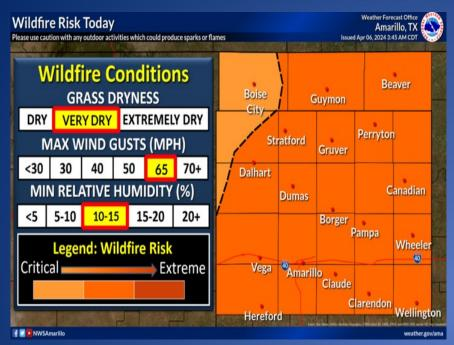
Se 24 Miles の問 Hichita Durango Libera albuquerque Amarillo Oklahoma City Little Rock o 28) Wa 23 e27 Hidland Shreyeport San Angelo San Antonio Hous WindSpd(Kts) & WindDir For Sat Apr 06 2024 (Sat Apr 06 2024 21Z) National Digital Forecast Database Graphic created-Apr 06 4:21AM EDT 08z issuance



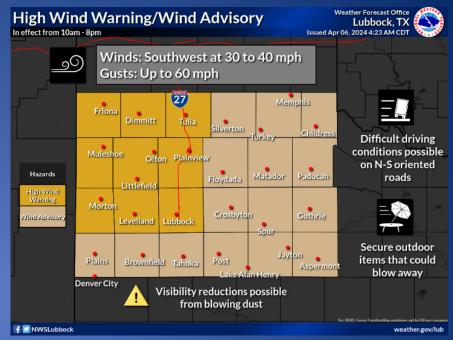
Wind Speeds

Gusts





Dry and windy conditions will create critical fire weather concerns today. Strong critical wildfire conditions have now extended further into the northwest. Potential max wind gusts may now be strong as 65 mph.



A High Wind Warning is in effect today from 10 AM until 8 PM for portions of the South Plains and the far southwest Texas Panhandle. West winds of 30 to 40 mph with gusts to 60 mph are likely. Secure loose outdoor items and drive with extra caution.

Extreme Fire Weather Today





WHEN: 12 PM Saturday to 12 AM Sunday.
WINDS: South to southwest 25 to 35 mph, gusts up to 55 mph.

RELATIVE HUMIDITY: As low as 10 percent. TEMPERATURES: Up to 82.

IMPACTS: Any fires that develop will spread rapidly.

Outdoor burning is strongly discouraged

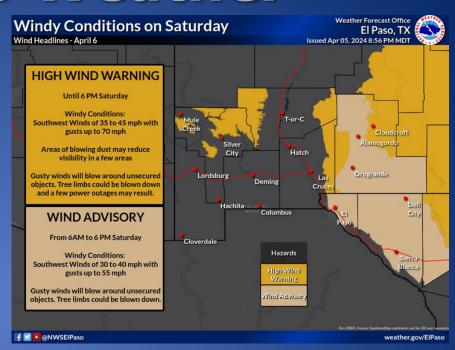


A Red Flag Warning is in effect for western Oklahoma and parts of western north Texas on Saturday afternoon and evening due to critical to weather conditions. extreme fire Southwest winds gusting up to 55 mph and verv low afternoon relative humidities will lead to dangerous wildfire behavior.





Critical fire weather conditions expected today for the entire region as humidity will fall to single digits and winds will be gusting up to 55 mph (with higher winds expected in the mountains). Do not burn outdoors! Avoid any activities that may accidentally cause a spark, do NOT throw cigarettes on the ground, and secure chains to your car or truck. Any fires that develop could quickly get out of control.

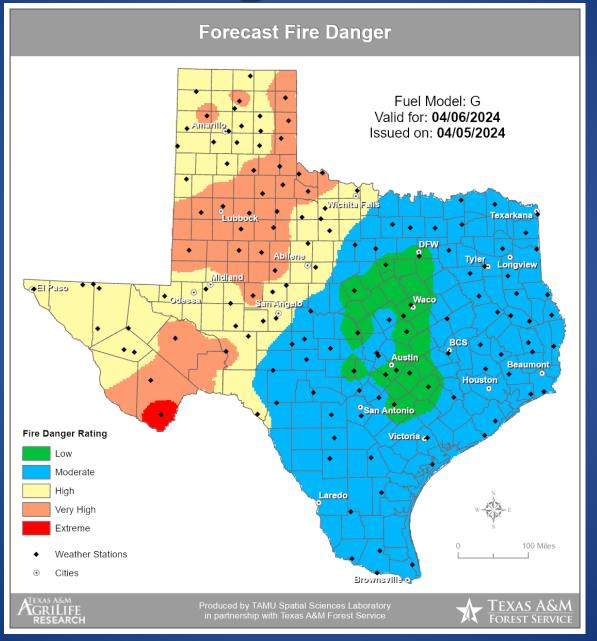


Wind Headlines for Saturday April 6th


Weather Warnings/Advisories Issued

DATE	WARNING TYPE	LOCATION
04/05/24	High Wind Warning	Culberson County
04/06/24	High Wind Warning	Armstrong, Bailey, Carson, Castro, Cochran, Dallam, Deaf Smith, Gray, Hale, Hansford, Hartley, Hemphill, Hockley, Hutchinson, Lamb, Lipscomb, Lubbock, Moore, Ochiltree, Oldham, Parmer, Potter, Randall, Roberts, Sherman, and Swisher Counties

Fire Danger Forecast

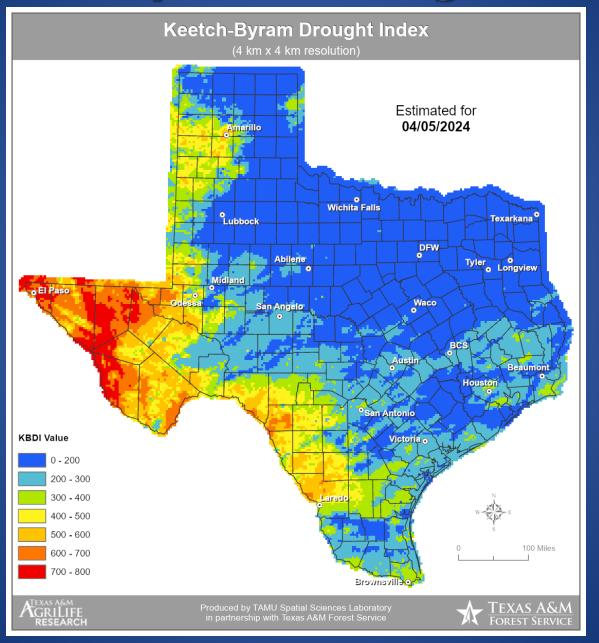


Burn Ban



RED FLAG WARNINGS: www.weather.gov Additional map formats available at https://tfsweb.tamu.edu/Burnbans/

Keetch-Byram Drought Index

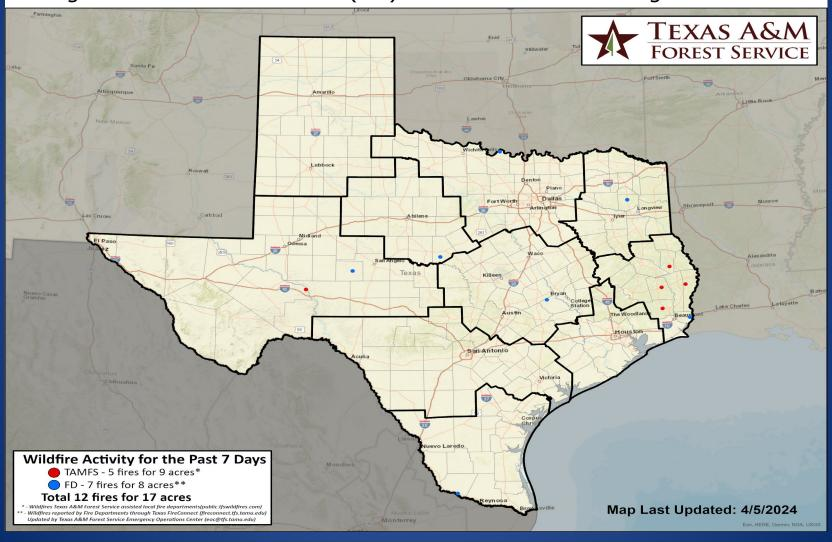


Fire Weather Warnings/Watches/Statements

DATE	WARNING TYPE	LOCATION
04/05/24	Red Flag Warning	Bailey, Baylor, Briscoe, Castro, Childress, Cochran, Coke, Cottle, Crosby, Dickens, Dimmitt, Edwards, Maverick, Uvalde, Fisher, Floyd, Foard, Garza, Hale, Hall, Hardeman, Haskell, Hockley, Jones, Kent, Kinney, King, Knox, Lamb, Lubbock, Lynn, Maverick, Motley, Nolan, Parmer, Sterling, Stonewall, Swisher, Taylor, Terry, Throckmorton, Uvalde, Val Verde, Wilbarger, Yoakum, and Zavala Counties
04/05/24	Fire Danger Statement	Foard, Hardeman, and Knox Counties

Fire Activity (*Last 24 Hours)

Report of 160 (+1) fires and 1,251,809 (+2) acres have been burned this year. There are 77 (+1) counties with burn bans. The Keetch-Byram Drought Index list contains 22 (+1) counties with an average over 400.



Training

DATES		TITLE	COURSE	LOCATION
04/01/24	04/12/24	Rescue Specialists (Certification Course)	H-515	Texas City
04/02/24	04/12/24	Texas EMC Response to Recovery TX-2000		Bryan
04/05/24	04/07/24	Community Emergency Response Team (CERT) Course	G-317	Bedford
04/05/24	04/07/24	Community Emergency Response Team (CERT) Course G-317		Tyler

Statewide Significant Events

DA ⁻	ΓES	LOCATION	EVENT
04/04/24	04/07/24	San Antonio	Valero Texas Open PGA Tournament
04/05/24	04/07/24	Austin	COTA - US Moto Grand Prix of the Americas
04/06/24	04/06/24	Arlington	2024 Texas Rangers Game
04/06/24	04/06/24	Austin	Explore University of Texas
04/06/24	04/21/24	Dallas	Lone Star Classic