





FEMA Region 6 Weather Threat Briefing

Saturday, April 13, 2024

Disclaimer: The purpose of this briefing is to provide a <u>**Regional**</u> weather threat assessment and is meant as a general overview. County/Parish decision makers should consult their local NWS forecast offices for the latest detailed, local weather information. To find your local NWS forecast office, go to <u>www.weather.gov/srh</u>.



National Oceanic and Atmospheric Administration U.S. Department of Commerce

Prepared by **Brian Hoeth**



- Critical fire weather/windy conditions across NM, TX/OK Panhandles Monday.
- Slight to Enhanced risk of severe thunderstorms for OK, TX Panhandle, NW/W-CtrITX.
- Slight risk of severe thunderstorms for NETX, E OK, AR, N LA on Tuesday.
- Minor, isolated moderate/major river flooding across ETX, LA.



National Oceanic and tmospheric Administration U.S. Department of Commerce



FEMA Region 6 Threat Matrix

Next 5 Days

	Saturday, Apr 13	Sunday, Apr 14	Monday, Apr 15	Tuesday, Apr 16	Wednesday, Apr 17
Severe Storms			OK, NW/W-Ctrl TX, TX Panhandle	NETX, E OK, AR, N LA	
Heavy Rain / Flash Flooding			ΟΚ, ΝΨΤΧ	AR	
Fire Weather	NM,WTX, NW OK TX/OK Panhandles	SE NM,WTX	NM,TX/OK Panhandles WTX	SE NM,WTX	
Windy			NM,TX/OK Panhandles WTX		
Heat					
River Flooding	ETX, LA	ETX, LA	ETX, LA	ETX, LA	ETX, LA

*Threat levels are based on FEMA Region 6 criteria.

State or local threat level criteria may differ.*

For more details on the colors in the threat matrix refer to the last slide in this briefing.

	Risk Levels	Little to None	Minor	Moderate
NOAR	National Oceanic and Atmospheric Administra	ation		

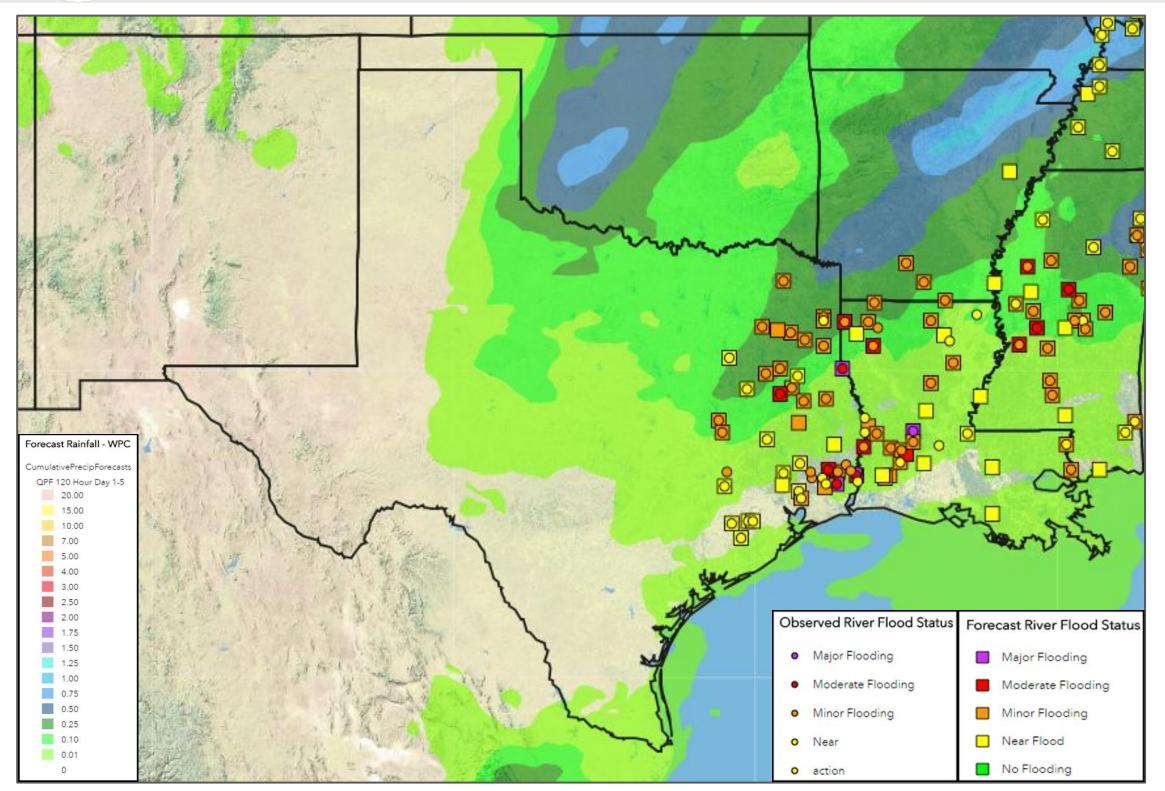
U.S. Department of Commerce

Major	Extreme
Natior	nal Weather Service
	Southern Region



5-Day Precipitation Forecast & River Flood Status

Note: Even though the image displays 5 days of forecasted rainfall, river forecasts only include 1-2 days of rainfall





National Oceanic and Atmospheric Administration

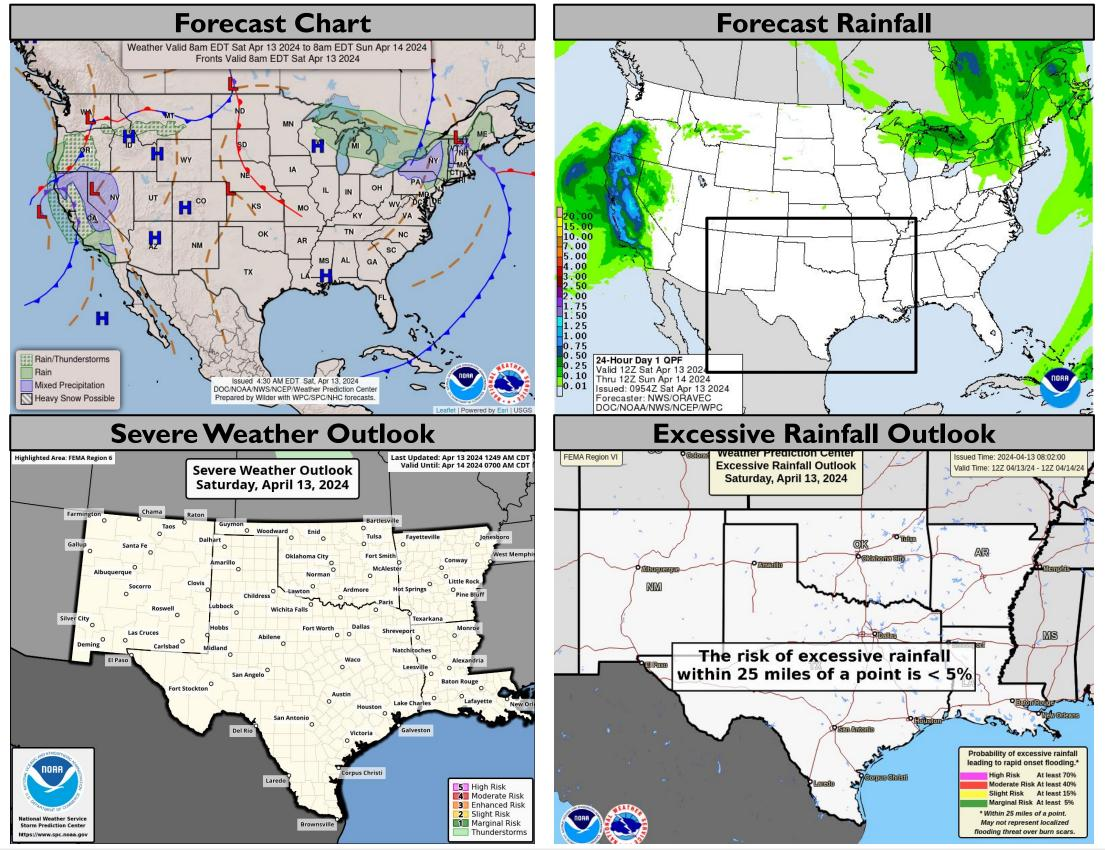
U.S. Department of Commerce

See <u>https://water.noaa.gov/</u> for latest river flooding

Minor, isolated moderate/major river flooding in ETX, LA. Impacts to secondary roads, agricultural, recreational areas. **Moderate/major flooding** impacting several homes. Sabine River at Logansport is forecast to reach 35 ft on Sunday around mid-day. At 35 ft, the Logansport municipal water plant will be in danger of flooding. Several dozens of homes will be flooded as well from Joaqun, Texas through the Logansport area.



Today's Weather





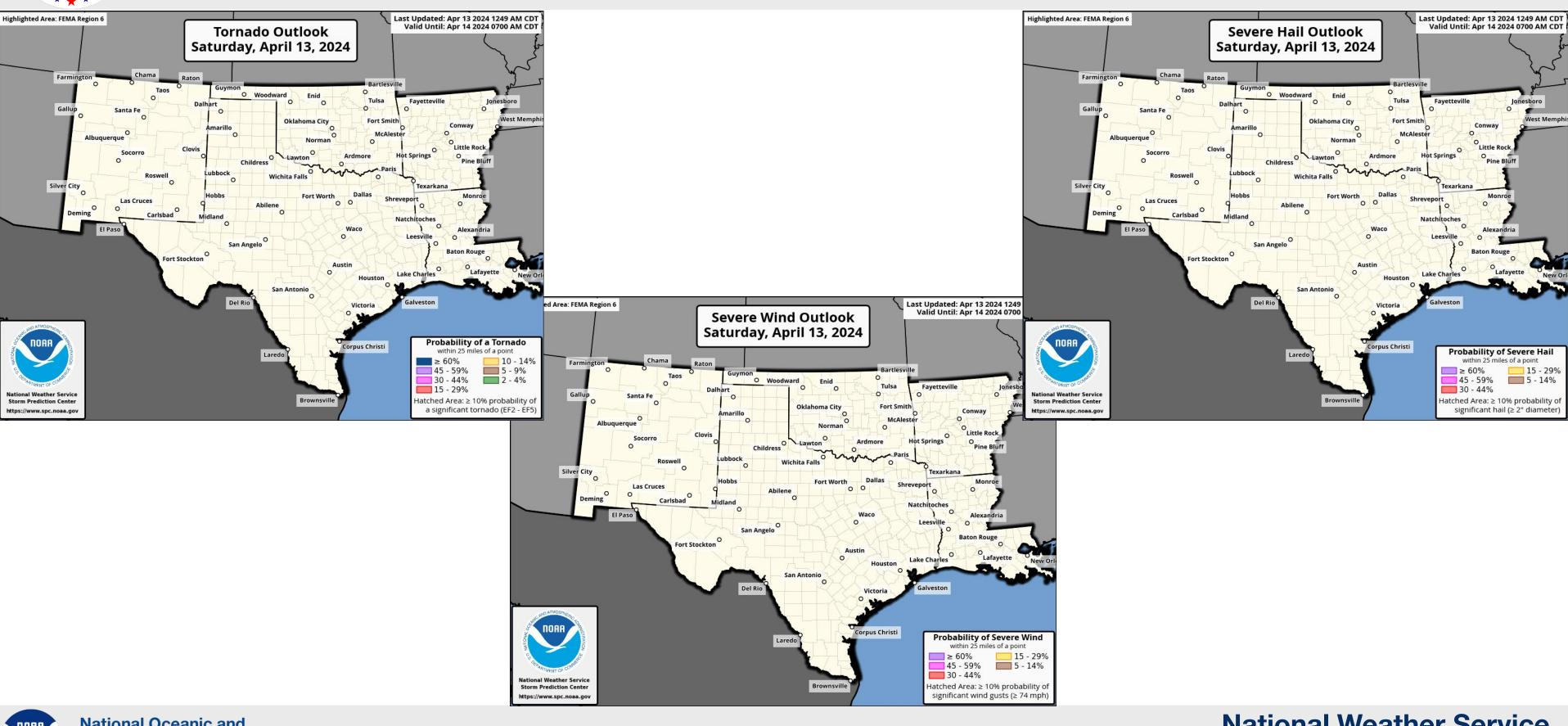
National Oceanic and Atmospheric Administration

U.S. Department of Commerce

Elevated fire weather conditions for NM,WTX, NW OK, TX/OK Panhandles.



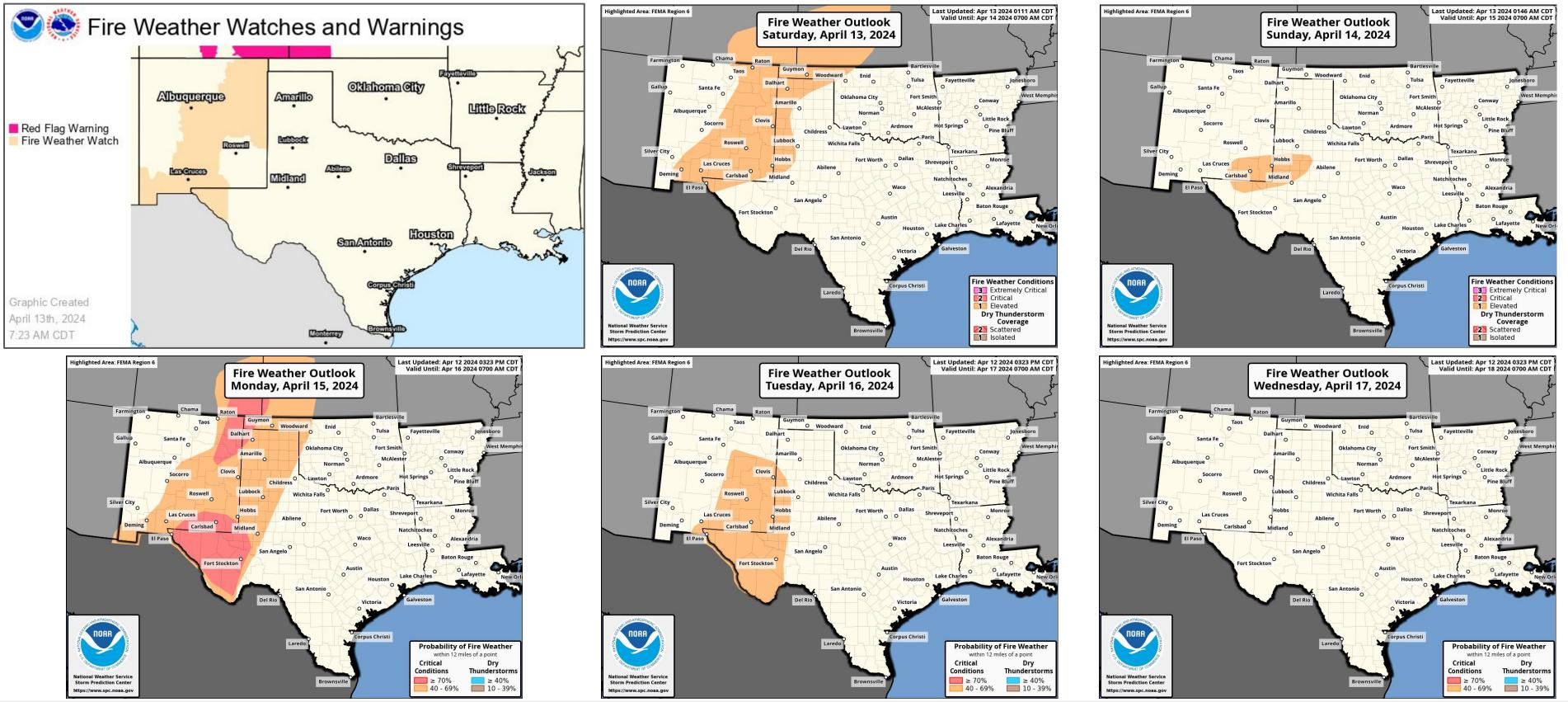
Today's Tornado & Severe Wind / Hail Probabilities





April 13, 2024

Fire Weather Outlooks



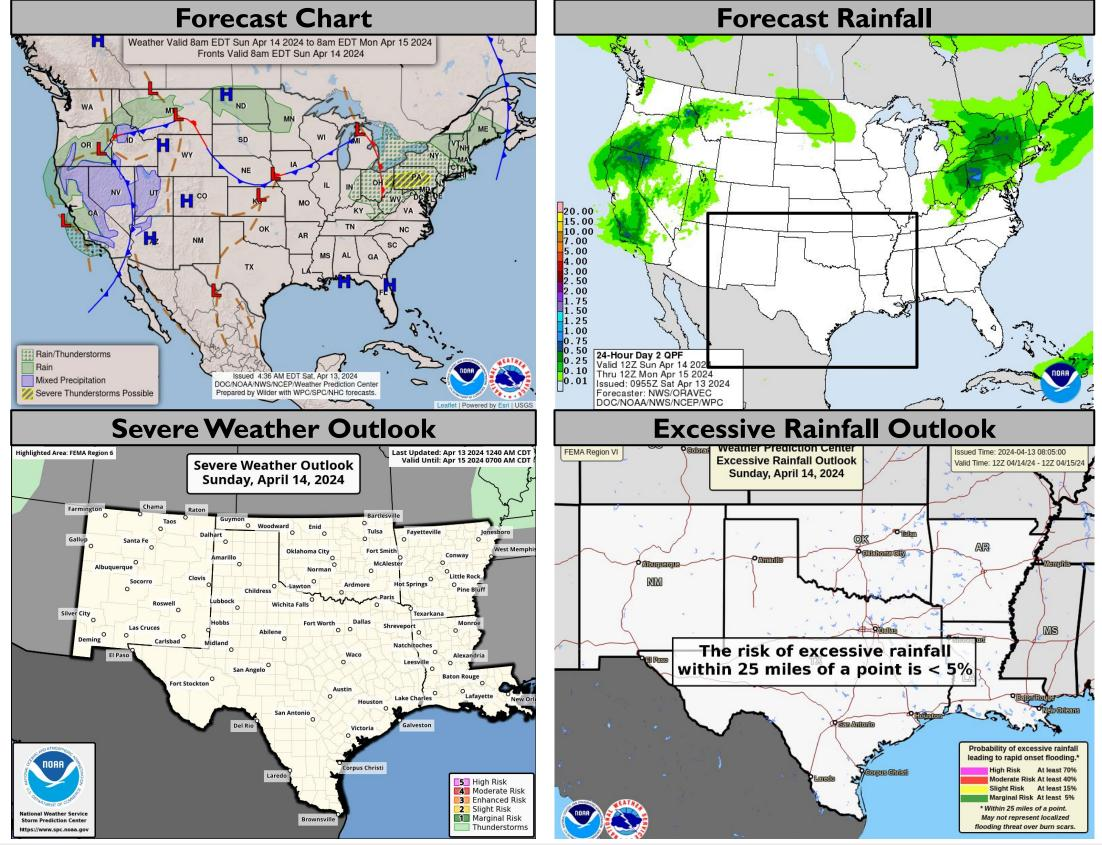


National Oceanic and Atmospheric Administration

U.S. Department of Commerce



Tomorrow's Weather





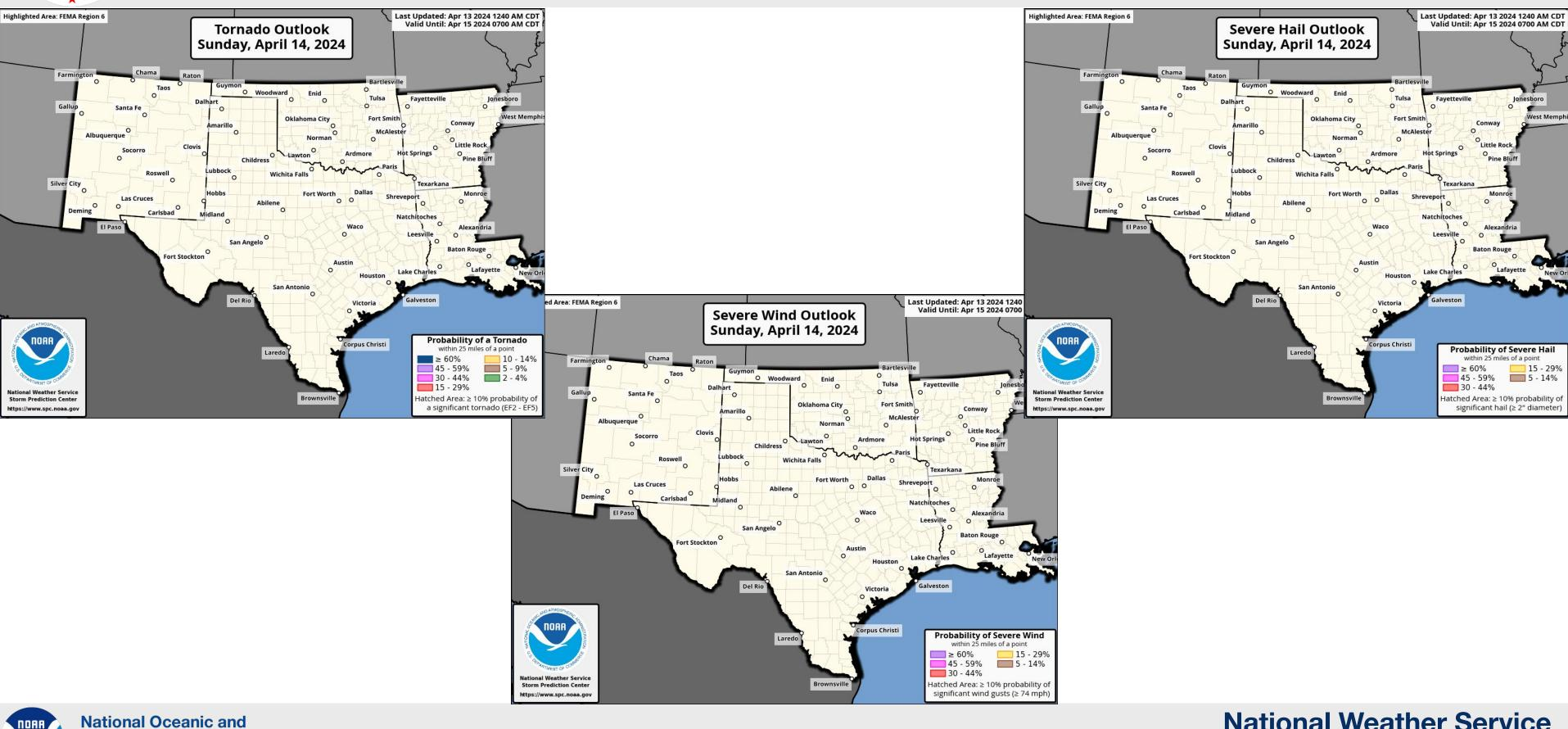
National Oceanic and Atmospheric Administration

U.S. Department of Commerce

Elevated fire weather conditions for SE NM,WTX.



Tomorrow's Tornado & Severe Wind / Hail Probabilities

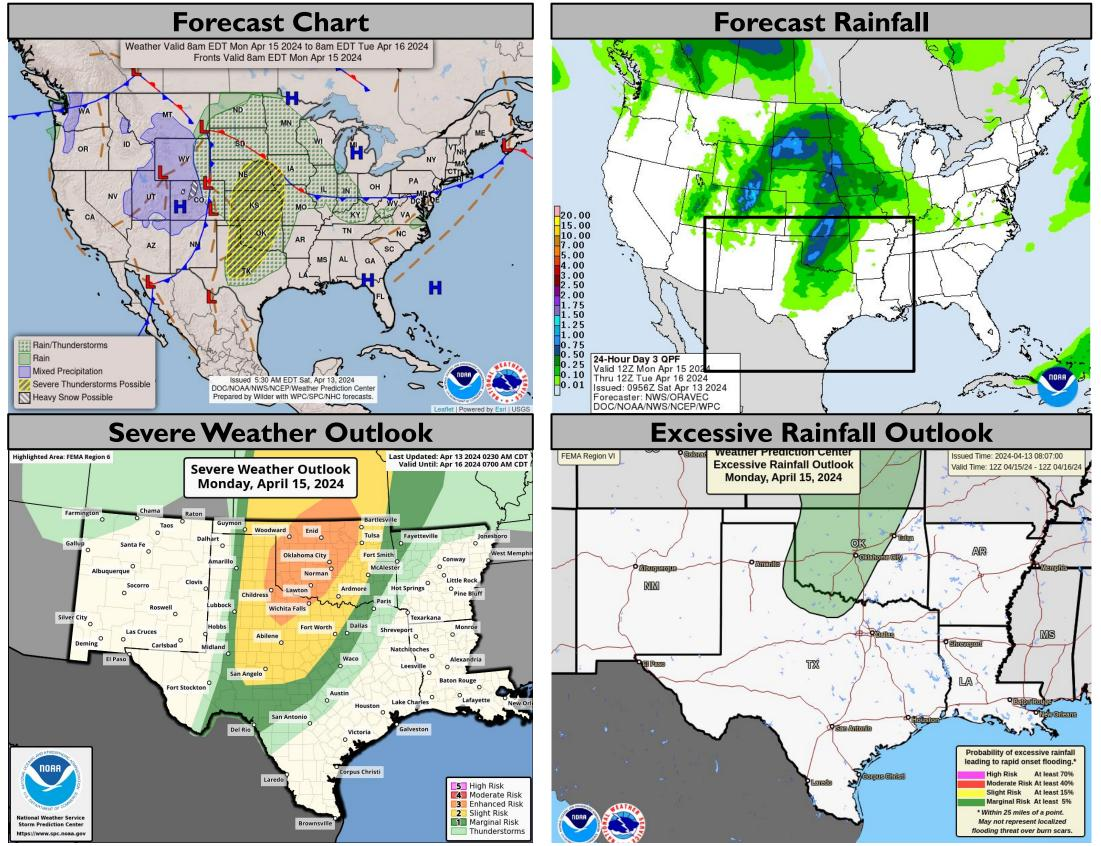


Atmospheric Administration

U.S. Department of Commerce



Monday's Weather





National Oceanic and Atmospheric Administration

U.S. Department of Commerce

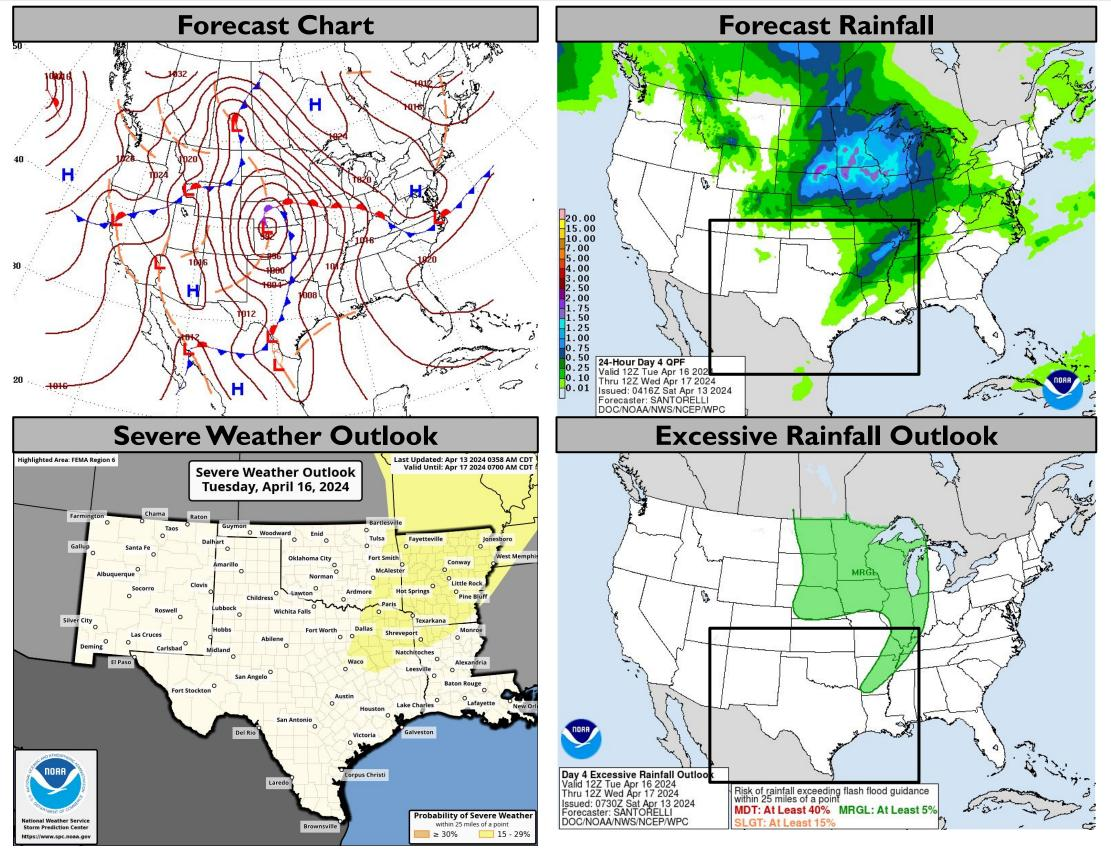
Slight to Enhanced risk of severe thunderstorms for OK, NW/W-Ctrl TX,TX Panhandle. Large to very large hail, damaging wind gusts, and a few tornadoes mainly Monday evening/night.

Marginal risk of isolated flash flooding across OK and NWTX.

Critical fire weather conditions in NM,TX/OK Panhandles,WTX. Winds could also result in downed trees, power outages, blowing dust/reduced visibility, hazardous travel conditions.



Tuesday's Weather





National Oceanic and Atmospheric Administration

U.S. Department of Commerce

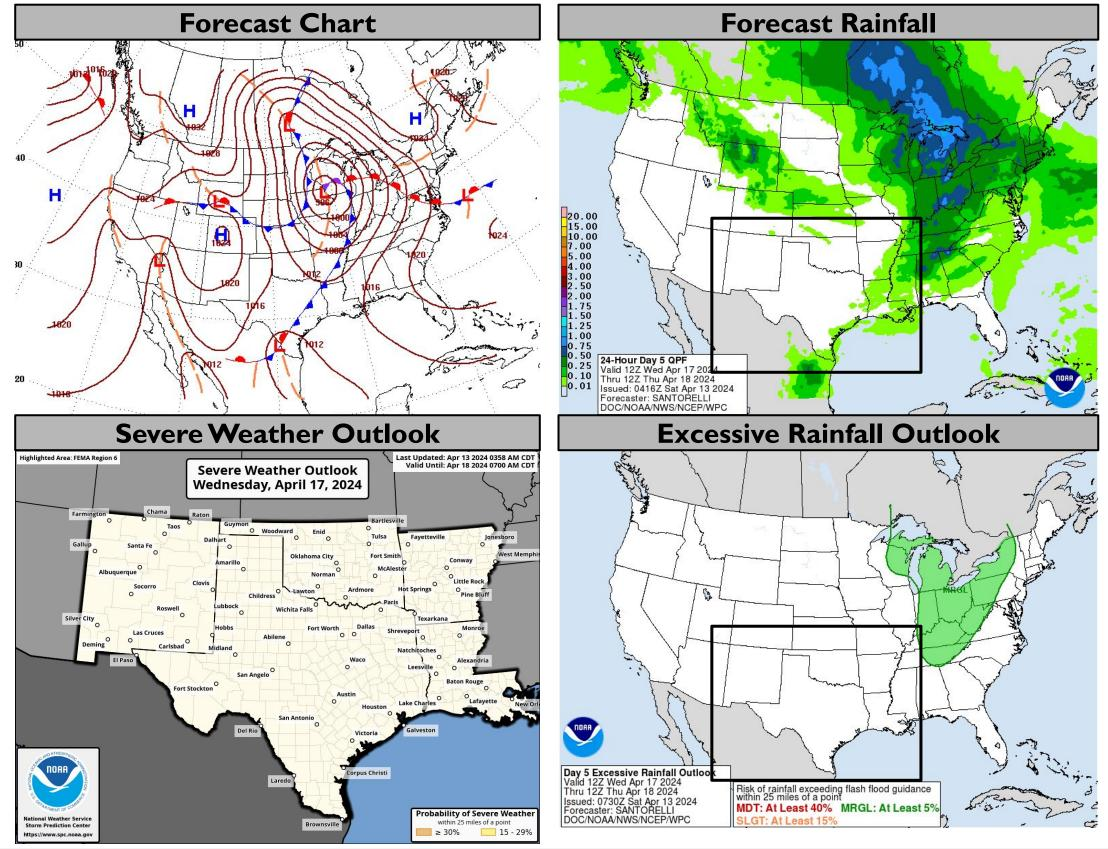
Slight risk of severe thunderstorms Tuesday afternoon/evening across NETX, E OK,AR, N LA.

Marginal risk of isolated flash flooding for AR.

Elevated fire weather conditions for SE NM,WTX.



Wednesday's Weather



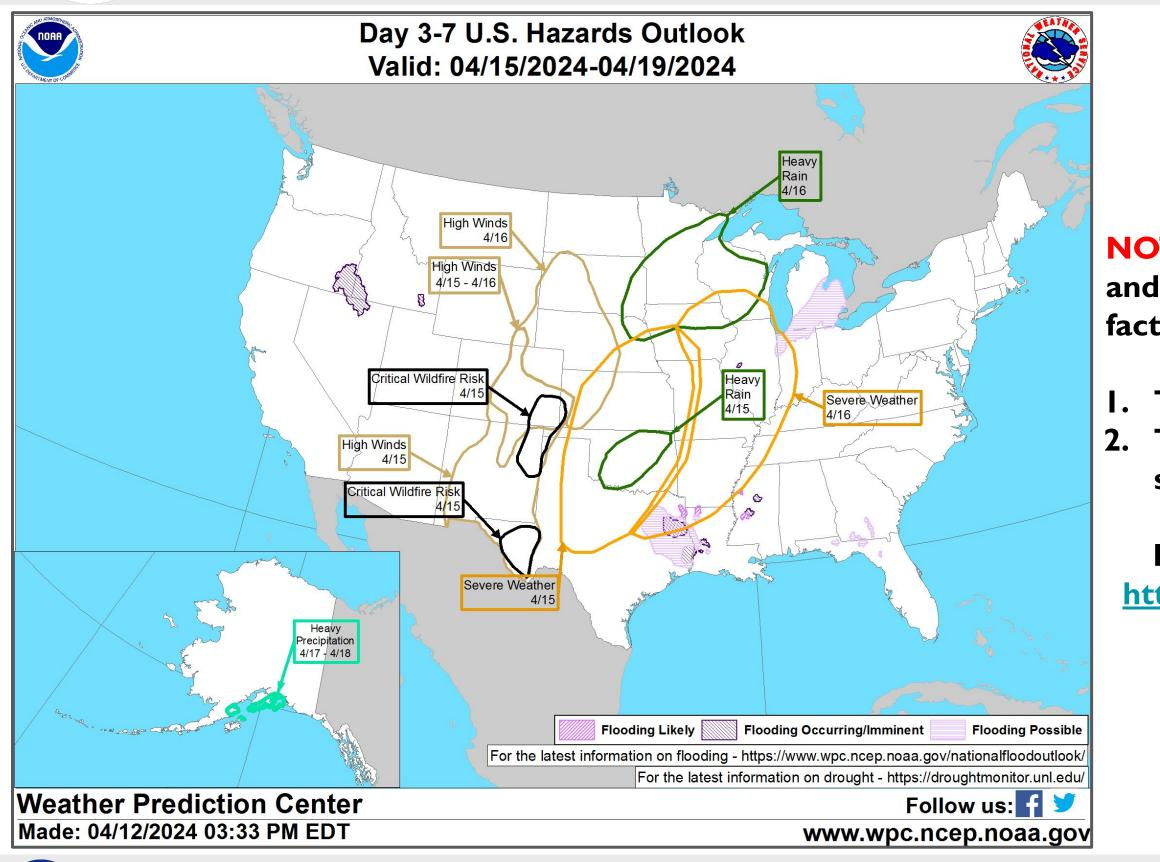


National Oceanic and Atmospheric Administration

U.S. Department of Commerce

No significant weather expected.

"Day 3-7" Hazards Outlook



National Oceanic and Atmospheric Administration

U.S. Department of Commerce

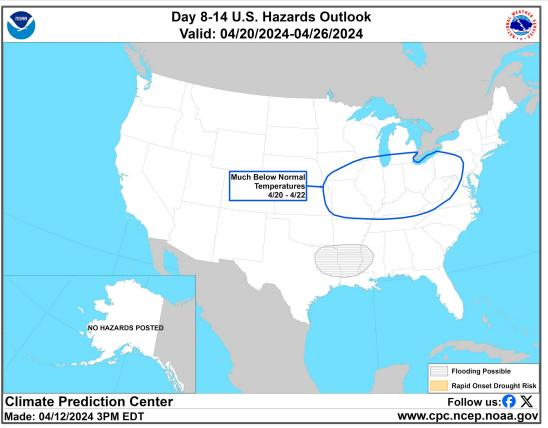
NOTE: These outlooks are issued in the afternoon and only issued on weekdays. Because of that and the fact that these slides are issued in the mornings:

The "day 3-7" will really be days 2-6
 This slide will be hidden on Mondays and Sundays so the data/information is not too old

For additional information on this outlook go to https://origin.wpc.ncep.noaa.gov/threats/threats.php



"Day 8-14" Hazards Outlook

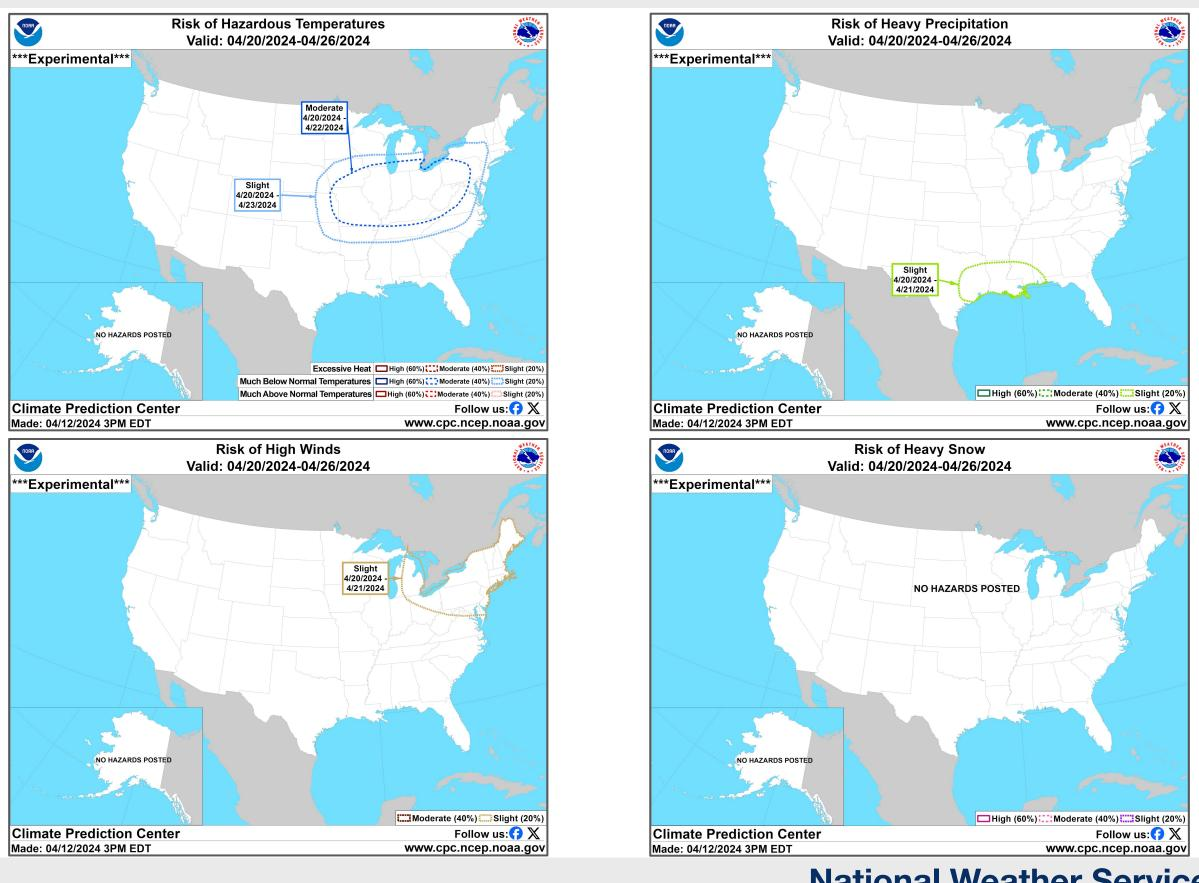



NOTE: These outlooks are issued in the afternoon and only issued on weekdays. Because of that and the fact that these slides are issued in the mornings:

- I. The "day 8-14" will really be days 7-13
- 2. This slide will be hidden on Mondays and Sundays so the data/information is not too old

For additional information on this outlook go to https://www.cpc.ncep.noaa.gov/products/predictio ns/threats/threat.php

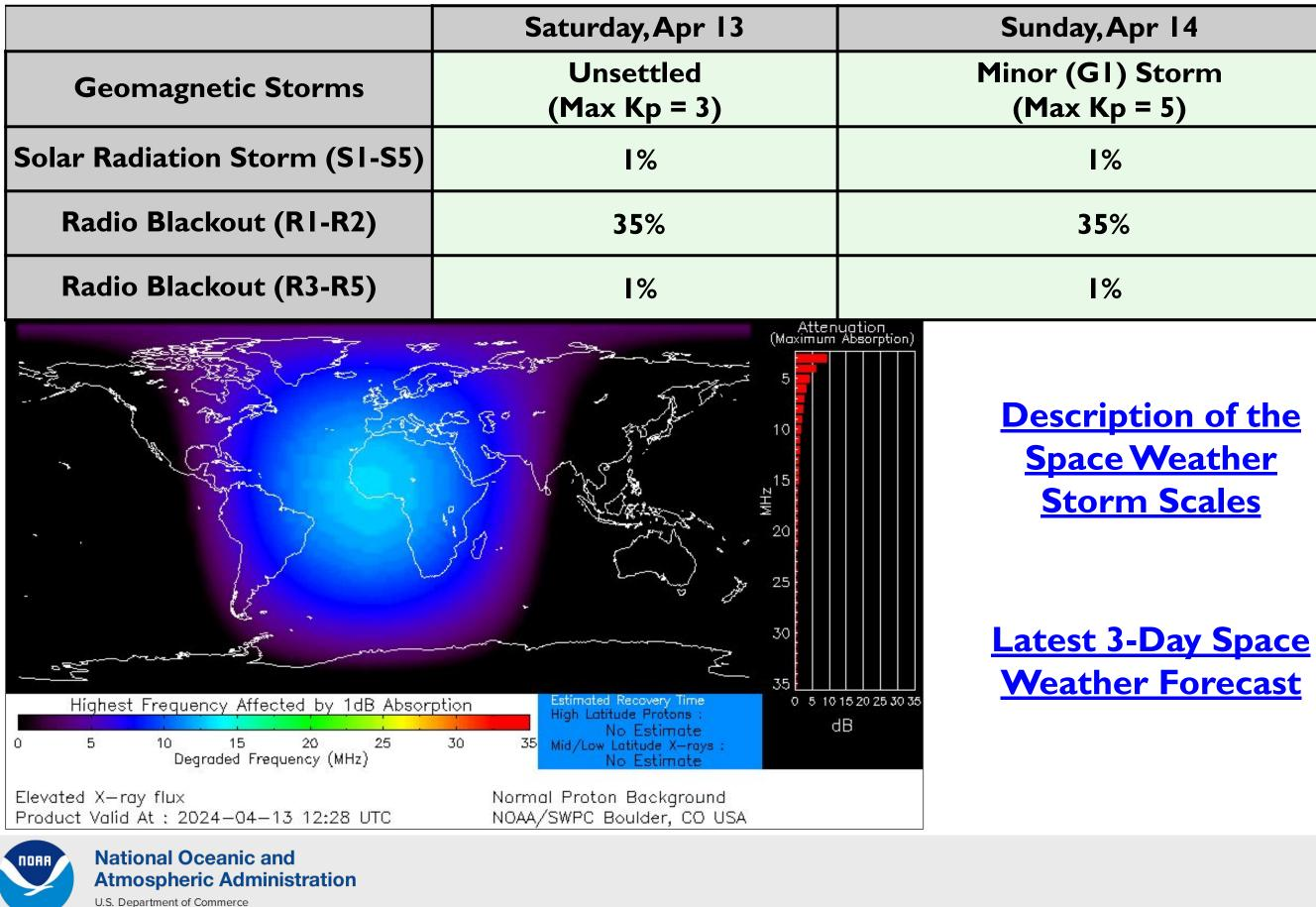








Space Weather 3-Day Forecast



4	Monday, Apr 15
orm	Unsettled
)	(Max Kp = 3)
	۱%
	35%
	۱%



2024-04-13 11:52:00 UTC

	Weather "Threat" Matrix for FEMA Region VI					
Color	Definition	Criteria				
Green	Little to None Safety: Rarely a Direct Threat to Life and Property Impact Potential: Typically Results in Little Inconvenience to Daily Routines	Severe: Marginal Risk from SPC Flooding: Minor flooding expected over localized areas Tropical: None Fire Weather: No Watches/Warnings, fuel moisture above 10% or green up active	 Thunderstore afternoon; knock down Something day in a particular seabreezed 			
Yellow	Minor Safety: Rarely a Direct Threat to Life and Property Impact Potential: Typically Results in Some Inconvenience to Daily Life	Severe: Slight Risk from SPC Flooding: Nuisance flooded expected for a widespread area, or Minor flooding expected over isolated areas Tropical: A weak tropical wave expected to move towards or near any coastline Fire Weather: Red Flag Watches/Warnings and/or SPC outlines enhanced or critical fire outlook	 2-3 inches of central AR (brief) streed (brief) streed streed streed streed two tornad reports of streed and ~1" hat 			
Orange	Moderate Safety: Often Threatening to Life and Property, Some Damage Unavoidable Impact Potential: Typically Results in Minor Disruption to Daily Life	Severe: Enhanced Risk from SPC Flooding: Minor flooding expected over a widespread area (including urban locations), or Moderate flooding expected over isolated areas Tropical: A Tropical Storm expected to move towards or near any coastline Fire: Critical fire outlook for more than 2 consecutive days, Warnings for 2 or more consecutive days, D3-D4 drought conditions	 A snow/sle through or morning; tr Numerous tornadoes reports of v damaging h Some large advertised, 			
Red	Major Safety: Extensive Property Damage Likely, Life Saving Actions Also will be Needed Impact Potential: Will likely result in Large Disruption to Daily Life	Severe: Moderate Risk from SPC Flooding: Moderate flooding expected over a widespread area (including urban locations) Tropical: A Hurricane expected to move towards or near any coastline Fire: Large areas of critical conditions for 2 or more days, Warnings for 3 or more days, Severe to extreme drought	 A Category towards the Widespread tornadoes, and destrue Large fires with critical expected to 			
Purple	Extreme Safety: Property Damage Unavoidable, Immediate Action to Save Life will be Needed Impact Potential: Typically Results in Long-Lived Widespread Major Disruption to Daily Life	Severe: High Risk from SPC Flooding: Major flooding expected over a widespread area (including urban locations) Tropical: A Major Hurricane (Cat3 or greater) expected to move towards or near any coastline Fire: Large area of critical conditions for 2 or more days, Warnings for 3 or more days, Long term (months) of severe to extreme drought	 A Category the SE LA; r and damag tomorrow Widespreat tornado ou lived, very intense sto 			

Example(s)

torms expected over LA this n; a few may produce winds to wn a few trees

ng that happens almost every particular season such as

e storms in coastal TX

s of rainfall expected over R today and tonight; some minor eet flooding possible

l severe storms possible, one or adoes expected, along with f strong winds/wind damage nail

leet mix is expected to move or near the DFW area tomorrow travel impacts likely

is severe storms possible, a few s possible along with several f wind damage along with g hail

ge fires reported, burn bans d, critical conditions expected

ry 1 hurricane will be moving the NW Gulf in the next few days ad severe storms likely, strong s, widespread wind damage, ructive hail

s ongoing throughout the area cal fire weather conditions to continue

ry 4 hurricane is headed towards ; major storm surge, flooding aging winds anticipated to begin v

ad severe storms expected, outbreak probable with longy widespread and particularly torms Criteria for the color codes in this briefing is to the left, please provide any feedback to

sr-srh.roc@noaa.gov



National Weather Service

Southern Region Headquarters Regional Operations Center Fort Worth, TX





ters

Facebook: NWSSouthern

Twitter: NWSSouthern