#### Texas Division of Emergency Management Texas State Operations Center

# Situation Awareness Brief



Monday, April 22<sup>nd</sup>, 2024 As of 0900 CDT

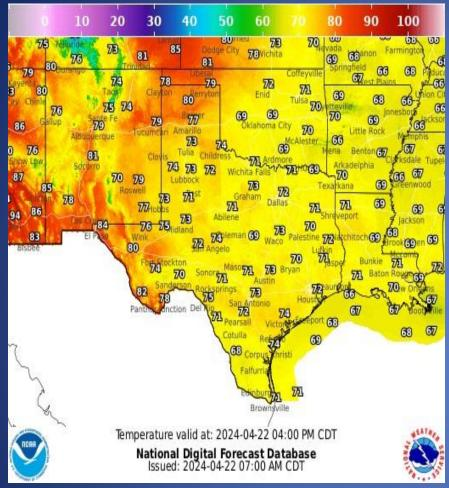
#### Incidents Reported to the State Operations Center (last 24 hours)

DATE	SUBJECT	LOCATION
04/21/24	Updated Report of Road Closure with HazMat US 183 and Faith Road	Goliad County
04/21/24	Final Report of Road Closure with HazMat US 183 and Faith Road	Goliad County
04/21/24	Initial Report of a Road Closure (FM-1925)	Hidalgo County
04/22/24	Final Report of the Road Closure (FM-1925)Hidalgo County	

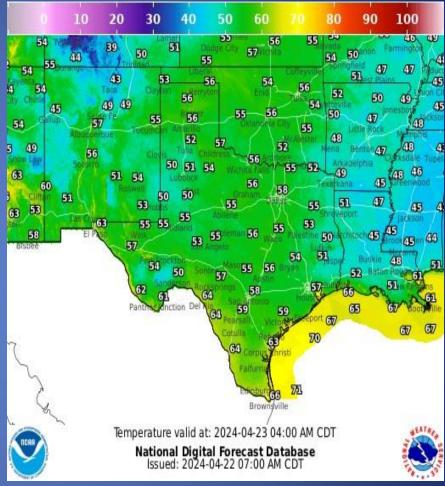
#### **Informational Products Distributed by the State Operations Center**

DATE	SUBJECT	
04/21/24	NWS West Gulf RFC: Threat for Heavy Rainfall Has EndedRivers Will Be Slow To Recede	
04/21/24	NWS Midland/Odessa: Weekly Weather Hazards Briefing Apr. 22 - 27	
04/22/24	NWS El Paso, TX/Santa Teresa, NM: Weather Hazards Outlook for Monday	
04/22/24	Daily NWS Threat Brief for FEMA Region 6	

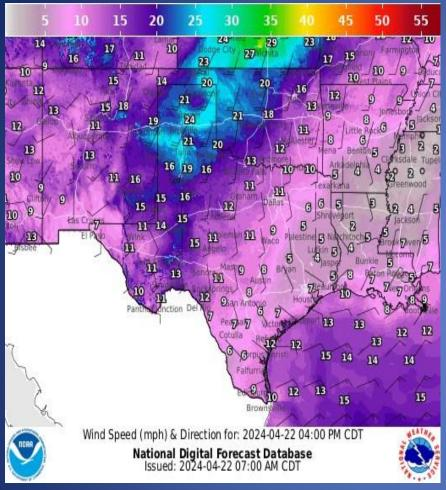
# Weather Forecast



Highs

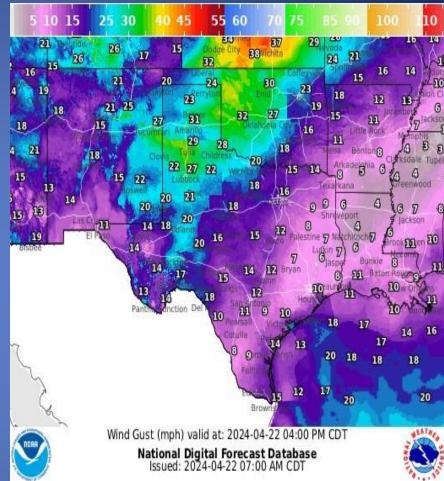


Lows



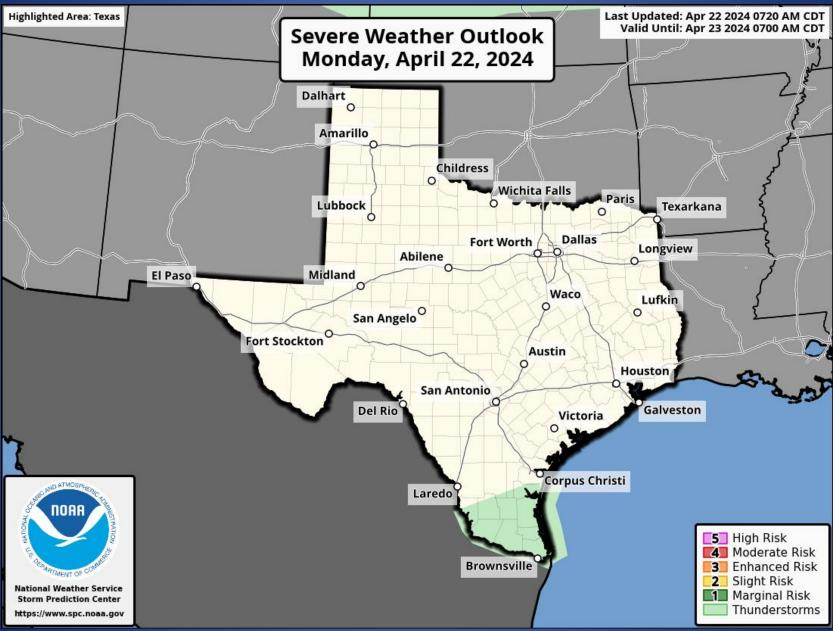
Wind Speeds

# Weather Forecast

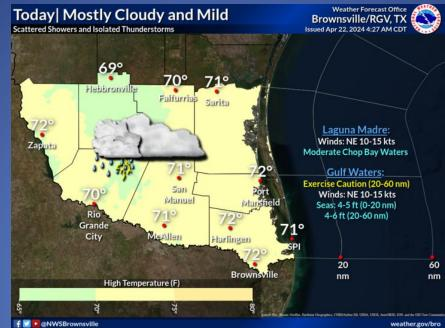


Gusts

## **Hazardous Weather**



## **Hazardous Weather**

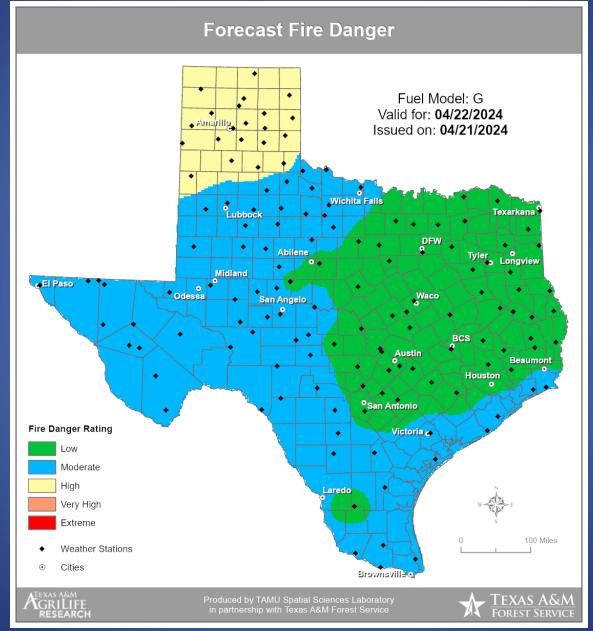


Mostly cloudy with below normal temperatures are expected today. Isolated to scattered rain showers, a few embedded thunderstorms possible, will develop today as an upper level disturbance approaches from the west. Mariners can expect moderate northeast winds and moderate seas.

## Weather Warnings/Advisories Issued

DATE	WARNING TYPE	LOCATION
04/21/24		Cass, Ellis, Franklin, Gregg, Henderson, Kaufman, Liberty, Marion, Morris, Navarro, Smith, Titus, Upshur, and Wood Counties

# **Fire Danger Forecast**



## Burn Ban

Presidio

Randall

Reagan

Reeves

San Patricio

San Saba

Sherman

Stonewall

Throckmorton

Real

Starr

Sutton

Terrell

Upton

Ward

Uvalde

Val Verde

Wheeler

Willacy

Winkler

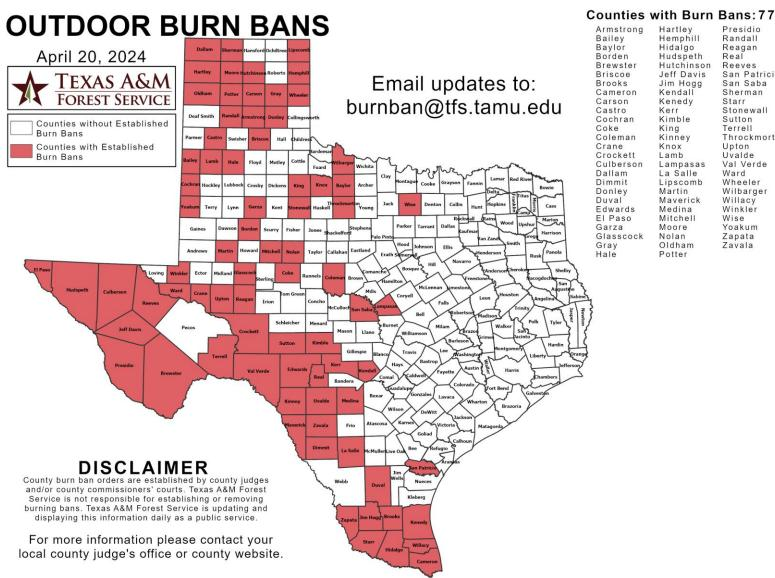
Yoakum

Zapata

Zavala

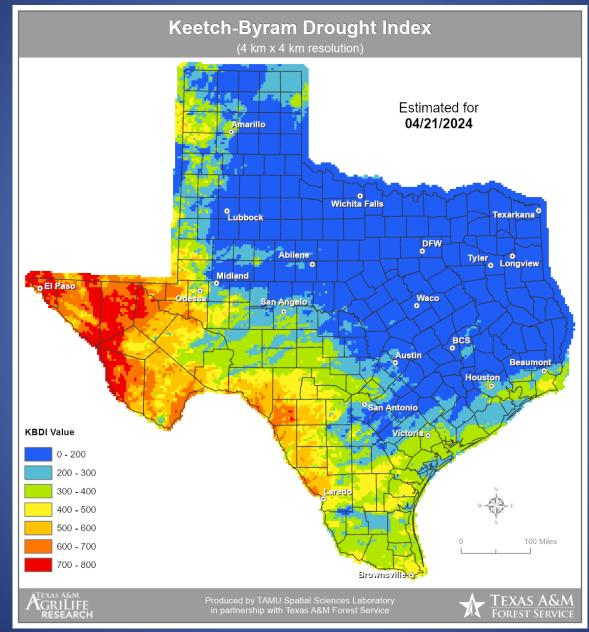
Wise

Wilbarger



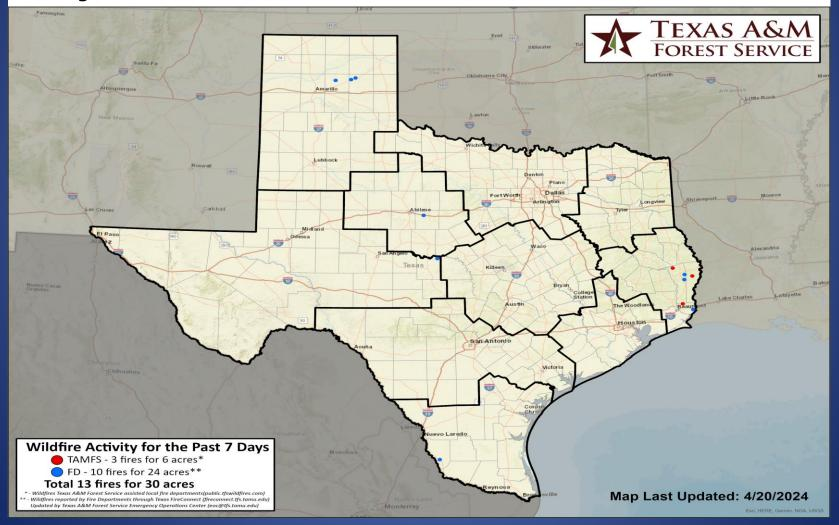
**RED FLAG WARNINGS: www.weather.gov** Additional map formats available at https://tfsweb.tamu.edu/Burnbans/

## **Keetch-Byram Drought Index**



# Fire Activity (\*Last 24 Hours)

Report of 172 (No Change) fires and 1,247,264 (No Change) acres have been burned this year. There are 77 (No Change) counties with burn bans. The Keetch–Byram Drought Index list contains 25 (-2) counties with an average over 400.



# Training

DA	ſES	TITLE	COURSE	LOCATION
04/11/24	05/17/24	Texas EMC Response to TX-2000 B Recovery		Bryan
04/09/24	05/08/24	Texas EMC Response to Recovery TX-2000		TDEM Region 6
04/22/24	04/22/24	Texas Public Officials Workshop TPUB-2000		Melvin
04/22/24	04/25/24	Debris Management G-202		College Station
04/22/24	04/26/24	Advanced Concepts and Issues in the Emergency Management E-453 A Organization		Austin
04/22/24	04/26/24	Incident Command System (ICS) Curricula (Train-the- Trainer) G-449 U		Uvalde
04/22/24	04/26/24	HazMat Technician (Certification Course)	H-501	Cibolo

## **Exercises**

DATES		AGENCY/LOCATION	TYPE: EXERCISE NAME
04/23/24		Center Point Energy/Houston	Tabletop: Emergency Operations Procedures Test
04/23/24	• •	Western Regional Alliance for Pediatric Emergency Management/Pharr	Tabletop: Chemical Surge Virtual

## **Statewide Significant Events**

DATES		LOCATION	EVENT
04/18/24	04/28/24	San Antonio	Fiesta San Antonio