Texas Division of Emergency Management Texas State Operations Center

Situation Awareness Brief

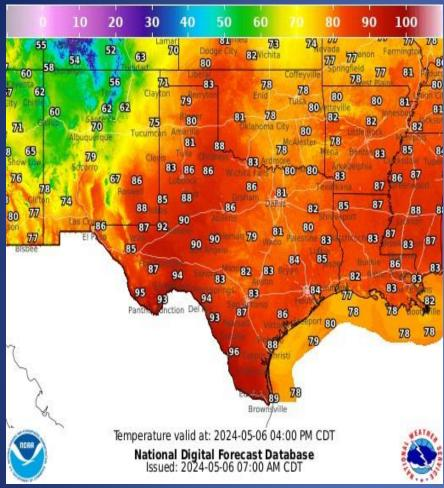


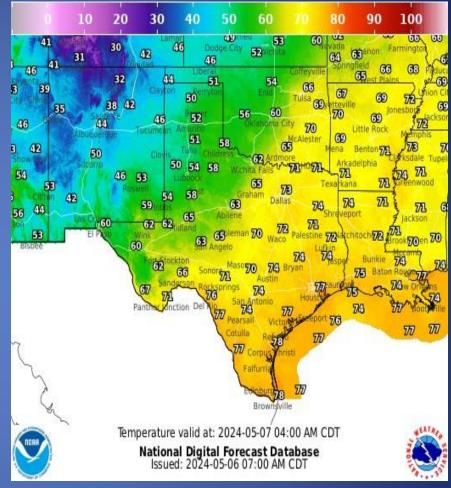
Monday, May 6th, 2024 As of 0900 CDT

Informational Products Distributed by the State Operations Center

DATE	SUBJECT		
05/05/25	NWS Houston/Galveston: Periods of Heavy Rainfall Today		
05/05/24	NWS Corpus Christi: Severe Storms Possible Today		
05/05/24	NWS Austin/San Antonio Situation Report: Severe Thunderstorm Watch		
05/05/24	NWS Norman, OK: Severe Weather Update for Monday, May 6		
05/05/24	NWS El Paso, TX/Santa Teresa, NM: Updated Fire Weather Briefing for Sunday		
05/05/24	NWS Fort Worth: Public Information Statement - Rainfall Report		
05/06/24	NWS Midland/Odessa: Weekly Weather Hazards Briefing May 6 - 12		
05/06/24	NWS El Paso, TX/Santa Teresa, NM: Monday Morning Weather Hazards Outlook		
05/06/24	Daily NWS Threat Brief for FEMA Region 6		

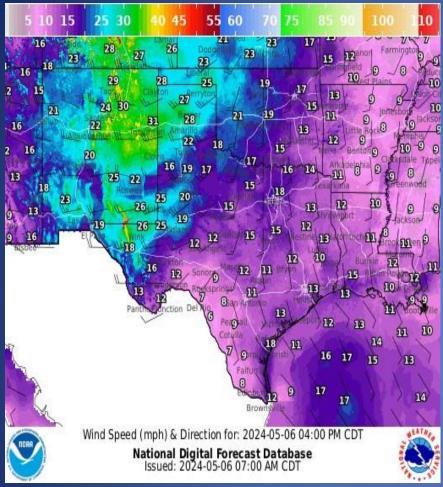
Weather Forecast





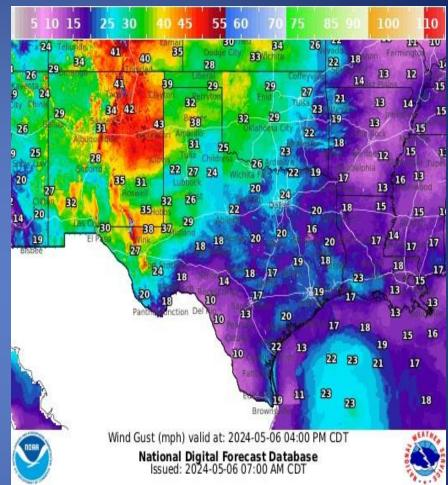
Lows

Highs

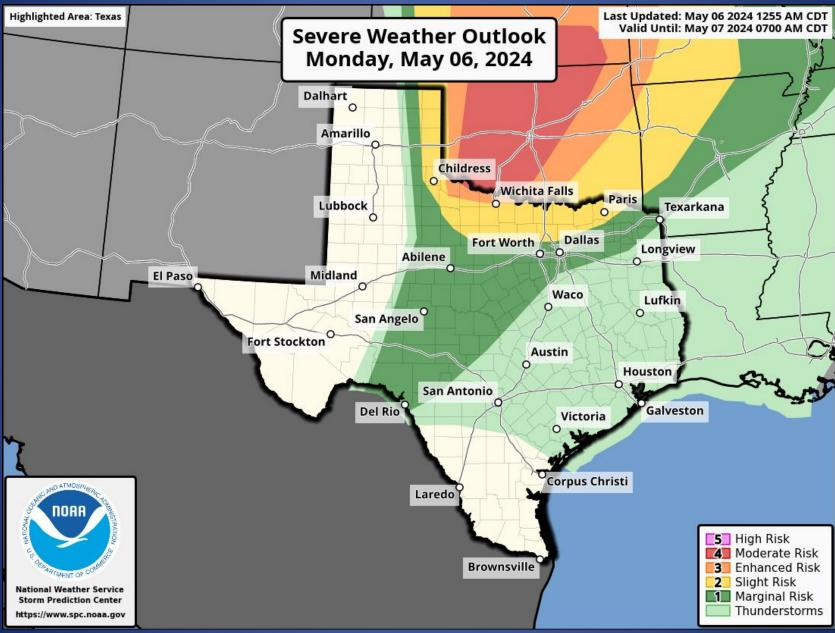


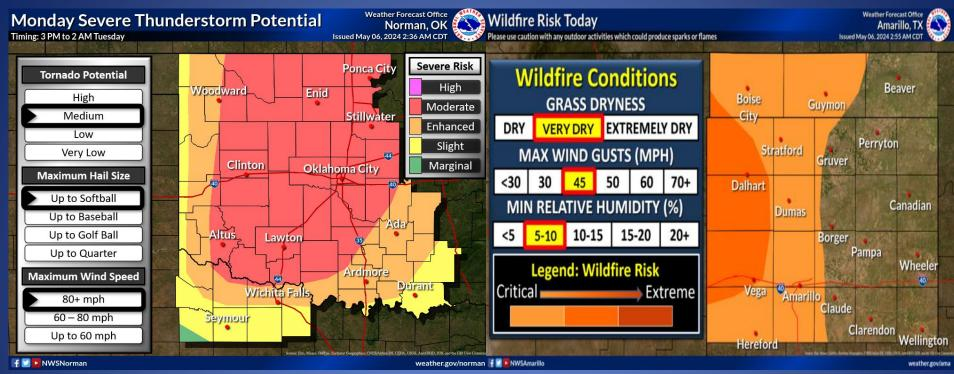
Wind Speeds

Weather Forecast



Gusts





Southwest to west winds are forecast today which will bring in drier air from the These conditions will fire cause west. weather concerns across the central and Panhandles. Practice wildfire western prevention to help prevent fires from igniting this afternoon.



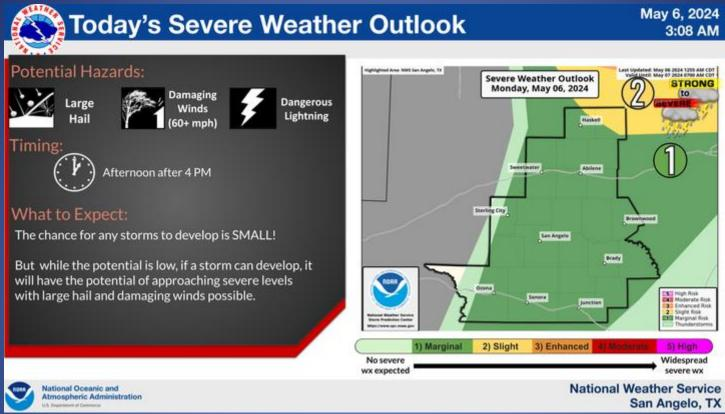
The potential is there for a few storms to quickly form across the eastern Panhandles before moving into Oklahoma and Kansas this afternoon. If the dryline stays far enough west, a few storms may become severe with large hail and damaging wind gusts the primary concerns.



We'll be watching a dryline to our west this afternoon and evening as thunderstorms are expected to develop along it and move east. Most of the activity will remain across Oklahoma, but a few storms may clip our northern counties mainly north of I-20. Very large hail and damaging winds would be the main threats with any storms that develop, with a non-zero tornado threat.



Flag Warning critical weather Red for fire conditions effect 101 Southeast New exico south to the Davis Mountains and Foothills this afternoon and evening. Relative humidity will be as low as 6 percent with wind gusts up to 50 miles per hour, the strongest of which will be in the mountains. Do not drive or pull over onto dry grass, and do not throw lit cigarettes out of your car. Obey burn bans and do not engage in burning of any kind, and if you see smoke or a fire, report it immediately!

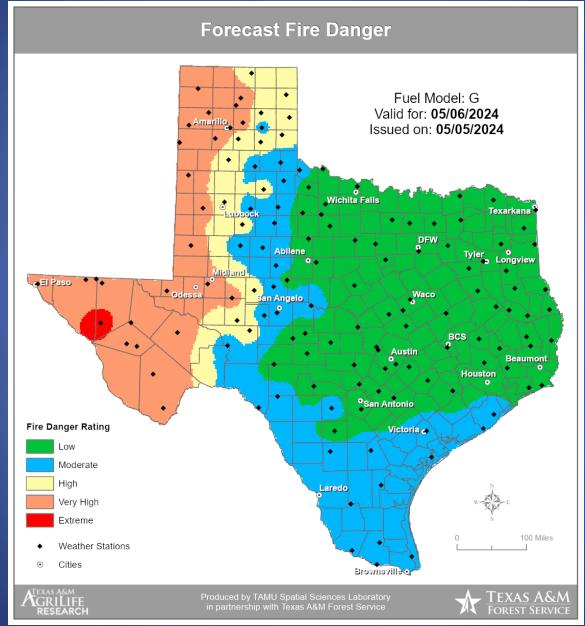


The chance for any storm to develop today is small, but if a storm can develop it will have the potential to approach severe levels.

Weather Warnings/Advisories Issued

DATE	WARNING TYPE	LOCATION	
05/05/24	Flood Advisory	Austin, Chambers, Cherokee, Colorado, Dimmit, Duval, Fort Bend, Frio, Gonzales, Harris, La Salle, Liberty, Maverick, McMullen, Montgomery, Nacogdoches, Rusk, Smith, Waller, Webb, Wharton, and Zavala Counties	
05/05/24	Flood Warning	Brazos, Cherokee, Collin, Ellis, Franklin, Gregg, Grimes, Hardin, Houston, Kaufman, Madison, McLennan, Montgomery, Morris, Nacogdoches, Orange, Panola, Polk, Red River, Rusk, San Jacinto, Shelby, Smith, Titus, Trinity and Walker Counties	
05/05/24	Severe Thunderstorm Warning	Atascosa, Brooks, Dimmit, Duval, Frio, Jim Hogg, Jim Wells, Kenedy, Kleberg, La Salle, Live Oak, McMullen, Medina, Webb and Zavala Counties	
05/05/24	Flash Flood Warning	Pecos County	
05/06/24	High Wind Warning	Culberson County	
05/06/24	Flood Warning	Sabine and San Augustine Counties	

Fire Danger Forecast



Burn Ban

OUTDOOR BURN BANS

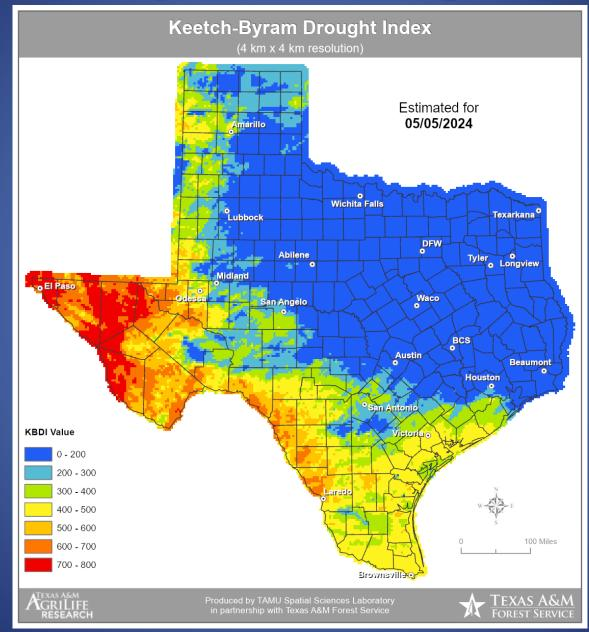
Dallam May 04, 2024 Hartiey TEXAS A&M FOREST SERVICE Email updates to: Oldham Gray Potter burnban@tfs.tamu.edu Deaf Smith Randal Counties without Established Burn Bans Hall Counties with Established Burn Bans Lamb Hale Floyd Motley Cooke Hockley Crosby King Jack Terry Lynn Garza Kent Parko Dall Gaines Scurry Fishe Andrews Taylor Ector Coke Hudspet Culbe Ward Corvel Leon Irior Falls Cull Schleicher Polk Milan Pecos Jeff Davis Lian Kimble Sutton Gillespi Presidic Val Verde Bandera Bexa Uvalde Media Kinner Frio Zavala Goliad Dimmit DISCLAIMER lim County burn ban orders are established by county judges Webb Nueces and/or county commissioners' courts. Texas A&M Forest Kleberg Service is not responsible for establishing or removing burning bans. Texas A&M Forest Service is updating and displaying this information daily as a public service. For more information please contact your Willac local county judge's office or county website.

Counties with Burn Bans: 70

Armstrong	Hartley	Reagan
Bailey	Hemphill	Real
Baylor	Hidalgo	Reeves
Borden	Hudspeth	San Patricio
Brewster	Hutchinson	Sherman
Briscoe	Jeff Davis	Starr
Brooks	Jim Hogg	Stonewall
Cameron	Kenedy	Sutton
Carson	King	Terrell
Castro	Kinney	Throckmorton
Cochran	Knox	Upton
Crane	Lamb	Uvalde
Crockett	La Salle	Val Verde
Culberson	Lipscomb	Ward
Dallam	Martin	Wheeler
Dimmit	Maverick	Wilbarger
Donley	Medina	Willacy
Duval	Mitchell	Winkler
Edwards	Moore	Wise
El Paso	Nolan	Yoakum
Garza	Oldham	Zapata
Glasscock	Pecos	Zavala
Gray	Potter	
Hale	Presidio	

RED FLAG WARNINGS: www.weather.gov Additional map formats available at https://tfsweb.tamu.edu/Burnbans/

Keetch-Byram Drought Index

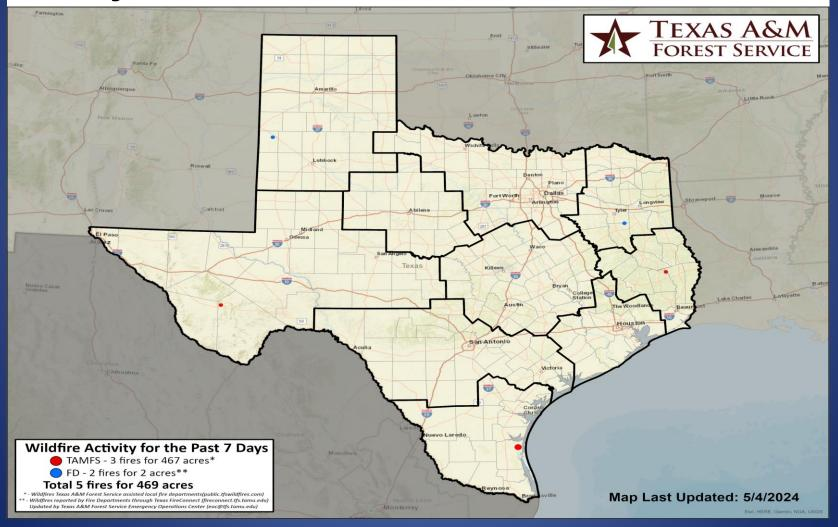


Fire Weather Warnings/Watches/Statements

DATE	WARNING TYPE	LOCATION
05/05/24	Red Flag Warning	Bailey, Brewster, Castro, Culberson, Dallam, Deaf Smith, Hale, Hartley, Jeff Davis, Lamb, Loving, Moore, Oldham, Parmer, Potter, Presidio, Randall, Reeves, Sherman and Swisher Counties

Fire Activity (*Last 24 Hours)

Report of 175 (No Change) fires and 1,247,731 (No Change) acres have been burned this year. There are 70 (No Changes) counties with burn bans. The Keetch–Byram Drought Index list contains 44 (-1) counties with an average over 400.



Training

DATES		TITLE	COURSE	LOCATION
04/09/24	05/08/24	Texas EMC Response to TX-2000 T Recovery		TCEM Region 6
04/11/24	05/17/24	Texas EMC Response to Recovery TX-2000 B		Bryan
05/06/24	05/08/24	Intermediate Emergency Operations Center Functions E/L/K-2300		Richmond
05/06/24	05/08/24	Texas Disaster Accounting 101	T-600	Longview
05/06/24	05/08/24	Intermediate Incident Command System for Expanding Incidents, ICS 300	G/ICS-300	Fort Worth
05/06/24	05/10/24	NIMS ICS All-Hazards Situation Unit Leader (SITL) Course	E/L-964	San Antonio
05/06/24	05/10/24	All-Hazards Incident Management Team	O-305	Abilene
05/06/24	05/10/24	All-Hazards Incident Management Team	O-305	Baytown

Statewide Significant Events

DATES		LOCATION	EVENT
05/06/24	05/06/24	McKinney	AT&T Byron Nelson
05/06/24	05/06/24	Houston	LULAC - Cinco de Mayo Parade

Exercises

DATES		AGENCY/LOCATION	TYPE: EXERCISE NAME
05/07/24		Colorado Bend Power II, LLC/Wharton	Workshop: Hurricane Response Drill in a workshop Format w/Walkthrough of Site's Plan & Procedures