



# Prepared by Mark Wiley

# FEMA Region 6 Weather Threat Briefing

Tuesday, May 07, 2024

**Disclaimer:** The purpose of this briefing is to provide a <u>Regional</u> weather threat assessment and is meant as a general overview. County/Parish decision makers should consult their local NWS forecast offices for the latest detailed, local weather information.

To find your local NWS forecast office, go to <u>www.weather.gov/srh</u>.





# Summary of the Upcoming Week

- Slight risk of severe thunderstorms for NEAR through mid-morning.
- Slight to Enhanced risk of severe thunderstorms across NETX, E OK, AR and N LA on Wednesday. Slight risk from central TX extending through LA on Thursday.
- Above average heat across S/SETX and LA today through Thursday.
- Moderate to major river flooding continues across SETX this week.





# FEMA Region 6 Threat Matrix

#### **Next 5 Days**

	Tuesday, May 7	Wednesday, May 8	Thursday, May 9	Friday, May 10	Saturday, May 11
Severe Storms	NE AR (A.M.)	NETX, E OK, AR, N LA	Cntrl/ETX, LA		
Heavy Rain / Flash Flooding		NE AR	NE LA		
Fire Weather	NM WTX	NM WTX			
Wind					
Heat	S/SETX, LA	S/SETX, LA	S/SETX, S LA		
River Flooding	SETX	SETX	SETX	SETX	SETX

\*Threat levels are based on FEMA Region 6 criteria.

State or local threat level criteria may differ.\*

For more details on the colors in the threat matrix refer to the last slide in this briefing.

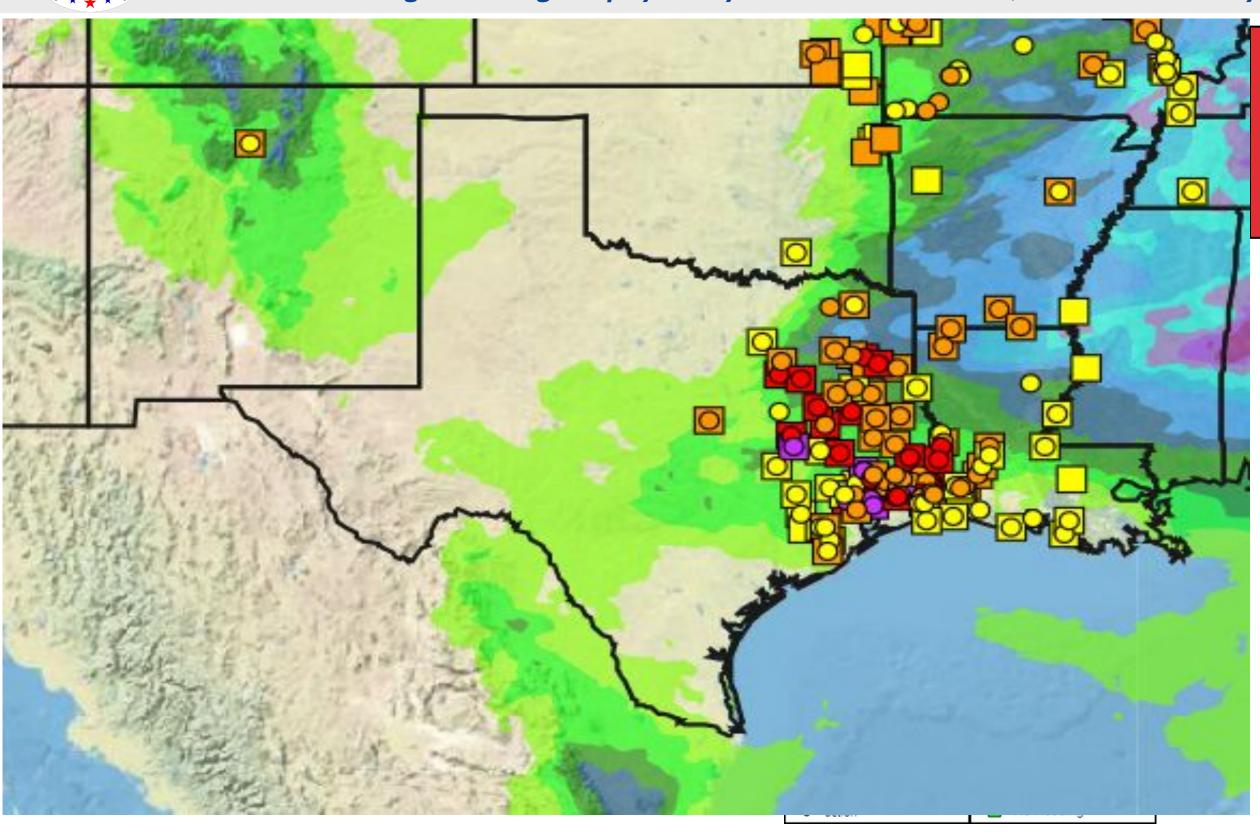
Risk Levels	Little to None	Minor	Moderate	Major	Extreme
-------------	----------------	-------	----------	-------	---------





#### 5-Day Precipitation Forecast & River Flood Status

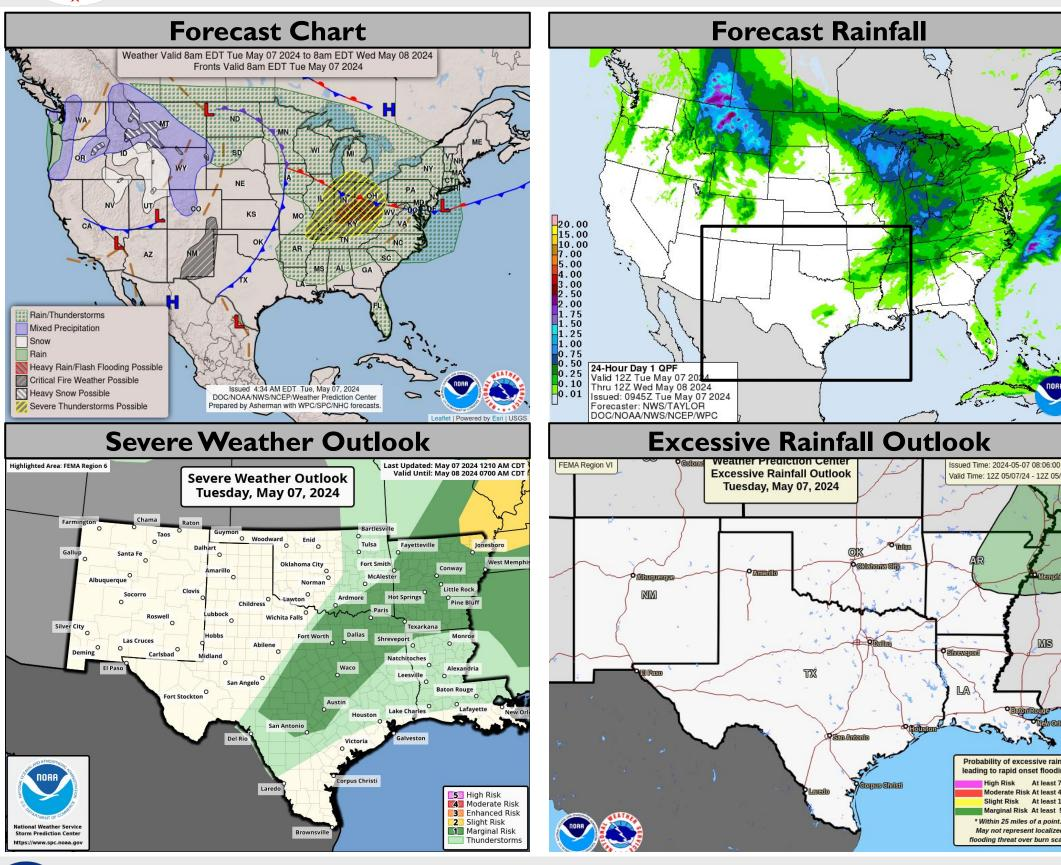
Note: Even though the image displays 5 days of forecasted rainfall, river forecasts only include 1-2 days of rainfall



Moderate to major river flooding continues across East and SETX this week. Homes, roads, and agricultural areas are flooded.



### Today's Weather

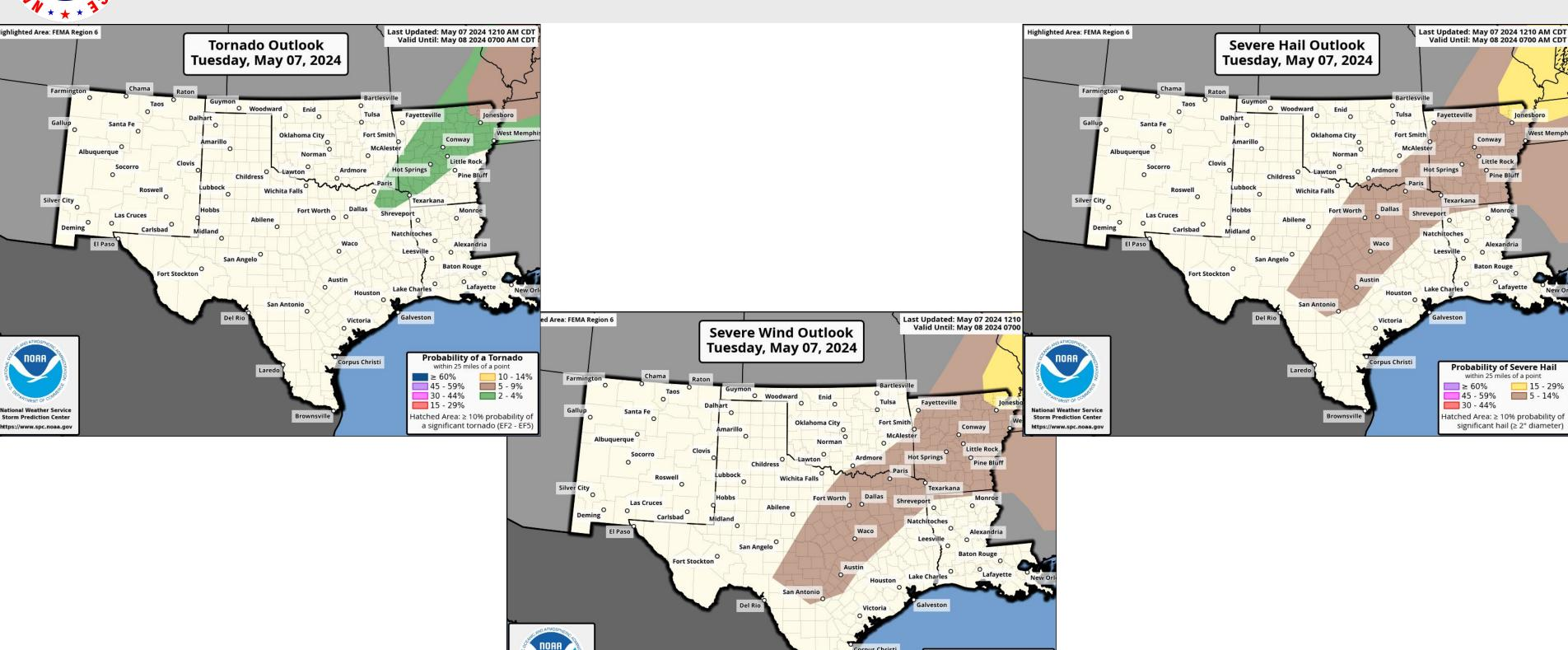


Slight risk of severe thunderstorms for NE AR through mid-morning.

Elevated to Critical fire weather conditions for NM and WTX.



#### Today's Tornado & Severe Wind / Hail Probabilities



≥ 60%

45 - 59% 30 - 44%

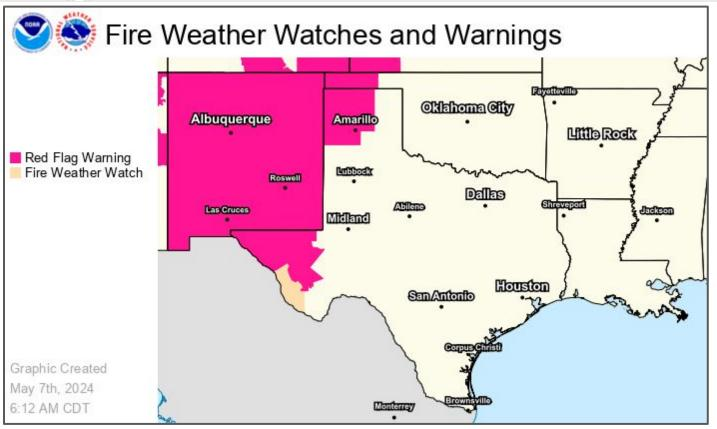
Hatched Area: ≥ 10% probability o

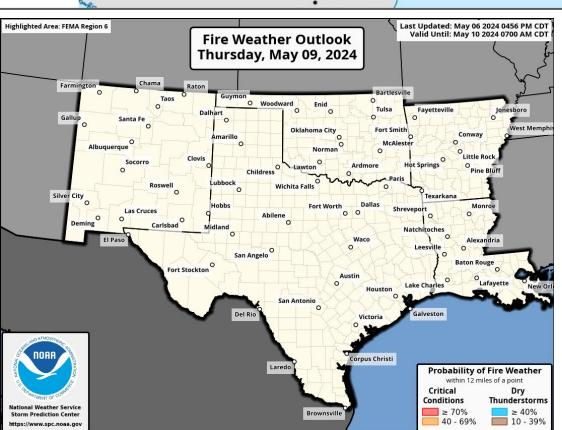
15 - 29% 5 - 14%

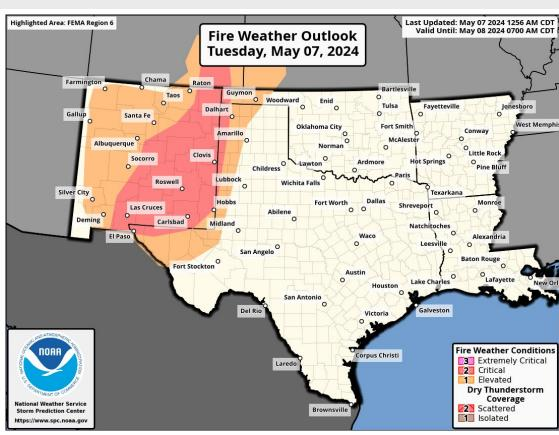


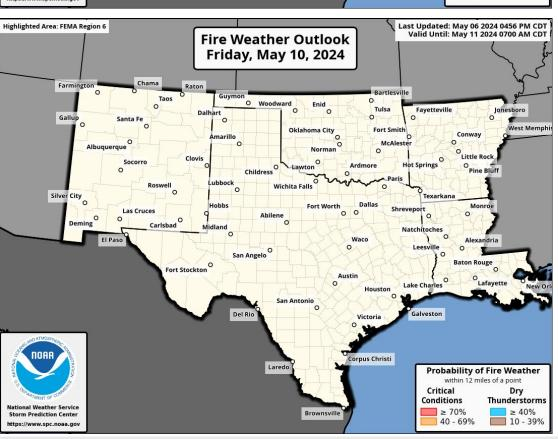


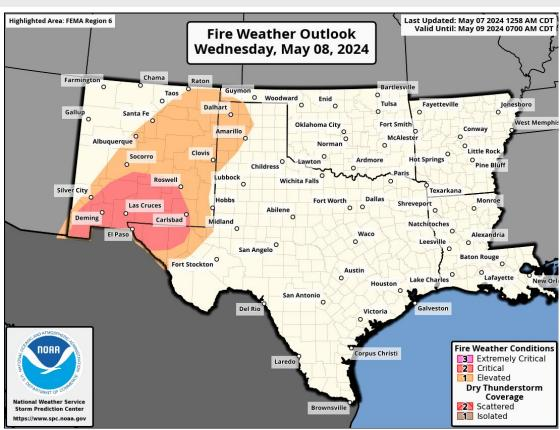
#### Fire Weather Outlooks

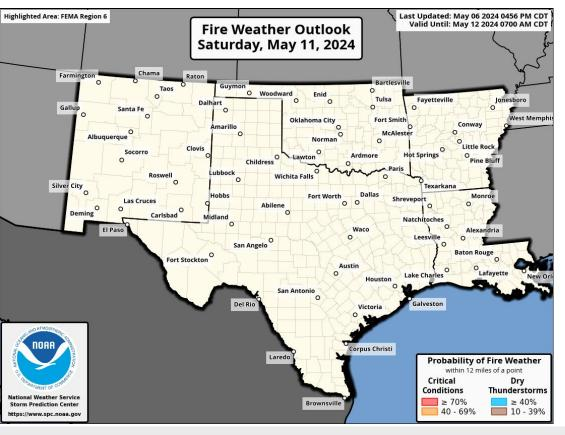








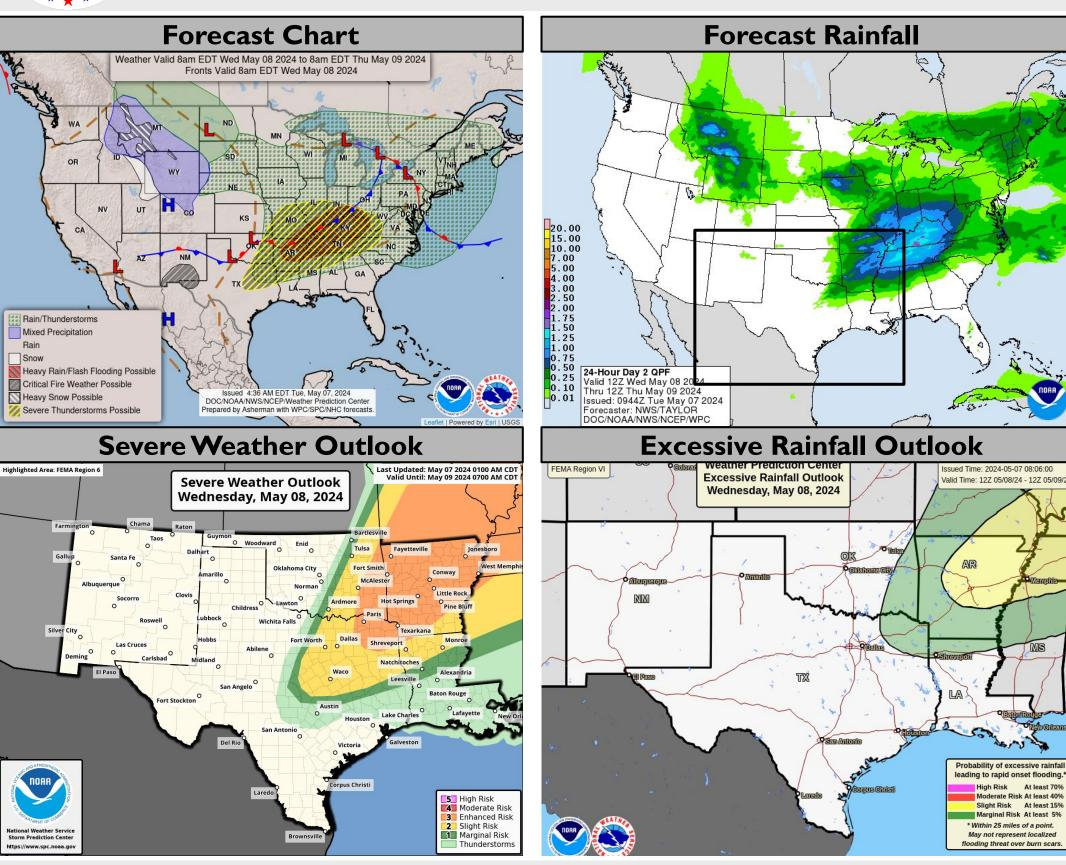








#### Tomorrow's Weather



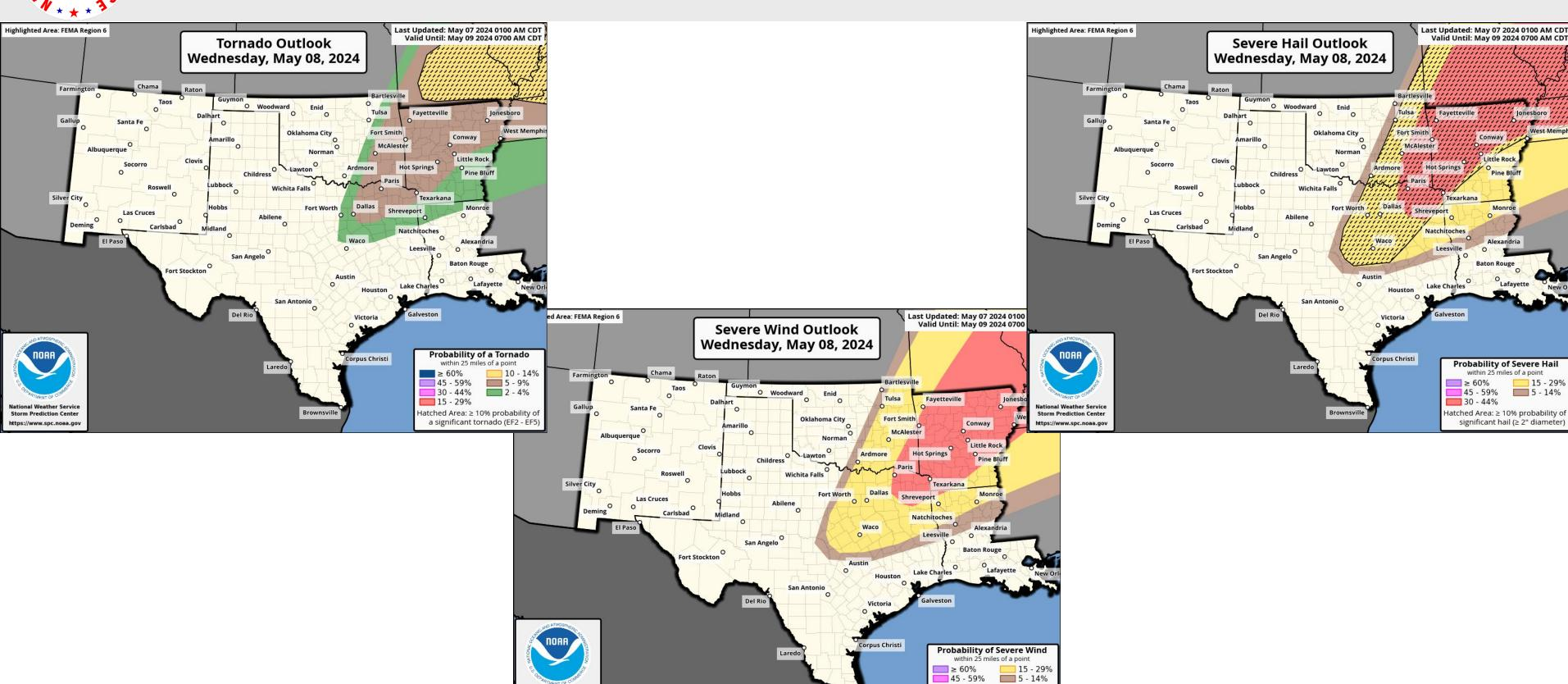
Slight to Enhanced risk of severe thunderstorms across NETX, E OK, AR and N LA.

Slight risk of heavy rain/flash flooding across NE AR.

Elevated to Critical fire weather conditions across S NM.



#### Tomorrow's Tornado & Severe Wind / Hail Probabilities



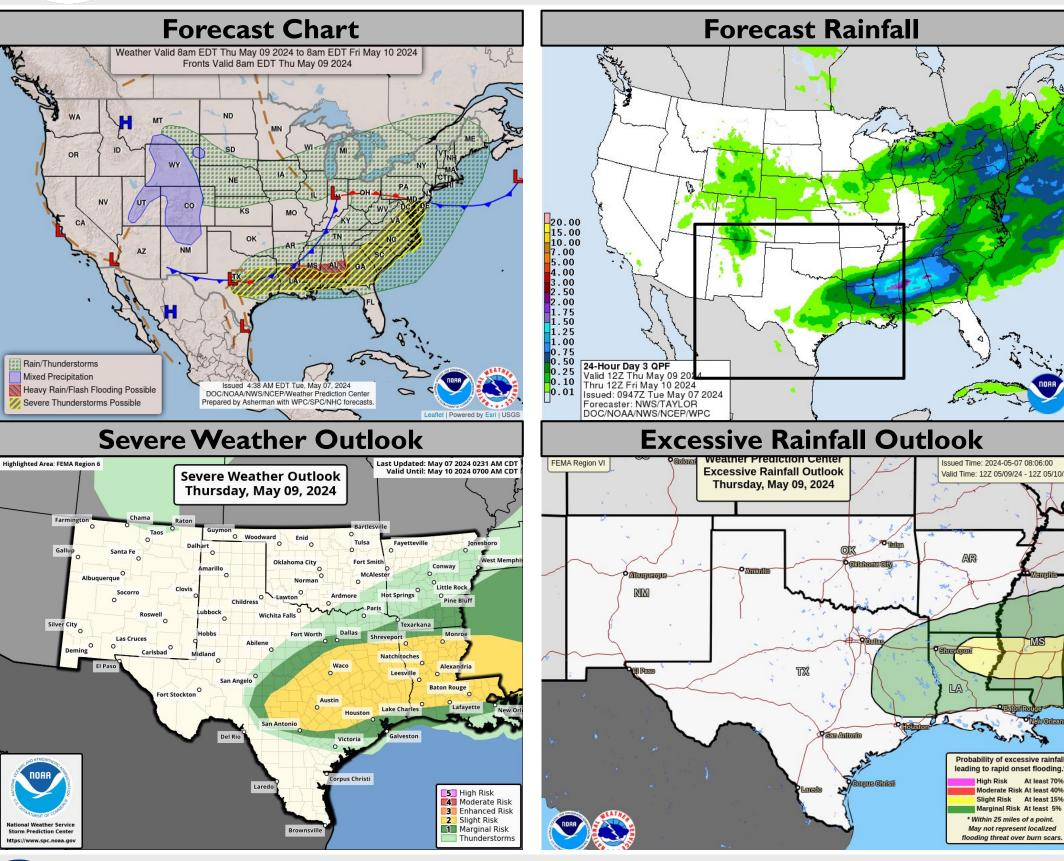
30 - 44%

Hatched Area: ≥ 10% probability of





## Thursday's Weather

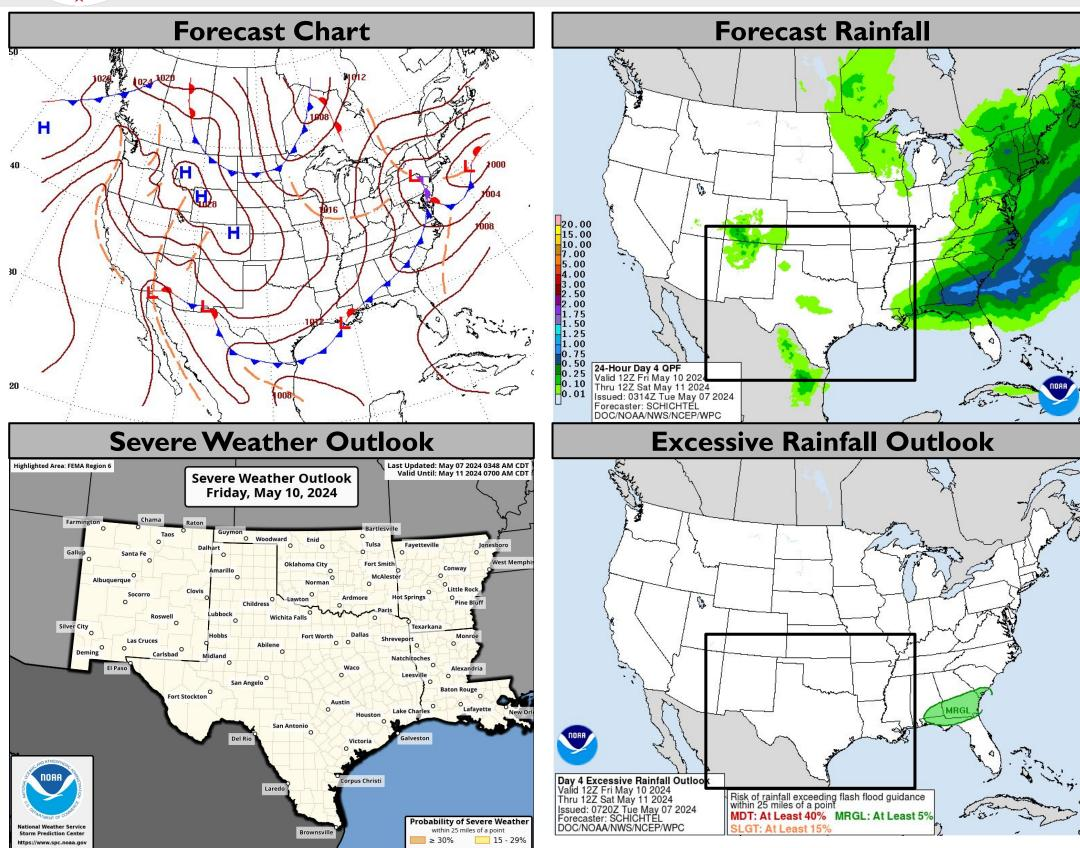


Slight risk area for severe thunderstorms from central TX through LA

Slight risk of heavy rainfall/flash flooding for NE LA



# Friday's Weather

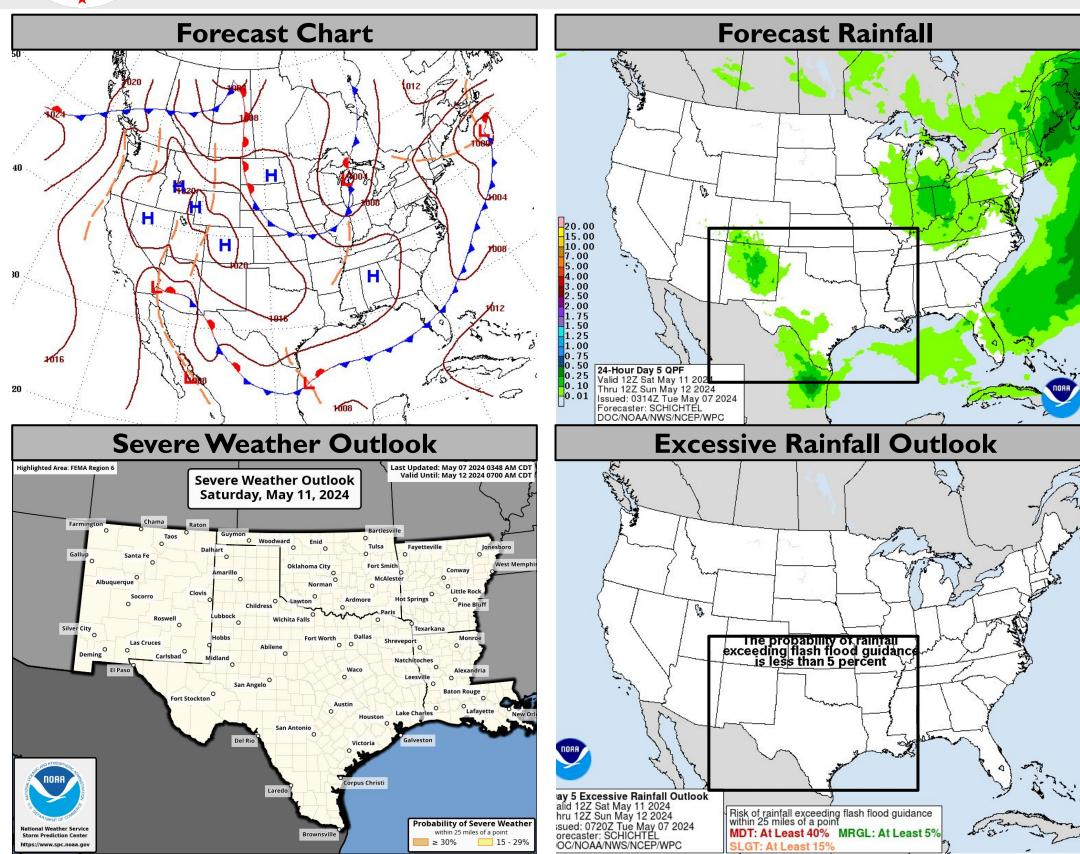


No significant weather expected.





# Saturday's Weather

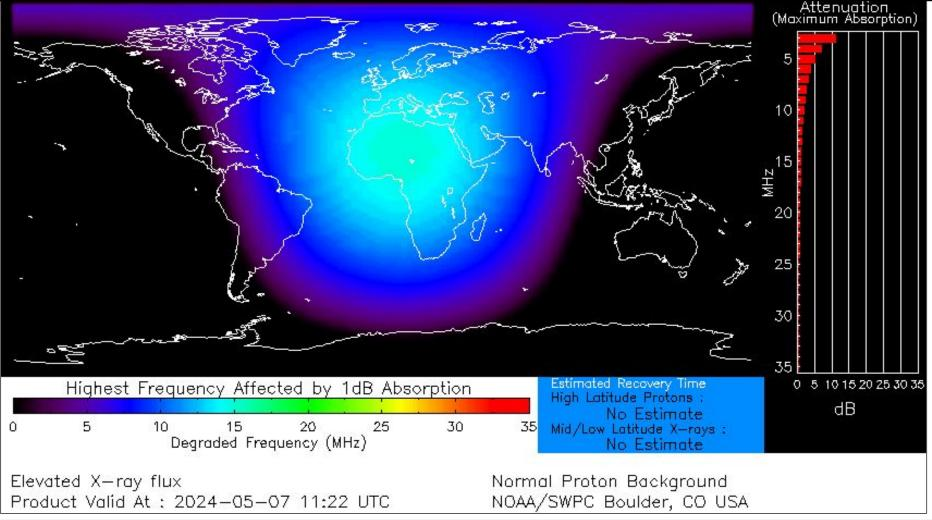


No significant weather expected.




# Space Weather 3-Day Forecast

	Tuesday, May 7	Wednesday, May 8	Thursday, May 9
Geomagnetic Storms	Active (Max Kp = 4)	Unsettled (Max Kp = 3)	Unsettled (Max Kp = 3)
Solar Radiation Storm (SI-S5)	25%	25%	25%
Radio Blackout (R1-R2)	90%	90%	90%
Radio Blackout (R3-R5)	50%	50%	50%



**Description of the Space Weather Storm Scales** 

**Latest 3-Day Space Weather Forecast** 





Weather "Threat" Matrix for FEMA Region VI					
Color	Definition	Criteria	Example(s)		
Green	Little to None Safety: Rarely a Direct Threat to Life and Property Impact Potential: Typically Results in Little Inconvenience to Daily Routines	Severe: Marginal Risk from SPC Flooding: Minor flooding expected over localized areas Tropical: None Fire Weather: No Watches/Warnings, fuel moisture above 10% or green up active	Thunderstorms expected over LA this afternoon; a few may produce winds to knock down a few trees  Something that happens almost every day in a particular season such as seabreeze storms in coastal TX		
Yellow	Minor Safety: Rarely a Direct Threat to Life and Property Impact Potential: Typically Results in Some Inconvenience to Daily Life	Severe: Slight Risk from SPC Flooding: Nuisance flooded expected for a widespread area, or Minor flooding expected over isolated areas Tropical: A weak tropical wave expected to move towards or near any coastline Fire Weather: Red Flag Watches/Warnings and/or SPC outlines enhanced or critical fire outlook	<ul> <li>2-3 inches of rainfall expected over central AR today and tonight; some mino (brief) street flooding possible</li> <li>Scattered severe storms possible, one or two tornadoes expected, along with reports of strong winds/wind damage and ~1" hail</li> </ul>		
Orange	Moderate Safety: Often Threatening to Life and Property, Some Damage Unavoidable Impact Potential: Typically Results in Minor Disruption to Daily Life	Severe: Enhanced Risk from SPC Flooding: Minor flooding expected over a widespread area (including urban locations), or Moderate flooding expected over isolated areas Tropical: A Tropical Storm expected to move towards or near any coastline Fire: Critical fire outlook for more than 2 consecutive days, Warnings for 2 or more consecutive days, D3-D4 drought conditions	<ul> <li>A snow/sleet mix is expected to move through or near the DFW area tomorrow morning; travel impacts likely</li> <li>Numerous severe storms possible, a few tornadoes possible along with several reports of wind damage along with damaging hail</li> <li>Some large fires reported, burn bans advertised, critical conditions expected</li> </ul>		
Red	Major Safety: Extensive Property Damage Likely, Life Saving Actions Also will be Needed Impact Potential: Will likely result in Large Disruption to Daily Life	Severe: Moderate Risk from SPC Flooding: Moderate flooding expected over a widespread area (including urban locations) Tropical: A Hurricane expected to move towards or near any coastline Fire: Large areas of critical conditions for 2 or more days, Warnings for 3 or more days, Severe to extreme drought	<ul> <li>A Category 1 hurricane will be moving towards the NW Gulf in the next few days</li> <li>Widespread severe storms likely, strong tornadoes, widespread wind damage, and destructive hail</li> <li>Large fires ongoing throughout the area with critical fire weather conditions expected to continue</li> </ul>		
Purple	Extreme Safety: Property Damage Unavoidable, Immediate Action to Save Life will be Needed Impact Potential: Typically Results in Long-Lived Widespread Major Disruption to Daily Life	Severe: High Risk from SPC Flooding: Major flooding expected over a widespread area (including urban locations) Tropical: A Major Hurricane (Cat3 or greater) expected to move towards or near any coastline Fire: Large area of critical conditions for 2 or more days, Warnings for 3 or more days, Long term (months) of severe to extreme drought	<ul> <li>A Category 4 hurricane is headed towards the SE LA; major storm surge, flooding and damaging winds anticipated to begin tomorrow</li> <li>Widespread severe storms expected, tornado outbreak probable with long- lived, very widespread and particularly intense storms</li> </ul>		

Criteria for the color codes in this briefing is to the left, please provide any feedback to

sr-srh.roc@noaa.gov



#### **National Weather Service**

Southern Region Headquarters Regional Operations Center Fort Worth, TX



Phone: (682) 703-3747



Facebook: NWSSouthern



E-mail: sr-srh.roc@noaa.gov



**Twitter:** NWSSouthern



Web: www.weather.gov/srh