Texas Division of Emergency Management Texas State Operations Center

Situation Awareness Brief



Tuesday, May 28th, 2024 As of 0900 CDT

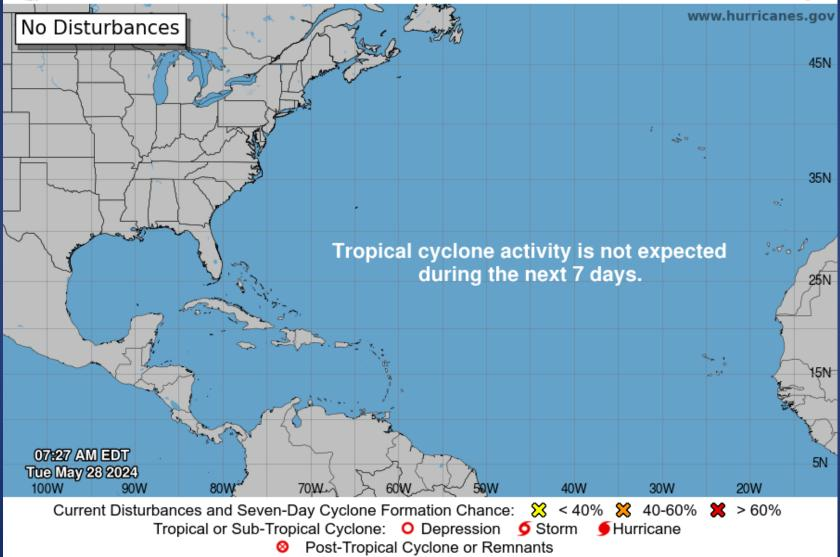
Tropical Weather Awareness



Seven-Day Graphical Tropical Weather Outlook



National Hurricane Center Miami, Florida



Incidents Reported to the State Operations Center (last 24 hours)

DATE	SUBJECT	LOCATION	
05/27/24	Initial Report of a Grassfire Atascosa County		
05/27/24	Final Report of Storm Damage with Road Closure (IH-35)	of Storm Damage with Road Closure Cooke County	
05/27/24	Preliminary Earthquake Report (M3.9) Culberson Coun		
05/27/24	Preliminary Earthquake Report (M3.0) Fisher County		
05/27/24	Preliminary Earthquake Report (M3.3) Culberson Coun		
05/27/24	Final Report of a Grassfire Atascosa County		
05/28/24	Preliminary Earthquake Report (M3.0) Culberson Count		
05/28/24	Preliminary Earthquake Report (M3.8) Culberson County		
05/28/24	Update Earthquake Report (M4.1) Culberson County		

Informational Products Distributed by the State Operations Center

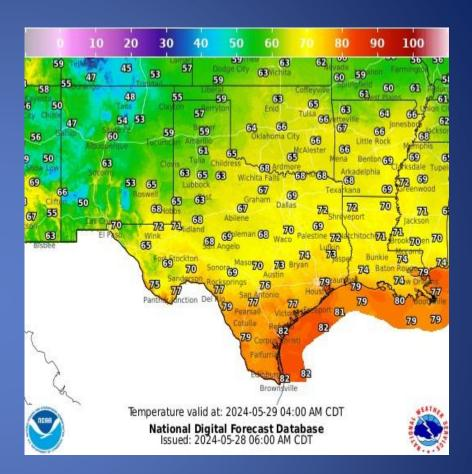
DATE	SUBJECT
05/27/24	NWS West Gulf RFC: Expect Rounds of ThunderstormsExpect River Flooding
05/27/24	NWS Fort Worth: Severe Storms (Today & Tomorrow) and Heat (Today)
05/27/24	NWS Midland/Odessa: Weekly Weather Briefing
05/27/24	NWS Austin/San Antonio: Situation Report: Last Day of Excessive Heat; Storm Chances Return
05/27/24	NWS Houston/Galveston: Weather Update - Severe Thunderstorm Watch Until 10pm Monday; Storms Possible Again Tuesday Night
05/27/24	NWS Fort Worth: Public Information Statement - NWS Damage Survey for May 25th Tornado Event - Update # 1
05/27/24	NWS Brownsville: New - Summer (June-August 2024) Weather Outlook for the RGV - Dangerous Heat and Developing Water Crisis Through At Least Mid July; Late July and August a Tropical Wild Card
05/28/24	NWS Austin/San Antonio: Severe Chances Late This Afternoon and Tonight - Heat Advisory for Southern Areas
05/28/24	NWS Lake Charles, LA: Severe Weather Threat this Afternoon
05/28/24	NWS Houston/Galveston: Isolated Strong Thunderstorms Possible Today, then Increased Chance of Strong to Severe Thunderstorms Overnight Tonight

Informational Products Distributed by the State Operations Center

DATE	SUBJECT	
05/28/24	Daily NWS Threat Brief for FEMA Region 6	
NWS Corpus Christi: Slight Risk of Severe Thunderstorms Today - Marginal Risk of Heavy Rainfall - Heat Advisory through 8 PM Tonig		

Weather Forecast

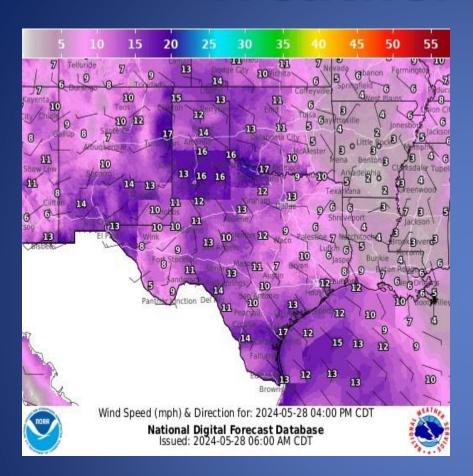


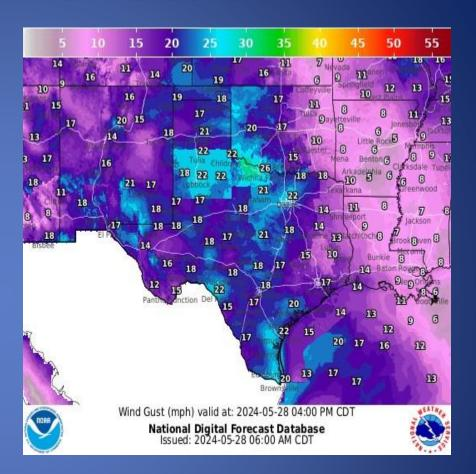


Highs

Lows

Weather Forecast

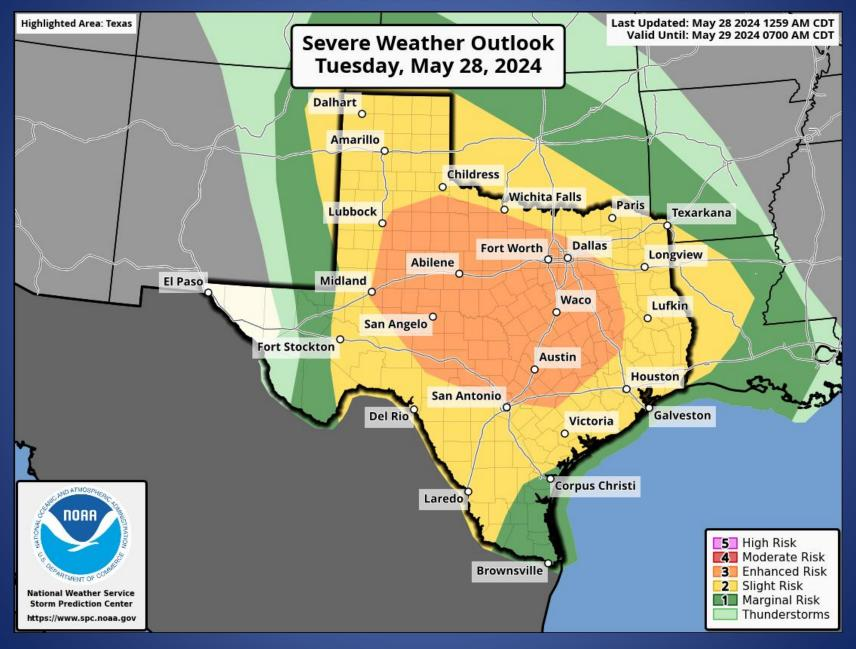




Wind Speeds

Gusts

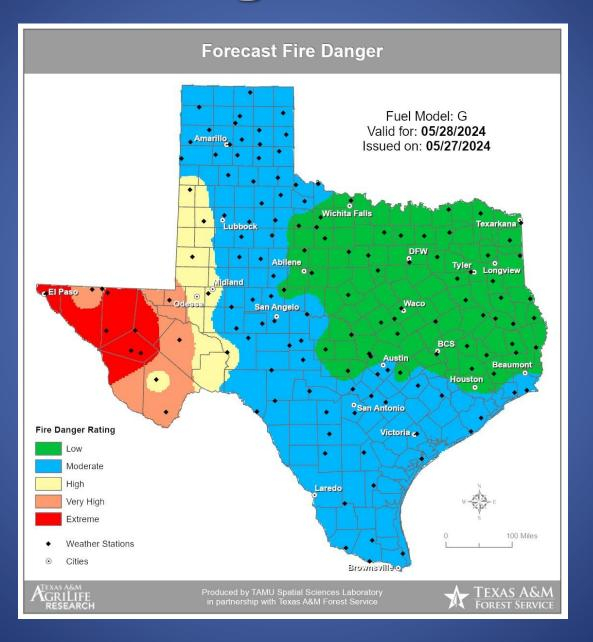
Hazardous Weather



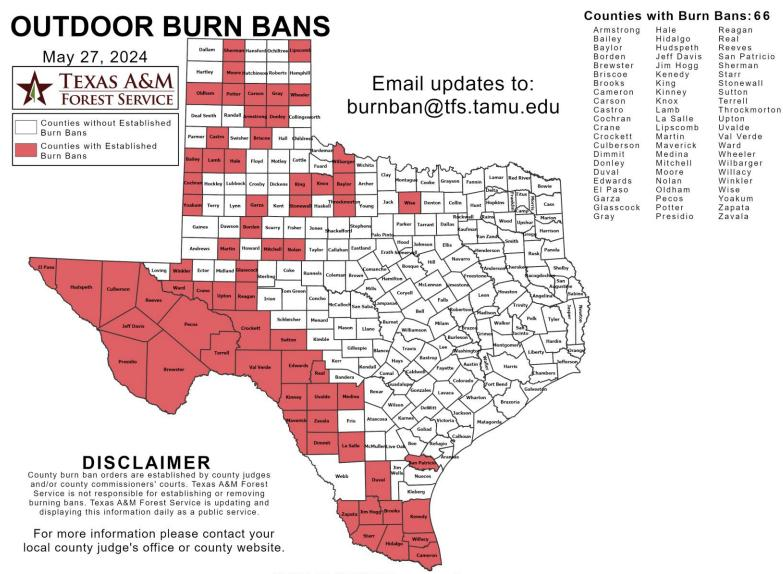
Weather Warnings/Advisories Issued

DATE	WARNING TYPE	LOCATION
05/27/24	Severe Thunderstorm Warning	Bandera, Baylor, Blanco, Burnet, Collin, Coryell, Dallas, Denton, Edwards, Ellis, Gillespie, Hamilton, Henderson, Johnson, Kaufman, Kerr, Kinney, Lampasas, Llano, Mills, Navarro, Real, Rockwall, San Saba, Starr, Tarrant, Travis, Val Verde, Webb, and Zapata Counties
05/27/24	Flood Advisory	Webb County
05/28/24	Severe Thunderstorm Warning	Anderson, Cherokee, Clay, Collin, Cooke, Dallas, Denton, Ellis, Franklin, Grayson, Henderson, Hunt, Jack, Kaufman, Navarro, Montague, Parker, Rains, Rockwall, Tarrant, Van Zandt, Wichita, Wilbarger, Wise, and Wood Counties
05/28/24	Flood Advisory	Clay and Wichita County
05/28/24	Flash Flood Warning	Collin, Dallas, Denton, Jack, Kaufman, Rockwall, Tarrant, Wichita, and Wise Counties
05/28/24	Tornado Warning	Dallas, Henderson, Kaufman, Rockwall, and Van Zandt Counties

Fire Danger Forecast

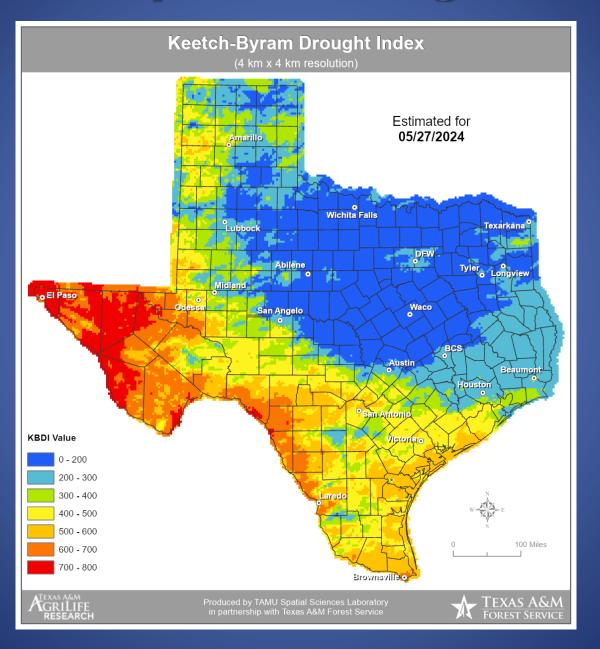


Burn Ban



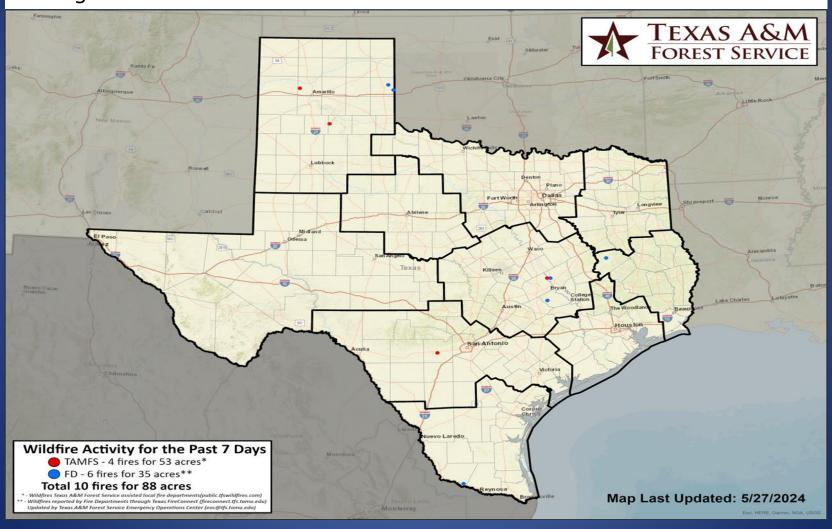
RED FLAG WARNINGS: www.weather.gov Additional map formats available at https://tfsweb.tamu.edu/Burnbans/

Keetch-Byram Drought Index



Fire Activity (*Last 24 Hours)

Report of 184 (No Change) fires and 1,249,256 (+638) acres have been burned this year. There are 66 (No Change) counties with burn bans. The Keetch–Byram Drought Index list contains 69 (+4) counties with an average over 400.



Training

DA	ΓES	TITLE	COURSE	LOCATION
05/28/24	05/28/24	EMS CE Training (Head Injuries/Penetrating Neck Injuries)	T-EMS100	Fort Worth
05/28/24	05/28/24	Senior Officials Workshop for All-Hazards Preparedness	MGT-312	Fort Worth
05/28/24	05/28/24	Rapid Needs Assessment	G-557	Fort Worth
05/28/24	05/29/24	Sport and Special Event Enhanced Risk Management and Assessment	MGT-466	New Braunfels
05/28/24	05/31/24	Homeland Security Exercise and Evaluation Program (HSEEP) Basic Course	L-146	Fort Worth
05/28/24	05/31/24	Continuity Planning	E/L/K-1301	Fort Worth
05/28/24	05/31/24	STAM – Staging Area Manager	STAM	Fort Worth
05/28/24	05/31/24	NIMS ICS All-Hazards Liason Officer (LOFR) Course	E/L-956	Fort Worth

Statewide Significant Events

DA [*]	TES	LOCATION	EVENT
05/24/24	06/09/24	Fort Worth	Concerts in the Garden
05/28/24	05/29/24	Fort Worth	Ubbi Dubbi Music Festival
05/29/24	05/29/24	Arlington	MLB: 2024 Texas Rangers Game 27

Exercises

DATES		AGENCY/LOCATION	TYPE: EXERCISE NAME
05/28/24	05/28/24	Wharton County Electric COOP/El Campo	Drill: Annual EOP Exercise
05/28/24	05/31/24	Texas Division of Emergency Management/ Fort Worth	Conference: 2024 TDEM Emergency Management Conference
05/29/24	05/29/24	Texas A&M University – Corpus Christi/Corpus Christi	Table-Top: Hurricane Kate Tabletop Exercise
05/29/24	05/29/24	Oncor/Various	Drill: Major Storm Drill