Texas Division of Emergical Management Texas Starge and Peters Hemphill Per actions Center





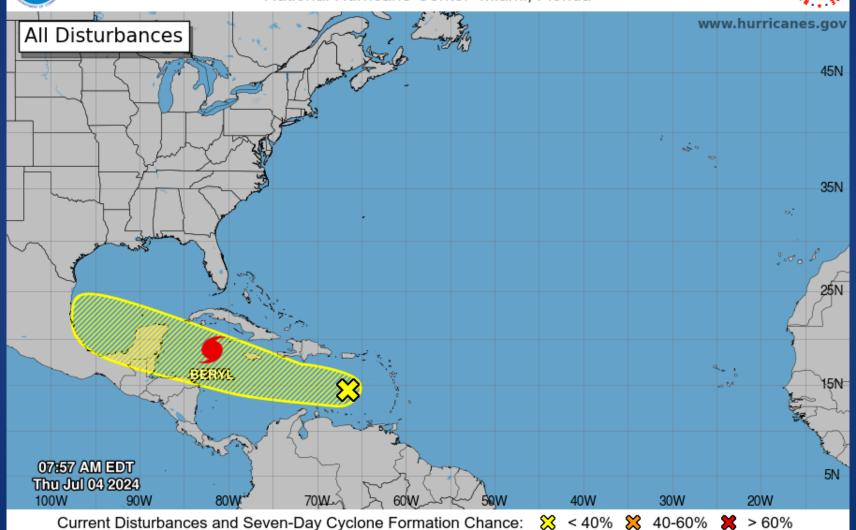
Thursday, July 2024
As of 0900 CDT

Tropical Weather Awareness



Seven-Day Graphical Tropical Weather Outlook

National Hurricane Center Miami, Florida



Tropical or Sub-Tropical Cyclone: O Depression Storm Hurricane

O Post-Tropical Cyclone or Remnants

Incidents Reported to the State Operations Center (last 24 hours)

| DATE | SUBJECT | LOCATION |
|----------|--|---------------|
| 07/03/24 | Initial Report of a Gas Leak with Evacuation | DeWitt County |
| 07/03/24 | Final Report of a Gas Leak with Evacuation | DeWitt County |

Informational Products Distributed by the State Operations Center

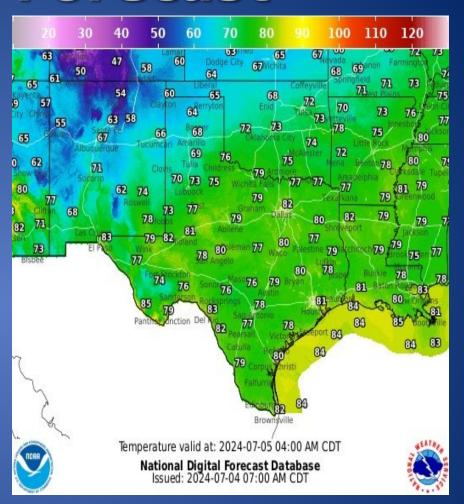
| DATE | SUBJECT | | |
|----------|--|--|--|
| 07/03/24 | NWS West Gulf RFC: A "Cold Front" Will Bring Showers and Thunderstorms This Week, Beryl Could Bring Impacts Later This Weekend | | |
| 07/03/24 | NWS Corpus Christi: Hurricane Beryl Update | | |
| 07/03/24 | NWS Norman, OK: July 4th Severe Weather Update | | |
| 07/03/24 | NWS Austin/San Antonio: Drought Information Statement | | |
| 07/03/24 | NWS Brownsville: Tropical Update: Monitoring Hurricane Beryl | | |
| 07/03/24 | National Hurricane Center Tropical Weather Outlook 01:00 PM | | |
| 07/03/24 | NWS Houston/Galveston: Hurricane Beryl Update | | |
| 07/03/24 | Hurricane Beryl Advisory Number 21 | | |
| 07/03/24 | NWS Austin/San Antonio: NWS Situation Report: Tropical Weather Outlook as Hurricane Beryl moves south of Jamaica | | |
| 07/03/24 | NWS Lake Charles, LA: Decision Support Packet: The Latest with Hurricane Beryl | | |
| 07/03/24 | National Hurricane Center Tropical Weather Outlook 7:00 PM | | |
| 07/03/24 | NHC Hurricane Beryl Intermediate Advisory Number 21A | | |
| 07/03/24 | NHC Hurricane Beryl Advisory Number 22 | | |

Informational Products Distributed by the State Operations Center

| DATE | SUBJECT | | |
|----------|---|--|--|
| 07/04/24 | NHC Hurricane Beryl Intermediate Advisory Number 22A | | |
| 07/04/24 | National Hurricane Center Tropical Weather Outlook 01:00 AM CDT | | |
| 07/04/24 | NHC Hurricane Beryl Advisory Number 23 | | |
| 07/04/24 | NWS Lake Charles, LA: Tropical/Rain/Heat Update - July 4th | | |
| 07/04/24 | NWS Shreveport, LA: Dangerously Hot Temperature Continue for Independence Day | | |
| 07/04/24 | National Hurricane Center Tropical Weather Outlook 7:00 AM | | |
| 07/04/24 | NHC Hurricane Beryl Intermediate Advisory Number 23A | | |
| 07/04/24 | Daily NWS Threat Brief for FEMA Region 6 | | |

Weather Forecast

EU. chita Tulsa 95 Little Rock 96 94 lackson Brownsville Temperature valid at: 2024-07-04 04:00 PM CDT National Digital Forecast Database Issued: 2024-07-04 07:00 AM CDT



Highs

Lows

Weather Forecast

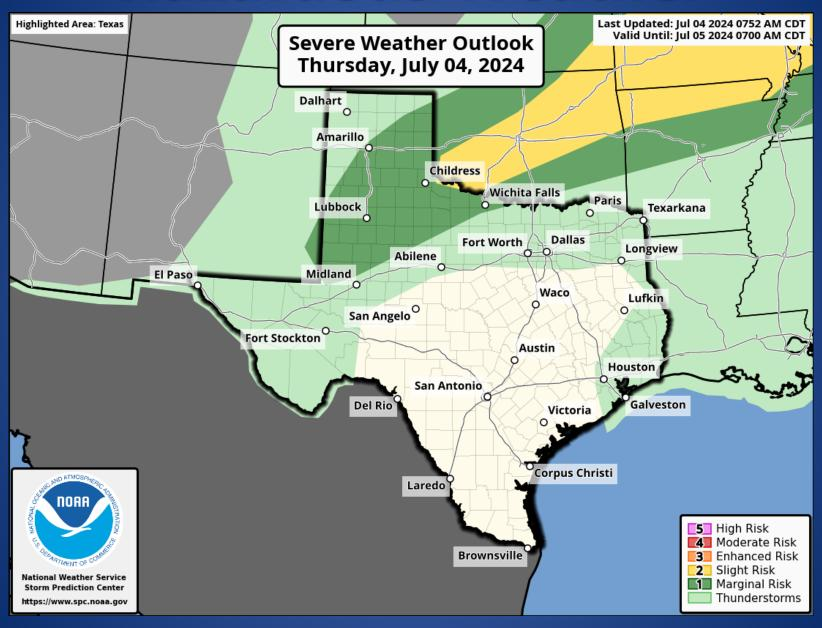
Wind Speed (mph) & Direction for: 2024-07-04 04:00 PM CDT National Digital Forecast Database Issued: 2024-07-04 07:00 AM CDT



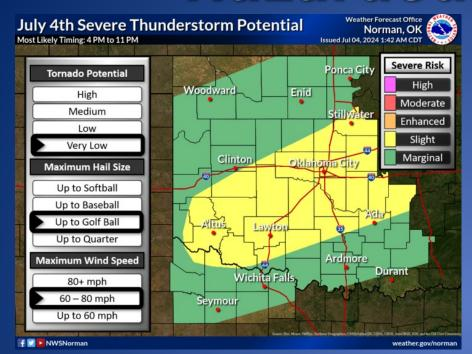
Wind Speeds

Gusts

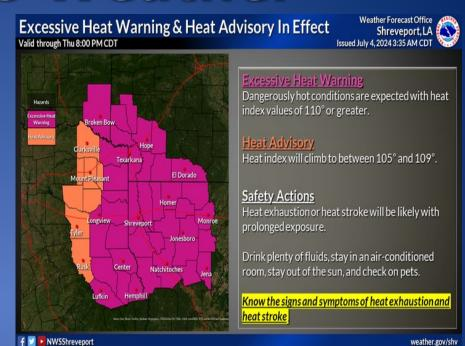
Hazardous Weather



Hazardous Weather

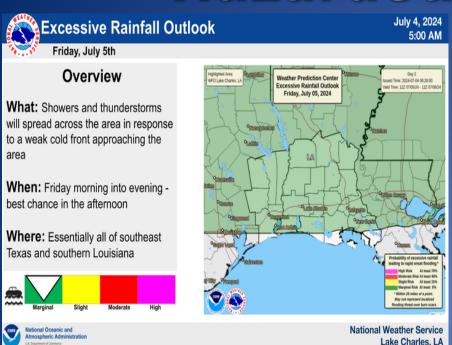


There is a slight risk of severe storms across portions of Oklahoma and a small area of north Texas this afternoon and evening. The primary threat will be thunderstorm winds of 60 mph or greater, with some hail (up to golf ball size) possible as well. The severe storm potential will mainly be between 4 PM and 11 PM.




An Excessive Heat Warning and Heat Advisory is in effect until 8 PM CDT Thursday evening. Heat index values will climb above 105 degrees in most areas, with most locations above 110 degrees.

Hazardous Weather



There are increasing chances of excessive rainfall over the next few days as tropical moisture increases across the region. The vast majority of the area has been highlighted in a Moderate Risk for excessive rainfall for both Friday (July 5th) and Saturday (July 6th).

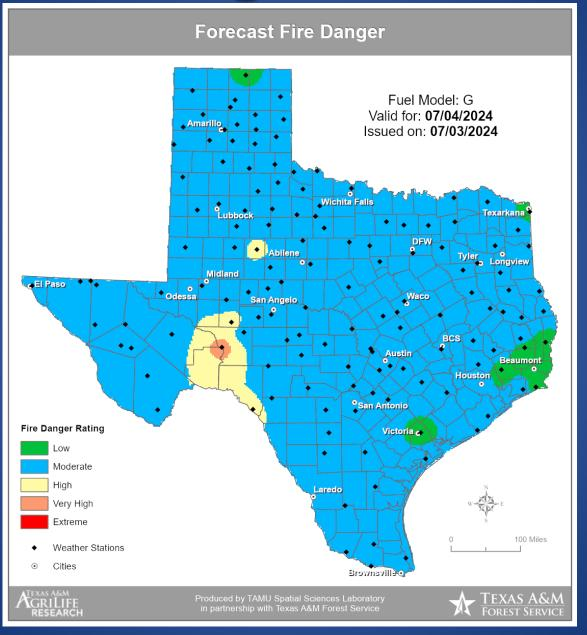


A cold front will approach our region this afternoon. Unfortunately it will arrive too late to cool temperatures down so high temperatures will peak in the mid 90s to lower 100s. Showers and thunderstorms will develop along the front this afternoon and slowly move southeast through the evening.

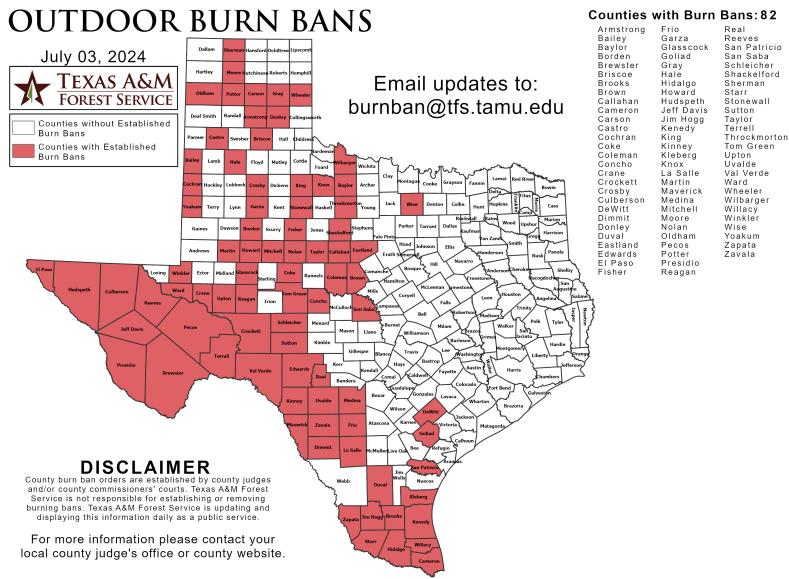
Weather Warnings/Advisories Issued

| DATE | WARNING TYPE | LOCATION |
|----------|-----------------------------|---|
| 07/03/24 | Severe Thunderstorm Warning | Dallam, Hansford, Ochiltree, and Sherman Counties |
| 07/04/24 | Severe Thunderstorm Warning | Hemphill, Lipscomb, and Ochiltree Counties |
| 07/04/24 | Excessive Heat Warning | Gregg County |

Fire Danger Forecast

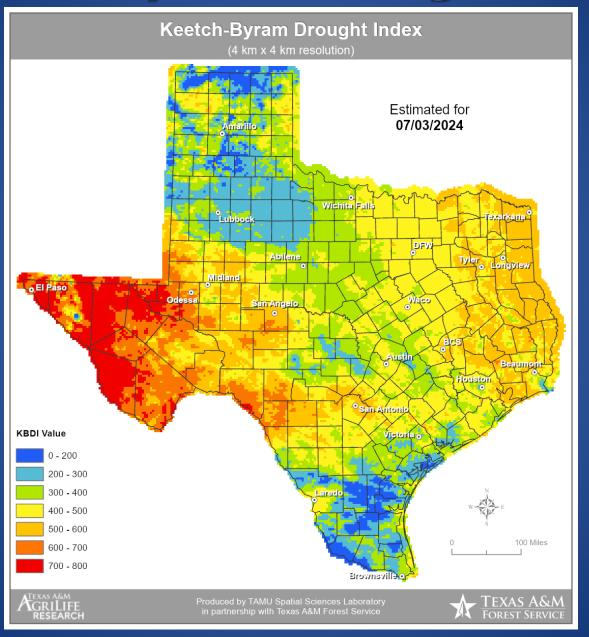


Burn Ban



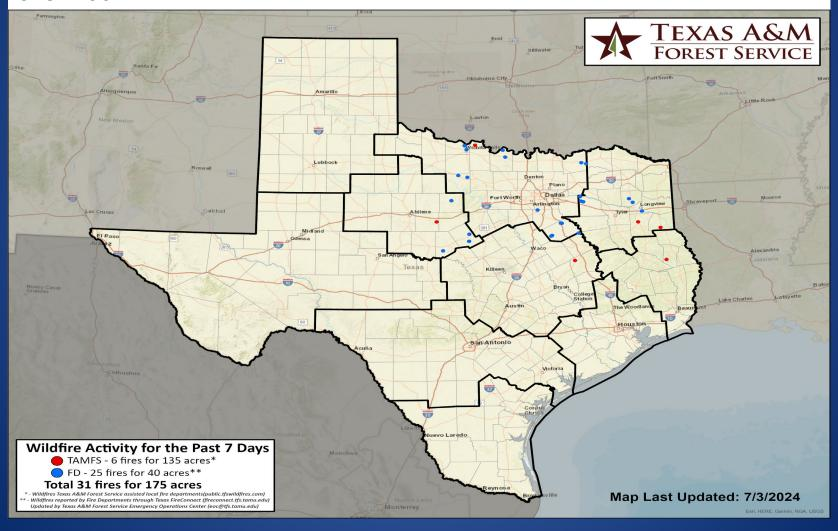
RED FLAG WARNINGS: www.weather.gov Additional map formats available at https://tfsweb.tamu.edu/Burnbans/

Keetch-Byram Drought Index



Fire Activity (*Last 24 Hours)

Report of 198 (+1) fires and 1,249,832 (+30) acres have been burned this year. There are 82 (No Change) counties with burn bans. The Keetch–Byram Drought Index list contains 146 (+9) counties with an average over 400.



Statewide Significant Events

| DATES | | LOCATION | EVENT |
|----------|----------|------------|--|
| 07/04/24 | 07/04/24 | Canyon | Canyon Fair on the Square |
| 07/04/24 | 07/04/24 | Dallas | 4th of July Fireworks |
| 07/04/24 | 07/04/24 | Little Elm | July Jubilee |
| 07/04/24 | 07/04/24 | Arlington | Arlington Independence Day Parade |
| 07/04/24 | 07/04/24 | Fort Worth | Fort Worths Fourth |
| 07/04/24 | 07/04/24 | Grapevine | Independence Day |
| 07/04/24 | 07/04/24 | Houston | Freedom Over Texas Festival |
| 07/04/24 | 07/04/24 | Houston | Summer Symphony: Star-Spangled Salute |
| 07/04/24 | 07/04/24 | Tomball | July 4th Celebration & Street Fest |
| 07/04/24 | 07/04/24 | Tomball | July 4th Festival |
| 07/04/24 | 07/04/24 | Willis | 4th of July Festival |
| 07/04/24 | 07/04/24 | Austin | Austin Symphony July 4th Concert and Fireworks |