



Prepared by Melissa Huffman

FEMA Region 6 Weather Threat Briefing

Monday, July 29, 2024

Disclaimer: The purpose of this briefing is to provide a <u>Regional</u> weather threat assessment and is meant as a general overview. County/Parish decision makers should consult their local NWS forecast offices for the latest detailed, local weather information.

To find your local NWS forecast office, go to <u>www.weather.gov/srh</u>.





Summary of the Upcoming Week

• Flash flood threat continues near burn scar areas across NM this week.

Above normal heat across N/NW/ETX, OK, AR, LA this week.

 Monitoring a tropical wave in the central Atlantic that has a medium (50%) chance of development. No impacts to FEMA 6 in the next 7 days.





FEMA Region 6 Threat Matrix

Next 5 Days

	Monday, Jul 29	Tuesday, Jul 30	Wednesday, Jul 3 I	Thursday, Aug I	Friday, Aug 2	
Severe Storms						
Heavy Rain / Flash Flooding	NM	NM	NM	NM	NM	
Fire Weather						
Wind						
Heat	N/NW/ETX, OK, AR, N LA	N/NW/ETX, OK, AR, N LA	N/NW/ETX, OK, AR, LA	N/NW/ETX, OK, AR, LA		
Tropical						
River Flooding	E/SETX	E/SE TX	E/SETX	E/SETX	E/SE TX	
Threat levels are based on FEMA Region 6 criteria. State or local threat level criteria may differ.						
For more details on the colors in the threat matrix refer to the last slide in this briefing.						
Risk Levels	Little to None	Minor	Moderate	Major	Extreme	

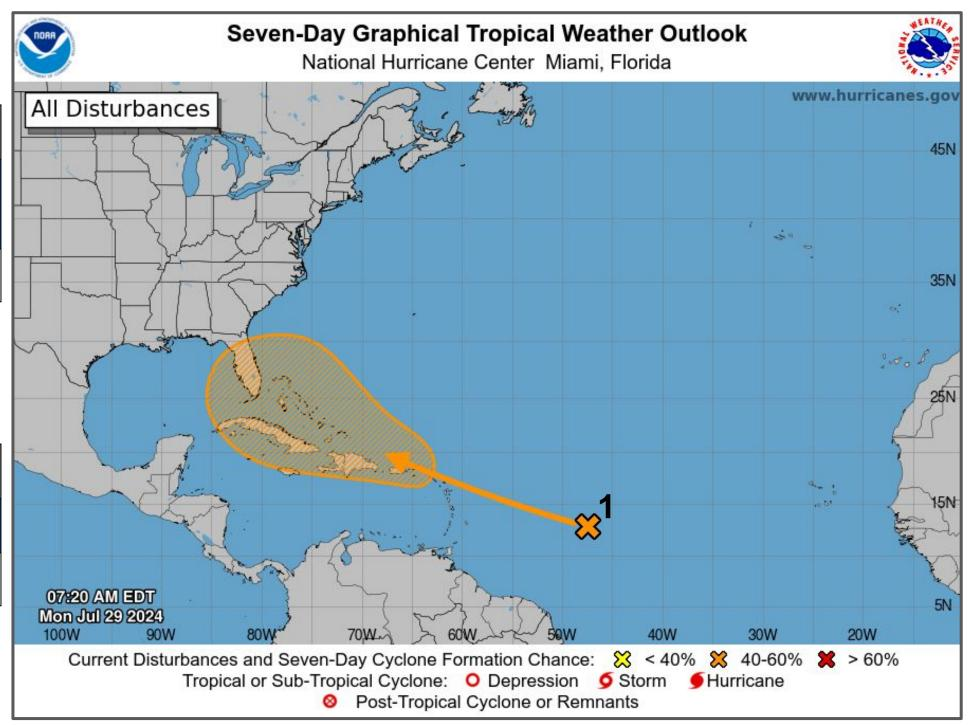




Tropical Weather Outlook – Atlantic/Gulf

Areas of Possible Development					
Area	Chance of Development	Potential Impacts to FEMA 6			
1	Medium	None in the next 7 days			

Active Tropical Cyclones				
Storm	Potential Impacts to FEMA 6			
-	-			



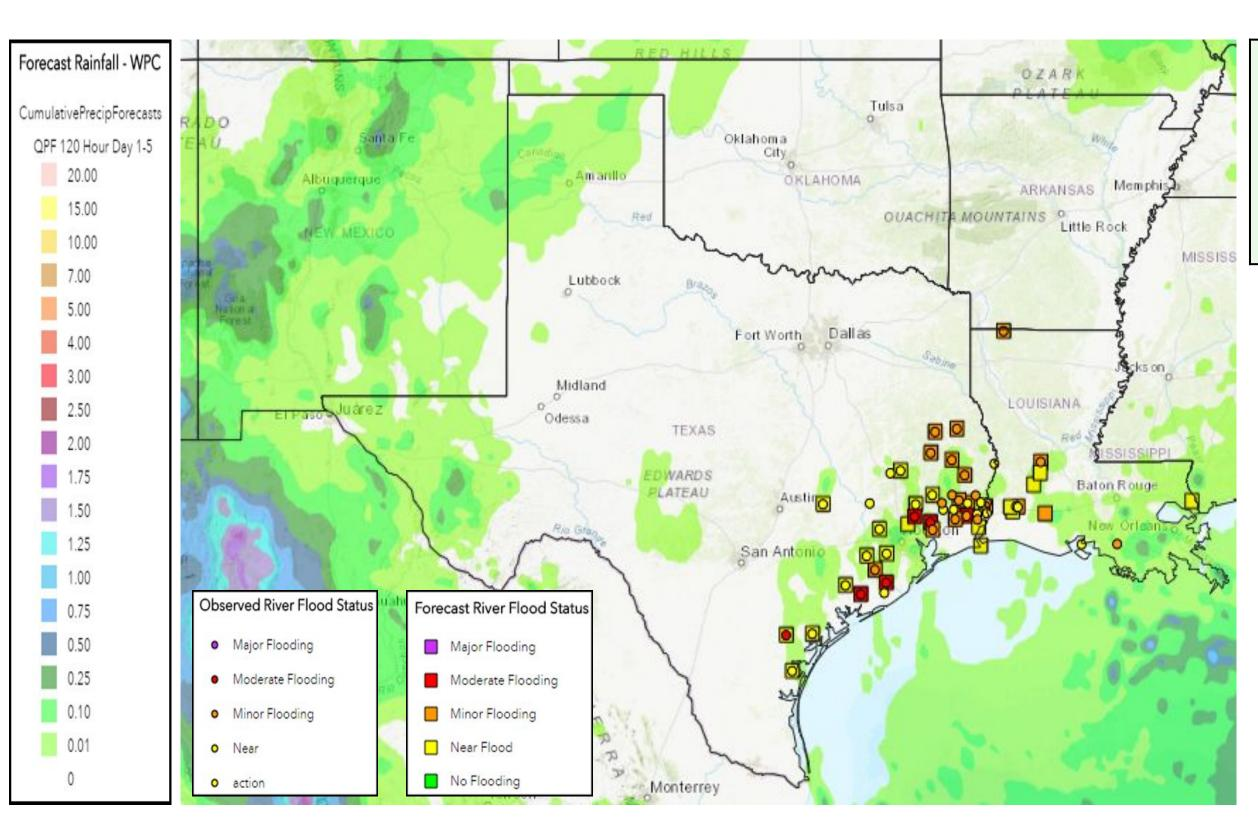
See http://www.hurricanes.gov for the latest on the tropics or any active storms





5-Day Precipitation Forecast & River Flood Status

Note: Even though the image displays 5 days of forecasted rainfall, river forecasts only include 1-2 days of rainfall

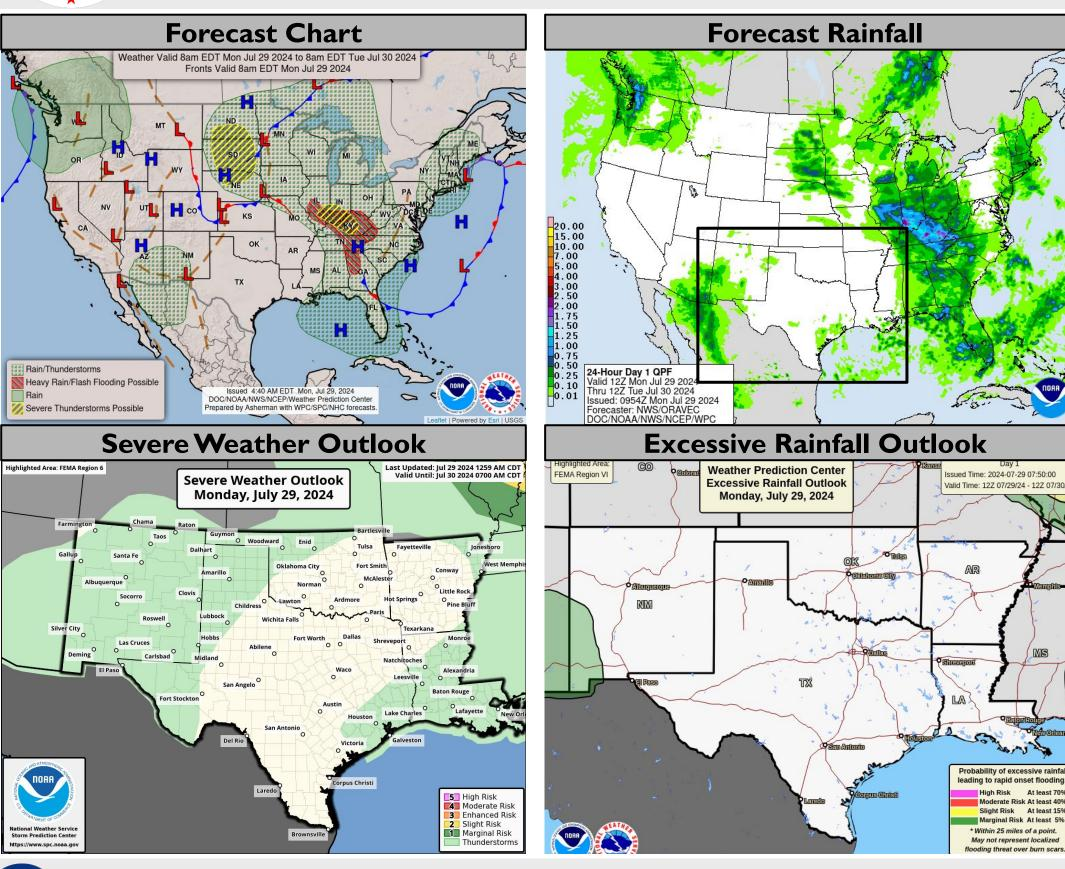


Minor to isolated moderate river flooding over E/SETX.

Main impacts to secondary roadways.



Today's Weather



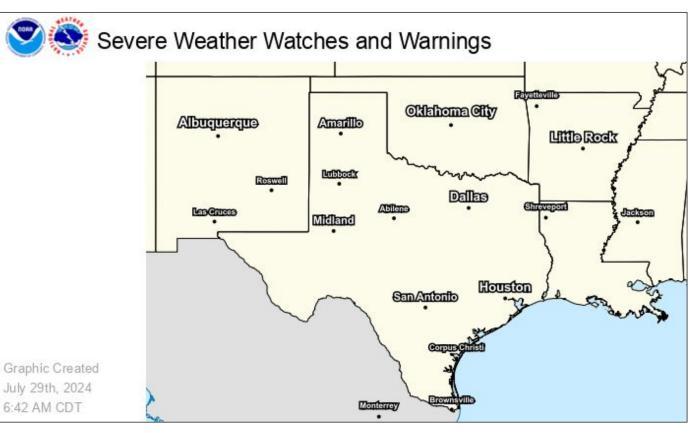
Above normal heat across N/NW/ETX, OK, AR, N LA.



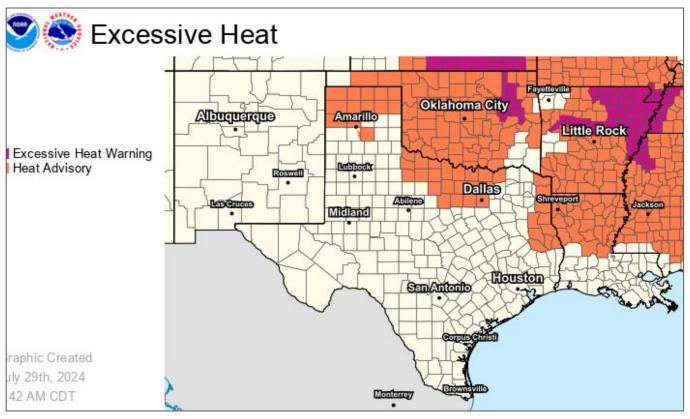
Watches, Warnings, and Advisories

Wind, Severe, Heat, and Flood Hazards





Excessive heat warnings and heat advisories for N/NW/ETX, OK, AR, N LA.

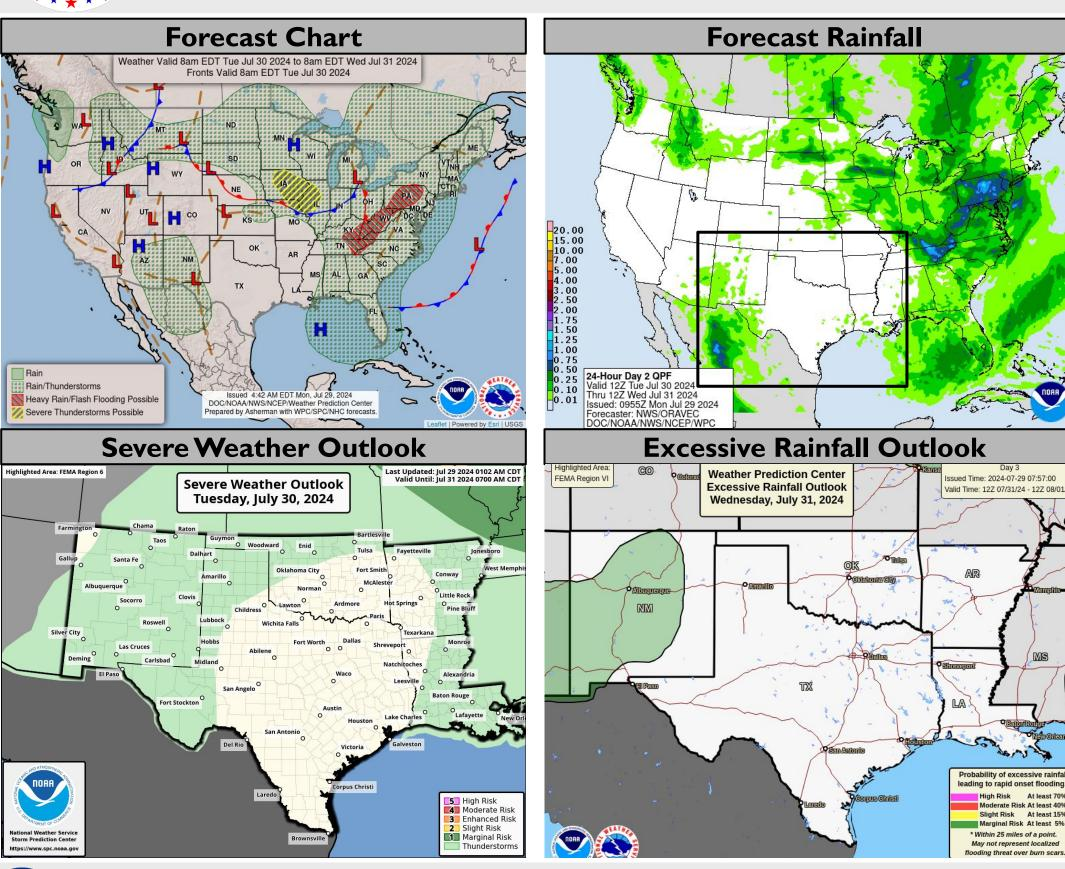








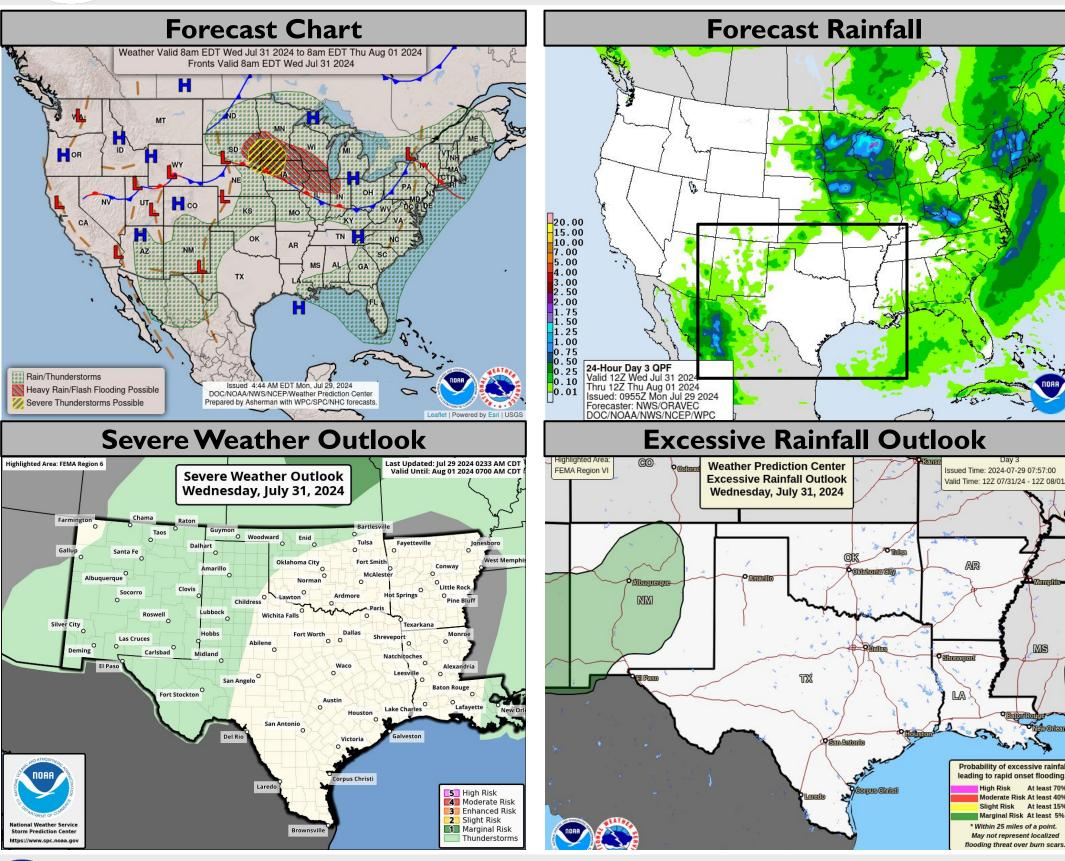
Tomorrow's Weather



Above normal heat across N/NW/ETX, OK, AR, N LA.



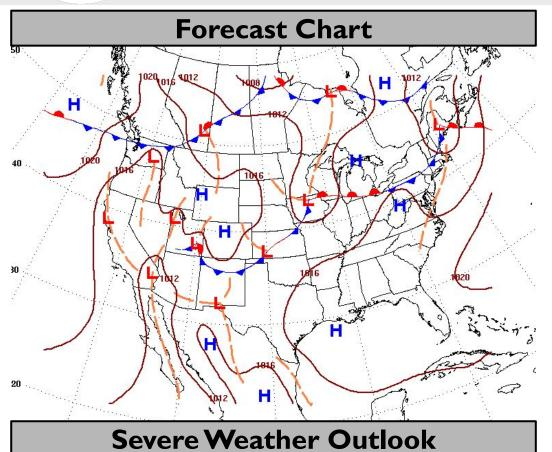
Wednesday's Weather

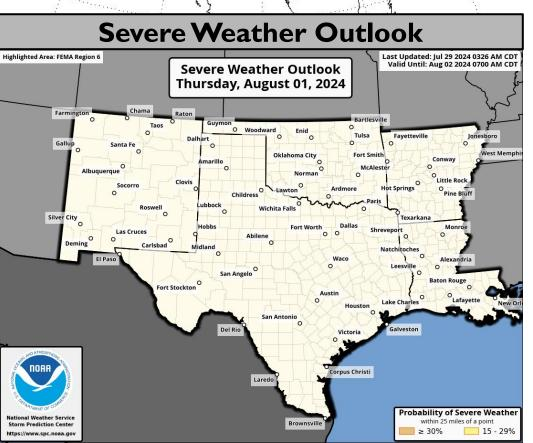


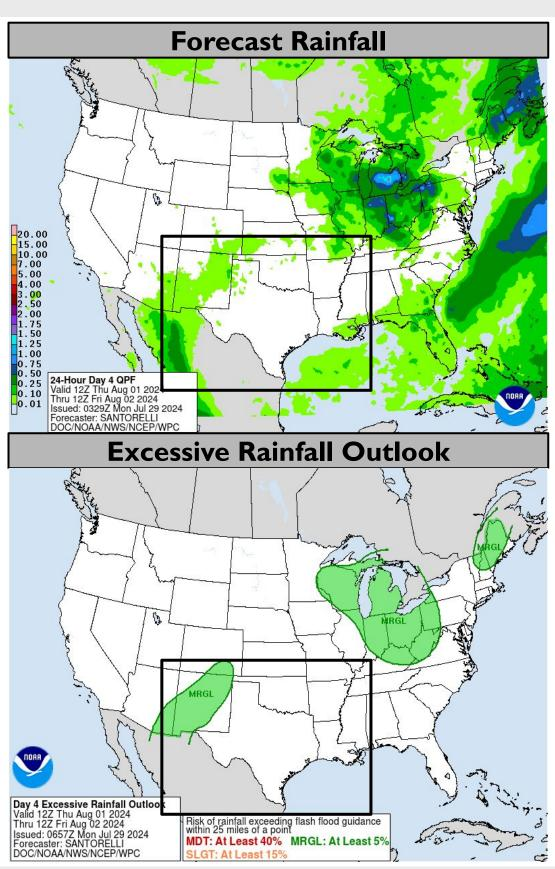
Above normal heat across N/NW/ETX, OK, AR, LA.



Thursday's Weather



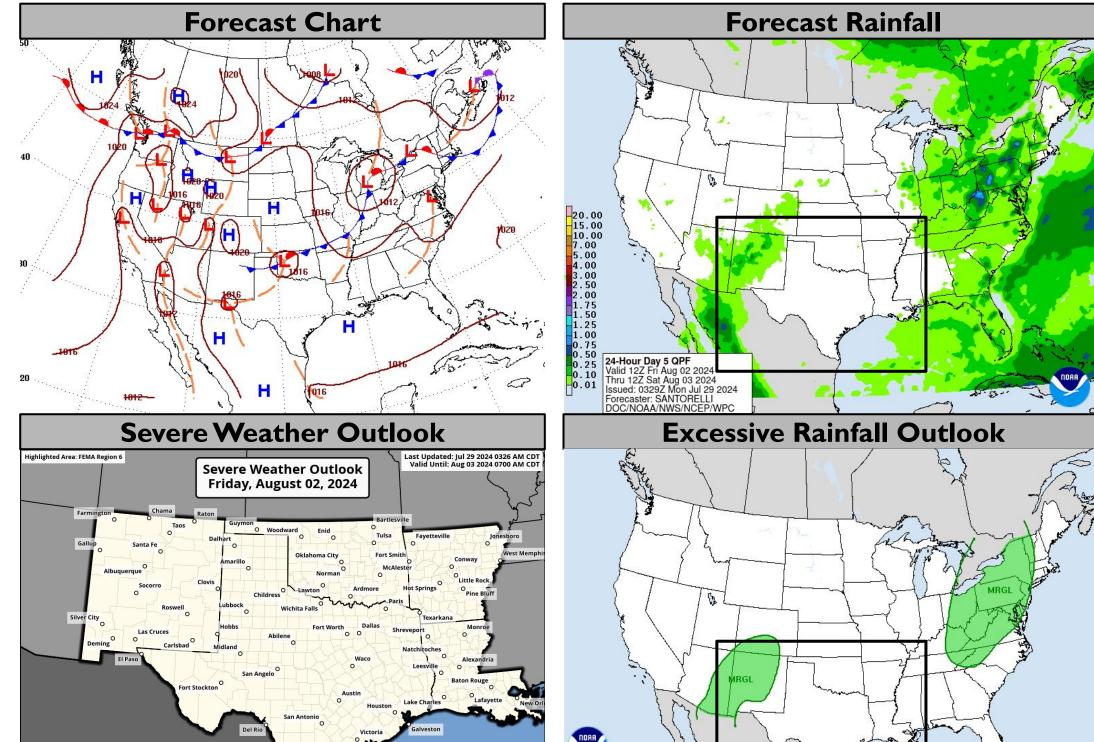




Above normal heat across N/NW/ETX, OK, AR, LA.



Friday's Weather



Day 5 Excessive Rainfall Outlo Valid 12Z Fri Aug 02 2024 Thru 12Z Sat Aug 03 2024 Issued: 0657Z Mon Jul 29 2024 Forecaster: SANTORELLI DOC/NOAA/NWS/NCEP/WPC

bability of Severe Weathe

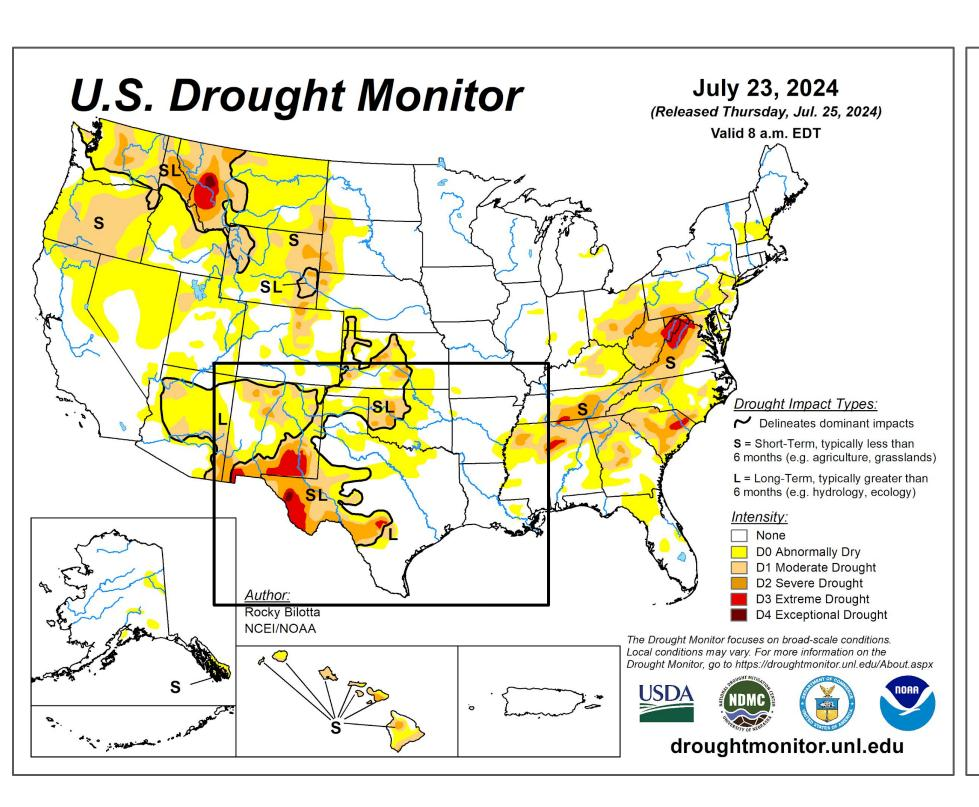
≥ 30%

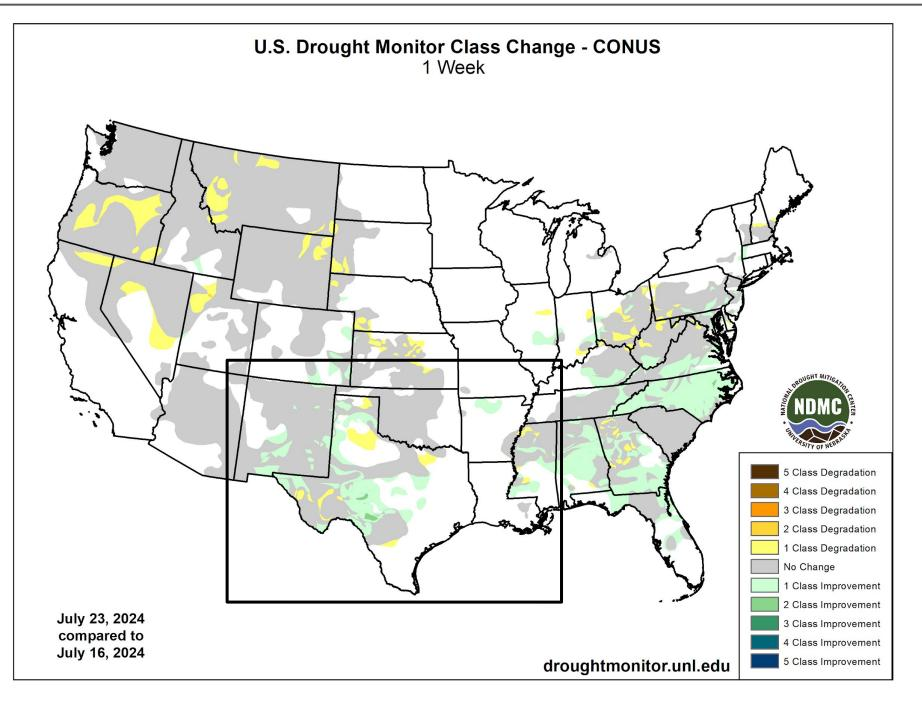
Risk of rainfall exceeding flash flood guidance within 25 miles of a point MDT: At Least 40% MRGL: At Least 5%





Drought Monitor



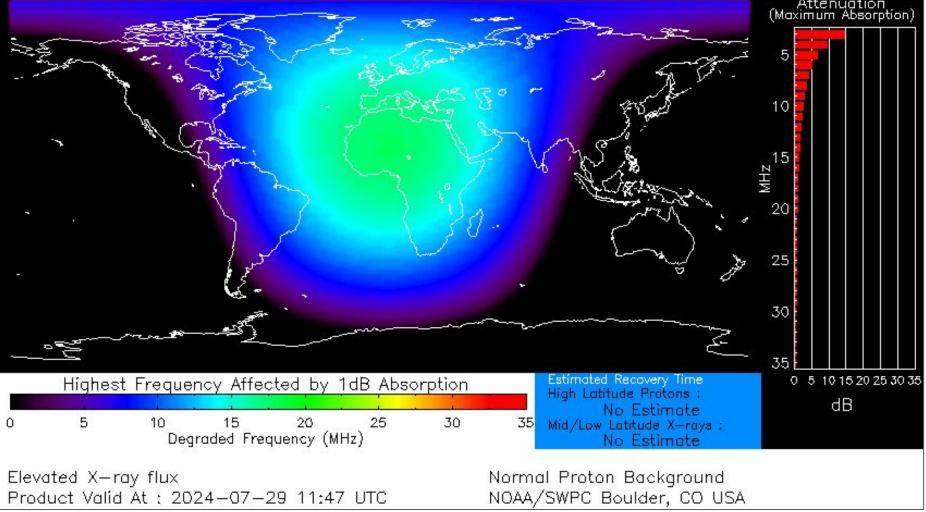







Space Weather 3-Day Forecast

	Monday, Jul 29	Tuesday, Jul 30	Wednesday, Jul 3 I
Geomagnetic Storms	Minor (G1) Storm (Max Kp = 5)	Strong (G3) Storm (Max Kp = 7)	Active (Max Kp = 4)
Solar Radiation Storm (S1-S5)	15%	15%	15%
Radio Blackout (R1-R2)	75%	70%	75%
Radio Blackout (R3-R5)	20%	20%	20%



Space Weather Storm Scales

Latest 3-Day Space Weather Forecast







National Weather Service

Southern Region Headquarters Regional Operations Center Fort Worth, TX




Phone: (682) 703-3747



Facebook: NWSSouthern



E-mail: sr-srh.roc@noaa.gov



Twitter: NWSSouthern



Web: www.weather.gov/srh