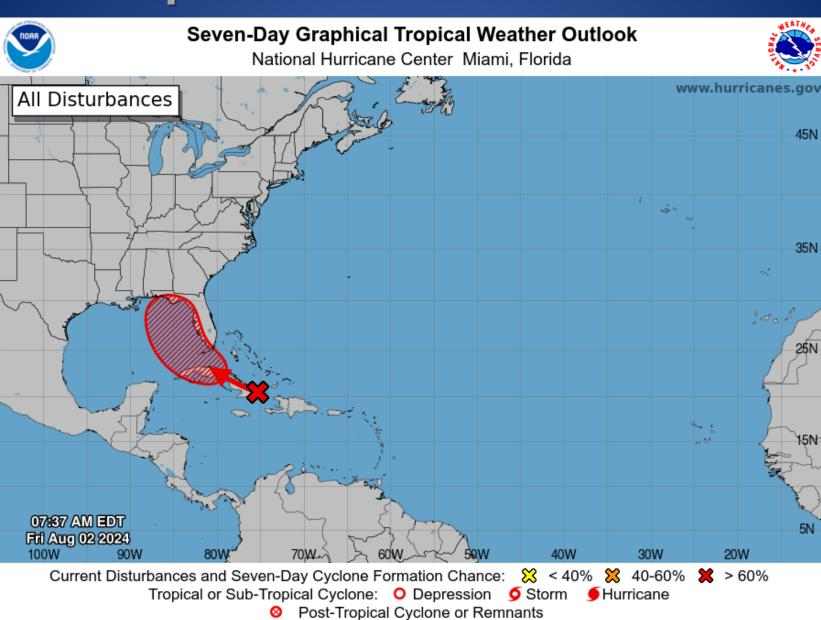
Texas Division of Emergency Management Texas Standers Operations Center





Friday, August 2nd, 2024
As of 0900 CDT

Tropical Weather Awareness



Incidents Reported to the State Operations Center (last 24 hours)

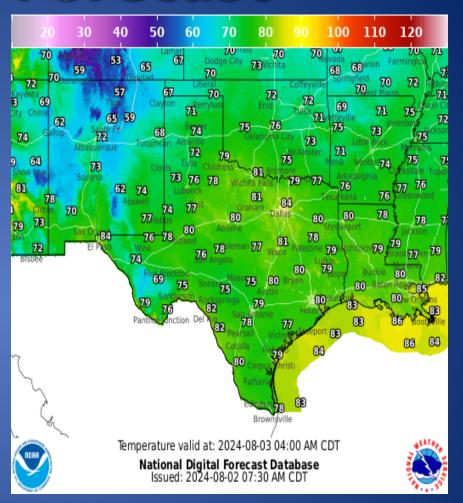
DATE	SUBJECT	LOCATION		
08/01/24	Initial Report of a Boil Water Notice	Medina County		
08/01/24	Update Report #5 of the Fowler Fire	Taylor County		
08/01/24	Initial Report of the Dunn Rose Fire	Montague County		
08/01/24	Initial Report of a Road Closure (FM-2644)	Dimmit County		
08/01/24	Initial Report of the Hearbolt Fire	Callahan County		
08/01/24	Final Report of a Road Closure (FM-2644)	Dimmit County		
08/01/24	Final Report of the Fowler Fire	Taylor County		
08/01/24	Initial Report of the Short Post Fire	Callahan County		
08/01/24	Update Report of the Short Post Fire	Callahan County		
08/01/24	Final Report of the Hearbolt Fire	Callahan County		
08/01/24	Update Report #2 of the Short Post Fire	Callahan County		

Informational Products Distributed by the State Operations Center

DATE	SUBJECT	
08/01/24	National Hurricane Center Tropical Weather Outlook 1:00 PM CT	
08/01/24	NWS Austin/San Antonio: Drought Information Statement	
08/02/24	National Hurricane Center Tropical Weather Outlook 1:00 AM CT	
08/02/24	NWS Shreveport, LA: Phone Line Outage Returns	
08/02/24	Daily NWS Threat Brief for FEMA Region 6	

Weather Forecast

WH. 99Wichita Tilisa 97 Benton 96 96 98 96 en 97 Brownsville Temperature valid at: 2024-08-02 04:00 PM CDT National Digital Forecast Database Issued: 2024-08-02 07:30 AM CDT

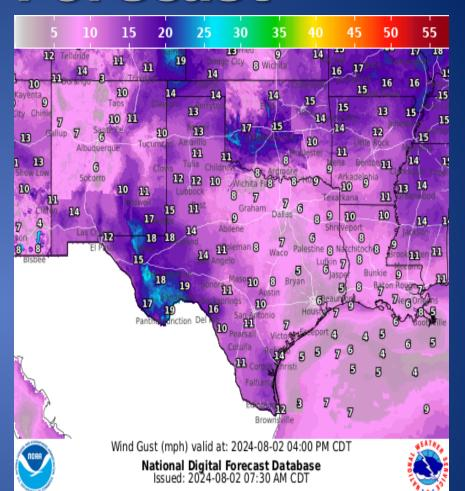


Highs

Lows

Weather Forecast

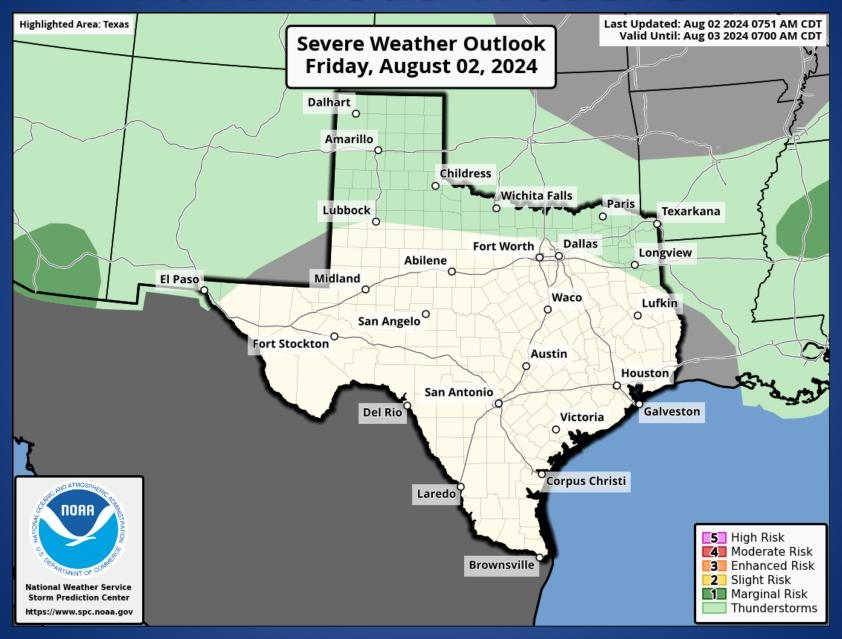
15 20 45 50 55 10 30 35 Ø BL. Telluride 10 10 /0 13 eenwood Wind Speed (mph) & Direction for: 2024-08-02 04:00 PM CDT WEATH. National Digital Forecast Database Issued: 2024-08-02 07:30 AM CDT



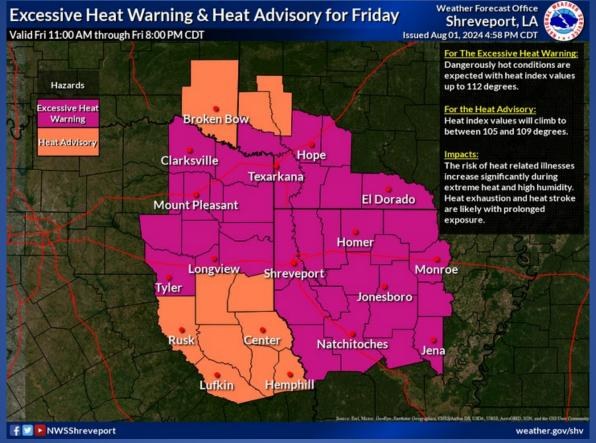
Wind Speeds

Gusts

Hazardous Weather



Hazardous Weather

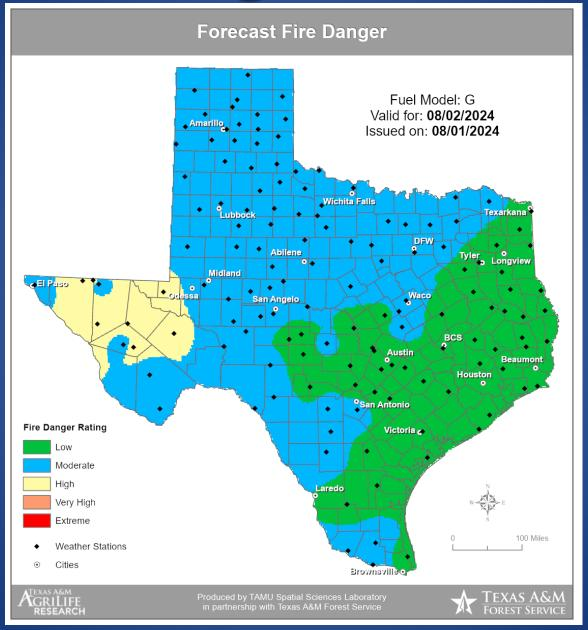


An Excessive Heat Warning is now in effect for Friday across parts of the Four State Region.

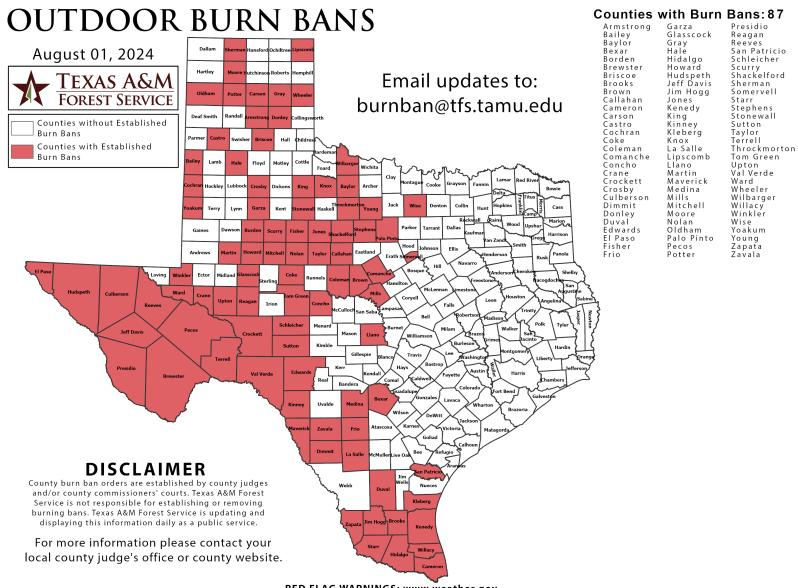
Weather Warnings/Advisories Issued

DATE	WARNING TYPE	LOCATION
08/01/24	Excessive Heat Warning	Bowie, Camp, Cass, Franklin, Gregg, Harrison, Marion, Morris, Randall, Red River, Smith, Titus, Upshur and Wood Counties
08/01/24	Severe Thunderstorm Warning	Armstrong, Carson, Dallam, Donley, Gray, Hartley, Hemphill, Hutchinson, Lipscomb, Moore, Ochiltree, Oldham, Potter, Randall, Roberts, and Wheeler Counties
08/01/24	Flood Advisory	Carson, Hartley, Hemphill, Hutchinson, Lipscomb, Moore, and Potter Counties

Fire Danger Forecast

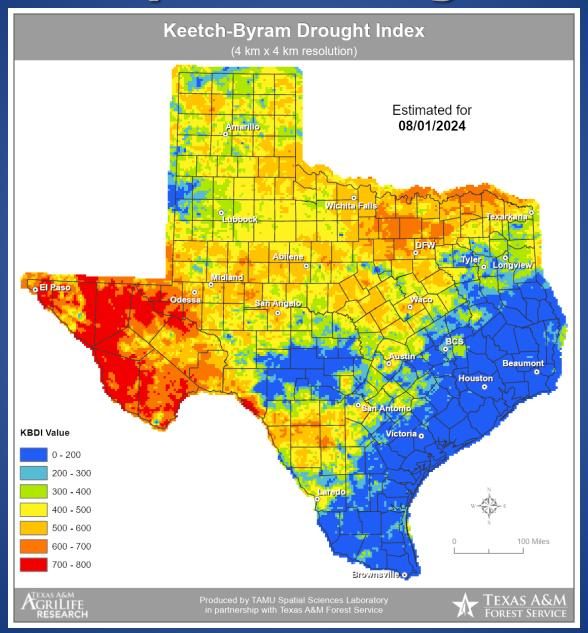


Burn Ban



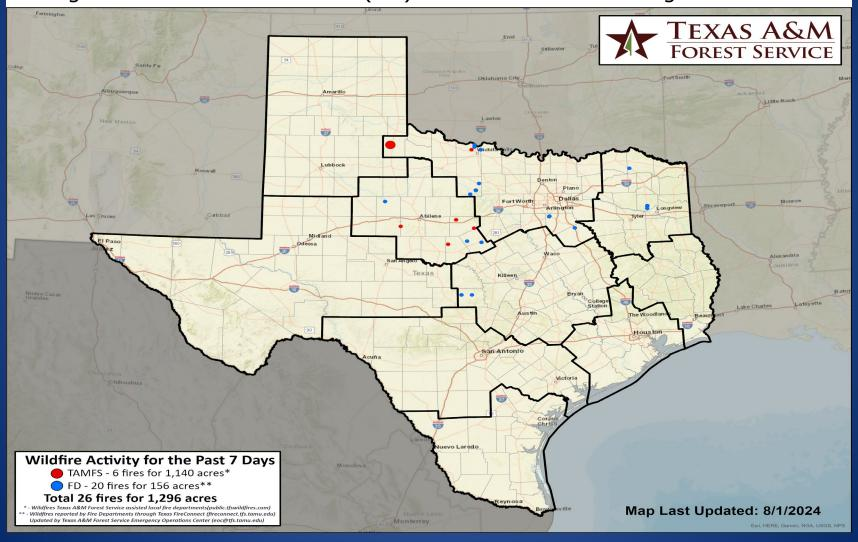
RED FLAG WARNINGS: www.weather.gov Additional map formats available at https://tfsweb.tamu.edu/Burnbans/

Keetch-Byram Drought Index



Fire Activity (*Last 24 Hours)

Report of 224 (+3) fires and 1,251,789 (+1,018) acres have been burned this year. There are 87 (-1) counties with burn bans. The Keetch–Byram Drought Index list contains 133 (+4) counties with an average over 400.



Training

DATES		TITLE	COURSE	LOCATION
08/01/24	08/02/24	Advanced Incident Command System for Complex Incidents	G/ICS-400	New Braunfels