





# FEMA Region 6 Weather Threat Briefing

# Sunday, August 11, 2024

**Disclaimer:** The purpose of this briefing is to provide a <u>**Regional**</u> weather threat assessment and is meant as a general overview. County/Parish decision makers should consult their local NWS forecast offices for the latest detailed, local weather information. To find your local NWS forecast office, go to <u>www.weather.gov/srh</u>.



National Oceanic and Atmospheric Administration U.S. Department of Commerce





- Flash flood threat continues near burn scar areas across NM into next week.
- Excessive heat across areas of TX and LA into next week.
- Marginal fire weather threat across NWTX Sunday into next week.
- High chance (90%) of a new area for tropical development in the western Atlantic over the next 7 days. Impacts not expected for FEMA



6.



### FEMA Region 6 Threat Matrix

#### Next 5 Days

	Sunday, Aug 11	Monday, Aug 12	Tuesday, Aug 13	Wednesday, Aug 14	Thursday, Aug 15
Severe Storms					
Heavy Rain / Flash Flooding	NE OK, NW AR, N NM	NM	NM	NM	NM
Fire Weather	Ν₩ΤΧ	Ν₩ΤΧ	Ν₩ΤΧ	Ν₩ΤΧ	Ν₩ΤΧ
Wind					
Heat	SETX, S LA	S/ETX, S LA	TX, LA	TX, LA	TX, LA
Tropical					
River Flooding					

\*Threat levels are based on FEMA Region 6 criteria. State or local threat level criteria may differ.\*

For more details on the colors in the threat matrix refer to the last slide in this briefing

For more details on the colors in the threat matrix reier to the last side in this briening.						
Risk Levels	Little to None	Minor	Moderate	Major	Extreme	
National Oceanic and Atmospheric Administra	tion			Natior	nal Weather Service Southern Region	

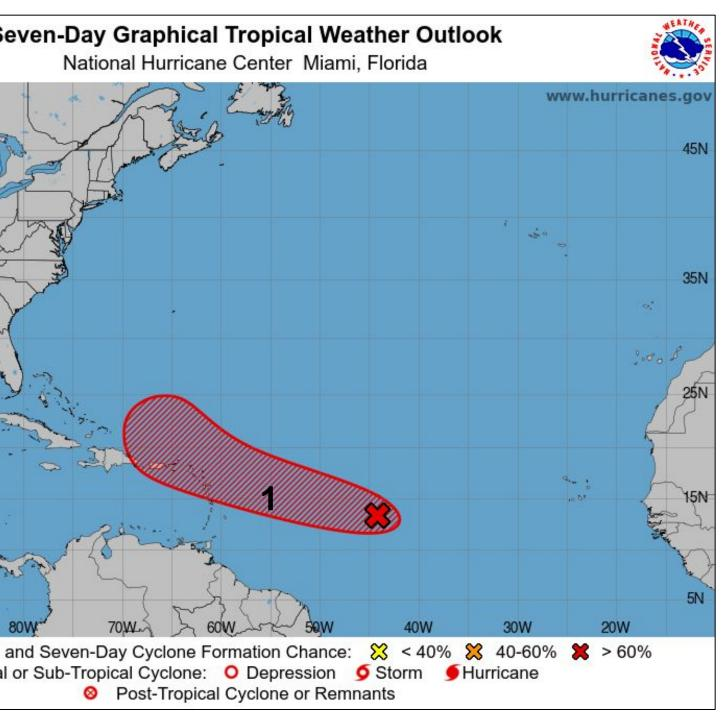


### Tropical Weather Outlook – Atlantic/Gulf

	Se
Areas of Possible Development	All Disturbances
Area Chance of Development Potential Impacts to FEMA 6	
1 High Monitor, though latest guidance shows the system staying out in the Atlantic	
Active Tropical Cyclones	- Star
Storm Potential Impacts to FEMA 6	The second se
	07:21 AM EDT Sun Aug 11 2024 100W 90W 8
	Current Disturbances a Tropical o

See <u>http://www.hurricanes.gov</u> for the latest on the tropics or any active storms

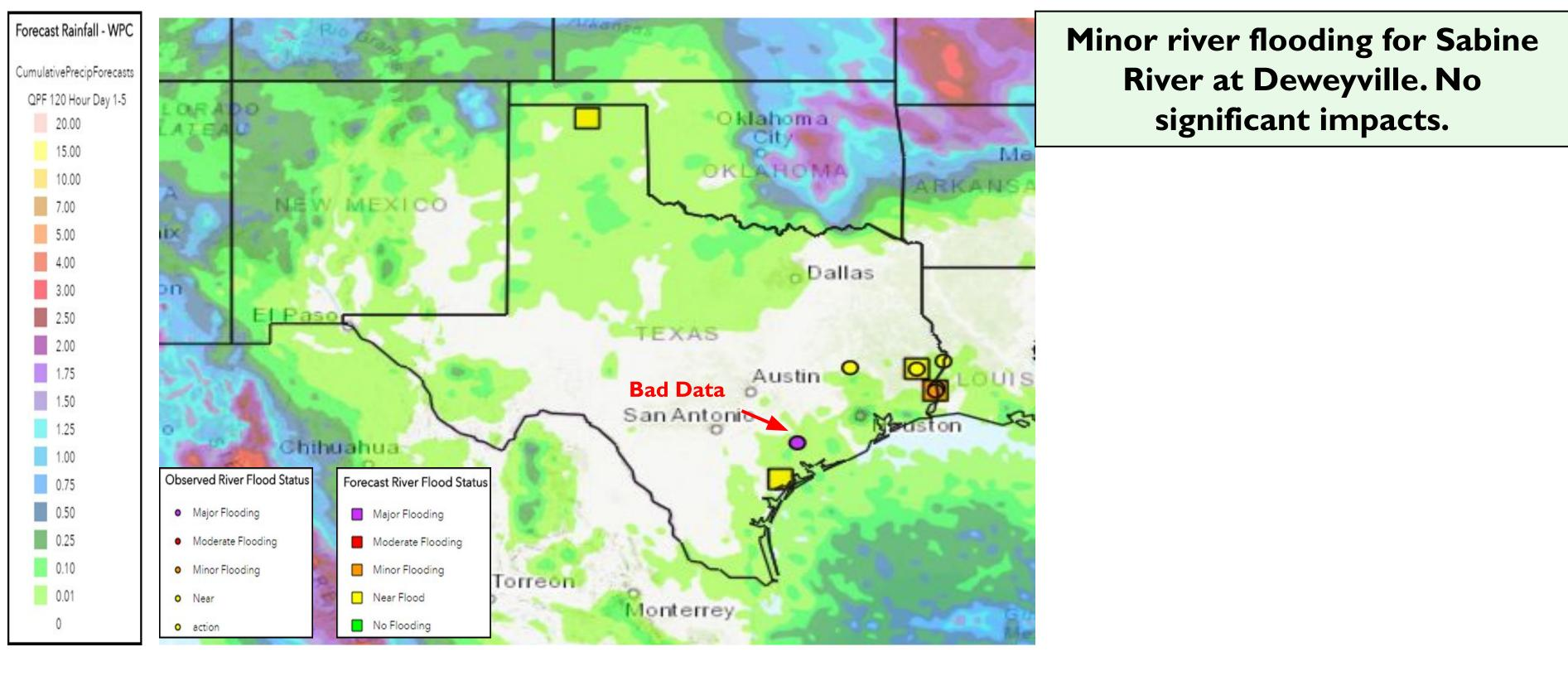






### 5-Day Precipitation Forecast & River Flood Status

Note: Even though the image displays 5 days of forecasted rainfall, river forecasts only include 1-2 days of rainfall





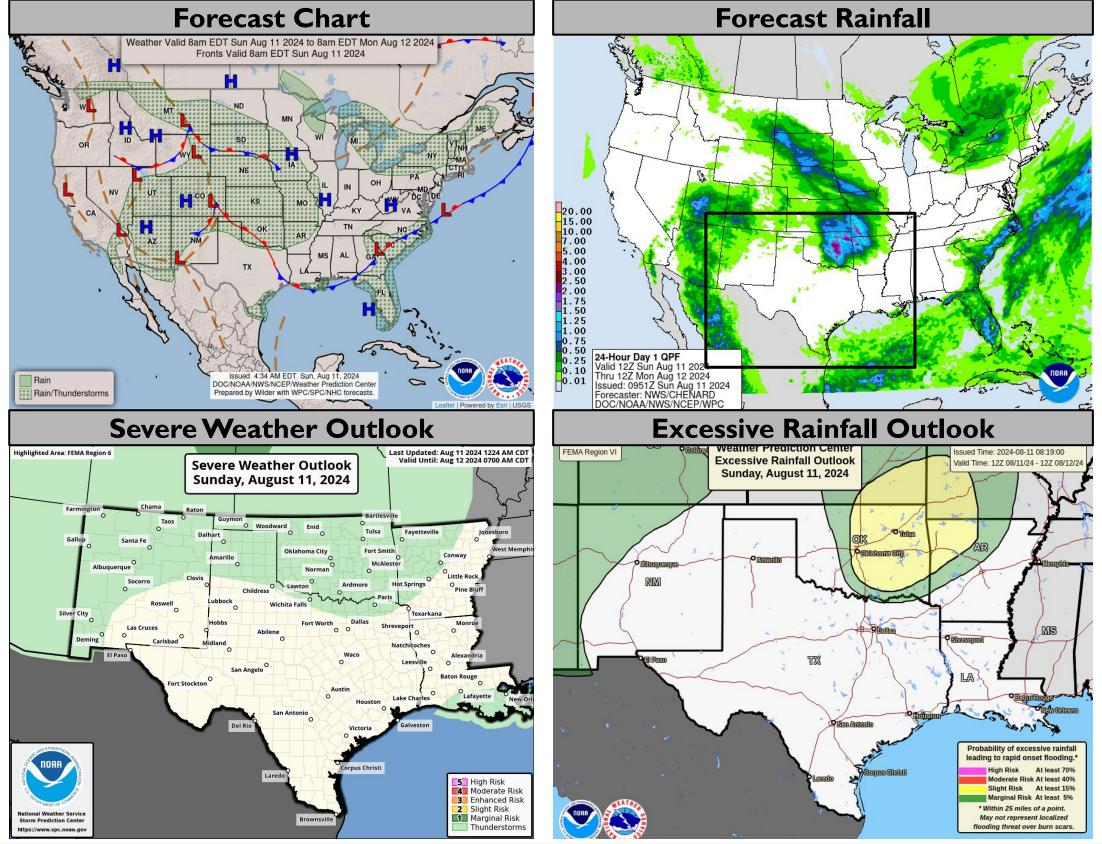
National Oceanic and Atmospheric Administration

U.S. Department of Commerce

See <a href="https://water.noaa.gov/">https://water.noaa.gov/</a> for latest river flooding



### Today's Weather





National Oceanic and Atmospheric Administration

U.S. Department of Commerce

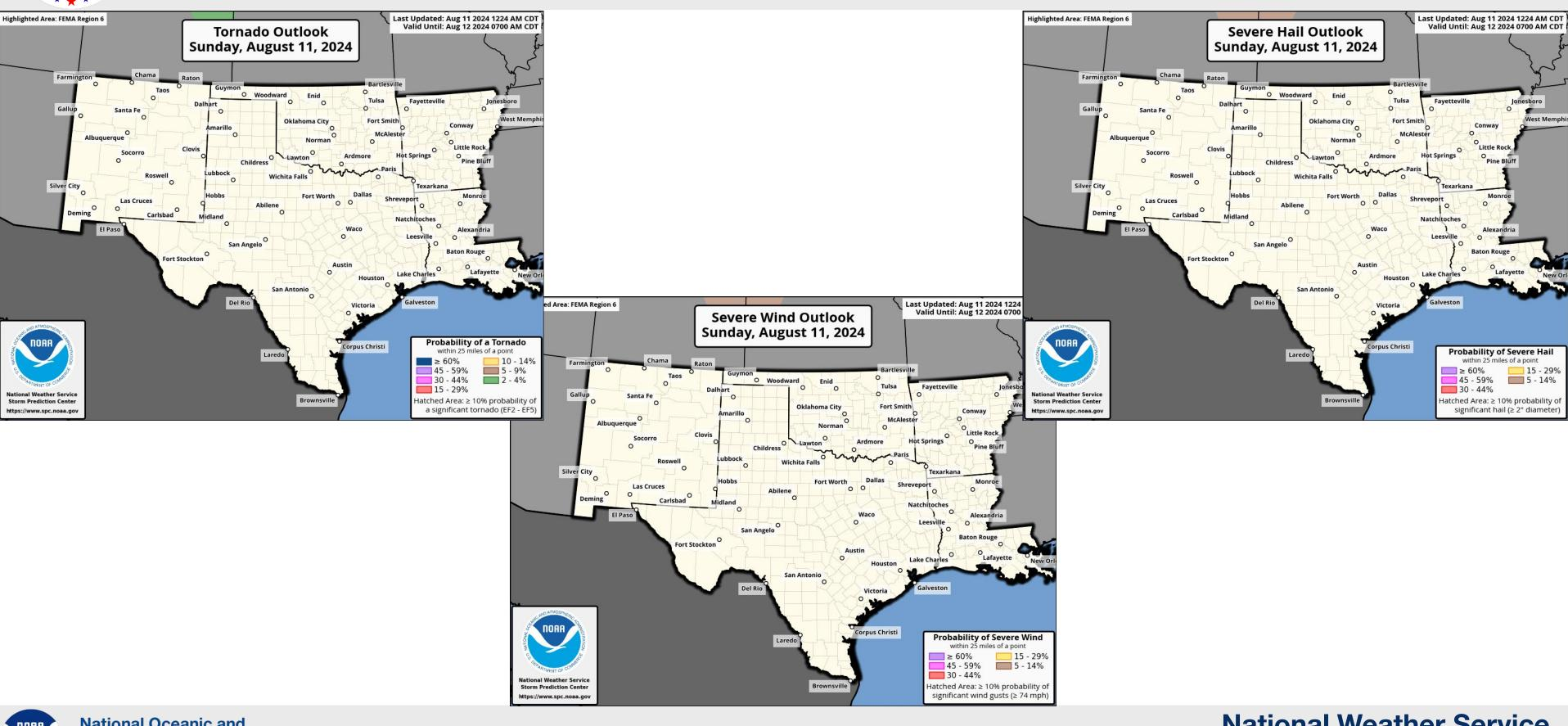
### Flash flooding across burn scar areas in N NM.

#### Excessive heat across SETX, S LA.

### Slight risk for heavy rainfall over NE OK and NW AR



### Today's Tornado & Severe Wind / Hail Probabilities



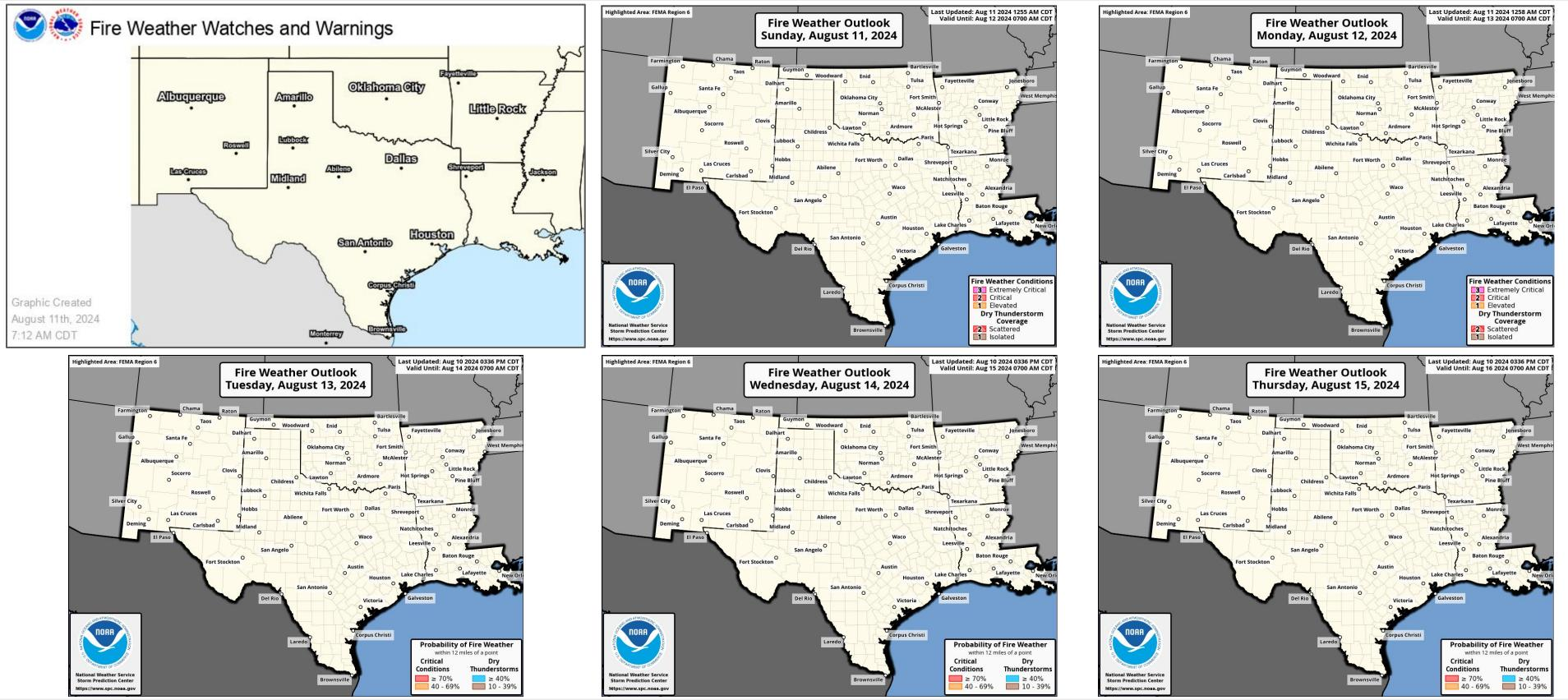


U.S. Department of Commerce

### August 11, 2024



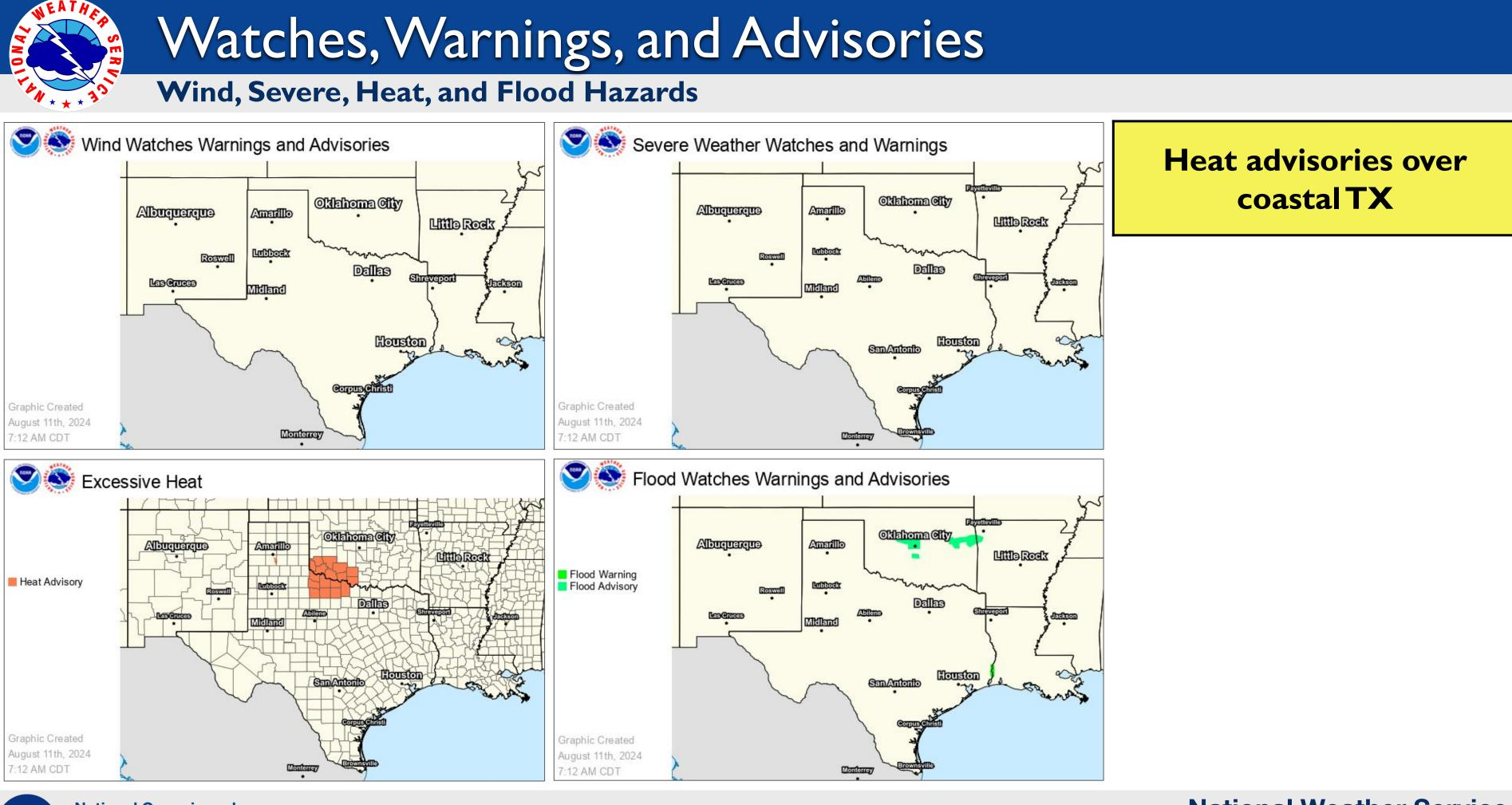
### Fire Weather Outlooks





#### National Oceanic and Atmospheric Administration

U.S. Department of Commerce

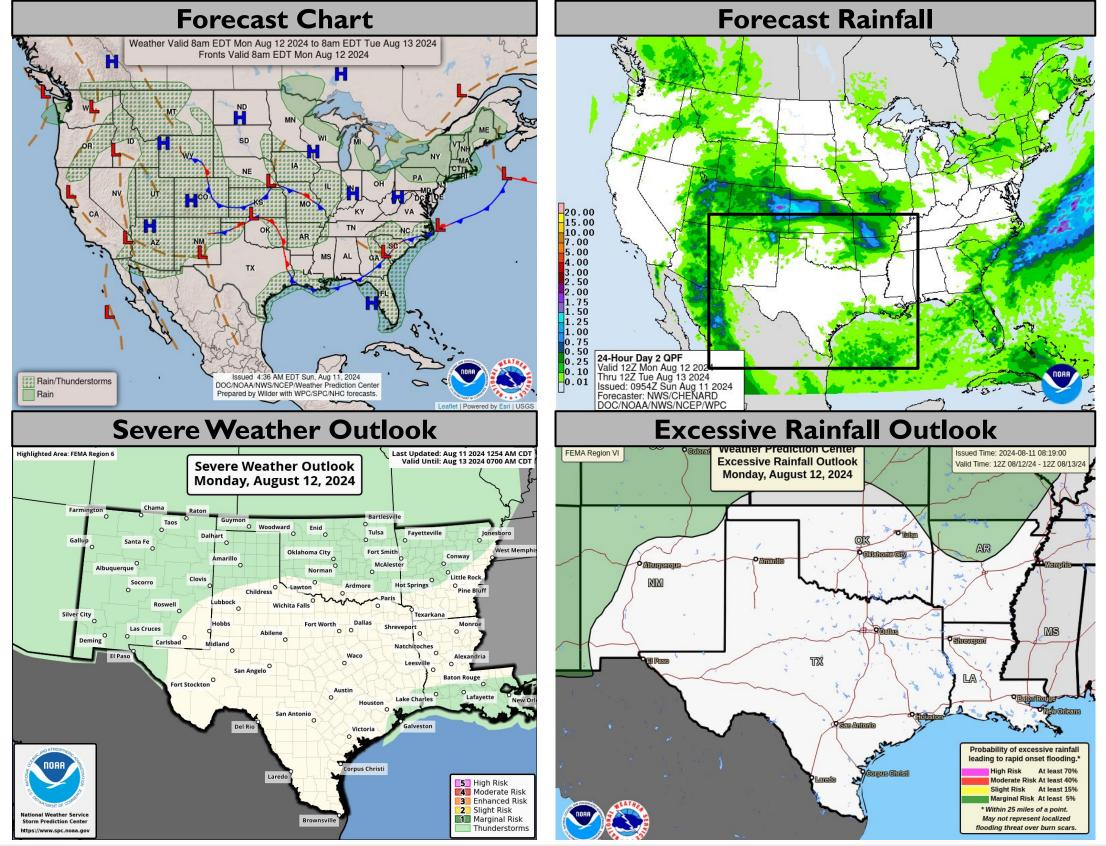




U.S. Department of Commerce



### Tomorrow's Weather





National Oceanic and Atmospheric Administration

U.S. Department of Commerce

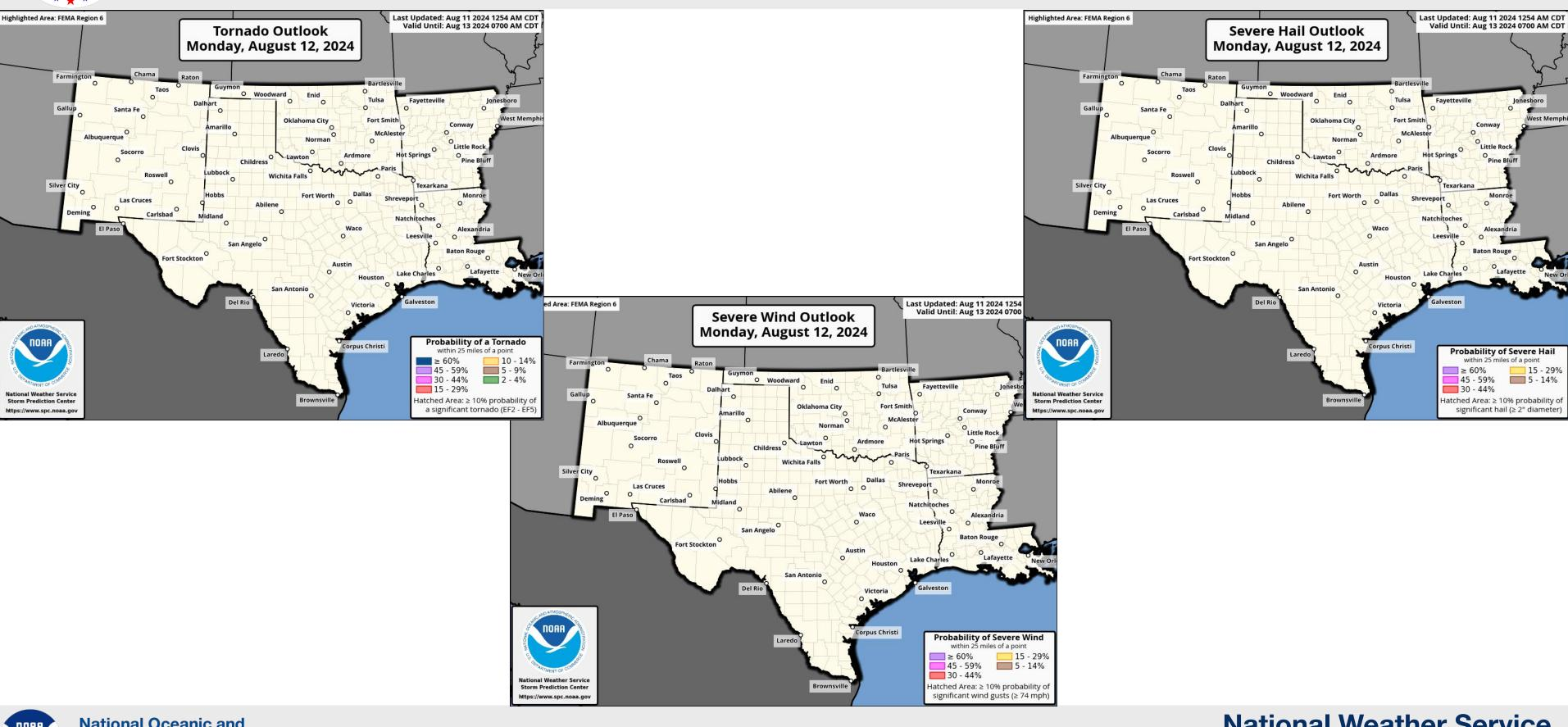
### Flash flooding across burn scar areas in N NM.

#### Excessive heat across SETX, S LA.

### Marginal fire weather conditions over NWTX.



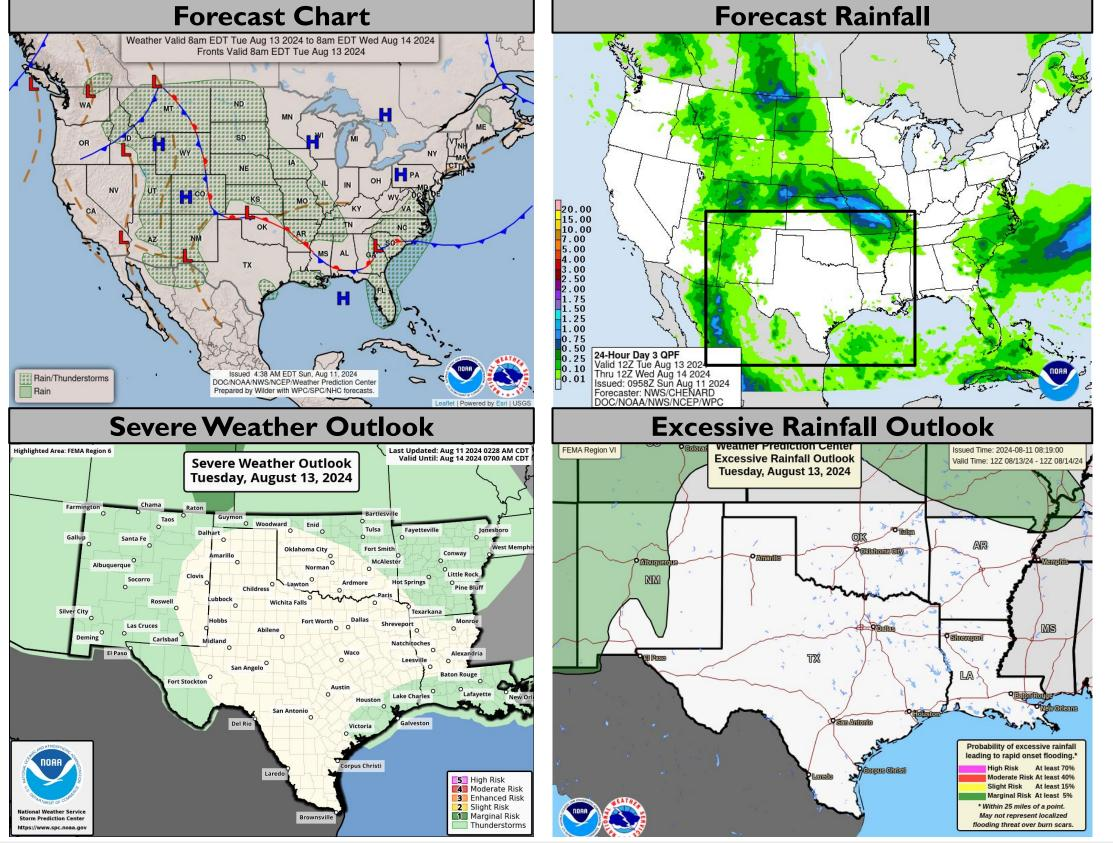
### Tomorrow's Tornado & Severe Wind / Hail Probabilities







### Tuesday's Weather





National Oceanic and Atmospheric Administration

U.S. Department of Commerce

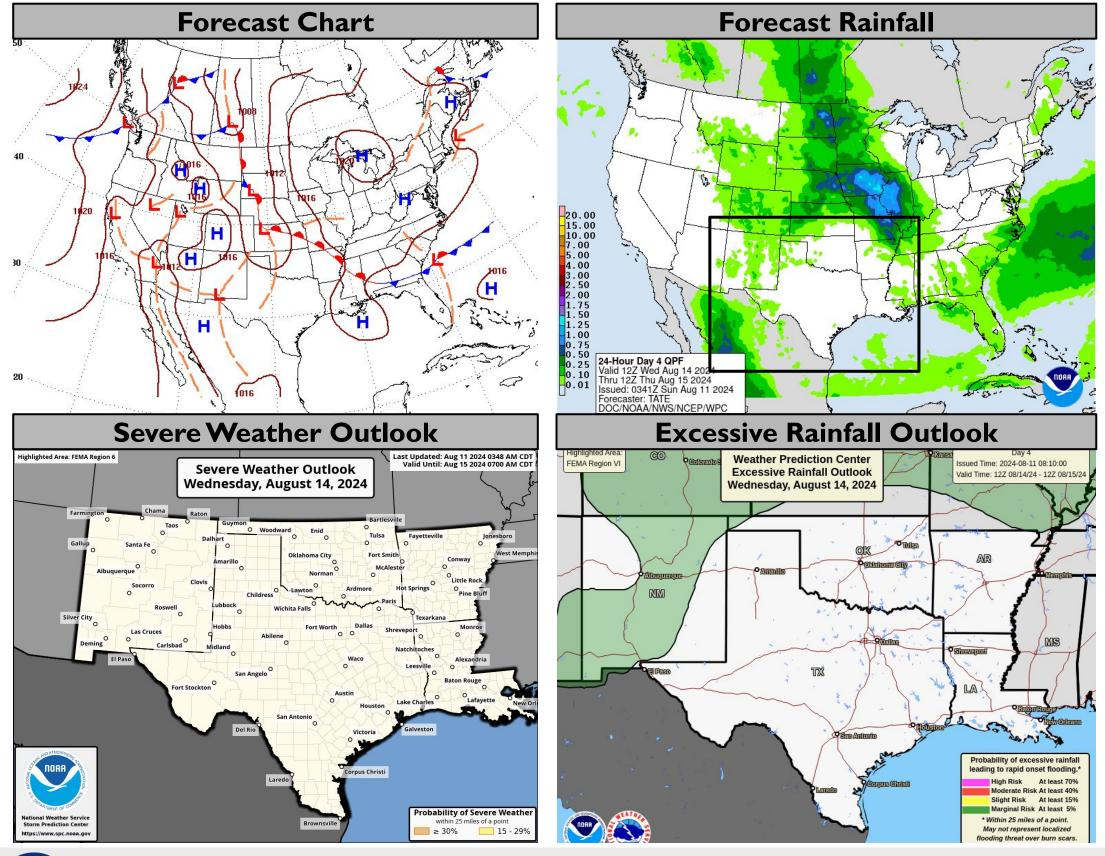
### Flash flooding across burn scar areas in N NM.

#### Excessive heat across TX, LA

### Marginal fire weather conditions over NWTX.



### Wednesday's Weather





National Oceanic and Atmospheric Administration

U.S. Department of Commerce

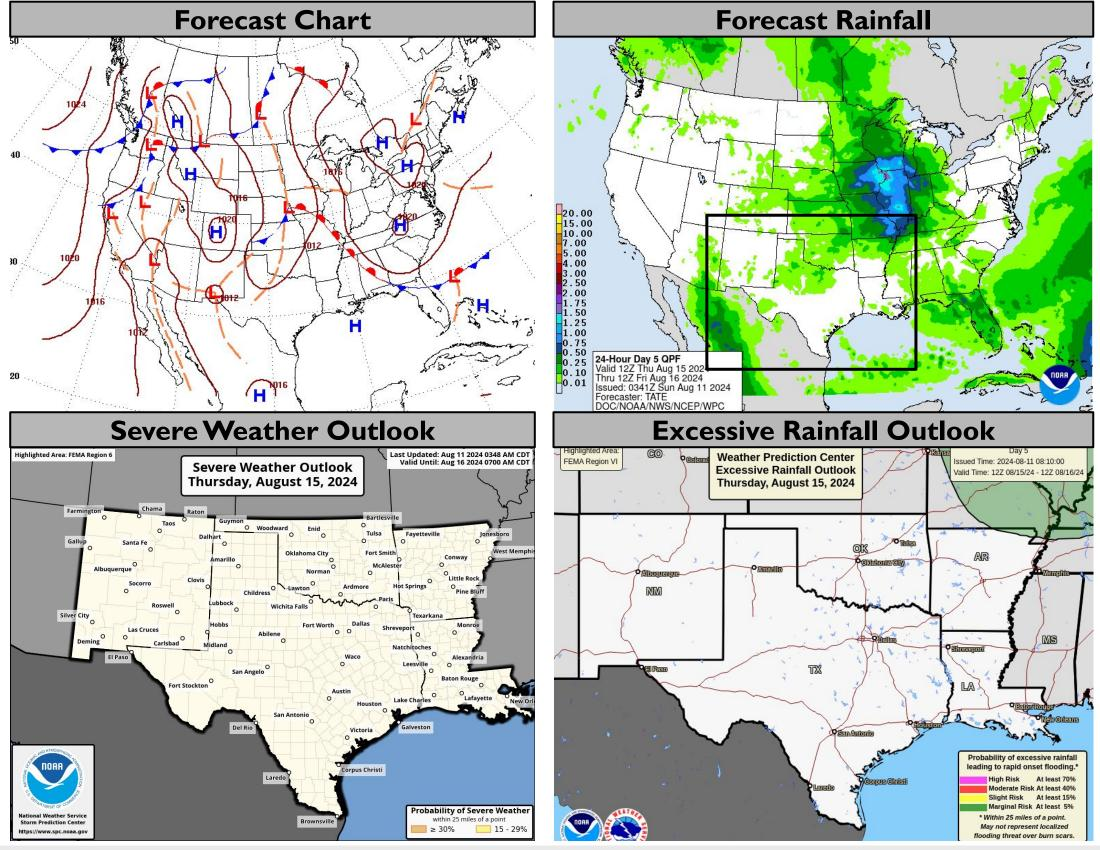
### Flash flooding across burn scar areas in N NM.

#### **Excessive heat across TX, LA**

### Marginal fire weather conditions over NWTX.



### Thursday's Weather





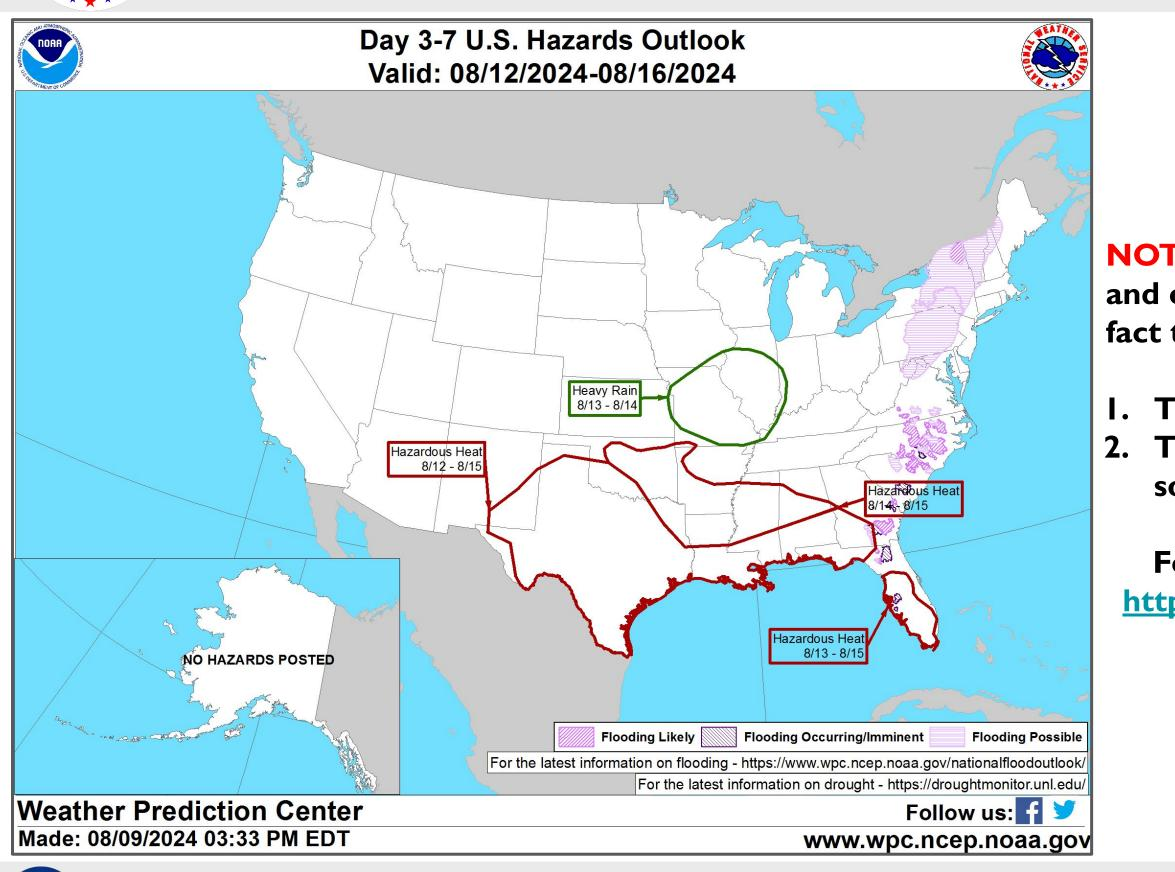
**National Oceanic and** Atmospheric Administration

#### **Excessive heat across TX, LA**

#### Marginal fire weather threat over NWTX

#### Marginal threat for flash flooding over burn scar areas of N NM.

### "Day 3-7" Hazards Outlook



National Oceanic and Atmospheric Administration

U.S. Department of Commerce

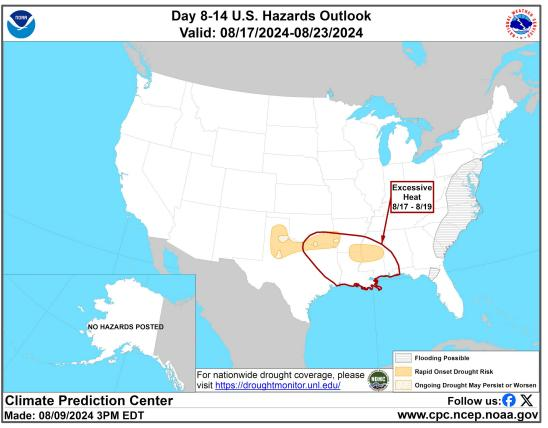
**NOTE:** These outlooks are issued in the afternoon and only issued on weekdays. Because of that and the fact that these slides are issued in the mornings:

The "day 3-7" will really be days 2-6
 This slide will be hidden on Mondays and Sundays so the data/information is not too old

For additional information on this outlook go to <a href="https://origin.wpc.ncep.noaa.gov/threats/threats.php">https://origin.wpc.ncep.noaa.gov/threats/threats.php</a>



### "Day 8-14" Hazards Outlook

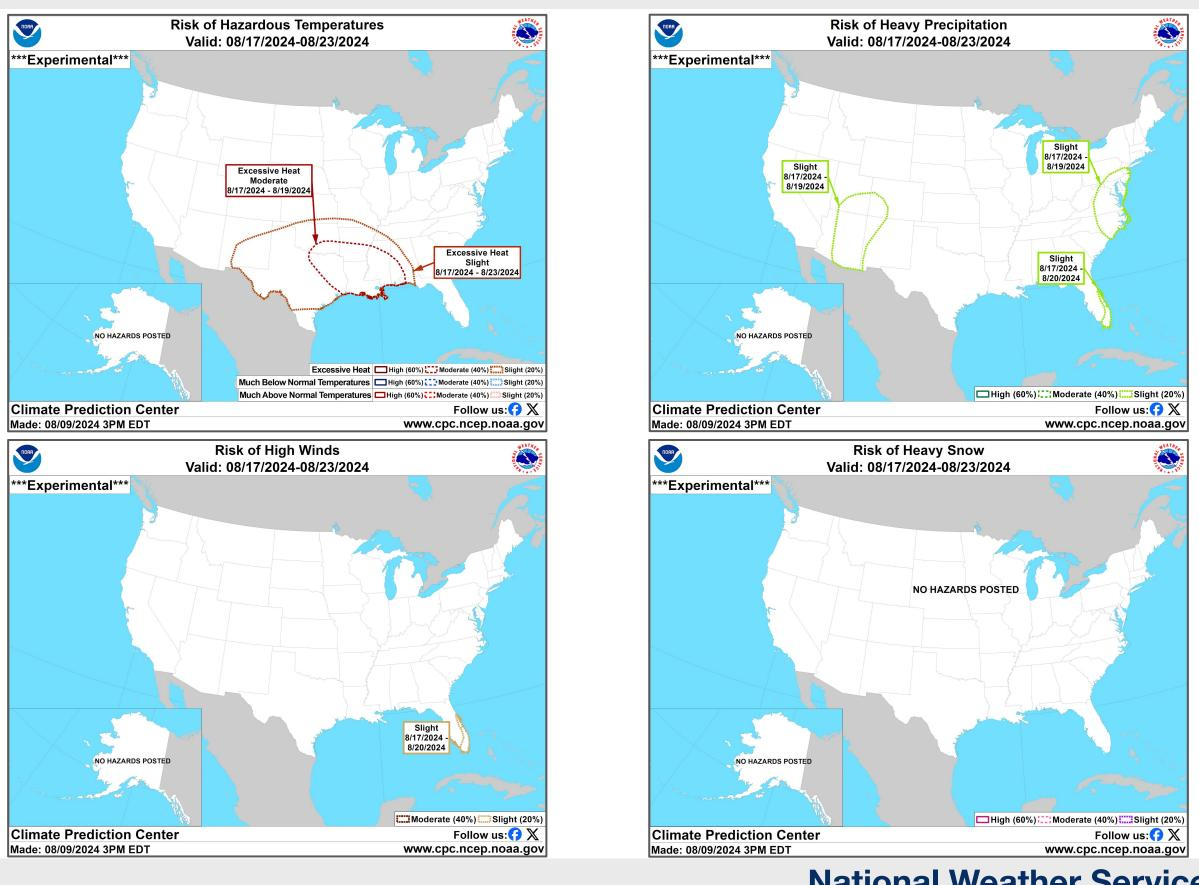


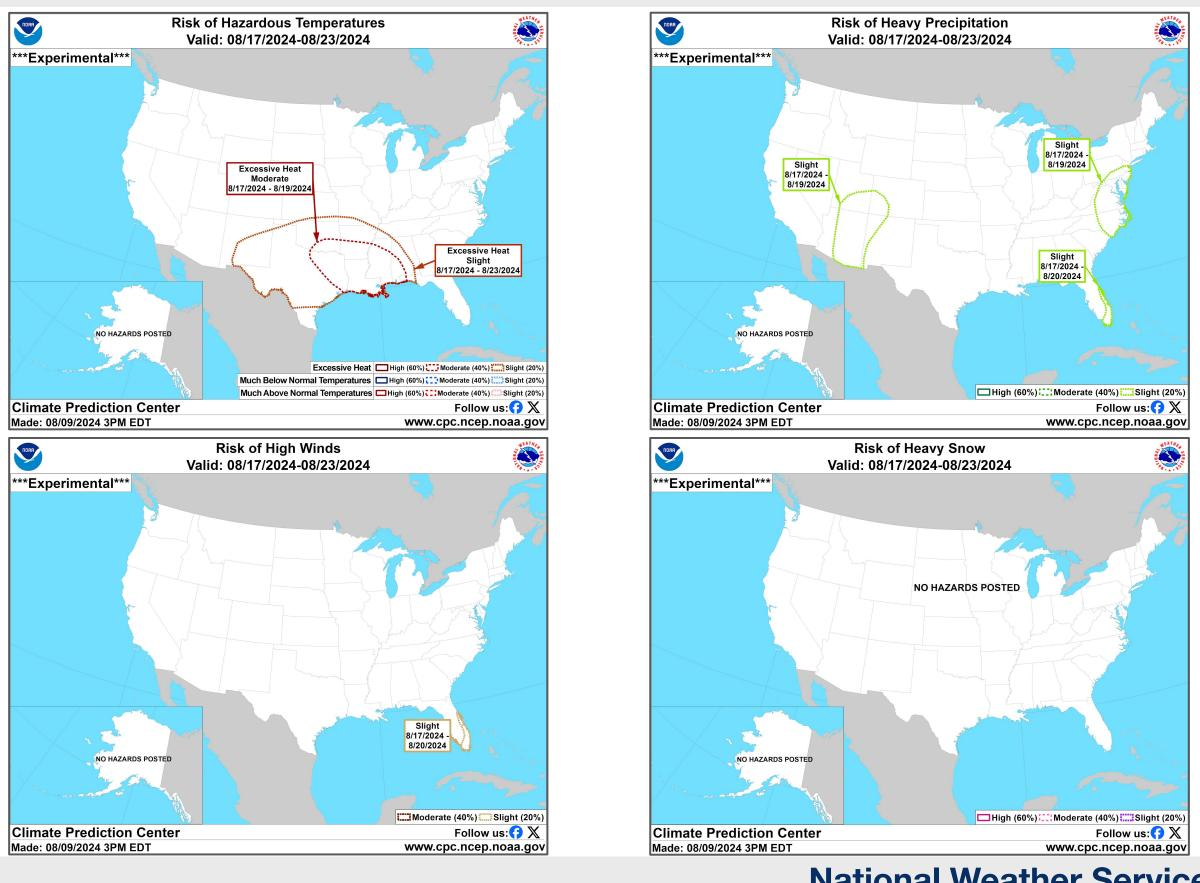
**NOTE:** These outlooks are issued in the afternoon and only issued on weekdays. Because of that and the fact that these slides are issued in the mornings:

- I. The "day 8-14" will really be days 7-13
- 2. This slide will be hidden on Mondays and Sundays so the data/information is not too old

For additional information on this outlook go to https://www.cpc.ncep.noaa.gov/products/predictio ns/threats/threat.php










### Space Weather 3-Day Forecast

	Sunday, Aug 11	Monday, Aug 12	Tuesday, Aug 13
Geomagnetic Storms	Moderate G2 (Max Kp = 6)	Moderate GI (Max Kp = 5)	Active (Max Kp = 4)
Solar Radiation Storm (SI-S5)	20%	20%	20%
Radio Blackout (RI-R2)	80%	80%	80%
Radio Blackout (R3-R5)	30%	30%	30%
Highest Frequency Affected by 1dB Absor 0 5 10 15 20 25 Degraded Frequency (MHz) Elevated X-ray flux Product Valid At : 2024-08-11 12:15 UTC	ption 30 35 Estimated Recovery Time High Latitude X-rays : No Estimate Normal Proton Background NOAA/SWPC Boulder, CO USA	Description of the Space Weather Storm Scales Latest 3-Day Space Weather Forecast	2024-08-11 11:40:00 UTC
National Oceanic and Atmospheric Administration U.S. Department of Commerce			National Weather Service Southern Region



	Weather "Threat" Matrix for FEMA Region VI					
Color	Definition	Criteria				
Green	Little to None Safety: Rarely a Direct Threat to Life and Property Impact Potential: Typically Results in Little Inconvenience to Daily Routines	Severe: Marginal Risk from SPC Flooding: Minor flooding expected over localized areas Tropical: None Fire Weather: No Watches/Warnings, fuel moisture above 10% or green up active	<ul> <li>Thunderstore</li> <li>afternoon;</li> <li>knock down</li> <li>Something</li> <li>day in a particular seabreezed</li> </ul>			
Yellow	<b>Minor</b> Safety: Rarely a Direct Threat to Life and Property Impact Potential: Typically Results in Some Inconvenience to Daily Life	Severe: Slight Risk from SPC Flooding: Nuisance flooded expected for a widespread area, or Minor flooding expected over isolated areas Tropical: A weak tropical wave expected to move towards or near any coastline Fire Weather: Red Flag Watches/Warnings and/or SPC outlines enhanced or critical fire outlook	<ul> <li>2-3 inches of central AR (brief) streed (brief) streed streed streed streed two tornad reports of streed and ~1" hat</li> </ul>			
Orange	<b>Moderate</b> Safety: Often Threatening to Life and Property, Some Damage Unavoidable Impact Potential: Typically Results in Minor Disruption to Daily Life	Severe: Enhanced Risk from SPC Flooding: Minor flooding expected over a widespread area (including urban locations), or Moderate flooding expected over isolated areas Tropical: A Tropical Storm expected to move towards or near any coastline Fire: Critical fire outlook for more than 2 consecutive days, Warnings for 2 or more consecutive days, D3-D4 drought conditions	<ul> <li>A snow/sle through or morning; tr</li> <li>Numerous tornadoes reports of v damaging h</li> <li>Some large advertised,</li> </ul>			
Red	Major Safety: Extensive Property Damage Likely, Life Saving Actions Also will be Needed Impact Potential: Will likely result in Large Disruption to Daily Life	Severe: Moderate Risk from SPC Flooding: Moderate flooding expected over a widespread area (including urban locations) Tropical: A Hurricane expected to move towards or near any coastline Fire: Large areas of critical conditions for 2 or more days, Warnings for 3 or more days, Severe to extreme drought	<ul> <li>A Category towards the</li> <li>Widespread tornadoes, and destrue</li> <li>Large fires with critical expected to</li> </ul>			
Purple	<b>Extreme</b> Safety: Property Damage Unavoidable, Immediate Action to Save Life will be Needed Impact Potential: Typically Results in Long-Lived Widespread Major Disruption to Daily Life	Severe: High Risk from SPC Flooding: Major flooding expected over a widespread area (including urban locations) Tropical: A Major Hurricane (Cat3 or greater) expected to move towards or near any coastline Fire: Large area of critical conditions for 2 or more days, Warnings for 3 or more days, Long term (months) of severe to extreme drought	<ul> <li>A Category the SE LA; r and damag tomorrow</li> <li>Widespreat tornado ou lived, very intense sto</li> </ul>			

#### Example(s)

torms expected over LA this n; a few may produce winds to wn a few trees

ng that happens almost every particular season such as

e storms in coastal TX

s of rainfall expected over R today and tonight; some minor eet flooding possible

l severe storms possible, one or adoes expected, along with f strong winds/wind damage nail

leet mix is expected to move or near the DFW area tomorrow travel impacts likely

is severe storms possible, a few s possible along with several f wind damage along with g hail

ge fires reported, burn bans d, critical conditions expected

ry 1 hurricane will be moving the NW Gulf in the next few days ad severe storms likely, strong s, widespread wind damage, ructive hail

s ongoing throughout the area cal fire weather conditions to continue

ry 4 hurricane is headed towards ; major storm surge, flooding aging winds anticipated to begin v

ad severe storms expected, outbreak probable with longy widespread and particularly torms Criteria for the color codes in this briefing is to the left, please provide any feedback to

sr-srh.roc@noaa.gov



### **National Weather Service**

Southern Region Headquarters Regional Operations Center Fort Worth, TX





# ters

Facebook: NWSSouthern

Twitter: NWSSouthern