



## Prepared by Mark Wiley

# FEMA Region 6 Weather Threat Briefing

Friday, August 16, 2024

**Disclaimer:** The purpose of this briefing is to provide a <u>Regional</u> weather threat assessment and is meant as a general overview. County/Parish decision makers should consult their local NWS forecast offices for the latest detailed, local weather information.

To find your local NWS forecast office, go to <u>www.weather.gov/srh</u>.





## Summary of the Upcoming Week

- Excessive heat across OK,TX,AR and LA through Sunday and mainly over TX, S LA,
   SW OK, NM Monday and Tuesday.
- Marginal wildfire threat across NW TX through Saturday. Elevated threat for NW TX,
   SW OK Sunday into next week as temperatures rise.
- A few strong to severe storms across N OK, NW AR today; NE OK, AR Saturday and S AR, NE LA on Sunday.
- Hurricane Ernesto will stay in the Atlantic with no impacts to FEMA 6.



## FEMA Region 6 Threat Matrix

**Next 5 Days** 

	Friday, Aug 16	Saturday, Aug 17	Sunday, Aug 18	Monday, Aug 19	Tuesday, Aug 20
Severe Storms	N OK, NW AR	NE OK,AR	S AR, NE LA		
Heavy Rain / Flash Flooding					
Fire Weather	NWTX	NWTX	SW OK, NWTX	SW OK, NWTX	SW OK, NWTX
Wind					
Heat	Most of FEMA 6	Most of FEMA 6	Most of FEMA 6	TX, S LA, SW OK, NM	TX, S LA, SW OK, NM
Tropical					
River Flooding					
*Threat levels are based on FEMA Region 6 criteria. State or local threat level criteria may differ.* For more details on the colors in the threat matrix refer to the last slide in this briefing.					

Risk Levels Little to None Minor Moderate Major Extreme

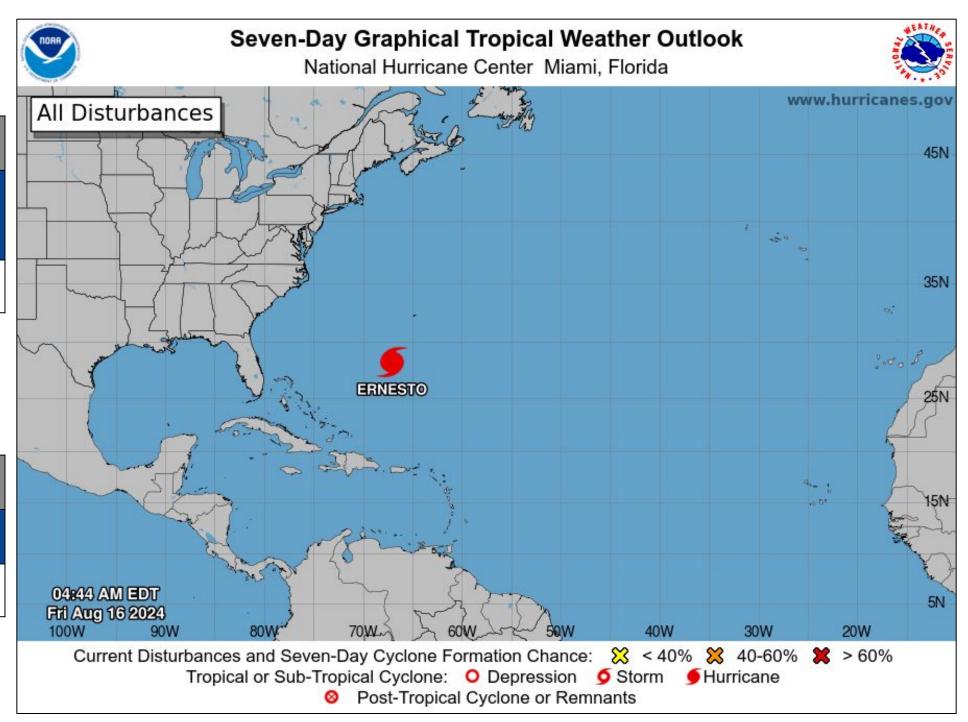




## Tropical Weather Outlook – Atlantic/Gulf

Areas of Possible Development				
Area Chance of Development		Potential Impacts to FEMA 6		

Active Tropical Cyclones		
Storm	Potential Impacts to FEMA 6	
Ernesto	None.	



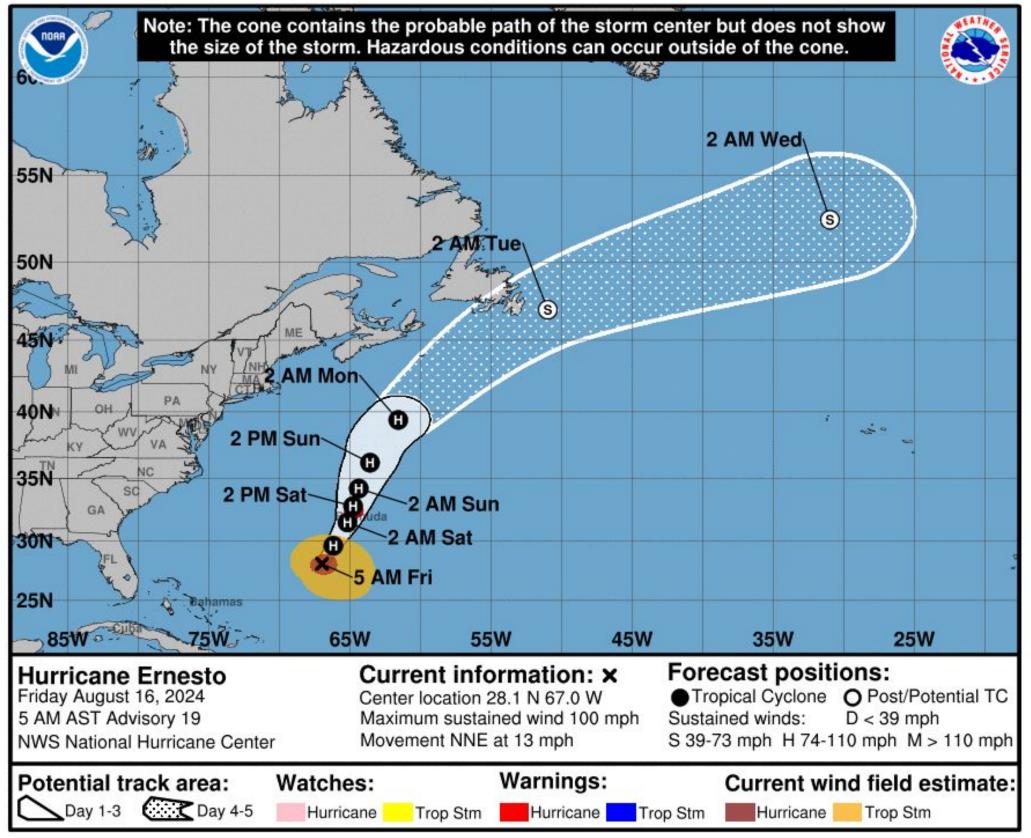
See <a href="http://www.hurricanes.gov">http://www.hurricanes.gov</a> for the latest on the tropics or any active storms





#### Ernesto

#### See <a href="http://www.hurricanes.gov">http://www.hurricanes.gov</a> for the latest on the tropics or any active storms

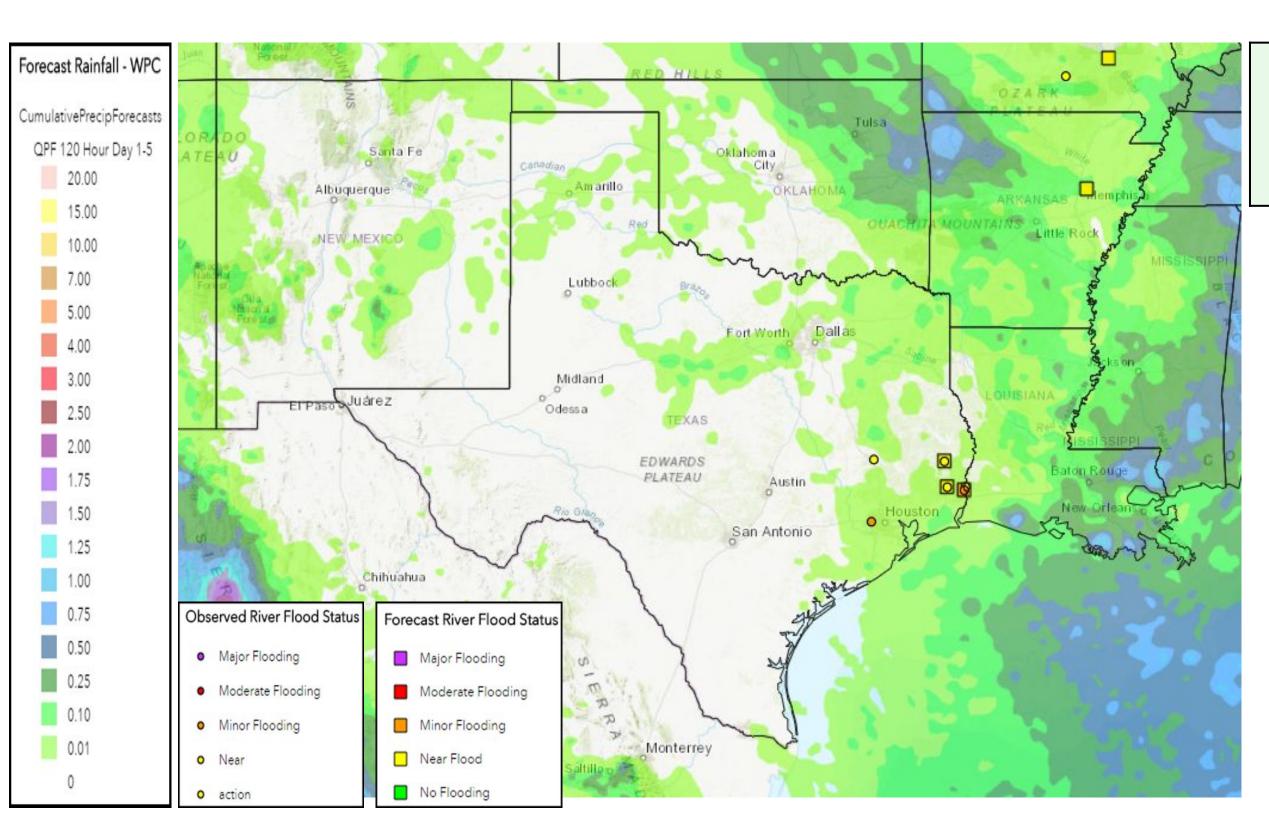


No impacts to FEMA Region 6.



#### 5-Day Precipitation Forecast & River Flood Status

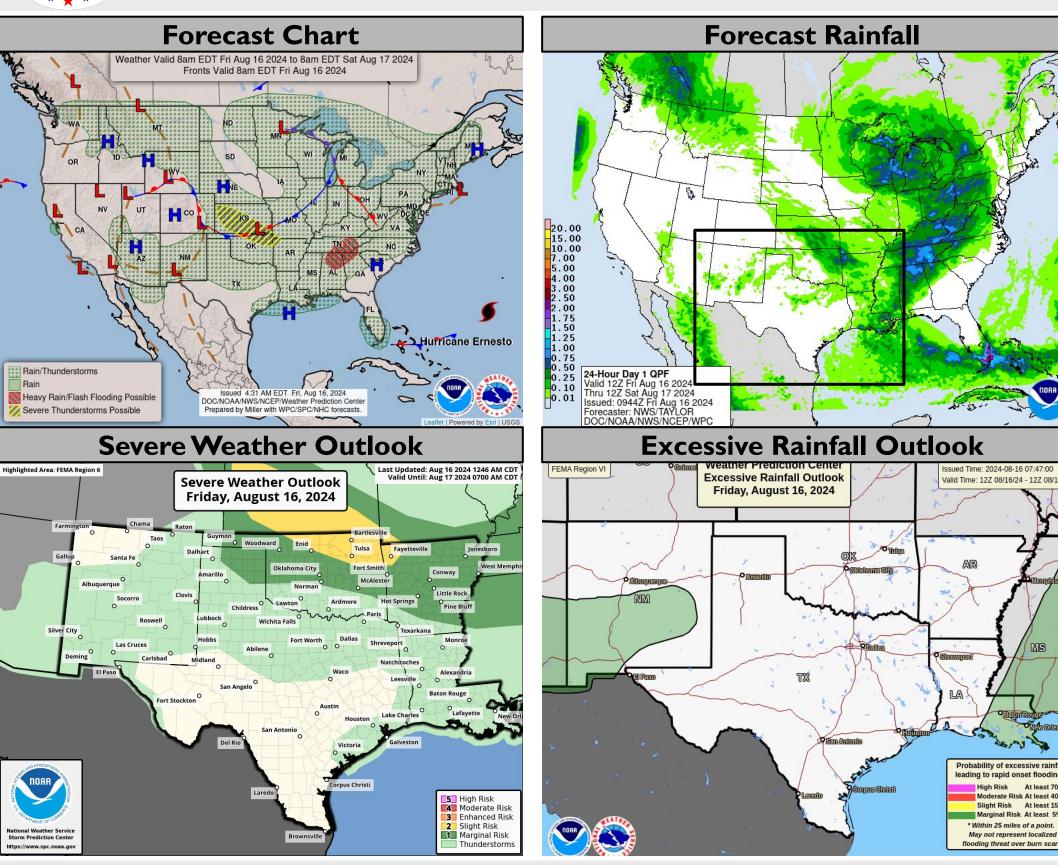
Note: Even though the image displays 5 days of forecasted rainfall, river forecasts only include 1-2 days of rainfall



Minor river flooding for Sabine River at Deweyville. No significant impacts.



## Today's Weather



Excessive heat across Most of FEMA 6.

Slight risk for severe storms over N OK, NW AR; damaging winds/hail main threats

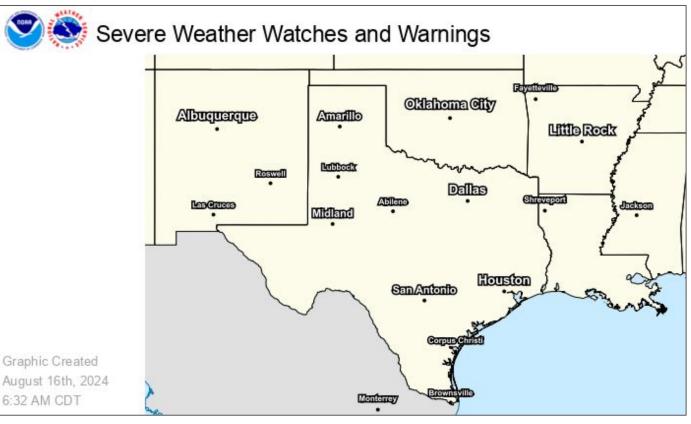
Wildfire threat over NWTX



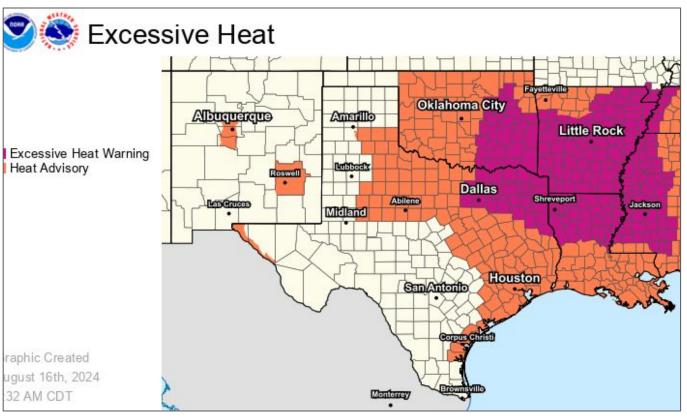
## Watches, Warnings, and Advisories

#### Wind, Severe, Heat, and Flood Hazards





Heat advisories and excessive heat warnings over OK, N/Ctrl/ETX, AR, LA.

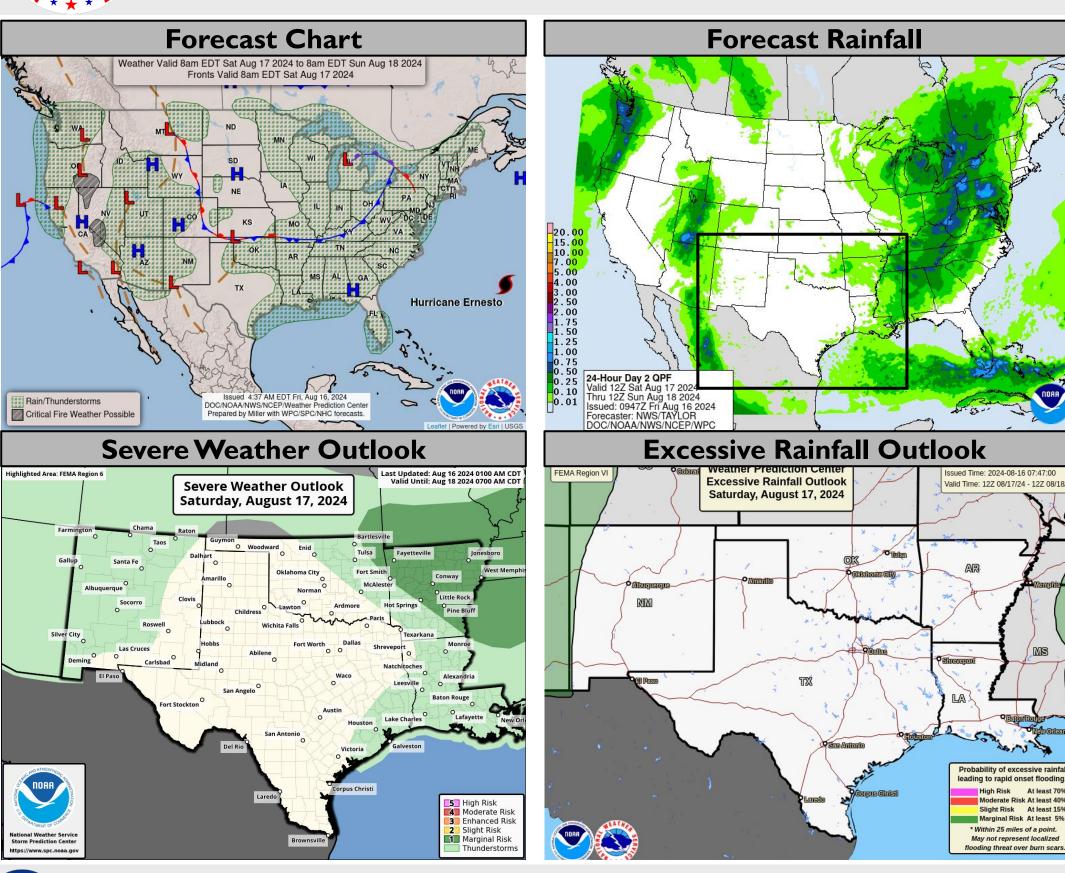








#### Tomorrow's Weather



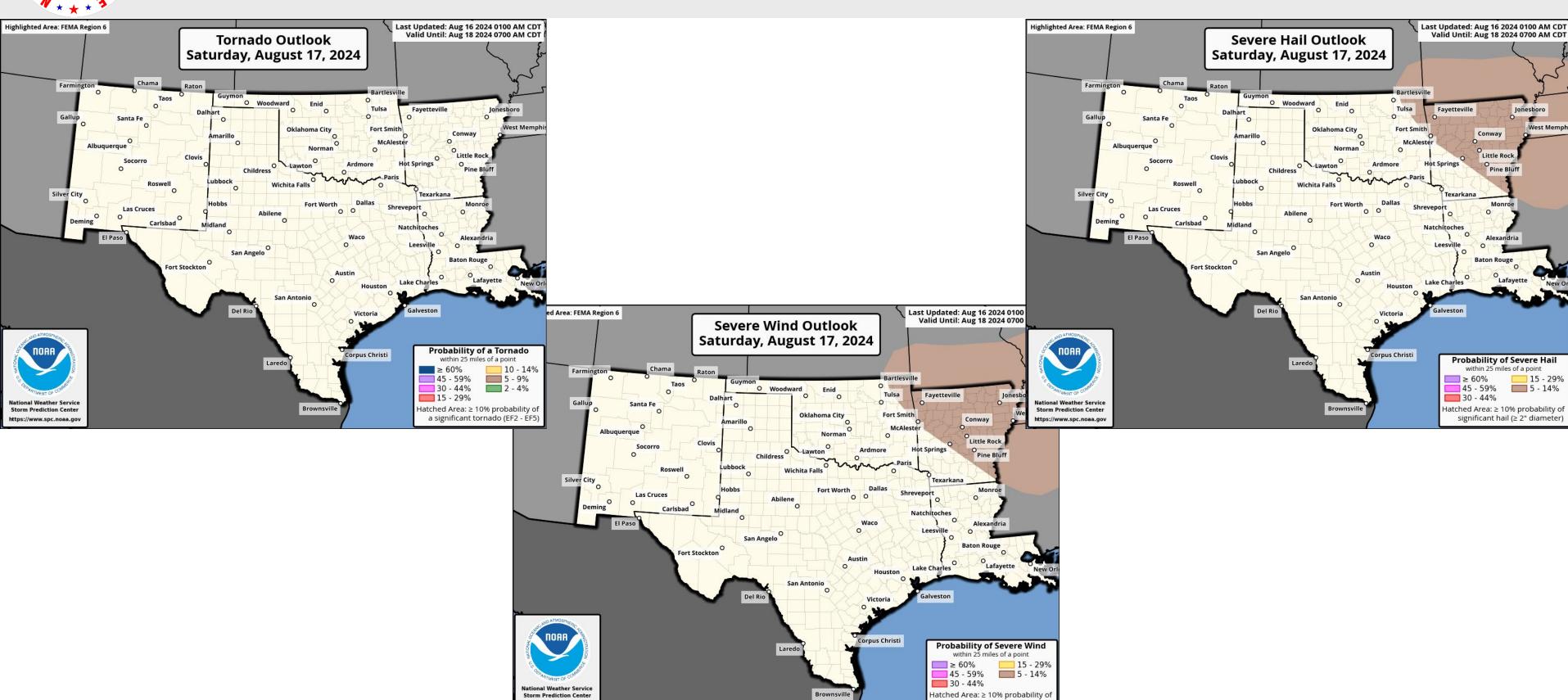
Excessive heat across Most of FEMA 6.

Wildfire threat over NWTX

Marginal risk of severe storms over NE OK,AR



#### Tomorrow's Tornado & Severe Wind / Hail Probabilities

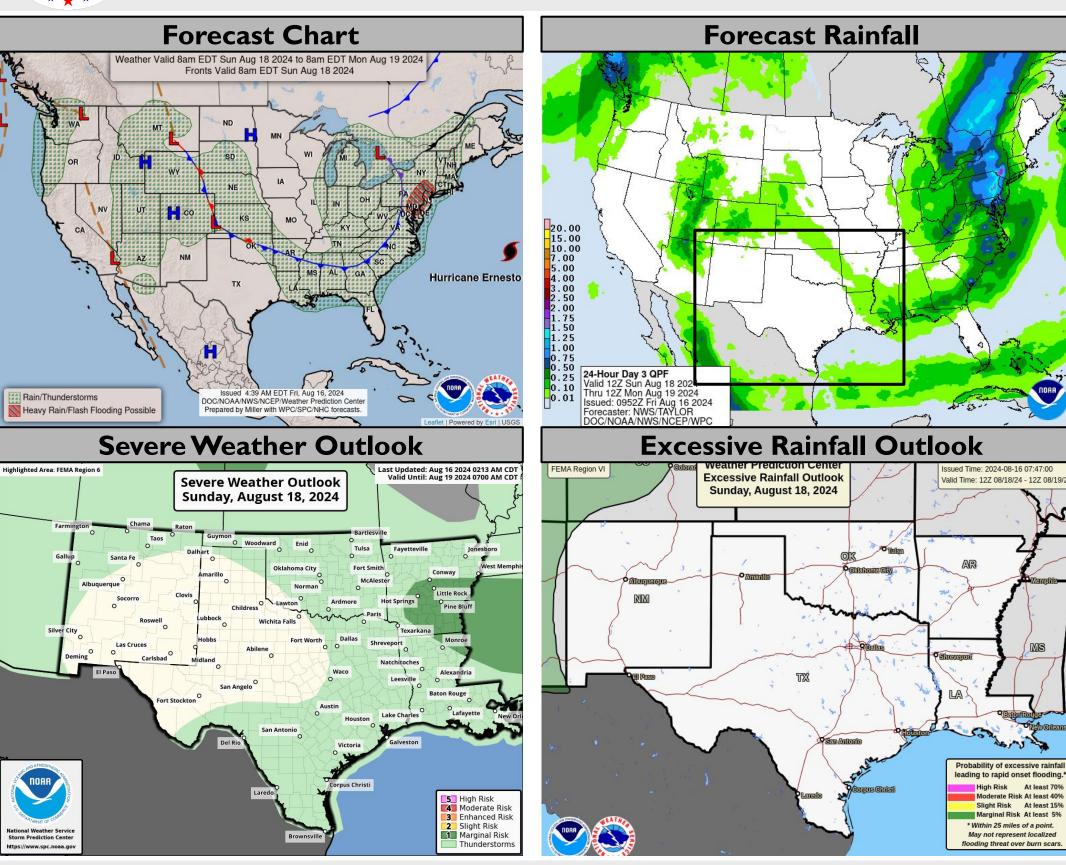


significant wind gusts (≥ 74 mph)





## Sunday's Weather



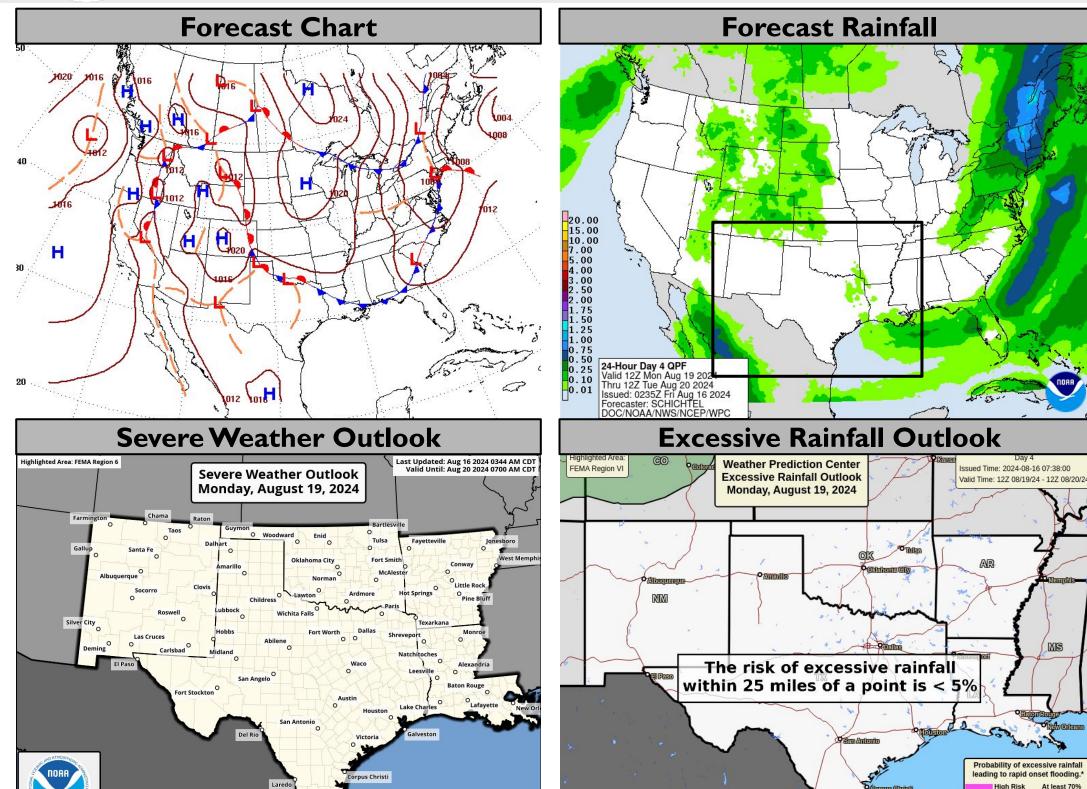
Excessive heat across Most of FEMA 6.

Elevated wildfire threat over SW OK, NW TX.

Marginal risk of severe storms over SAR, NE LA



## Monday's Weather



bability of Severe Weathe

≥ 30%

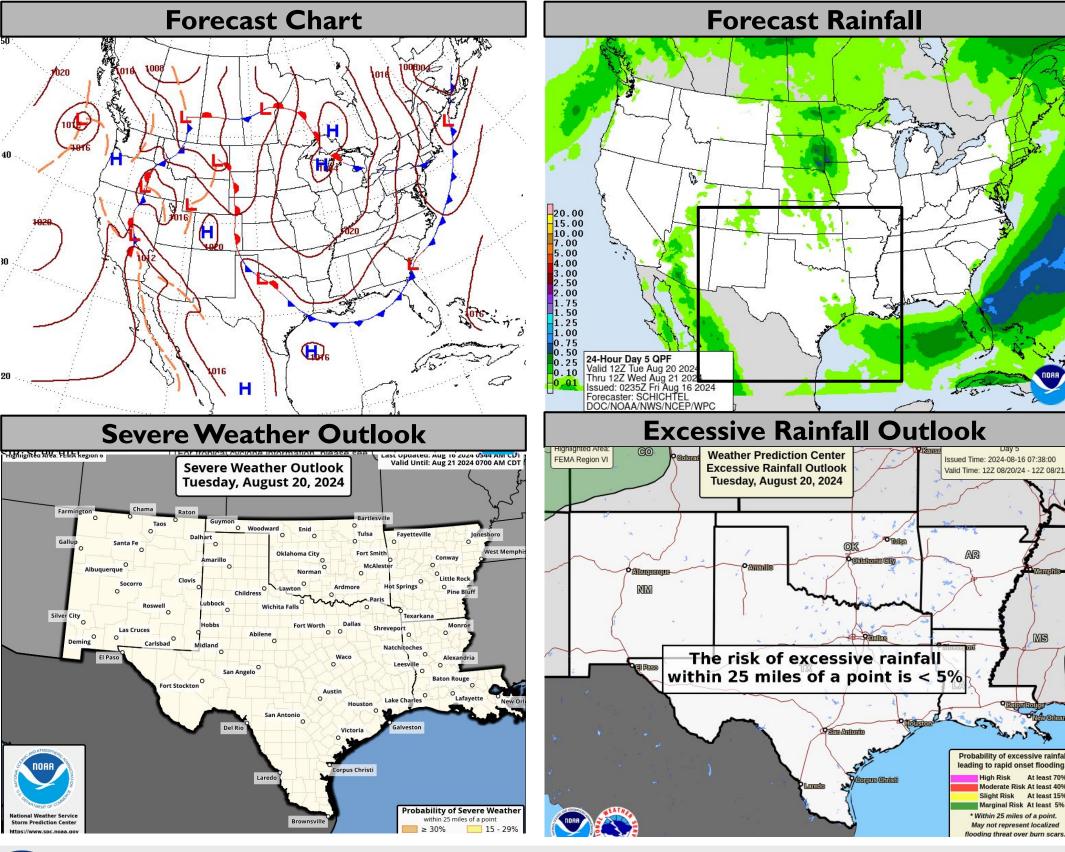
Within 25 miles of a point.

Excessive heat across TX, S LA, SW OK, NM

Elevated wildfire threat over SW OK, NW TX.



## Tuesday's Weather

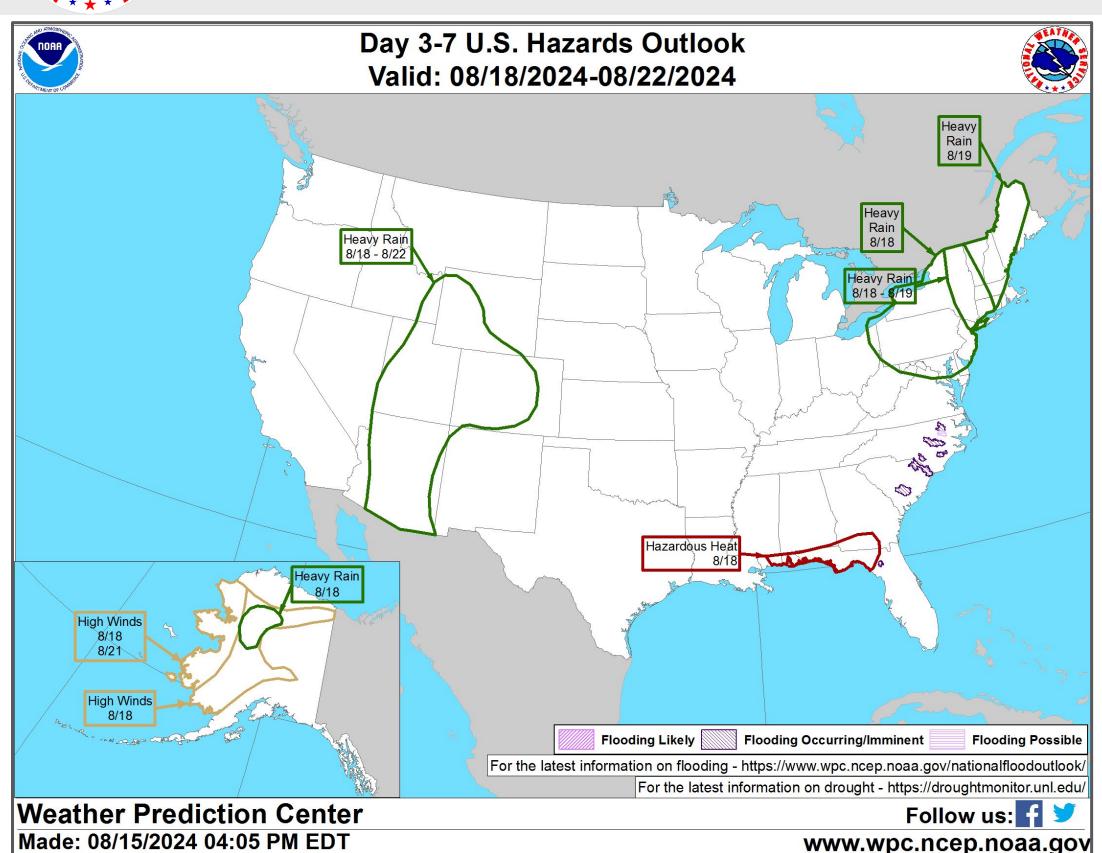


Excessive heat across TX, S LA, SW OK, NM

Elevated wildfire threat over SW OK, NW TX.



## "Day 3-7" Hazards Outlook



NOTE: These outlooks are issued in the afternoon and only issued on weekdays. Because of that and the fact that these slides are issued in the mornings:

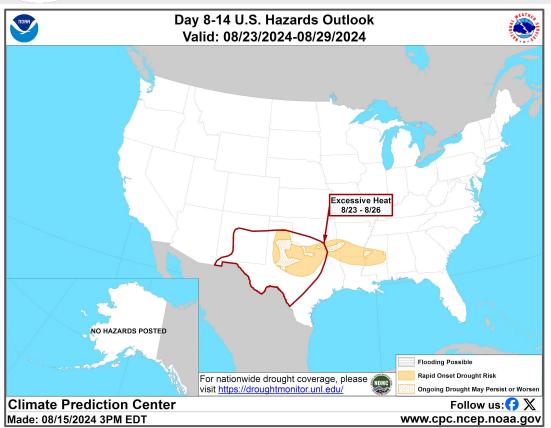
- 1. The "day 3-7" will really be days 2-6
- 2. This slide will be hidden on Mondays and Sundays so the data/information is not too old

For additional information on this outlook go to <a href="https://origin.wpc.ncep.noaa.gov/threats/threats.php">https://origin.wpc.ncep.noaa.gov/threats/threats.php</a>





### "Day 8-14" Hazards Outlook

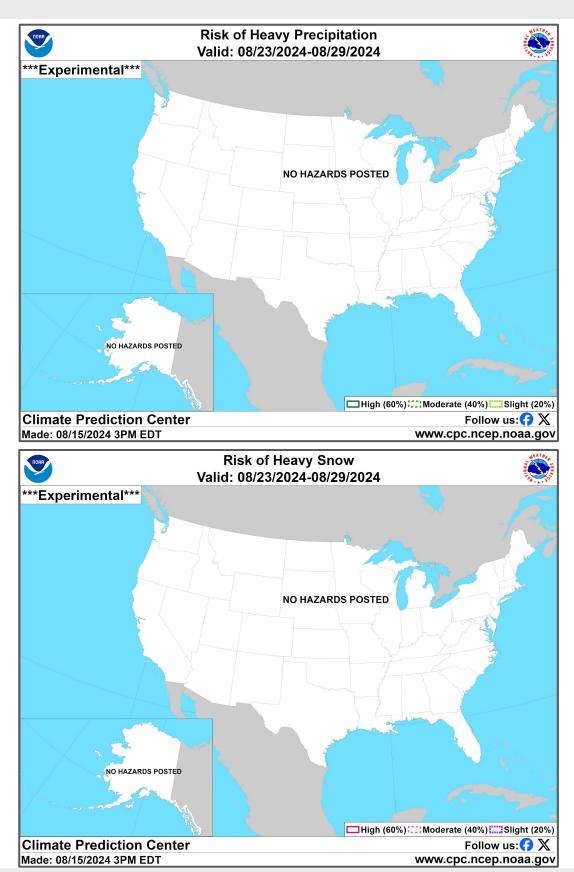


NOTE: These outlooks are issued in the afternoon and only issued on weekdays. Because of that and the fact that these slides are issued in the mornings:

- I. The "day 8-14" will really be days 7-13
- 2. This slide will be hidden on Mondays and Sundays so the data/information is not too old

For additional information on this outlook go to <a href="https://www.cpc.ncep.noaa.gov/products/predictio">https://www.cpc.ncep.noaa.gov/products/predictio</a> <a href="mailto:ns/threats/threat.php">ns/threats/threat.php</a>



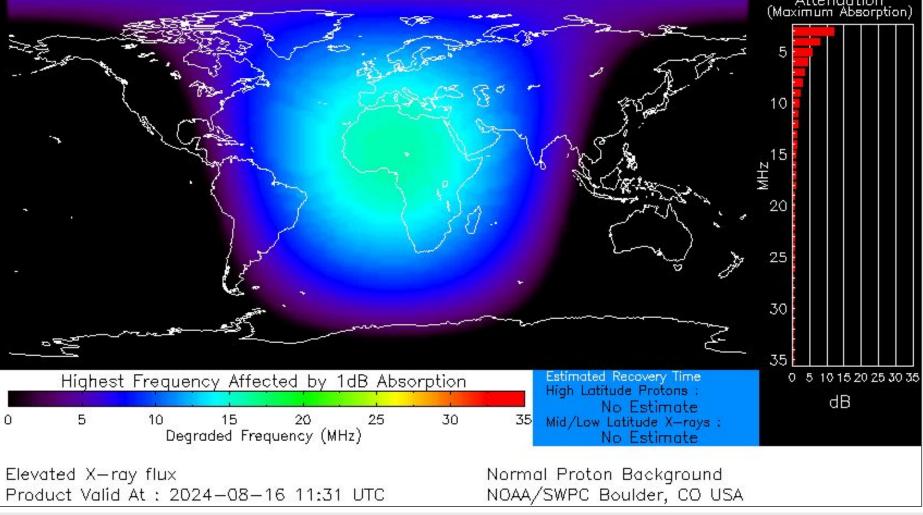







## Space Weather 3-Day Forecast

	Friday, Aug 16	Saturday, Aug 17	Sunday, Aug 18
Geomagnetic Storms	Unsettled (Max Kp = 3)	Minor Storm (G1) (Max Kp = 5)	Active (Max Kp = 4)
Solar Radiation Storm (S1-S5)	15%	15%	15%
Radio Blackout (R1-R2)	75%	75%	75%
Radio Blackout (R3-R5)	25%	25%	25%



**Space Weather Storm Scales** 

**Latest 3-Day Space Weather Forecast** 





Weather "Threat" Matrix for FEMA Region VI				
Color	Definition	Criteria	Example(s)	
Green	Little to None Safety: Rarely a Direct Threat to Life and Property Impact Potential: Typically Results in Little Inconvenience to Daily Routines	Severe: Marginal Risk from SPC Flooding: Minor flooding expected over localized areas Tropical: None Fire Weather: No Watches/Warnings, fuel moisture above 10% or green up active	Thunderstorms expected over LA this afternoon; a few may produce winds to knock down a few trees  Something that happens almost every day in a particular season such as seabreeze storms in coastal TX	
Yellow	Minor Safety: Rarely a Direct Threat to Life and Property Impact Potential: Typically Results in Some Inconvenience to Daily Life	Severe: Slight Risk from SPC Flooding: Nuisance flooded expected for a widespread area, or Minor flooding expected over isolated areas Tropical: A weak tropical wave expected to move towards or near any coastline Fire Weather: Red Flag Watches/Warnings and/or SPC outlines enhanced or critical fire outlook	<ul> <li>2-3 inches of rainfall expected over central AR today and tonight; some mino (brief) street flooding possible</li> <li>Scattered severe storms possible, one or two tornadoes expected, along with reports of strong winds/wind damage and ~1" hail</li> </ul>	
Orange	Moderate Safety: Often Threatening to Life and Property, Some Damage Unavoidable Impact Potential: Typically Results in Minor Disruption to Daily Life	Severe: Enhanced Risk from SPC Flooding: Minor flooding expected over a widespread area (including urban locations), or Moderate flooding expected over isolated areas Tropical: A Tropical Storm expected to move towards or near any coastline Fire: Critical fire outlook for more than 2 consecutive days, Warnings for 2 or more consecutive days, D3-D4 drought conditions	<ul> <li>A snow/sleet mix is expected to move through or near the DFW area tomorrow morning; travel impacts likely</li> <li>Numerous severe storms possible, a few tornadoes possible along with several reports of wind damage along with damaging hail</li> <li>Some large fires reported, burn bans advertised, critical conditions expected</li> </ul>	
Red	Major Safety: Extensive Property Damage Likely, Life Saving Actions Also will be Needed Impact Potential: Will likely result in Large Disruption to Daily Life	Severe: Moderate Risk from SPC Flooding: Moderate flooding expected over a widespread area (including urban locations) Tropical: A Hurricane expected to move towards or near any coastline Fire: Large areas of critical conditions for 2 or more days, Warnings for 3 or more days, Severe to extreme drought	<ul> <li>A Category 1 hurricane will be moving towards the NW Gulf in the next few days</li> <li>Widespread severe storms likely, strong tornadoes, widespread wind damage, and destructive hail</li> <li>Large fires ongoing throughout the area with critical fire weather conditions expected to continue</li> </ul>	
Purple	Extreme Safety: Property Damage Unavoidable, Immediate Action to Save Life will be Needed Impact Potential: Typically Results in Long-Lived Widespread Major Disruption to Daily Life	Severe: High Risk from SPC Flooding: Major flooding expected over a widespread area (including urban locations) Tropical: A Major Hurricane (Cat3 or greater) expected to move towards or near any coastline Fire: Large area of critical conditions for 2 or more days, Warnings for 3 or more days, Long term (months) of severe to extreme drought	<ul> <li>A Category 4 hurricane is headed towards the SE LA; major storm surge, flooding and damaging winds anticipated to begin tomorrow</li> <li>Widespread severe storms expected, tornado outbreak probable with long- lived, very widespread and particularly intense storms</li> </ul>	

Criteria for the color codes in this briefing is to the left, please provide any feedback to

sr-srh.roc@noaa.gov



#### **National Weather Service**

Southern Region Headquarters Regional Operations Center Fort Worth, TX



Phone: (682) 703-3747



Facebook: NWSSouthern



E-mail: sr-srh.roc@noaa.gov



**Twitter:** NWSSouthern



Web: www.weather.gov/srh