



Prepared by Melissa Huffman

FEMA Region 6 Weather Threat Briefing

Monday, August 26, 2024

Disclaimer: The purpose of this briefing is to provide a <u>Regional</u> weather threat assessment and is meant as a general overview. County/Parish decision makers should consult their local NWS forecast offices for the latest detailed, local weather information.

To find your local NWS forecast office, go to <u>www.weather.gov/srh</u>.





Summary of the Upcoming Week

- Daily threat for excessive rainfall over NM burns scars through next week.
- Elevated heat conditions over E LA, E AR Wed/Thu.
- Elevated risk for wildfires across W OK, NW TX today with gradually improving conditions through mid-week.
- No tropical impacts to FEMA 6 expected for the next 7 days.





FEMA Region 6 Threat Matrix

Next 5 Days

	Monday, Aug 26	Tuesday, Aug 27	Wednesday, Aug 28	Thursday, Aug 29	Friday, Aug 30
Severe Storms					
Heavy Rain / Flash Flooding	NM	NM	WNM	NM	NM
Fire Weather	W OK, NWTX	W OK, NWTX	W OK, NWTX		
Wind					
Heat			E LA, E AR	E LA, E AR	
Tropical					
River Flooding					
Threat levels are based on FEMA Region 6 criteria. State or local threat level criteria may differ. For more details on the colors in the threat matrix refer to the last slide in this briefing.					

Risk Levels Little to None Minor Moderate Major Extreme

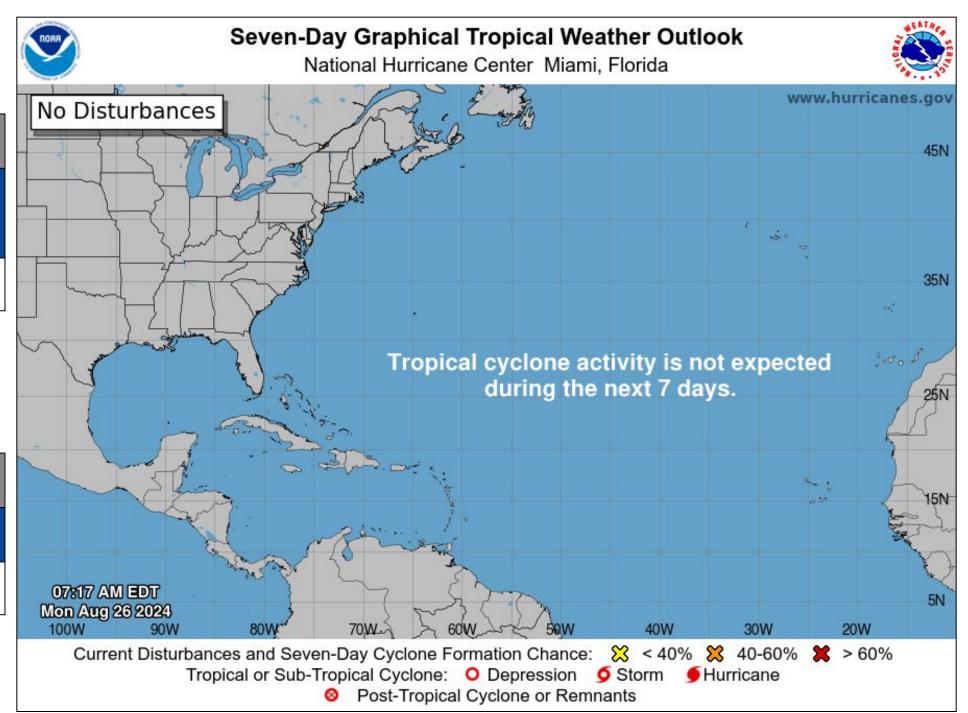




Tropical Weather Outlook – Atlantic/Gulf

Areas of Possible Development				
Area Chance of Development		Potential Impacts to FEMA 6		

Active Tropical Cyclones		
Storm	Storm Potential Impacts to FEMA 6	



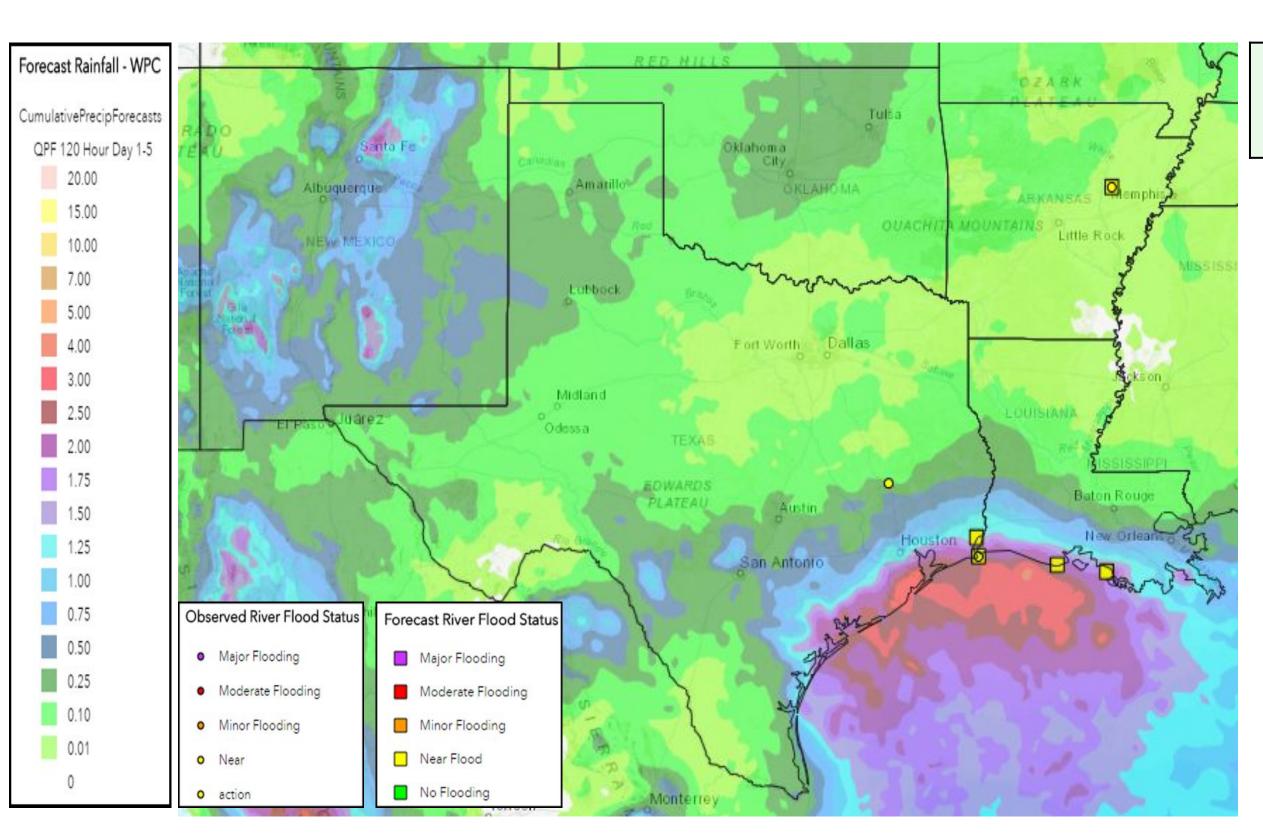
See http://www.hurricanes.gov for the latest on the tropics or any active storms





5-Day Precipitation Forecast & River Flood Status

Note: Even though the image displays 5 days of forecasted rainfall, river forecasts only include 1-2 days of rainfall

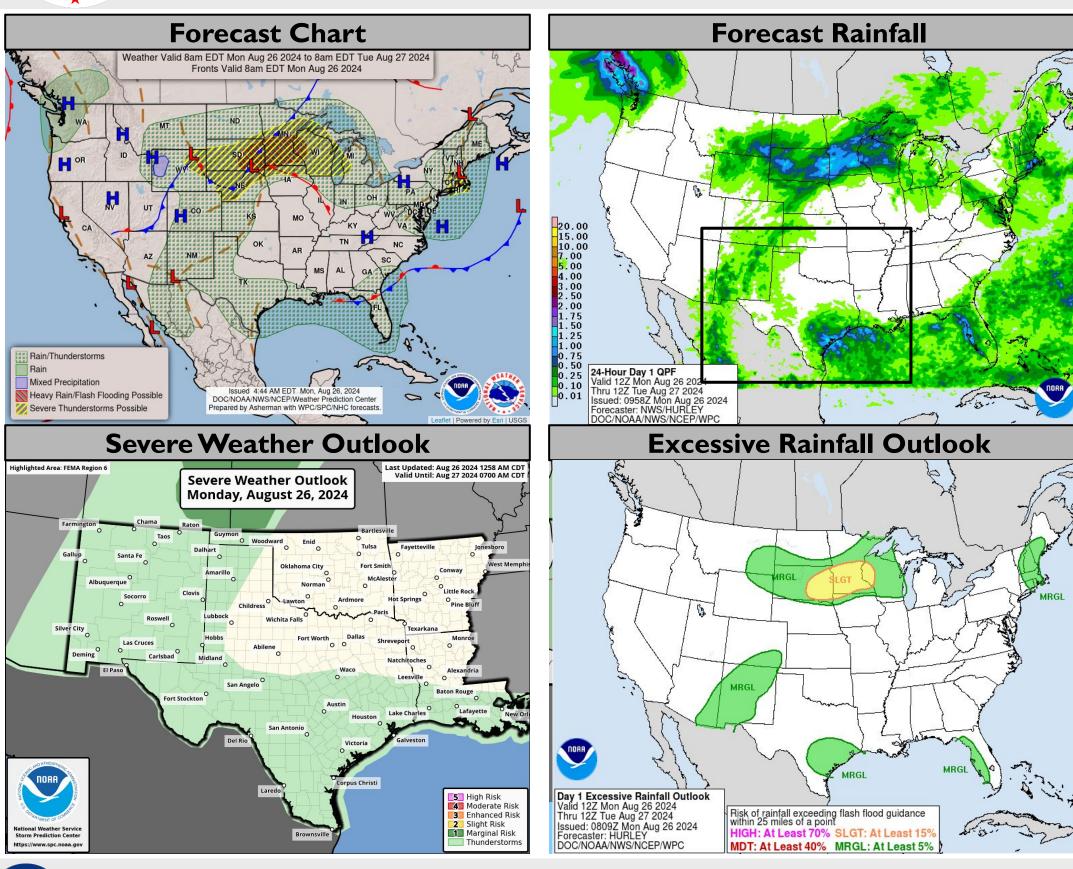


No significant river flooding is forecast.





Today's Weather



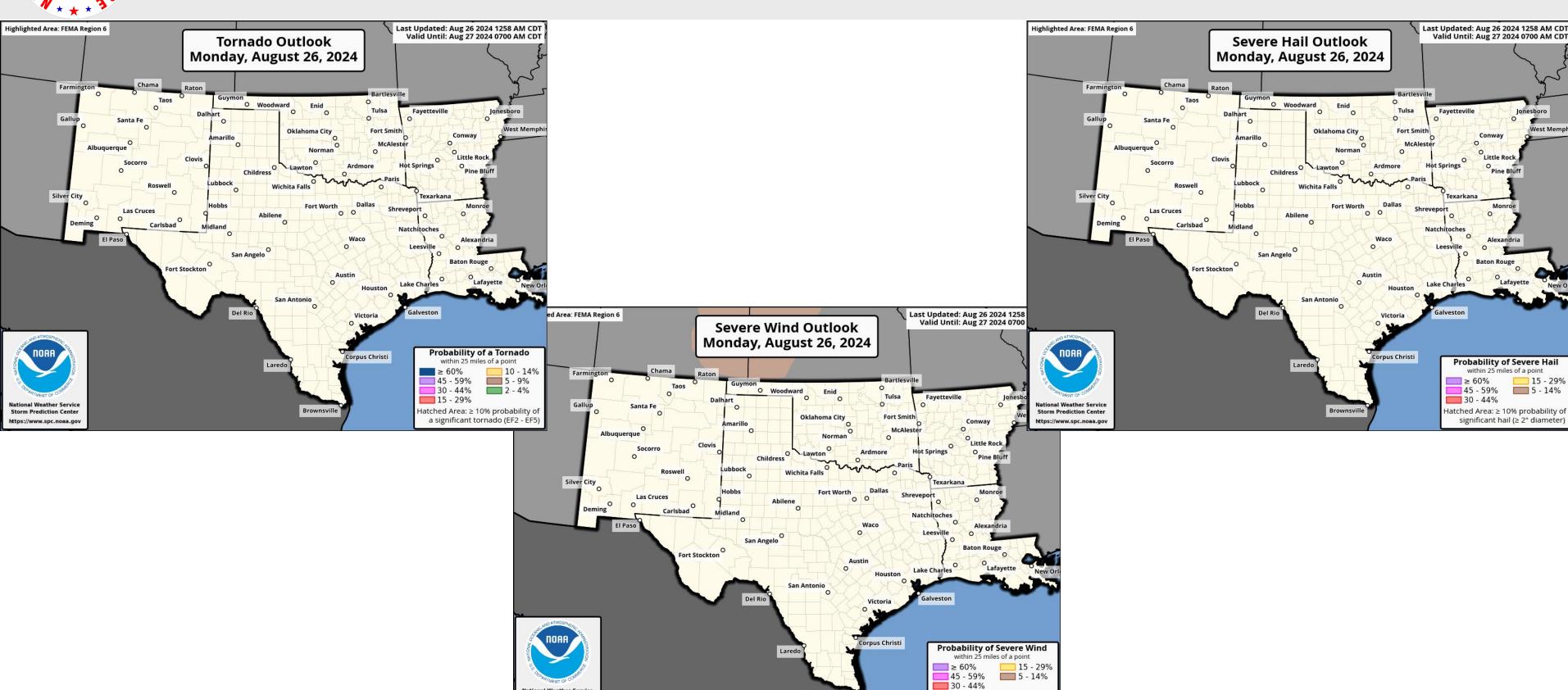
Marginal risk of excessive rainfall across NM.

Marginal wildfire threat over WW OK, NW TX.



Today's Tornado & Severe Wind / Hail Probabilities

August 26, 2024



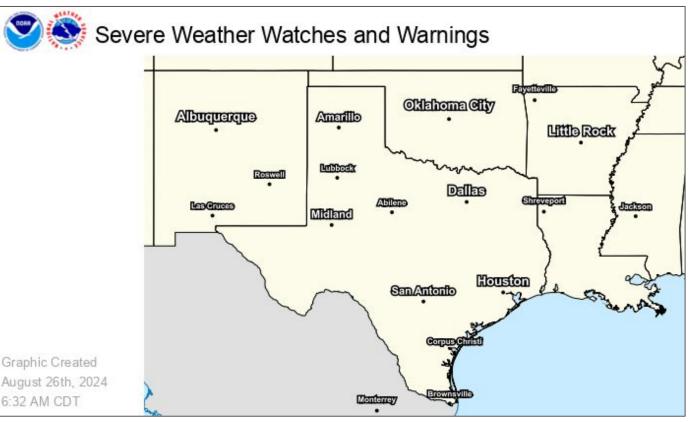
Hatched Area: ≥ 10% probability o



Watches, Warnings, and Advisories

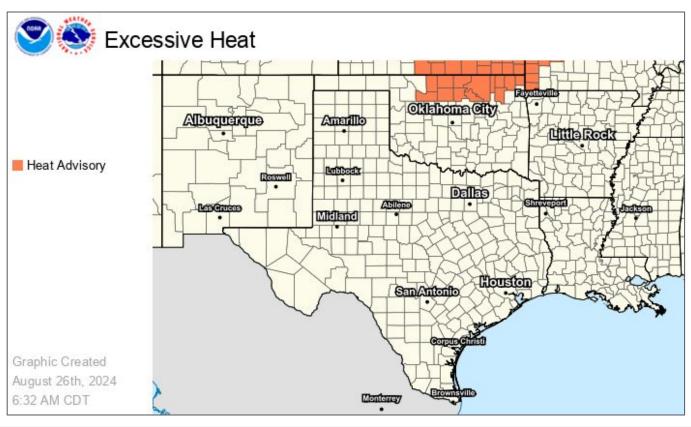
Wind, Severe, Heat, and Flood Hazards





Heat advisories over N OK.

Flood watch through this evening over N NM.

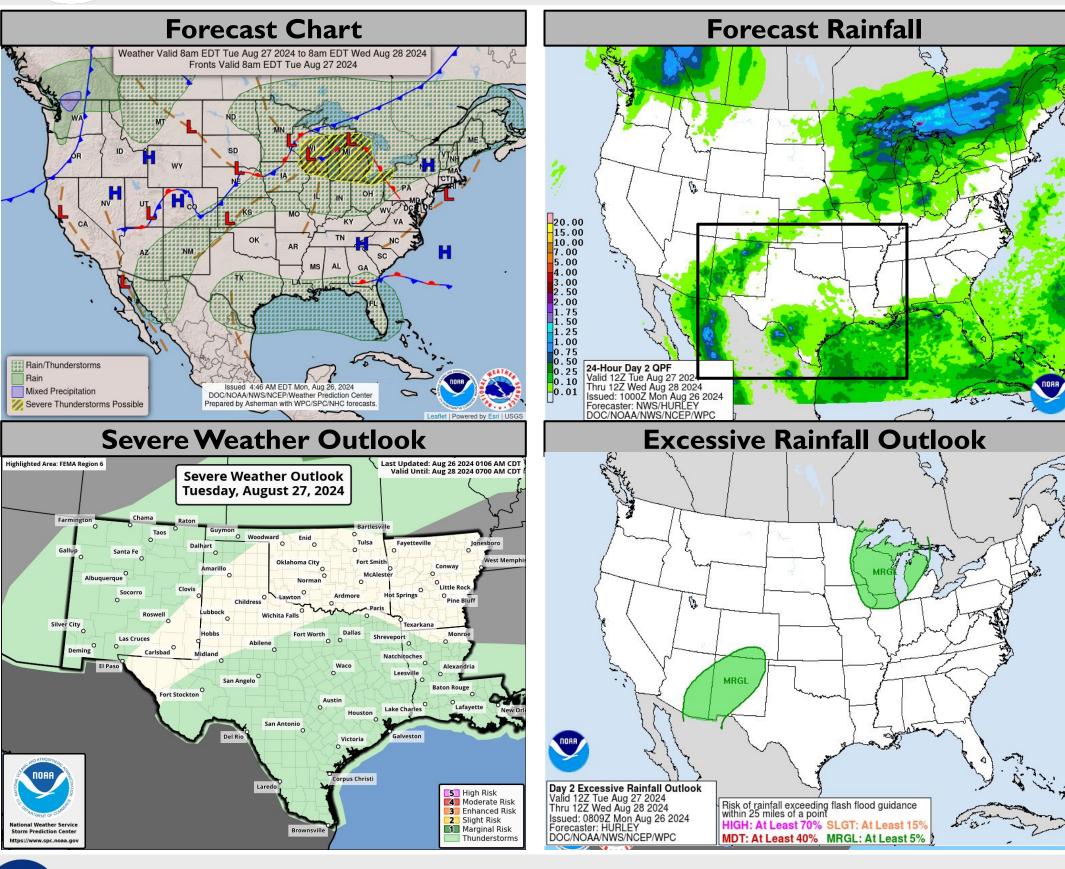








Tomorrow's Weather

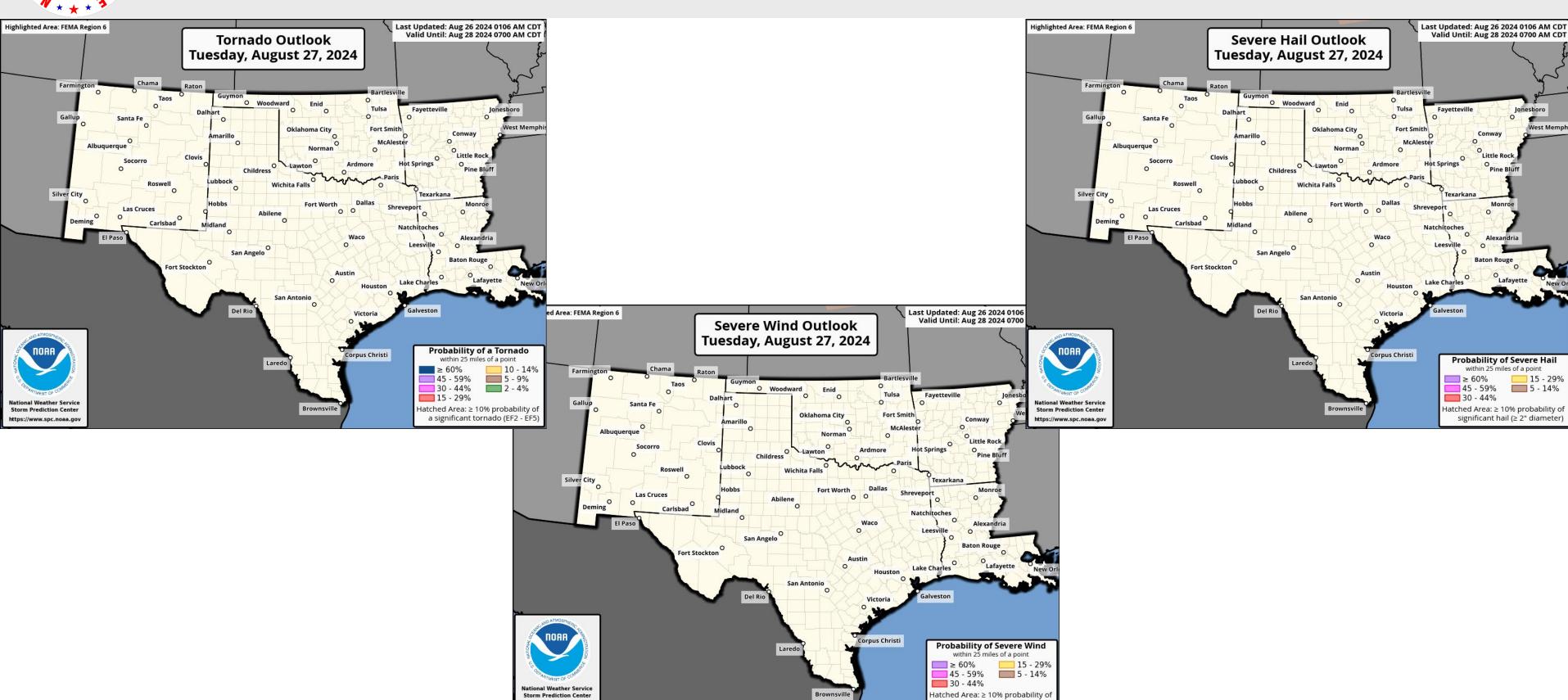


Marginal risk of excessive rainfall across NM.

Marginal wildfire threat over WOK, NWTX.



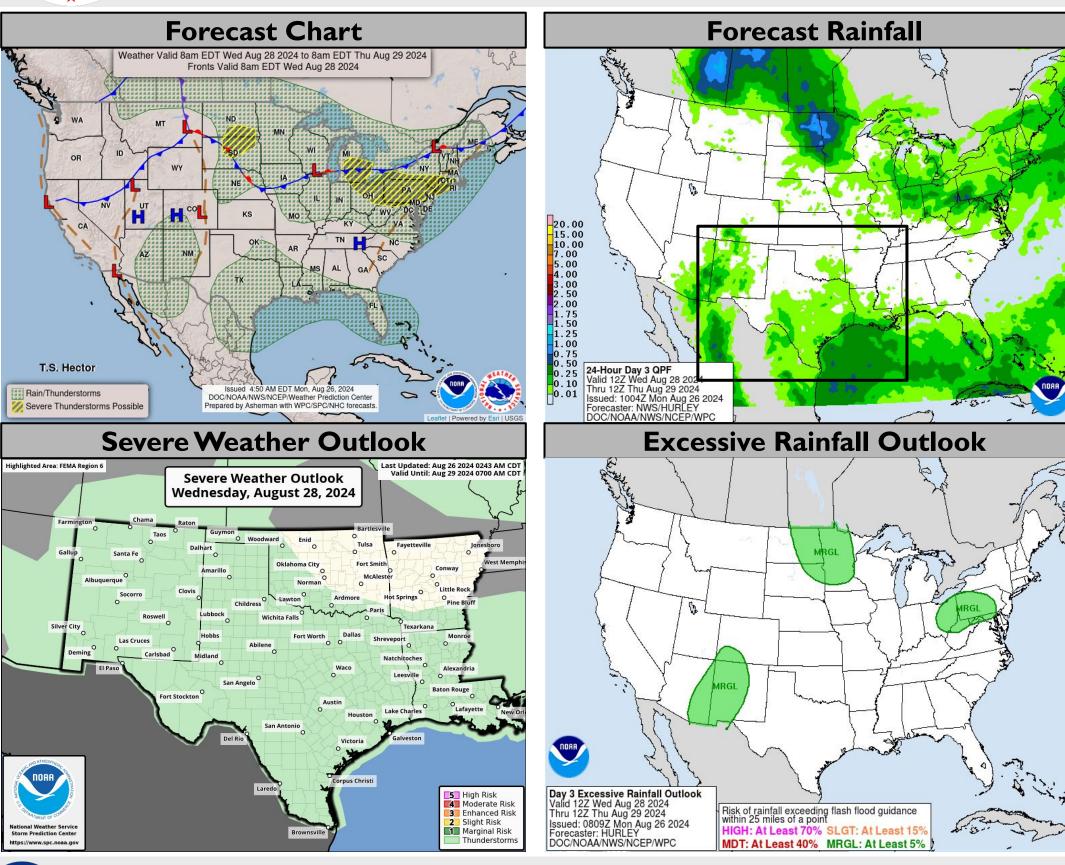
Tomorrow's Tornado & Severe Wind / Hail Probabilities



significant wind gusts (≥ 74 mph)



Wednesday's Weather



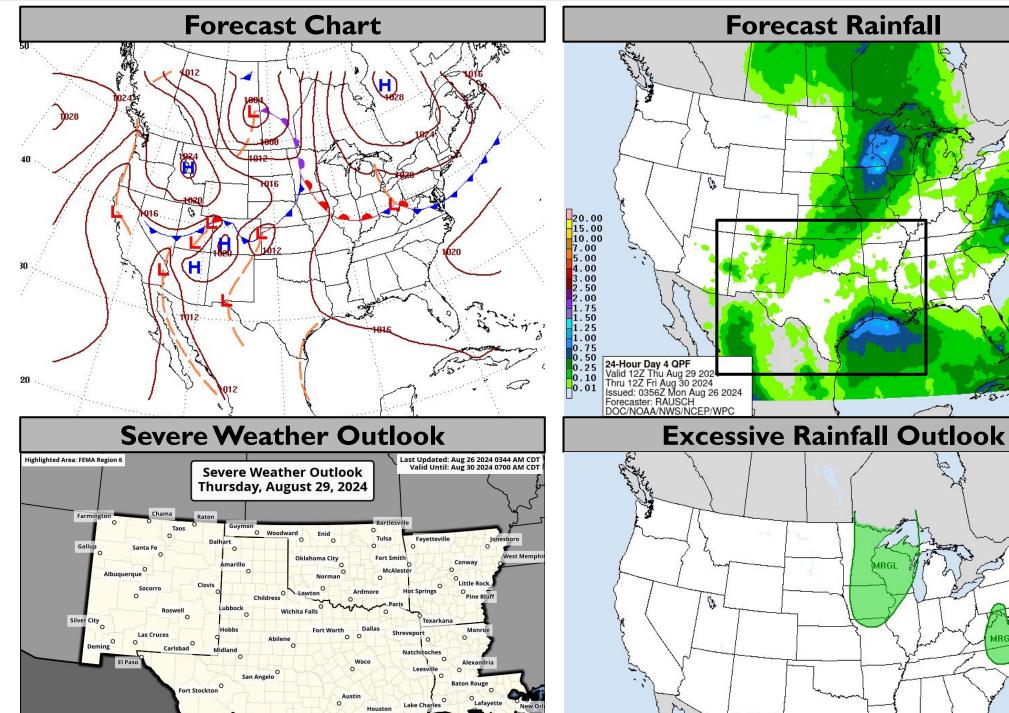
Excessive heat across EAR, ELA

Marginal risk of excessive rainfall across W NM.

Marginal wildfire threat over WOK, NWTX.



Thursday's Weather



bability of Severe Weathe

Day 4 Excessive Rainfall Outlook Valid 12Z Thu Aug 29 2024 Thru 12Z Fri Aug 30 2024

MDT: At Least 40% MRGL: At Least 5%

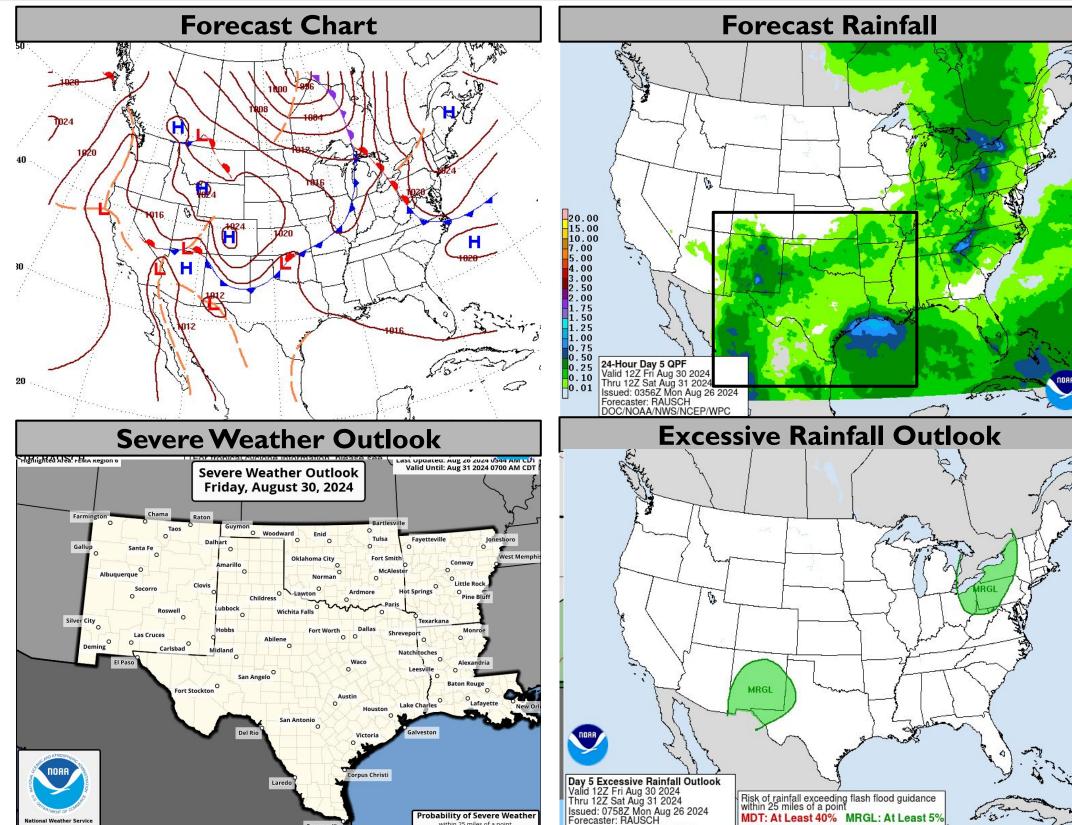
Excessive heat across EAR, ELA

Locally heavy rainfall across burn scars may produce flash flooding in NM.

Marginal wildfire threat over SW OK, NW TX.



Friday's Weather



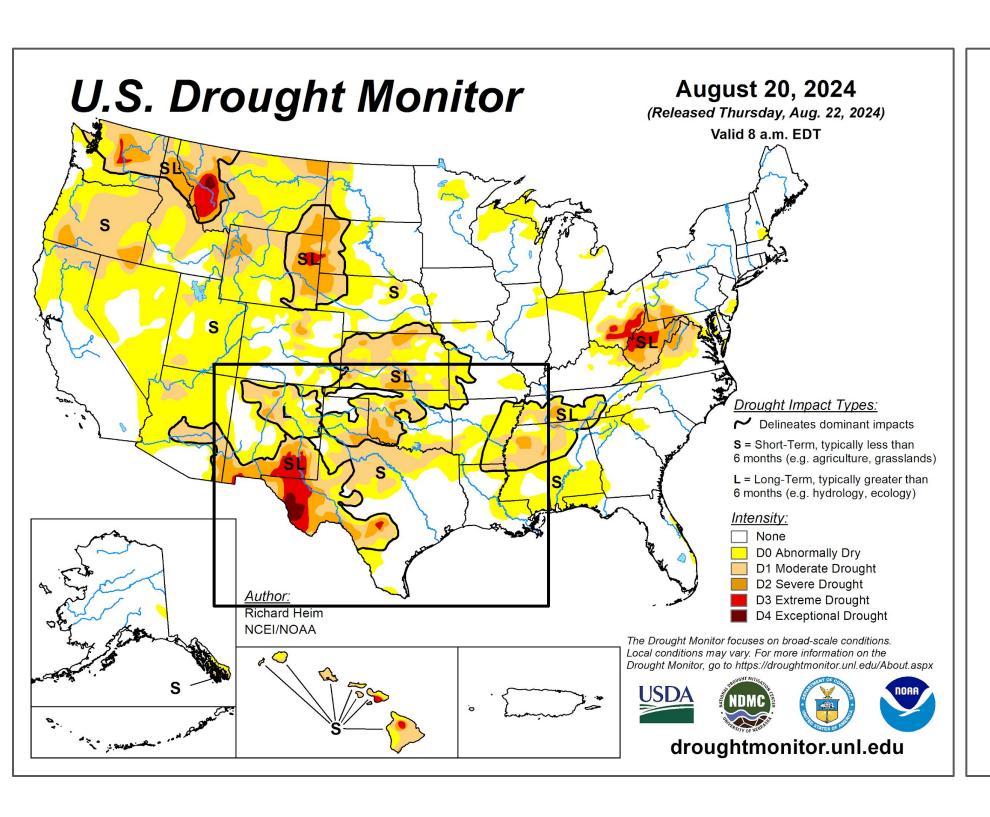
bability of Severe Weathe

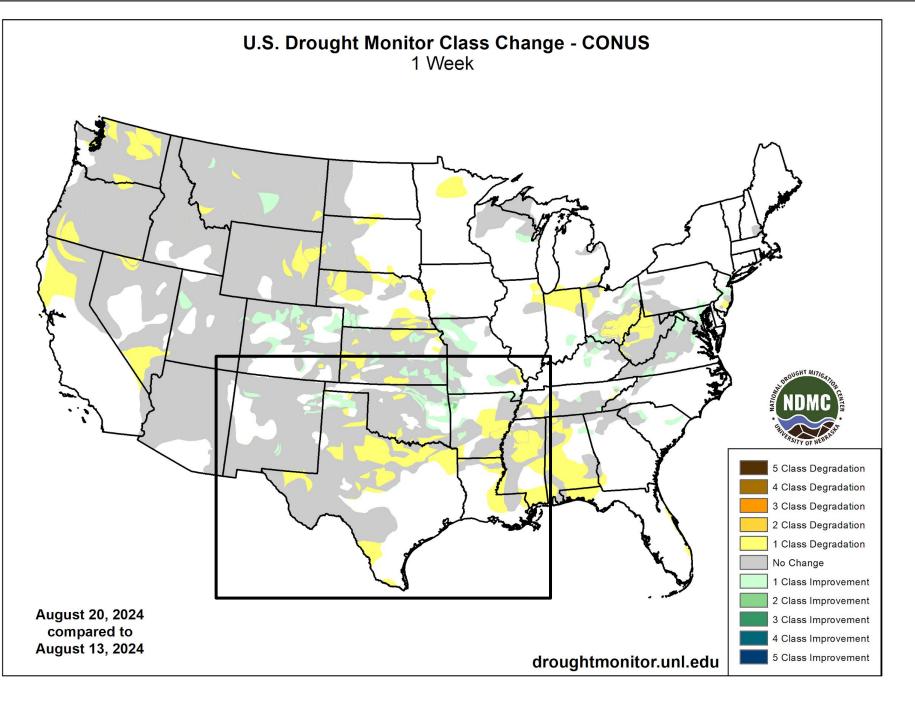
Marginal risk of excessive rainfall across NM.

Marginal risk of excessive rainfall across WTX.



Drought Monitor



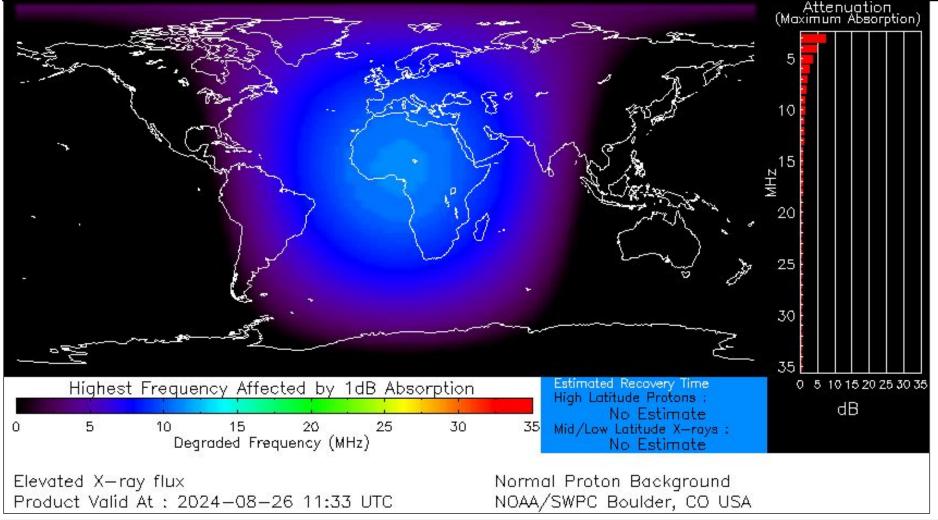







Space Weather 3-Day Forecast

	Monday, Aug 26	Tuesday, Aug 27	Wednesday, Aug 28
Geomagnetic Storms	Quiet (Max Kp = 2)	Active (Max Kp = 4)	Quiet (Max Kp = 2)
Solar Radiation Storm (S1-S5)	10%	10%	10%
Radio Blackout (R1-R2)	70%	70%	70%
Radio Blackout (R3-R5)	20%	20%	20%



Space Weather Storm Scales

Latest 3-Day Space Weather Forecast





Weather "Threat" Matrix for FEMA Region VI					
Color	Definition	Criteria	Example(s)		
Green	Little to None Safety: Rarely a Direct Threat to Life and Property Impact Potential: Typically Results in Little Inconvenience to Daily Routines	Severe: Marginal Risk from SPC Flooding: Minor flooding expected over localized areas Tropical: None Fire Weather: No Watches/Warnings, fuel moisture above 10% or green up active	Thunderstorms expected over LA this afternoon; a few may produce winds to knock down a few trees Something that happens almost every day in a particular season such as seabreeze storms in coastal TX		
Yellow	Minor Safety: Rarely a Direct Threat to Life and Property Impact Potential: Typically Results in Some Inconvenience to Daily Life	Severe: Slight Risk from SPC Flooding: Nuisance flooded expected for a widespread area, or Minor flooding expected over isolated areas Tropical: A weak tropical wave expected to move towards or near any coastline Fire Weather: Red Flag Watches/Warnings and/or SPC outlines enhanced or critical fire outlook	 2-3 inches of rainfall expected over central AR today and tonight; some mino (brief) street flooding possible Scattered severe storms possible, one or two tornadoes expected, along with reports of strong winds/wind damage and ~1" hail 		
Orange	Moderate Safety: Often Threatening to Life and Property, Some Damage Unavoidable Impact Potential: Typically Results in Minor Disruption to Daily Life	Severe: Enhanced Risk from SPC Flooding: Minor flooding expected over a widespread area (including urban locations), or Moderate flooding expected over isolated areas Tropical: A Tropical Storm expected to move towards or near any coastline Fire: Critical fire outlook for more than 2 consecutive days, Warnings for 2 or more consecutive days, D3-D4 drought conditions	 A snow/sleet mix is expected to move through or near the DFW area tomorrow morning; travel impacts likely Numerous severe storms possible, a few tornadoes possible along with several reports of wind damage along with damaging hail Some large fires reported, burn bans advertised, critical conditions expected 		
Red	Major Safety: Extensive Property Damage Likely, Life Saving Actions Also will be Needed Impact Potential: Will likely result in Large Disruption to Daily Life	Severe: Moderate Risk from SPC Flooding: Moderate flooding expected over a widespread area (including urban locations) Tropical: A Hurricane expected to move towards or near any coastline Fire: Large areas of critical conditions for 2 or more days, Warnings for 3 or more days, Severe to extreme drought	 A Category 1 hurricane will be moving towards the NW Gulf in the next few days Widespread severe storms likely, strong tornadoes, widespread wind damage, and destructive hail Large fires ongoing throughout the area with critical fire weather conditions expected to continue 		
Purple	Extreme Safety: Property Damage Unavoidable, Immediate Action to Save Life will be Needed Impact Potential: Typically Results in Long-Lived Widespread Major Disruption to Daily Life	Severe: High Risk from SPC Flooding: Major flooding expected over a widespread area (including urban locations) Tropical: A Major Hurricane (Cat3 or greater) expected to move towards or near any coastline Fire: Large area of critical conditions for 2 or more days, Warnings for 3 or more days, Long term (months) of severe to extreme drought	 A Category 4 hurricane is headed towards the SE LA; major storm surge, flooding and damaging winds anticipated to begin tomorrow Widespread severe storms expected, tornado outbreak probable with long- lived, very widespread and particularly intense storms 		

Criteria for the color codes in this briefing is to the left, please provide any feedback to

sr-srh.roc@noaa.gov



National Weather Service

Southern Region Headquarters Regional Operations Center Fort Worth, TX



Phone: (682) 703-3747



Facebook: NWSSouthern



E-mail: sr-srh.roc@noaa.gov



Twitter: NWSSouthern



Web: www.weather.gov/srh