Texas Division of Emergia Sherman Hansford Ochiltree Lipscont Management Texas State Company Potter Carson Company Compa





Sunday, September 15th, 2024
As of 0900 CDT

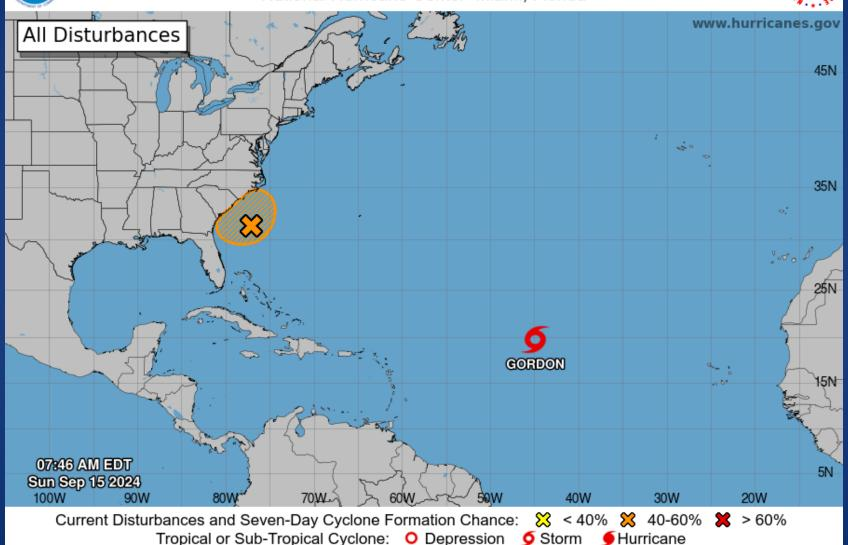
Tropical Weather Awareness



Seven-Day Graphical Tropical Weather Outlook



National Hurricane Center Miami, Florida



Post-Tropical Cyclone or Remnants

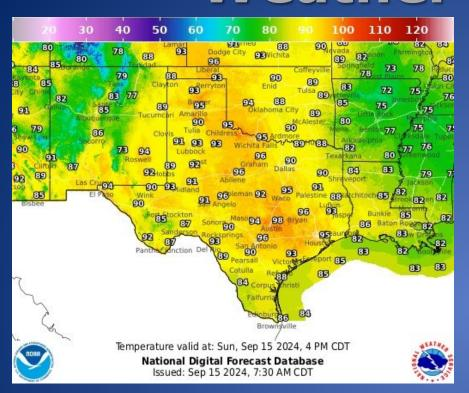
Incidents Reported to the State Operations Center (last 24 hours)

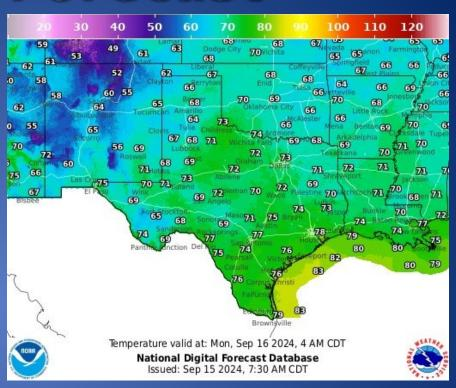
DATE	SUBJECT	LOCATION
09/14/24	Preliminary Earthquake Report (M4.1)	Culberson County
09/14/24	Final Report of a Road Closure (US-287)	Wichita County

Informational Products Distributed by the State Operations Center

DATE	SUBJECT
09/14/24	Daily NWS Threat Brief for FEMA Region 6

Weather Forecast

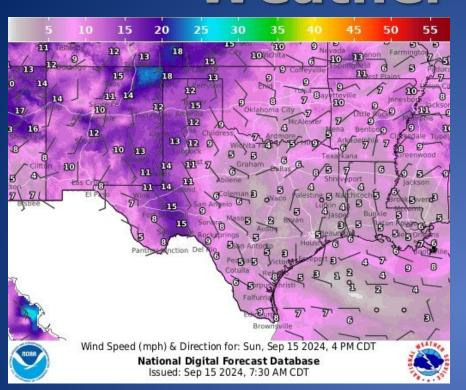


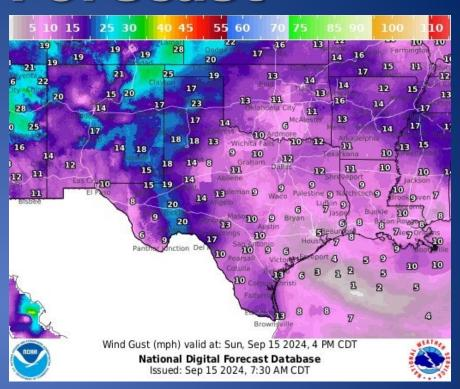


Highs

Lows

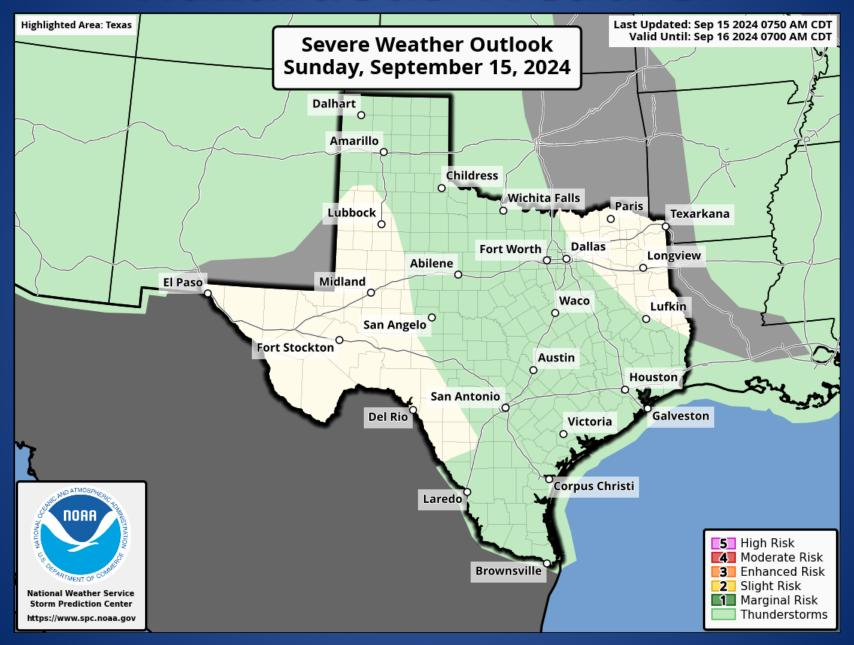
Weather Forecast

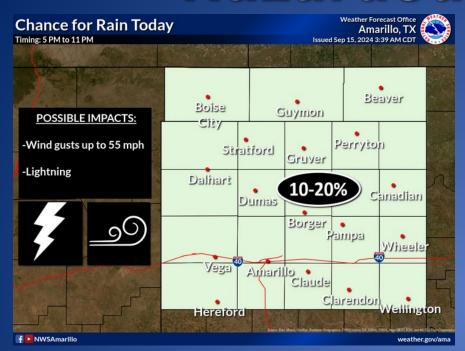




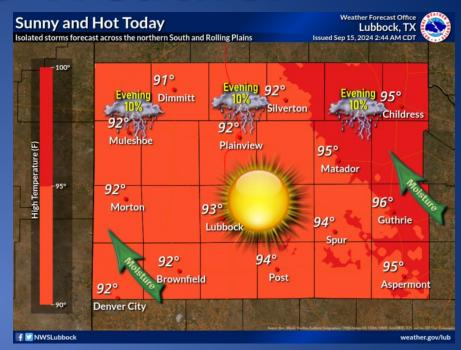
Wind Speeds

Gusts

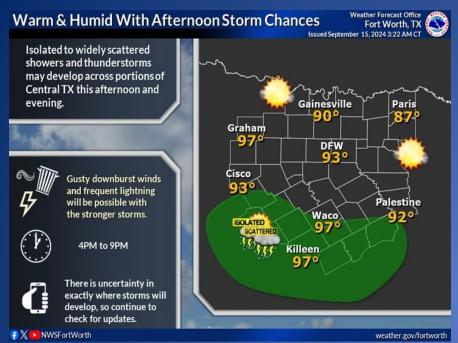




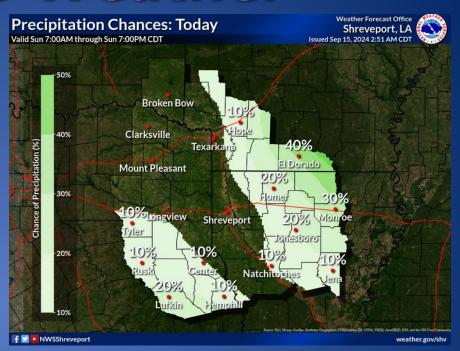
Compared to yesterday, coverage of rain and thunderstorms may not be as widespread... but all of the Panhandles have a 10-20% chance to see a shower or thunderstorm. Like the past two days, wind gusts up to 55 mph are possible along with lightning. This activity may begin as early as 4 PM, but most likely between 5 PM to 11 PM.



Temperatures will not be as hot as yesterday thanks to the winds turning to the southeast by this afternoon. Isolated thunderstorms are forecast to affect portions of the extreme southern Texas Panhandle, and the northern South and Rolling Plains, late this afternoon and early evening. The severe weather threat is low.



Though not as hot as yesterday another warm and humid day is expected across North and Central Texas today with highs ranging from the mid 80s in the northeast to the mid 90s in the west. Isolated to widely scattered showers and thunderstorms may develop across Central Texas this afternoon and evening. The strongest storms will be capable of producing gusty downburst winds and frequent lightning. The main window storms will be between 4 PM and 9 PM.



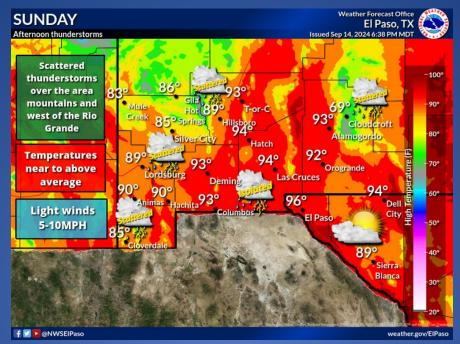
A few isolated to widely scattered showers and thunderstorms are possible across portions of Deep East Texas this morning. Higher chances for scattered thunderstorms are expected across South Central Arkansas and Northeast Louisiana later this afternoon through early this evening.



Expect cloudy to partly sunny skies today with scattered showers and thunderstorms over South Texas, although the majority of the rain will be near the Rio Grande Plains. With the clouds and rain, temperatures will be cooler today ranging from the mid 80s to the mid 90s.



Partly cloudy skies with above average high temperatures mainly in the 90s can be expected today. Areas of rain and isolated showers will continue over the Rio Grande and Winter Garden this morning. Isolated to widely scattered showers and thunderstorms are expected across portions the eastern Hill Country, the I-35 corridor mainly north of San Antonio, to near the Coastal Plains this afternoon into evening. In addition to cloud to ground lightning, a few storms could contain strong wind gusts in excess of 40 mph.

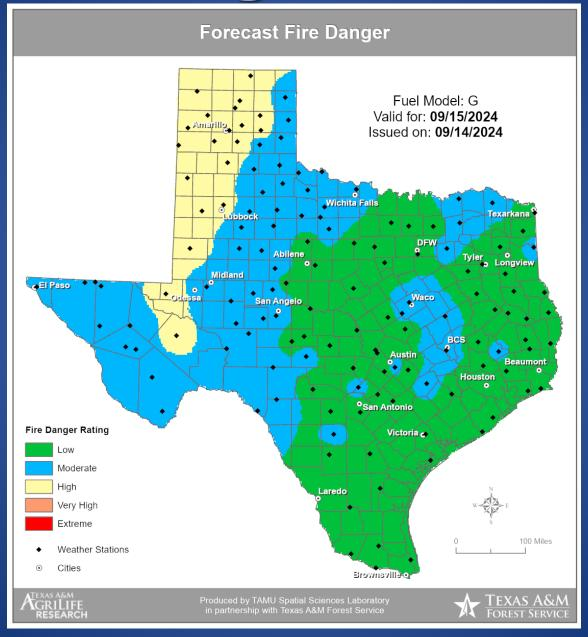


Afternoon thunderstorms expected for portions of the area on Sunday. Much of the t-storm focus will be over the area mountains and west of the Rio Grande Valley. Locations like El Paso and Las Cruces have an isolated chance for storms. Otherwise, light winds and above normal temperatures.

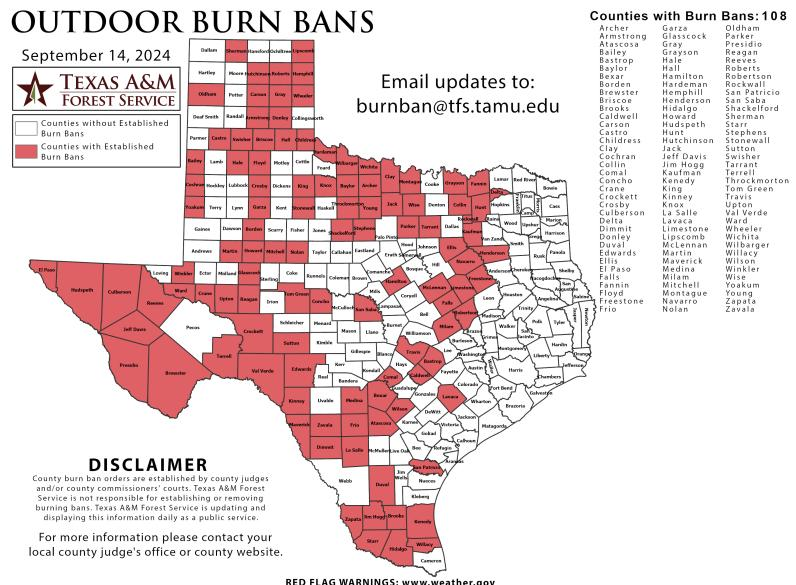
Weather Warnings/Advisories Issued

DATE	WARNING TYPE	LOCATION
09/15/24	Severe Thunderstorm Warning	Lipscomb and Ochiltree Counties
09/15/26	Flood Advisory	Webb County
09/15/24	Flash Flood Warning	Webb County

Fire Danger Forecast

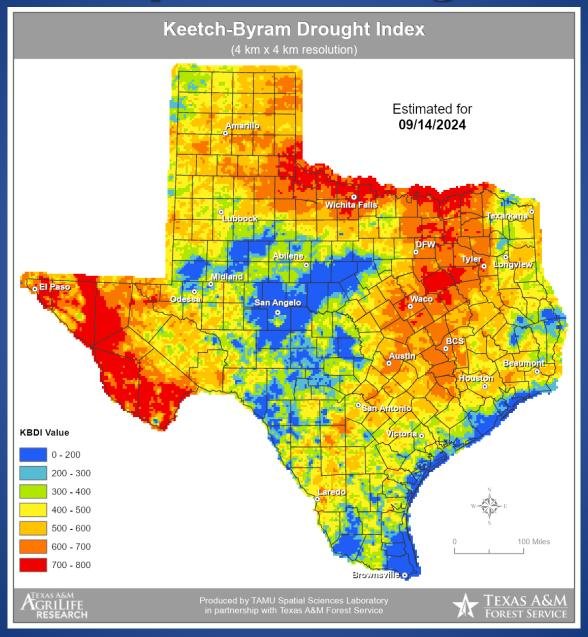


Burn Ban



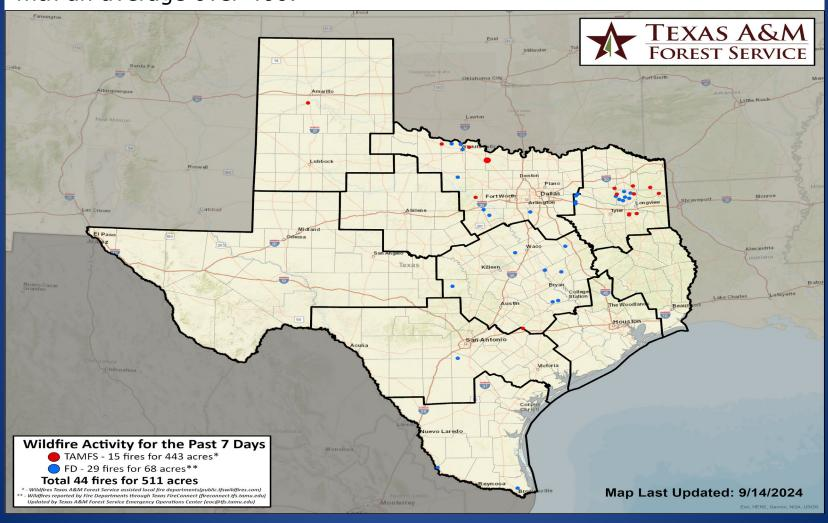
RED FLAG WARNINGS: www.weather.gov Additional map formats available at https://tfsweb.tamu.edu/Burnbans/

Keetch-Byram Drought Index



Fire Activity (*Last 24 Hours)

Report of 350 (No Change) fires and 1,272,456 (No Change) acres have been burned this year. There are 108 (No Change) counties with burn bans. The Keetch–Byram Drought Index list contains 170 (+3) counties with an average over 400.



Training

DATES		TITLE	COURSE	LOCATION
09/10/24	10/05/24	Community Emergency Response Team Basic Training	G-317	Burleson

Statewide Significant Events

DATES		LOCATION	EVENT
09/12/24	09/15/24	Grapevine	GrapeFest