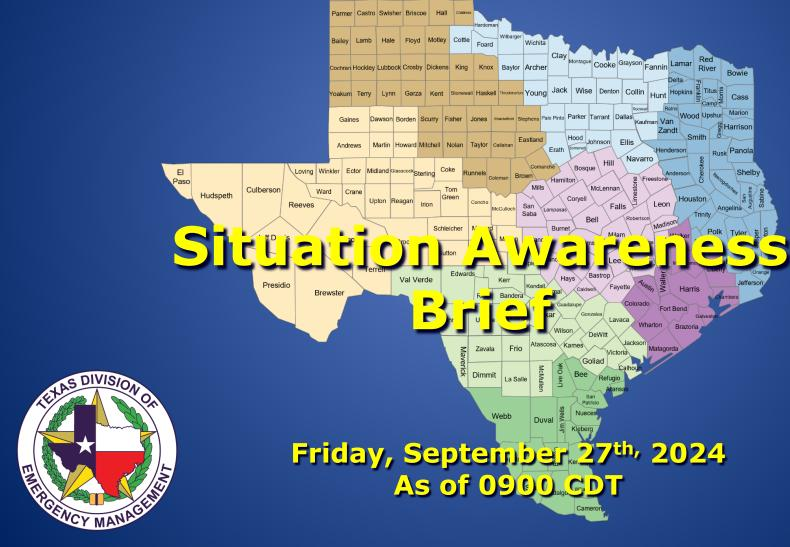
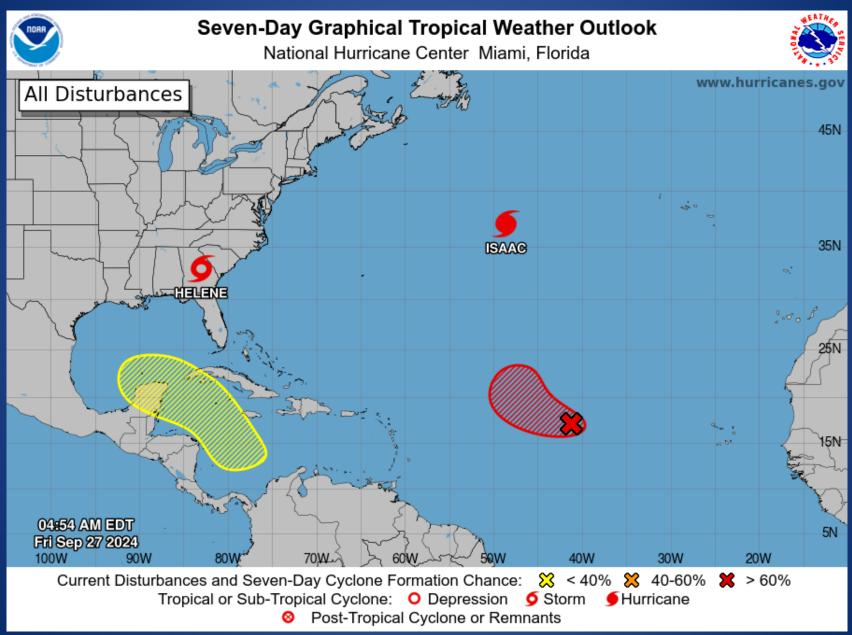
#### Texas Division of Emergine Sterran Hansferd Ochitree Lepont Management Texas Starse Office Lepont Starse Office Lepont Texas Starse Office Lepont Deficit reason of Starse Office Lepont



#### **Tropical Weather Awareness**



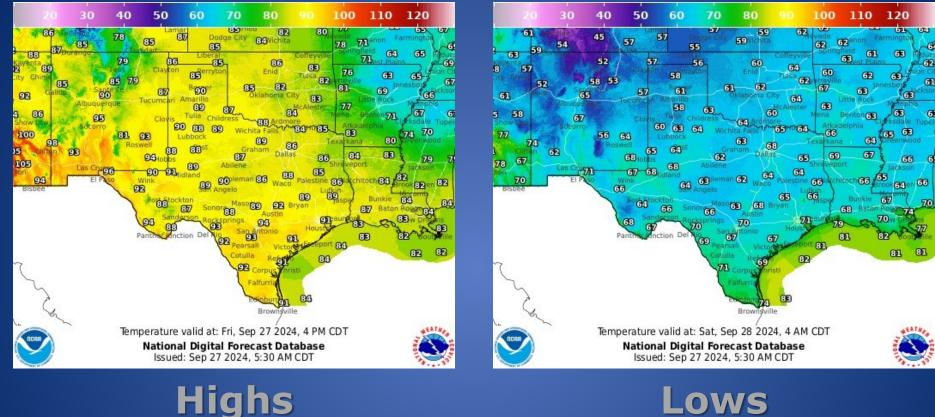
#### Incidents Reported to the State Operations Center (last 24 hours)

DATE	SUBJECT	LOCATION	
09/26/24	Initial Report of a Natural Gas Leak	Upshur County	
09/26/24	Initial Report of an Explosion of a Tank Battery	Martin County	
09/26/24	Updated Report of the Jack Pine Fire	Caldwell County	
09/26/24	Update Report #2 of the Jack Pine Fire	Bastrop County	
09/26/24	Updated Report of an Explosion of a Tank Battery	Martin County	
09/26/24	Final Report of a Boil Water Notice	Johnson County	
09/26/24	Final Report of a Natural Gas Leak	Upshur County	
09/26/24	Update Report #2 of the Loss of Potable Water	Smiley, Gonzales County	

#### Informational Products Distributed by the State Operations Center

DATE	SUBJECT		
09/26/24	NWS Corpus Christi: Tracking Helene/High Risk of Rip Currents/Coastal Flood Advisory		
09/26/24	National Hurricane Center: Hurricane Helene Advisory Number 13		
09/26/24	Texas A&M Forest Service: Texas Fire Potential Update		
09/26/24	National Hurricane Center: Hurricane Helene Advisory Number 14		
09/26/24	NWS Brownsville: UPDATE: Coastal Flood Advisory   High Risk of Rip Currents		
09/26/24	Texas Special Events List		
09/27/24	NWS Corpus Christi: Monitoring the Tropics   Low Chance of Development Over the Next 7 Days		
09/27/24	Daily NWS Threat Brief for FEMA Region 6		
09/27/24	NWS Austin/San Antonio: Situation Report - Possible Tropical Cyclone Western Caribbean Sea		

## Weather Forecast



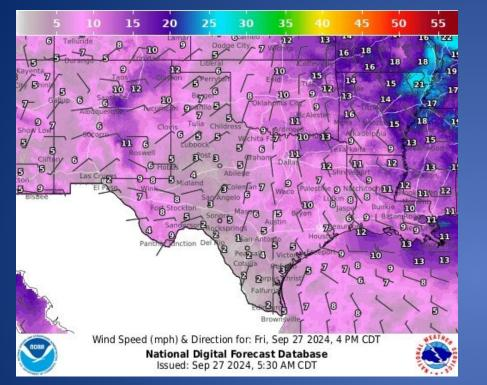
Lows

62

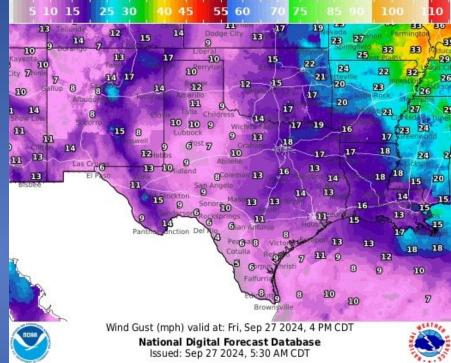
6

6

## Weather Forecast

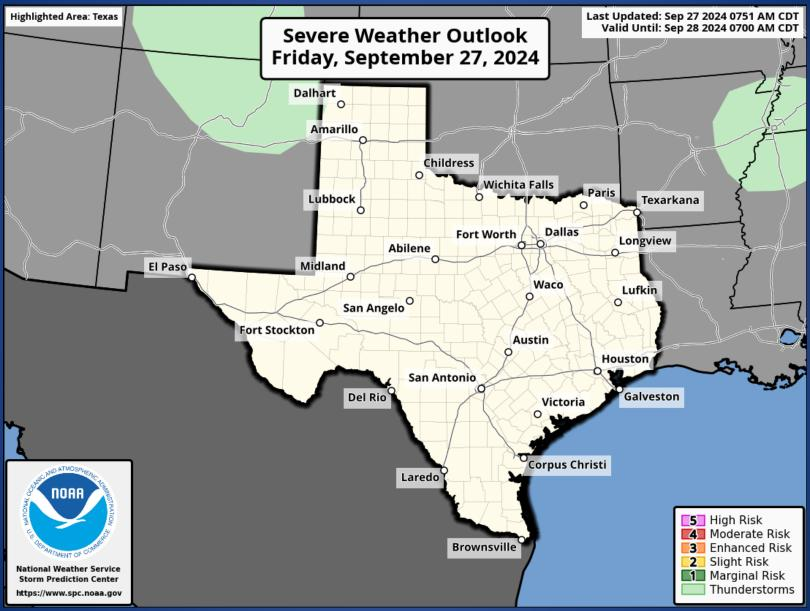







Gusts

### **Hazardous Weather**



# **Fire Danger Forecast**



#### Burn Ban

#### **OUTDOOR BURN BANS**

#### **Counties with Burn Bans: 109**

Oldham Parker

Presidio

Reagan

Reeves

Roberts

Robertson

San Patricio

Shackelford

Rockwall

San Saba

Sherman

Stephens

Stonewall

Throckmorton Tom Green

Starr

Sutton

Terrell

Travis

Upton

Ward

Val Verde

Wharton

Wheeler

Wichita

Wilson

Wise

Winkler

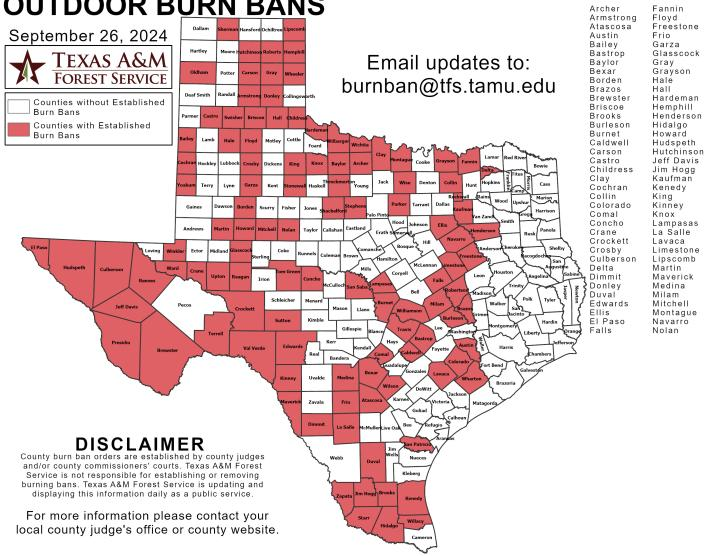
Yoakum

Zapata

Wilbarger Willacy

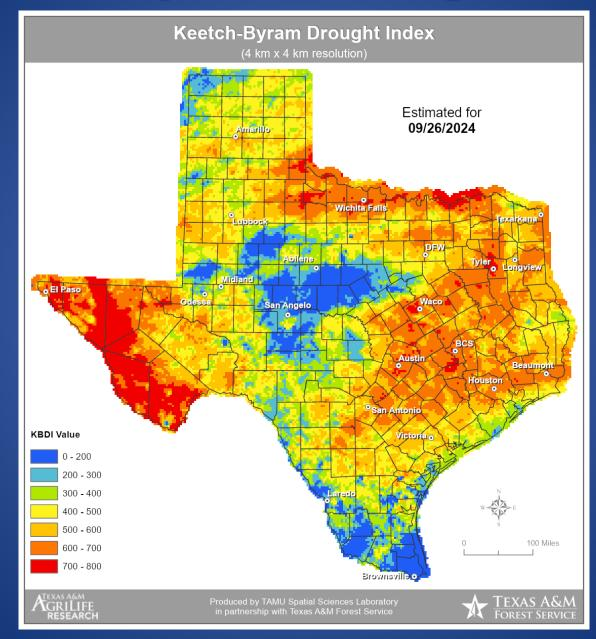
Williamson

Swisher



RED FLAG WARNINGS: www.weather.gov Additional map formats available at https://tfsweb.tamu.edu/Burnbans/

#### **Keetch-Byram Drought Index**



# Fire Activity (\*Last 24 Hours)

Report of 359 (+1) fires and 1,272,562 (+21) acres have been burned this year. There are 109 (-1) counties with burn bans. The Keetch–Byram Drought Index list contains 185 (No Change) counties with an average over 400.



# Training

DATES		TITLE	COURSE	LOCATION
09/10/24	10/05/24	Community Emergency Response Team Basic Training	G-317	Burleson
09/23/24	09/27/24	NIMS ICS All-Hazards Incident Commander Course	L-950	Amarillo
09/23/24	09/27/24	NIMS ICS All-Hazards Safety Officer Course	L-954	Houston
09/23/24	09/27/24	NIMS ICS All-Hazards Logistics Section Chief Course	L-967	Bryan
09/25/24	09/27/24	Intermediate Emergency Operations Center Functions	G-2300	Humble
09/25/24	09/27/24	Intermediate Incident Command System for Expanding Incidents G-300		Lubbock
09/26/24	06/27/24	Advanced Incident Command System for Complex Incidents G-400		Beaumont
09/27/24	09/27/24	Emergency Operations Center Incident Command System G-191 Interface		San Antonio

### **Statewide Significant Events**

DATES		LOCATION	EVENT
09/27/24	09/29/24	McKinney	Oktoberfest (McKinney)
09/27/24	09/27/24	Dallas	Heart Walk
09/27/24	09/28/24	Lewisville	Western Days
09/27/24	09/29/24	Fort Worth	Good Guys Car show - Lonestar Nationals
09/27/24	09/27/24	San Antonio	Jazz'SAlive
09/27/24	09/28/24	College Station	Texas A&M University Ring Day