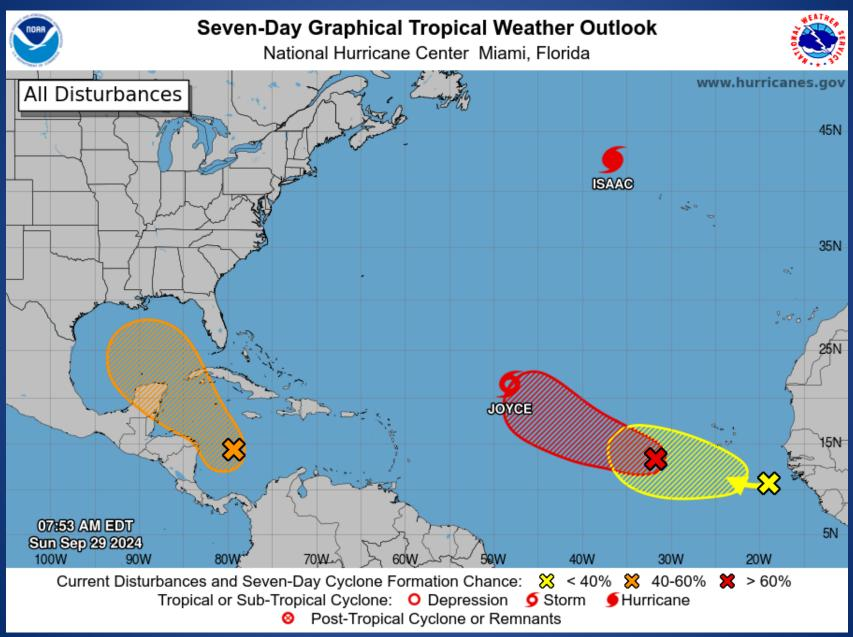
Texas Division of Emergine Sterran Hansferd Ochitree Lepont Management Texas Starse Office Lepont Starse Office Lepont Texas Starse Office Lepont Deficit reason of Starse Office Lepont



Tropical Weather Awareness

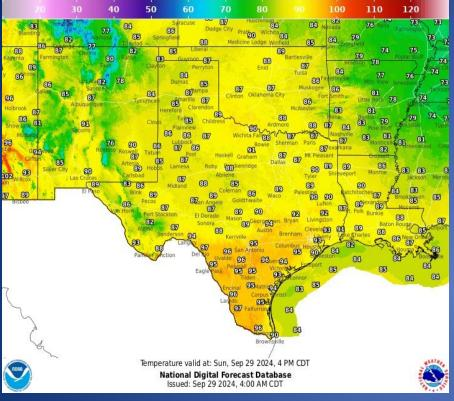


Incidents Reported to the State Operations Center (last 24 hours)

| DATE | SUBJECT | LOCATION | | |
|----------|---|----------|--|--|
| 09/28/24 | Final Report of the Jack Pine Fire Bastrop County | | | |
| 09/28/24 | PLB Incident #24I10402 Opened Nueces County | | | |
| 09/28/24 | PLB Incident #24I10402 UpdatedSan Patricio County | | | |
| 09/28/24 | PLB Incident #24I10402 Closed San Patricio County | | | |
| 09/28/24 | Report of the Rusk 2645 Fire Rusk County | | | |
| 09/28/24 | Initial Report of the Remmer Fire DeWitt County | | | |
| 09/28/24 | Final Report of the Remmer DeWitt County | | | |
| 09/28/24 | Initial Report of a Road Closure Wilson County | | | |
| 09/29/24 | Initial Report of the Freestone 2649 Fire Freestone County | | | |
| 09/29/24 | Final Report of the Teague Lake Fire (Freestone 2649 Fire)Freestone County | | | |
| 09/29/24 | Report of a Road Closure in Wilson County Wilson County | | | |

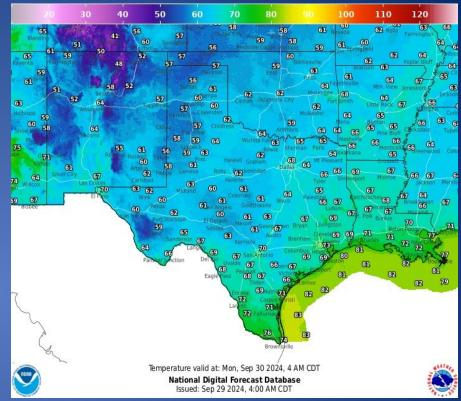
Informational Products Distributed by the State Operations Center

| DATE | SUBJECT | | |
|----------|--|--|--|
| 09/28/24 | National Hurricane Center Tropical Weather Outlook 1:00 PM CDT | | |
| 09/29/24 | National Hurricane Center Tropical Weather Outlook 1:00 AM CDT | | |
| 09/29/24 | National Hurricane Center Tropical Weather Outlook 7:00 AM CDT | | |
| 09/29/24 | Daily NWS Threat Brief for FEMA Region 6 | | |

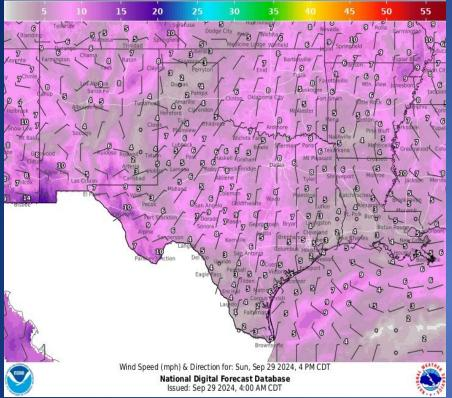


Highs

Weather Forecast

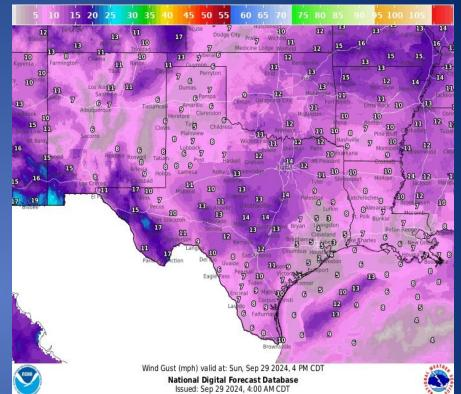


Lows



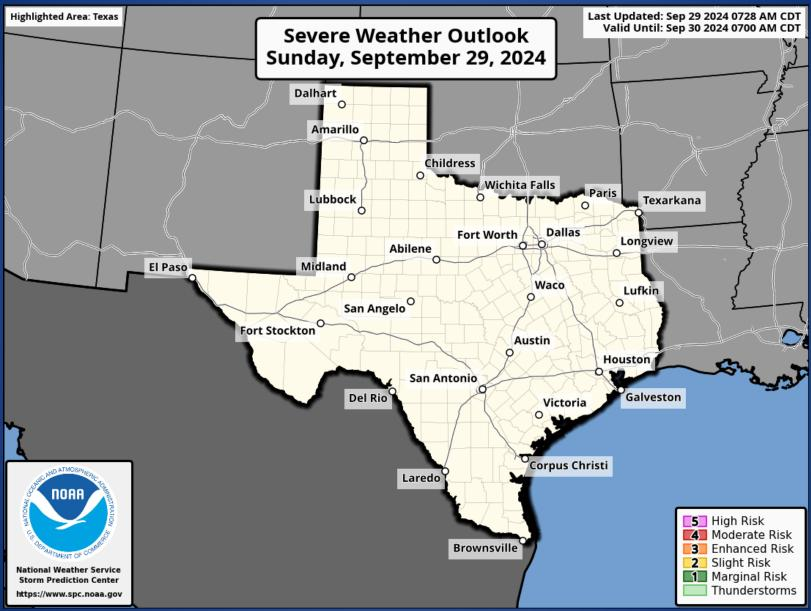
Wind Speeds

Weather Forecast






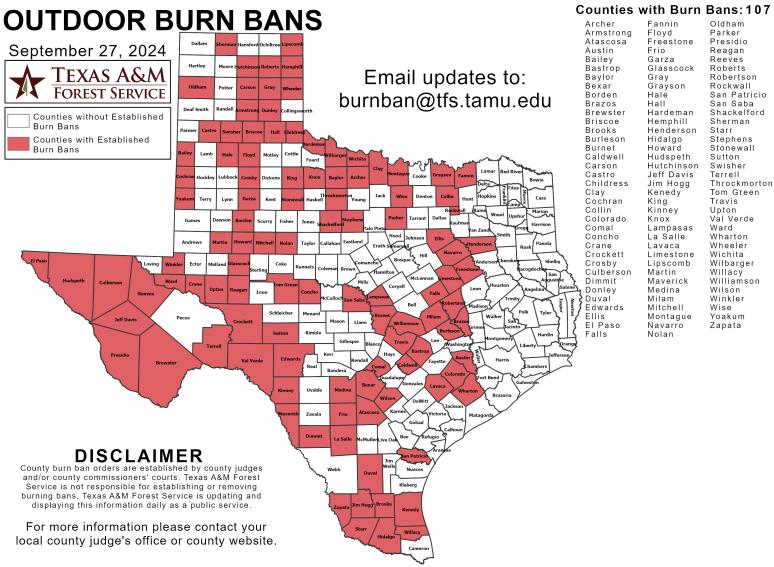
Hazardous Weather



Fire Danger Forecast

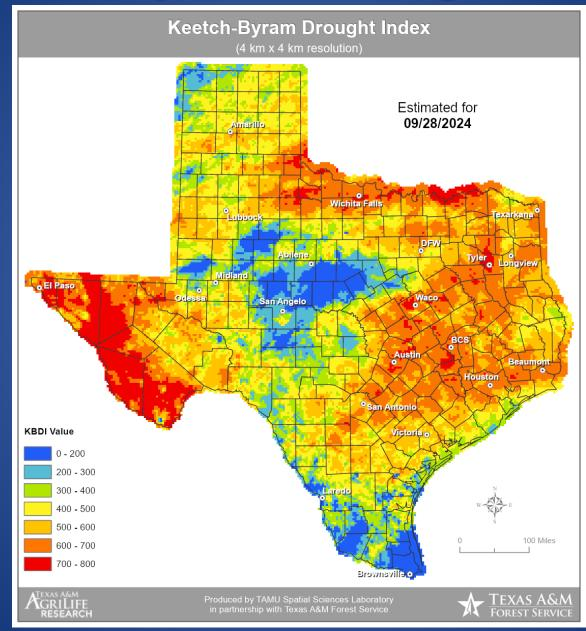


Burn Ban



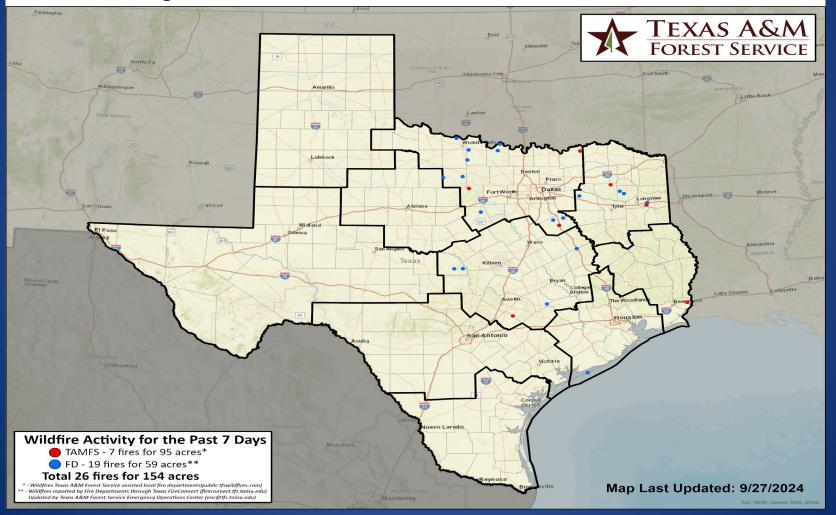
RED FLAG WARNINGS: www.weather.gov Additional map formats available at https://tfsweb.tamu.edu/Burnbans/

Keetch-Byram Drought Index



Fire Activity (*Last 24 Hours)

Report of 360 (no change) fires and 1,272,563 (no change) acres have been burned this year. There are 107 (no change) counties with burn bans. The Keetch–Byram Drought Index list contains 189 (+2) counties with an average over 400.



Training

| DATES | | TITLE | COURSE | LOCATION |
|----------|----------|---|--------|----------|
| 09/10/24 | 10/05/24 | Community Emergency Response Team Basic Training | G-317 | Burleson |

Statewide Significant Events

| DATES | | LOCATION | EVENT |
|----------|----------|------------|---|
| 09/27/24 | 09/29/24 | McKinney | Oktoberfest (McKinney) |
| 09/27/24 | 09/29/24 | Fort Worth | Good Guys Car show - Lonestar Nationals |
| 09/27/24 | 10/20/24 | Dallas | State Fair of Texas |