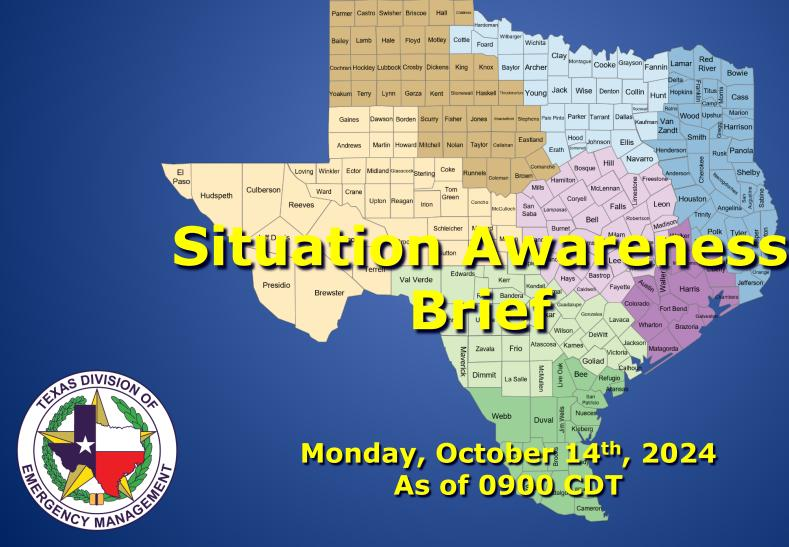
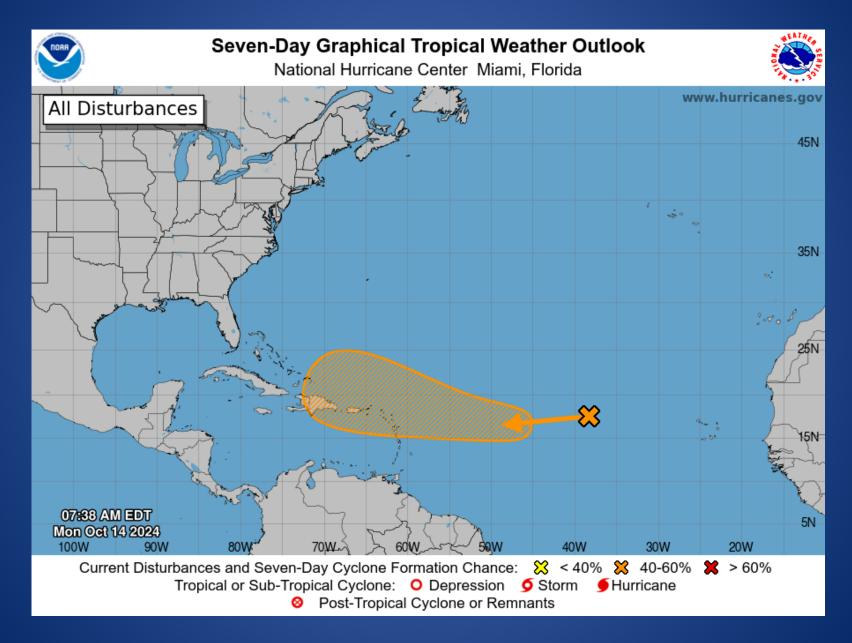
Texas Division of Emergine Sterran Hansferd Ochitree Lepont Management Texas Starse Office Lepont Deficit reason of the Carsor Deficit reason of the Carsor Office Lepont Texas Starse Office Lepont Deficit reason of the Carsor Office Lepont Texas Starse Office Lepont



Tropical Weather Awareness



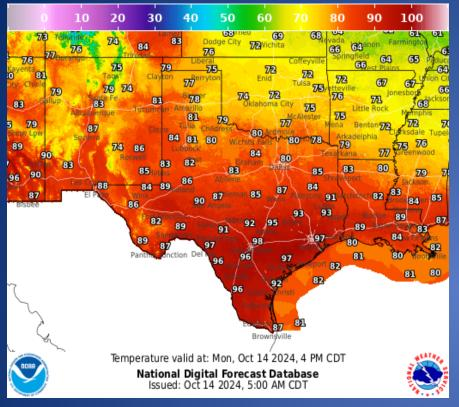
Incidents Reported to the State Operations Center (last 24 hours)

DATE	SUBJECT	LOCATION
10/13/24	Final Report of the Brixley Fire	Clay County
10/13/24	Initial Report of the Woods Fire	Harrison County
10/13/24	Update Report of the Woods Fire	Harrison County
10/13/24	Update Report #2 of the Woods Fire	Harrison County
10/14/24	4Initial Report of a Road Closure (SH-97)Atascosa County	

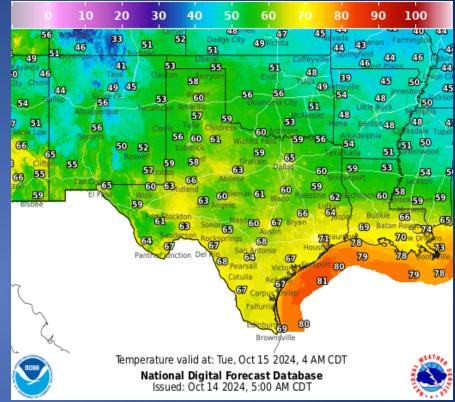
Informational Products Distributed by the State Operations Center

DATE	SUBJECT	
10/13/24	NWS Southern Region ROC: State of Texas Weekly Outlook - Monday, October 14, 2024 through Sunday, October 20, 2024	
	NWS El Paso, TX/Santa Teresa, NM: Weather Hazards Outlook	
10/14/24	Daily NWS Threat Brief for FEMA Region 6	

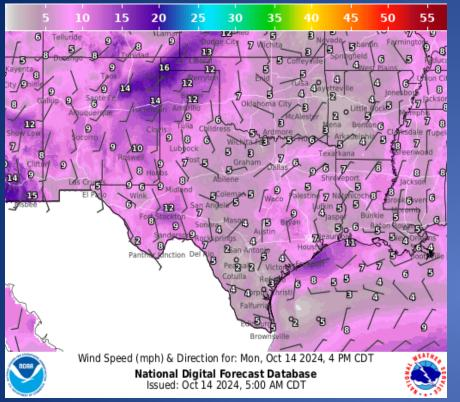
Weather Forecast



Highs

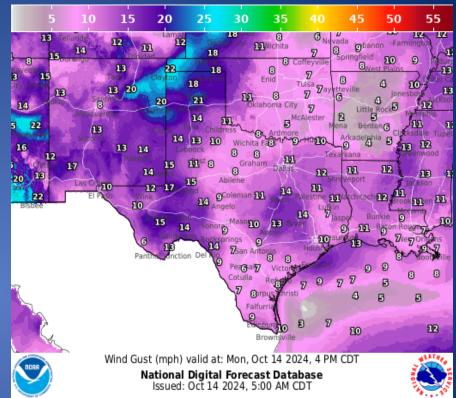


Lows



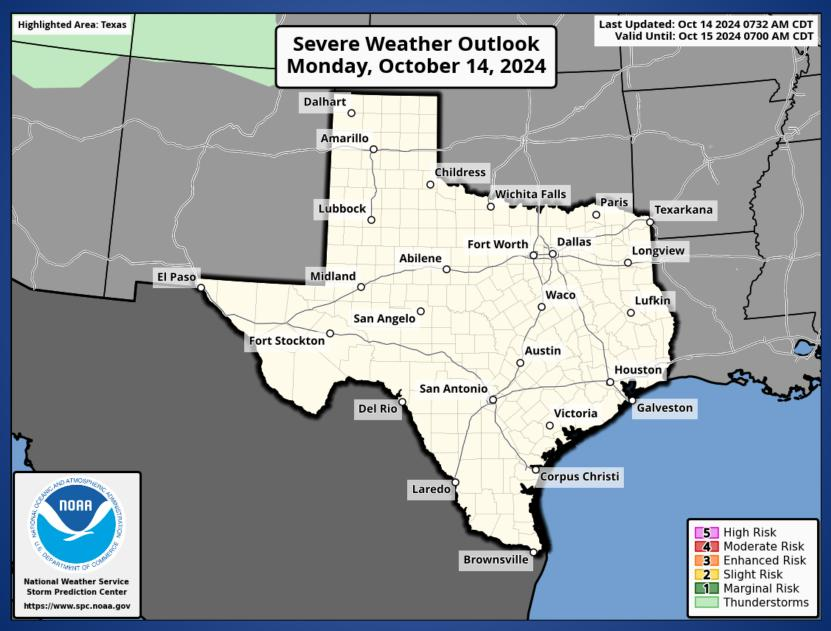
Wind Speeds

Weather Forecast

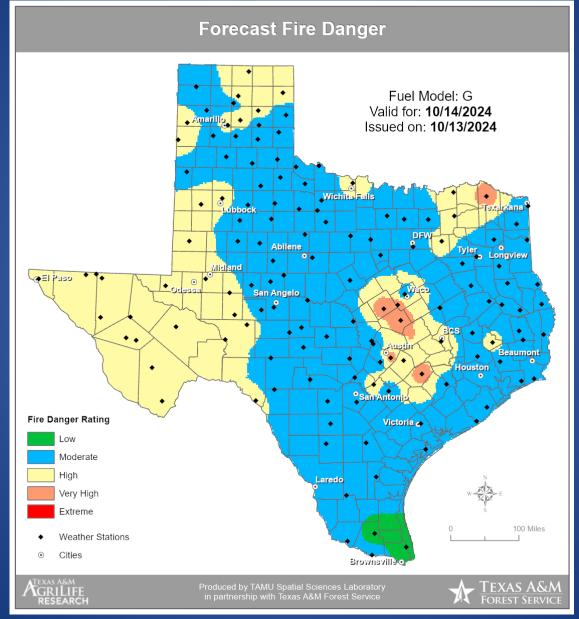


Gusts

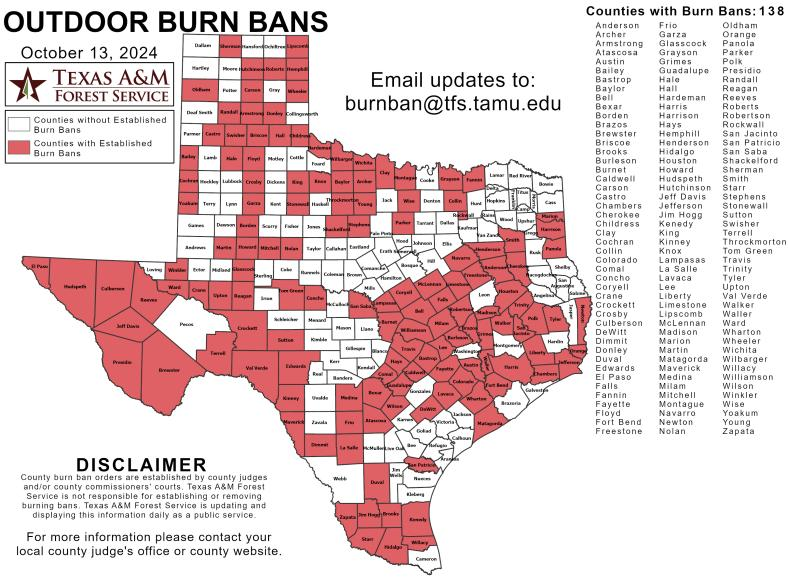
Hazardous Weather



Fire Danger Forecast

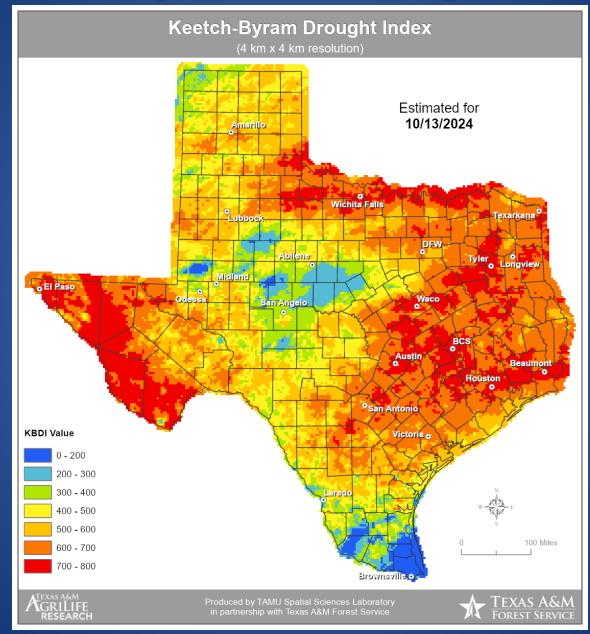


Burn Ban



RED FLAG WARNINGS: www.weather.gov Additional map formats available at https://tfsweb.tamu.edu/Burnbans/

Keetch-Byram Drought Index

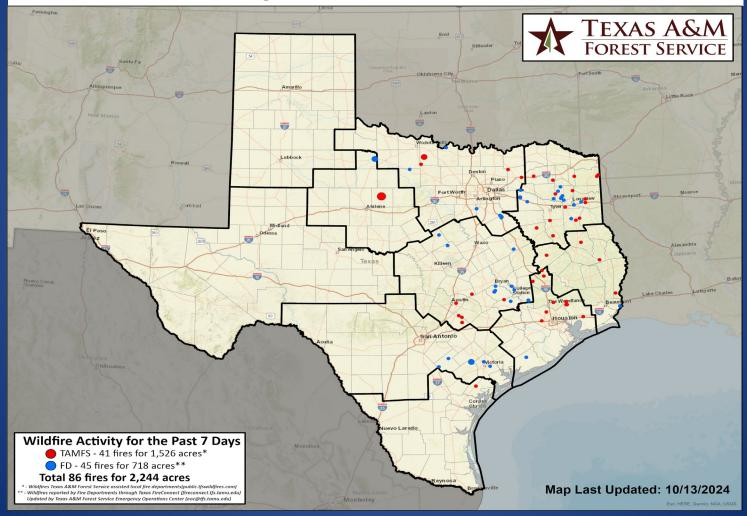


Fire Weather Warnings/Watches/Statements

DATE	WARNING TYPE	LOCATION
10/14/24	Fire Danger Statement	Atascosa, Bandera, Bastrop, Bexar, Blanco, Burnet, Caldwell, Comal, De Witt, Dimmit, Edwards, Fayette, Frio, Gillespie, Gonzales, Guadalupe, Hays, Karnes, Kendall, Kerr, Kinney, Lavaca, Lee, Llano, Maverick, Medina, Real, Travis, Uvalde, Val Verde, Williamson, Wilson and Zavala Counties

Fire Activity (*Last 24 Hours)

Report of 426 (+4) fires and 1,279,296 (+156) acres have been burned this year. There are 138 (No Change) counties with burn bans. The Keetch–Byram Drought Index list contains 224 (+1) counties with an average over 400.



Training

DA	ſES	TITLE	COURSE	LOCATION
10/14/24	10/17/24	Continuity of Operations Program Management	K-1302	Virtual
10/14/24	10/16/24	NIMS ICS All-Hazards Finance/Administration Unit Leader Course	L-975	McDade
10/14/24	10/15/24	Sport and Special Event Evacuation and Protective Actions	MGT-412	Sugarland
10/14/24	10/18/24	All-Hazards Incident Management Team	O-305	Houston

Statewide Significant Events

DATES		LOCATION	EVENT	
09/27/24	10/20/24	Dallas	State Fair of Texas	

Exercises

DATES		AGENCY/LOCATION	TYPE: EXERCISE NAME
10/14/24	10/14/24	Aransas County/Rockport	Drill: CPLEPC / Aransas County Public Safety Communications Rodeo
10/15/24	10/15/24	UTRGV Regional Academic Center/Harlingen	Tabletop: Cameron County PH Animal Control Office Embarkation HUB TTX