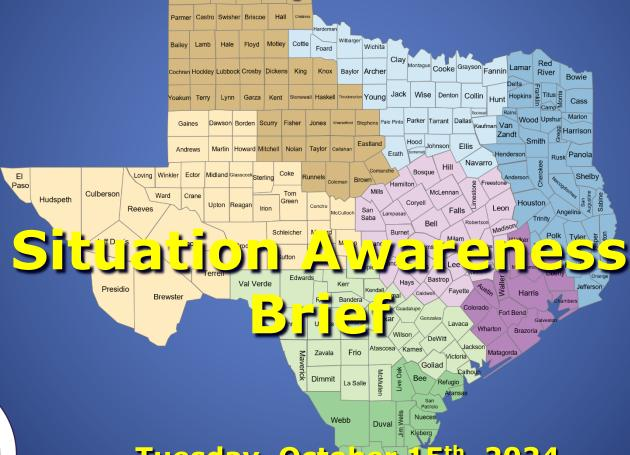
Texas Division of Emergia Sherman Hansford Ochiltree Lipscont Management Texas State Carson Comparations Center





Tuesday, October 15th, 2024
As of 0900 CDT

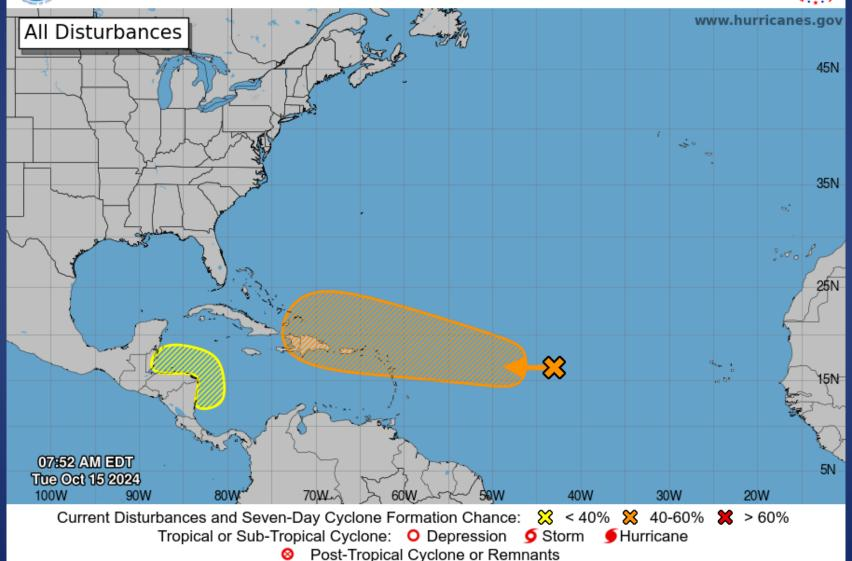
Tropical Weather Awareness



Seven-Day Graphical Tropical Weather Outlook

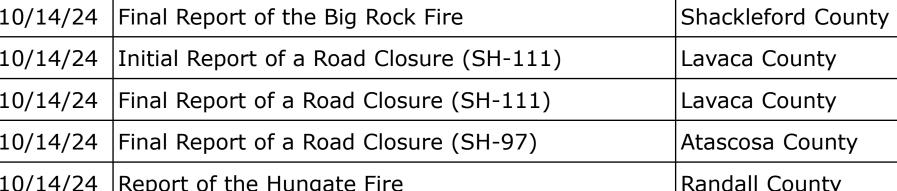


National Hurricane Center Miami, Florida



Incidents Reported to the

State Operations Center (last 24 hours)				
DATE	SUBJECT	LOCATION		
10/14/24	Final Report of the Big Rock Fire	Shackleford County		
10/14/24	Initial Report of a Road Closure (SH-111)	Lavaca County		
10/14/24	Final Report of a Road Closure (SH-111)	Lavaca County		



DATE	SUBJECT	
	by the State Operations	Center
Ir	nformational Products Dis	stributed
0/14/24	Final Report of the Woods Fire	Harrison County
0/14/24	Report of the Hungate Fire	Randall County
-		,

National Hurricane Center Tropical Weather Outlook 2:00 PM

National Hurricane Center Tropical Weather Outlook 01:00 AM

Texas A&M Forest Service: Texas Fire Potential Update

Daily NWS Threat Brief for FEMA Region 6

10/14/24

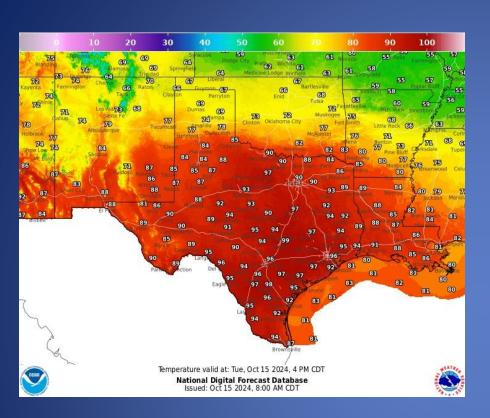
10/14/24

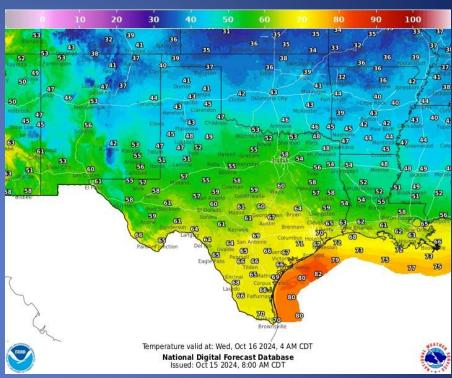
10/15/24

10/15/24

DATE	SUBJECT	LOCATION
10/14/24	Final Report of the Big Rock Fire	Shackleford County
10/14/24	Initial Report of a Road Closure (SH-111)	Lavaca County
10/14/24	Final Report of a Road Closure (SH-111)	Lavaca County
10/14/24	Final Report of a Road Closure (SH-97)	Atascosa County
10/14/24	Penort of the Hungate Fire	Pandall County

Weather Forecast

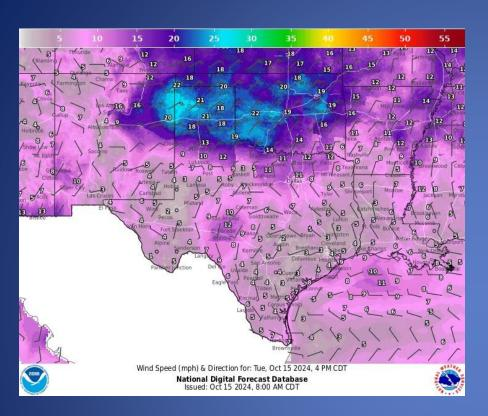


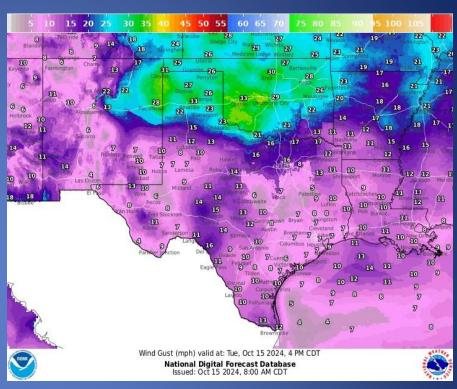


Highs

Lows

Weather Forecast

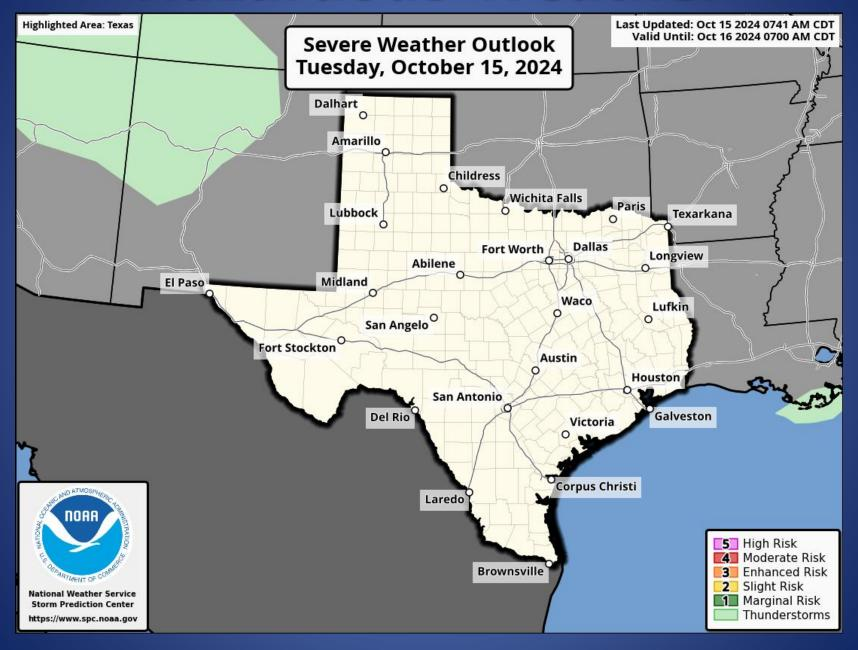




Wind Speeds

Gusts

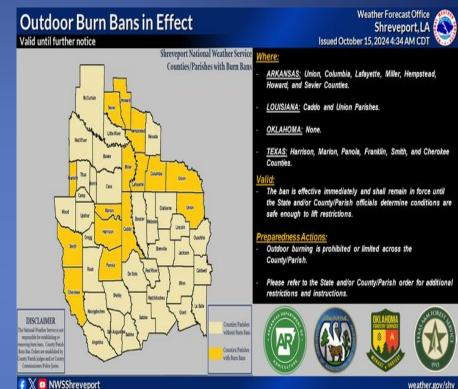
Hazardous Weather



Hazardous Weather



A cold front will bring in some of the coldest temperatures of the season so far late Tuesday into Wednesday (which isn't saying much considering how warm it's been). Some areas are likely to experience the first frost of the season Wednesday morning, and a light freeze is looking more likely across the northeast. Sensitive plans could be damaged.



As the cooler and dry conditions continue, burn bans are being hoisted across the region. Here is a map of the known burn bans across our Four State Area.

Hazardous Weather



Fire Weather Watch Wednesday

Very dry vegetation and elevated northerly winds could create a rapid spread in wildfires.



Key Message

The combination of very dry vegetation, susceptible to wildland fires, along with low humidity values and elevated northerly winds behind a cold front will lead to increased fire danger on Wednesday.



Actions

Avoid activities that cause open flames or sparks. Properly discard of cigarettes. Avoid parking on dry grass and check trailers for dragging chains.





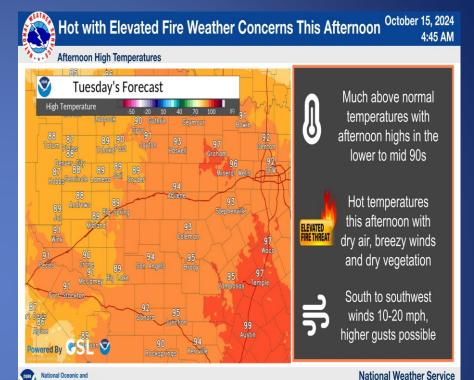
Fire Weather Watch

Red Flag Warning

A Red Flag Warning could be posted later for Wednesday...stay tuned for updates from the NWS.



National Weather Service Lake Charles, LA



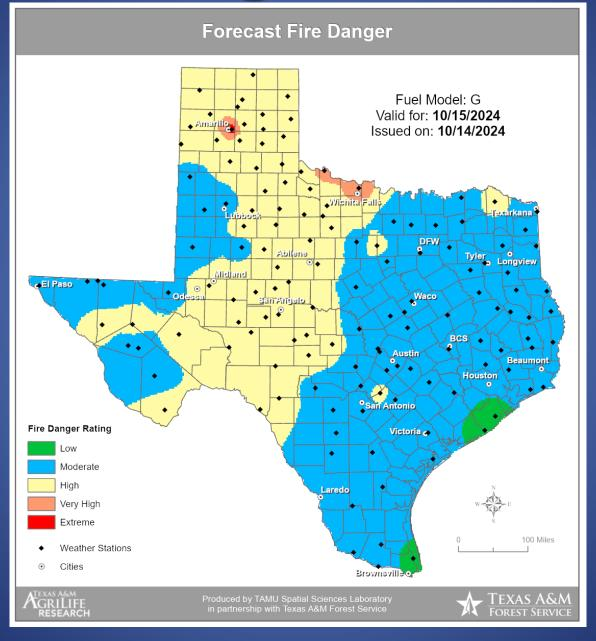
Dry fuels, low relative humidities, hot temperatures and afternoon breezes will bring elevated fire weather conditions on Tuesday.

San Angelo, TX


Weather Warnings/Advisories Issued

DATE	WARNING TYPE	LOCATION
10/14/24	Freeze Warning	Lipscomb and Ochiltree Counties
10/15/21	High Wind Warning	Culberson County

Fire Danger Forecast

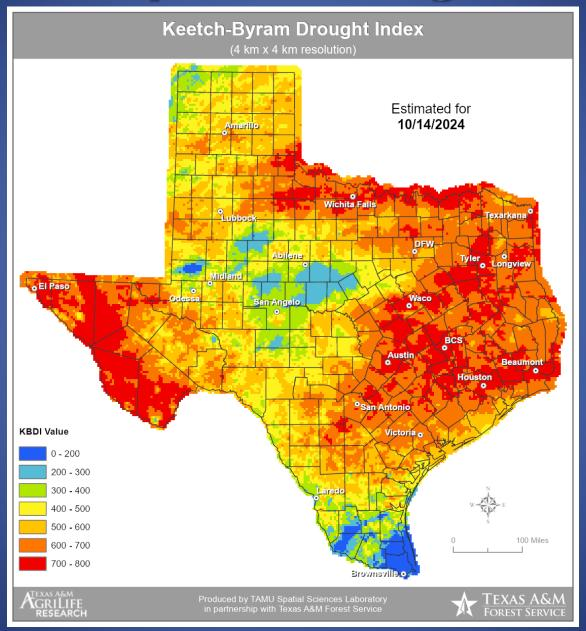


Burn Ban



RED FLAG WARNINGS: www.weather.gov Additional map formats available at https://tfsweb.tamu.edu/Burnbans/

Keetch-Byram Drought Index

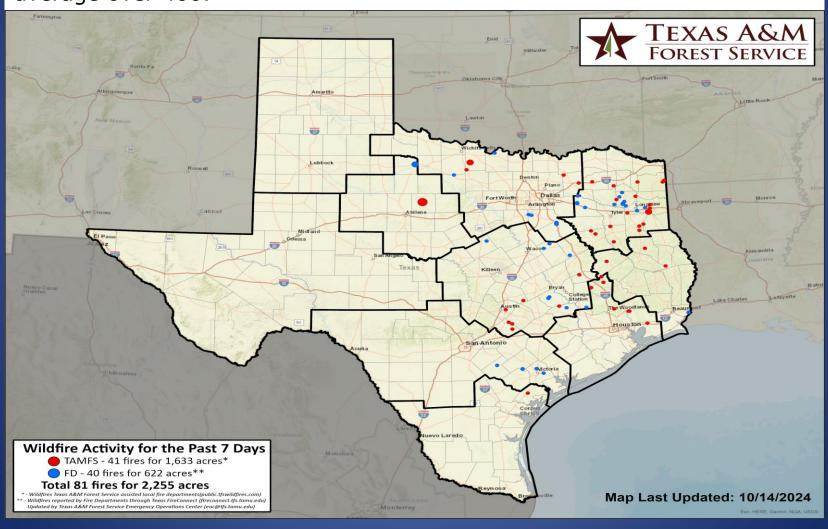


Fire Weather Warnings/Watches/Statements

DATE	WARNING TYPE	LOCATION
10/15/24	Fire Danger Statement	Archer, Armstrong, Atascosa, Bandera, Bastrop, Baylor, Bell Bexar, Blanco, Bosque, Brown, Burnet, Caldwell, Callahan, Carson, Clay, Coke, Coleman, Collingsworth, Comal, Comanche, Concho, Cooke, Coryell, Crockett, Dallam, Deaf Denton, DeWitt, Dimmit, Donley, Eastland, Edwards, Erath, Fayette, Fisher, Foard, Frio, Gillespie, Gonzales, Gray, Green Guadalupe, Hamilton, Hardeman, Hartley, Haskell, Hays, Hill, Hood, Irion, Jack, Johnson, Jones, Karnes, Kendall, Kerr, Kimble, Kinney, Knox, Lampasas, Lavaca, Lee, Llano, Mason, Maverick, McCulloch, McLennan, Medina, Menard, Mills, Montague, Moore, Nolan, Oldham, Palo Parker, Pinto, Potter, Randall, Real, Runnels, Saba, San Schleicher, Shackelford, Smith, Somervell, Stephens, Sterling, Sutton, Tarrant, Taylor, Throckmorton, Tom Travis, Uvalde, Val Verde, Wheeler, Wichita, Wilbarger, Williamson, Wilson, Wise, Young and Zavala Counties

Fire Activity (*Last 24 Hours)

Report of 437 (No Change) fires and 1,279,637 (No Change) acres have been burned this year. There are 142 (+4) counties with burn bans. The Keetch–Byram Drought Index list contains 225 (+1) counties with an average over 400.



Training

DATES		TITLE	COURSE	LOCATION
10/14/24	10/17/24	Continuity of Operations Program Management	K-1302	Virtual
10/14/24	10/16/24	NIMS ICS All-Hazards Finance/Administration Unit Leader Course	L-975	McDade
10/14/24	10/15/24	Sport and Special Event Evacuation and Protective Actions	MGT-412	Sugarland
10/14/24	10/18/24	All-Hazards Incident Management Team	O-305	Houston
10/15/24	10/17/24	Public Information Basics	L-105	Bryan
10/15/24	10/17/24	Public Information Basics	L-105	Snyder

Statewide Significant Events

DA ⁻	TES	LOCATION	EVENT	
09/27/24	10/20/24	Dallas	State Fair of Texas	

Exercises

DATES		AGENCY/LOCATION	TYPE: EXERCISE NAME
10/15/24	10/15/24		Tabletop: Cameron County PH Animal Control Office Embarkation HUB TTX
10/16/24	10/16/24	Region 5/Sheyland Water Supply Corp Plant Number Two	Full Scale: Hazardous Materials Release