



# Prepared by Melissa Beat

# FEMA Region 6 Weather Threat Briefing

Thursday, October 17, 2024

**Disclaimer:** The purpose of this briefing is to provide a <u>Regional</u> weather threat assessment and is meant as a general overview. County/Parish decision makers should consult their local NWS forecast offices for the latest detailed, local weather information.

To find your local NWS forecast office, go to <u>www.weather.gov/srh</u>.



- Elevated to critical fire weather conditions over portions of OK, TX today.
- Frost/Freeze conditions this morning in E OK, AR.
- Risk for heavy rainfall leading to flash flooding Friday in N NM, peaking Saturday over NE NM,W OK/TX Panhandles, and lingering Sunday over NE NM,TX/OK Panhandles.
- Marginal risk for severe storms Friday over E NM and again on Saturday extending into W TX/OK Panhandles.
- Tropical Weather Outlook:
  - A disturbance in the eastern tropical Atlantic has a low chance (30%) of development. No impacts are expected in the next 7 days.
  - A disturbance in the western Caribbean has a low chance (20%) of development. No impacts are expected in the next 7 days.





# FEMA Region 6 Threat Matrix

#### **Next 5 Days**

	Thursday, Oct 17	Friday, Oct 18	Saturday, Oct 19	Sunday, Oct 20	Monday, Oct 21
Severe Storms		E NM	E NM,W TX/OK Panhandles		
Heavy Rain / Flash Flooding		N NM	NE NM,WTX/OK Panhandles	NE NM,TX/OK Panhandles	
Fire Weather	ок,тх				
Cold	E OK,AR				
Tropical					
River Flooding					

\*Threat levels are based on FEMA Region 6 criteria. State or local threat level criteria may differ.\*
For more details on the colors in the threat matrix refer to the last slide in this briefing.

Risk Levels	Little to None	Minor	Moderate	Major	Extreme

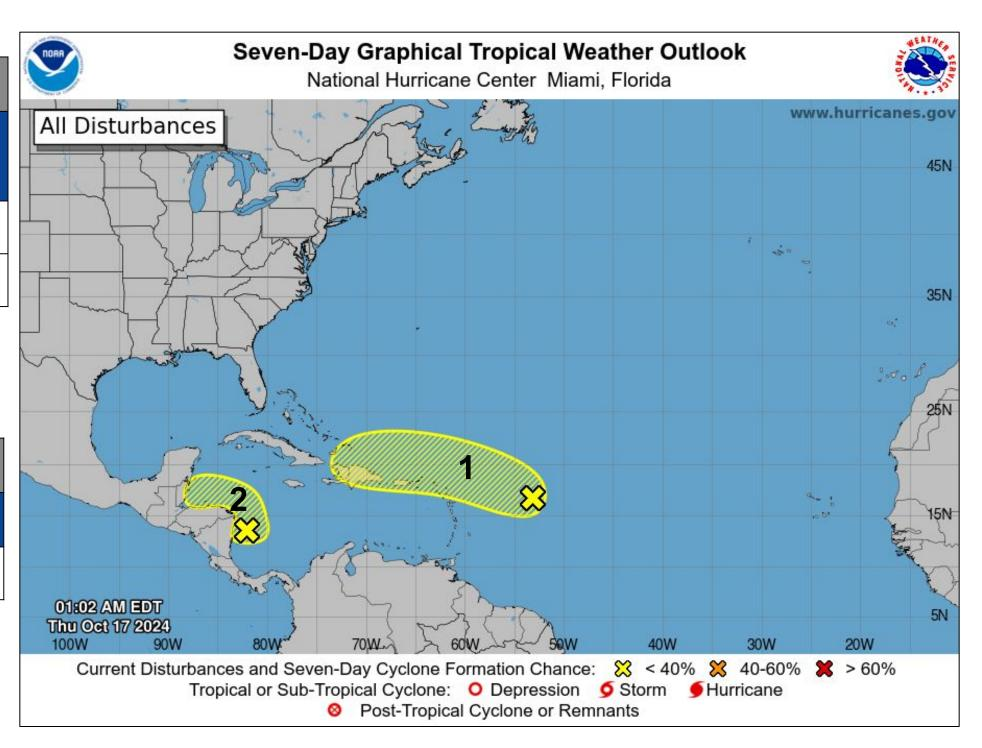




# Tropical Weather Outlook – Atlantic/Gulf

Areas of Possible Development			
Area	Chance of Development	Potential Impacts to EEMA A	
1	Low	None in the next 7 days.	
2	Low	None in the next 7 days.	

Active Tropical Cyclones			
Storm Potential Impacts to FEMA 6			
-	-		



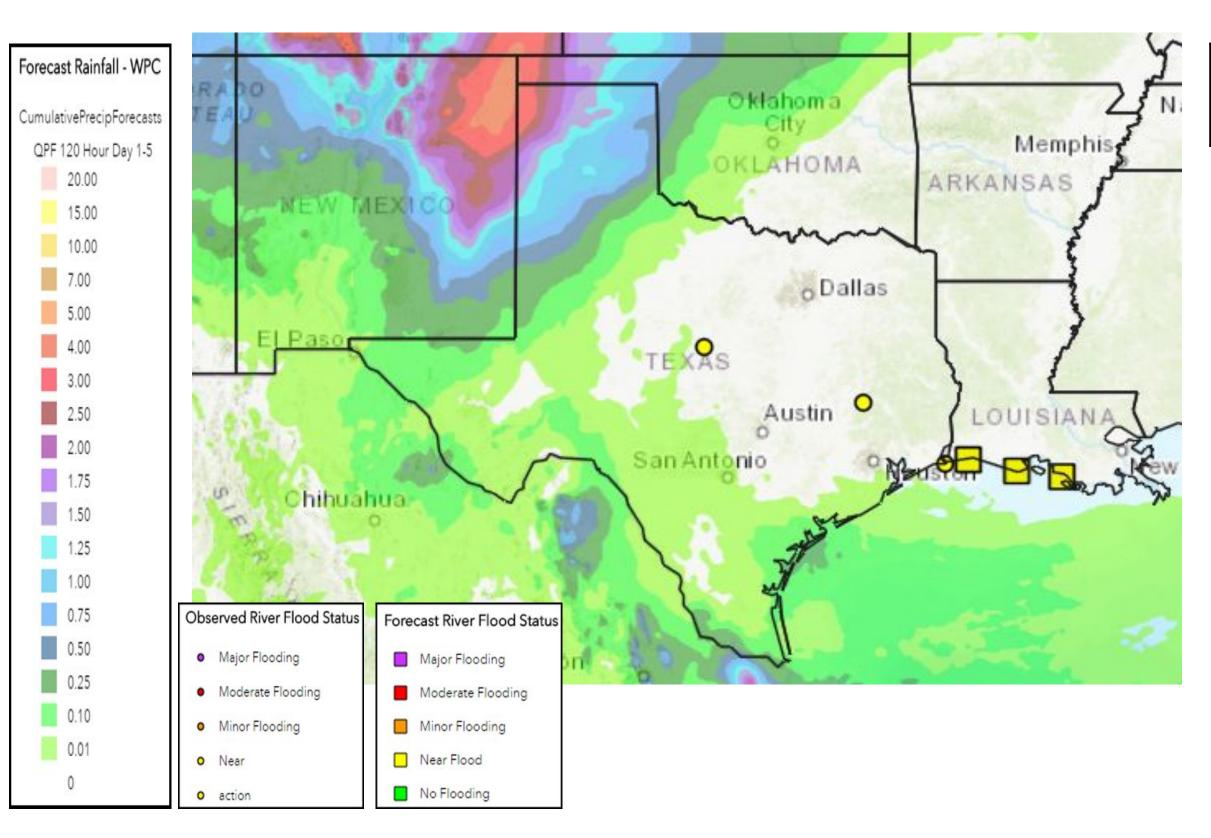
See <a href="http://www.hurricanes.gov">http://www.hurricanes.gov</a> for the latest on the tropics or any active storms





#### 5-Day Precipitation Forecast & River Flood Status

Note: Even though the image displays 5 days of forecasted rainfall, river forecasts only include 1-2 days of rainfall

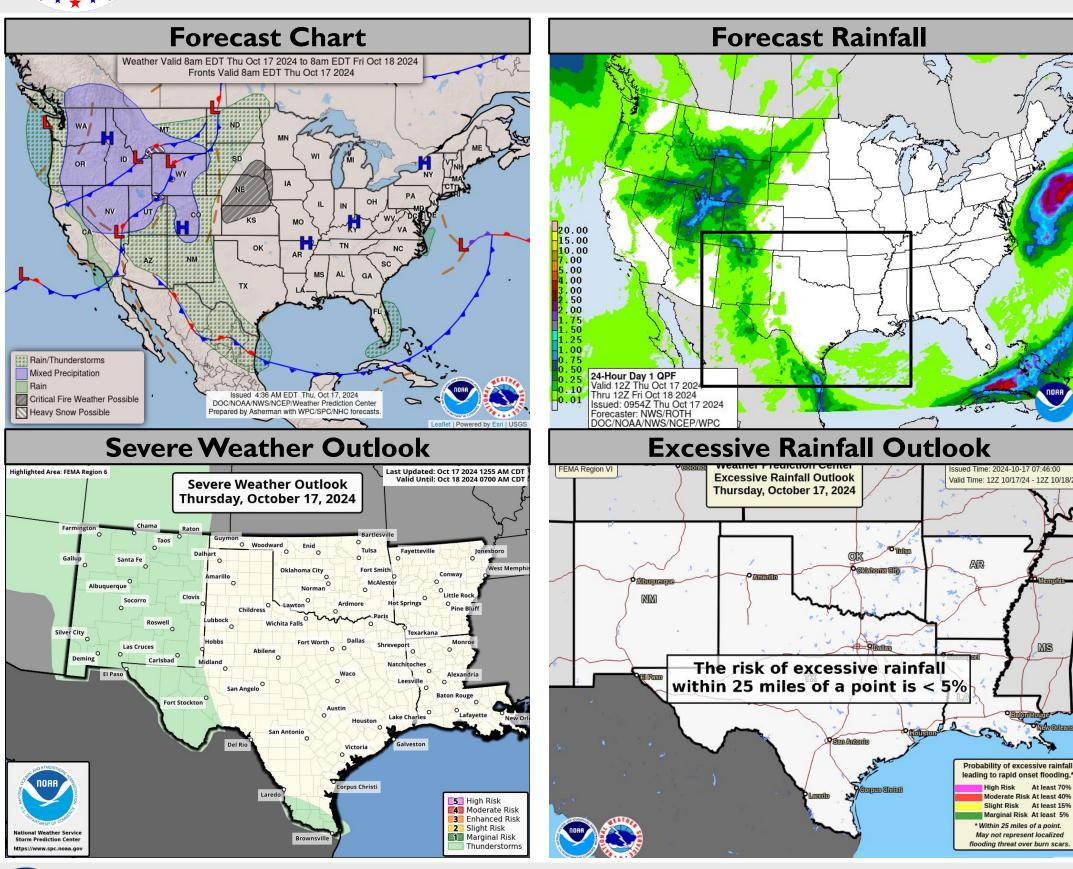


No river flooding expected.





# Today's Weather

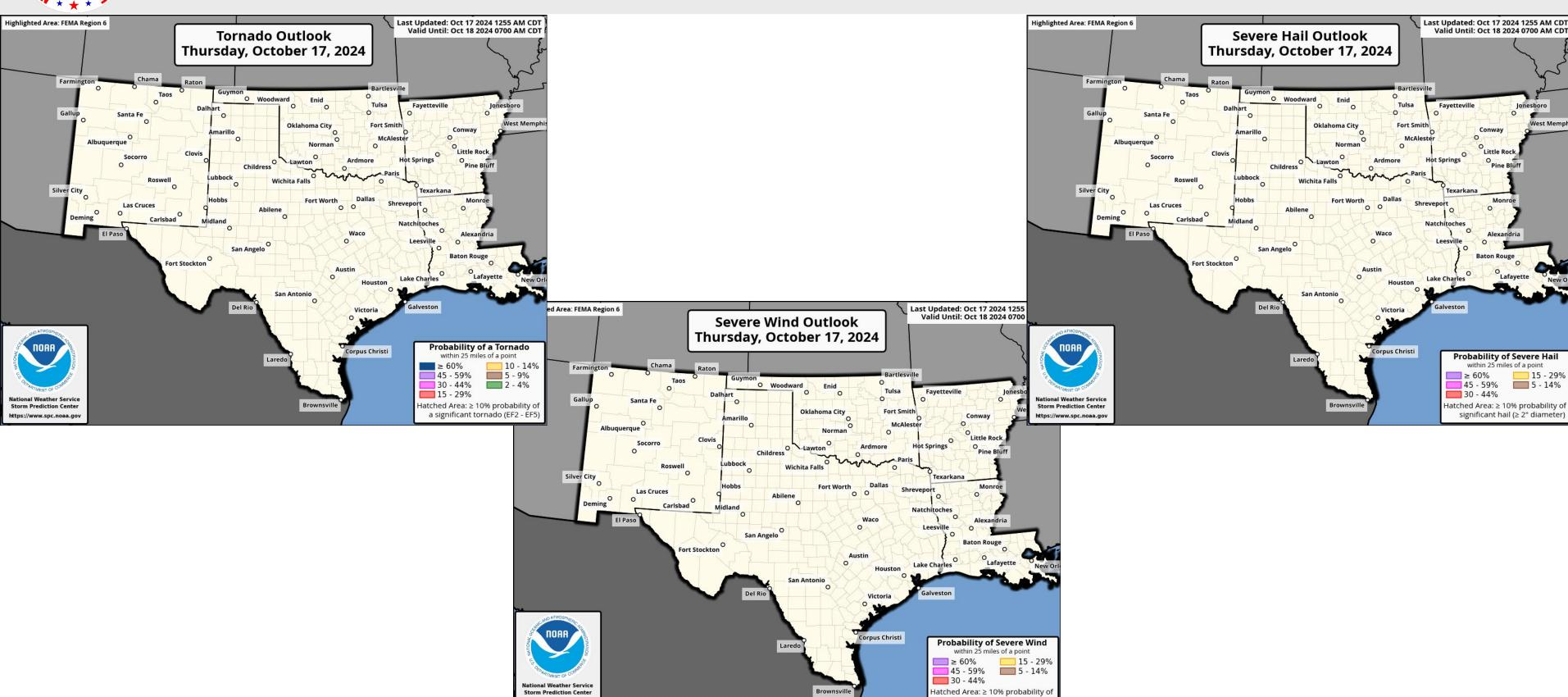


Elevated to critical fire weather conditions in OK,TX.

Frost/Freeze conditions expected in E OK,AR in the morning.



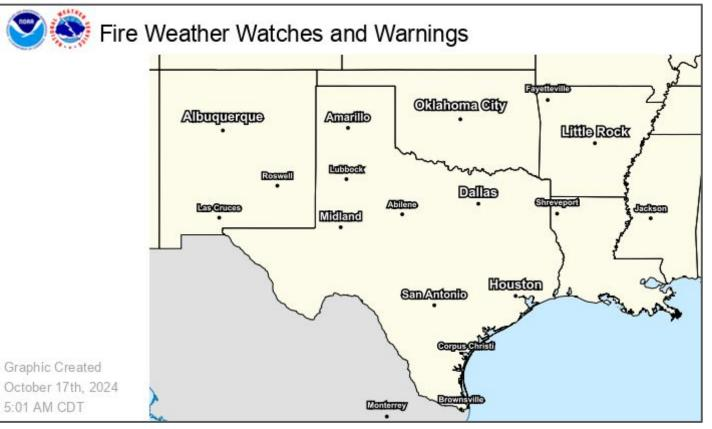
#### Today's Tornado & Severe Wind / Hail Probabilities

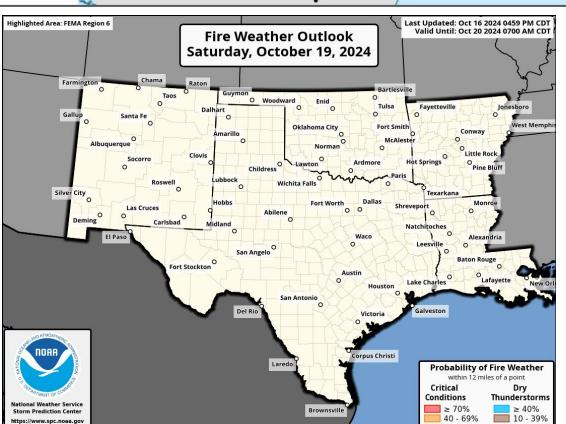


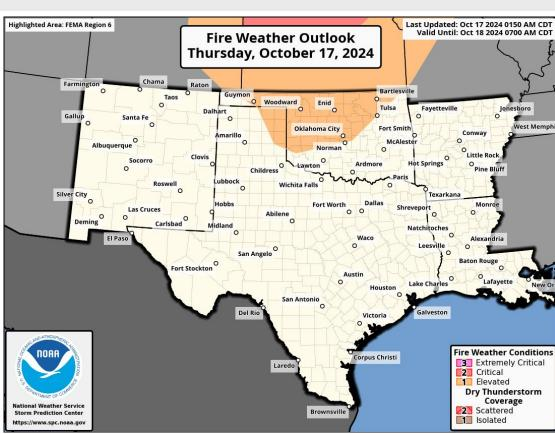


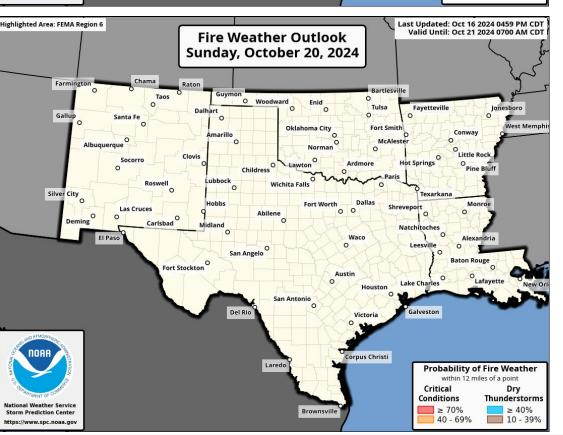


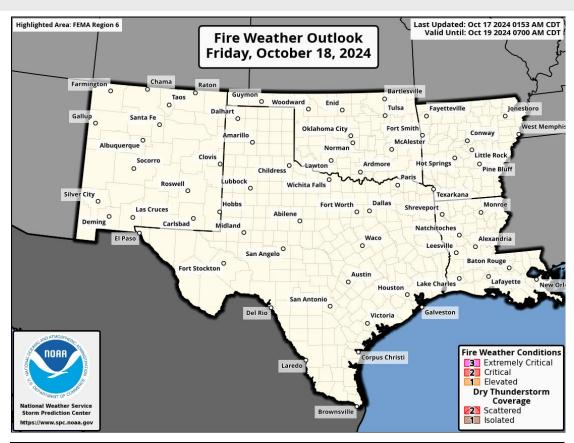
#### Fire Weather Outlooks

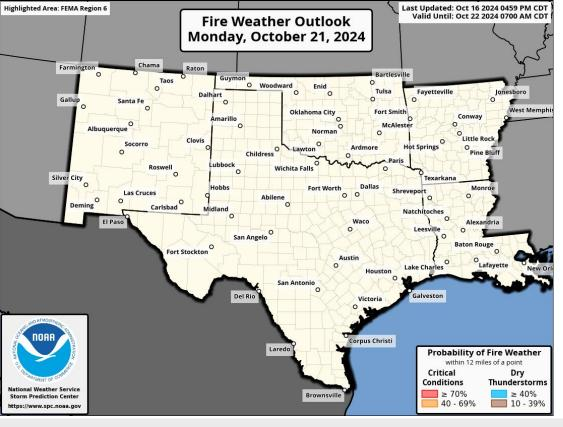








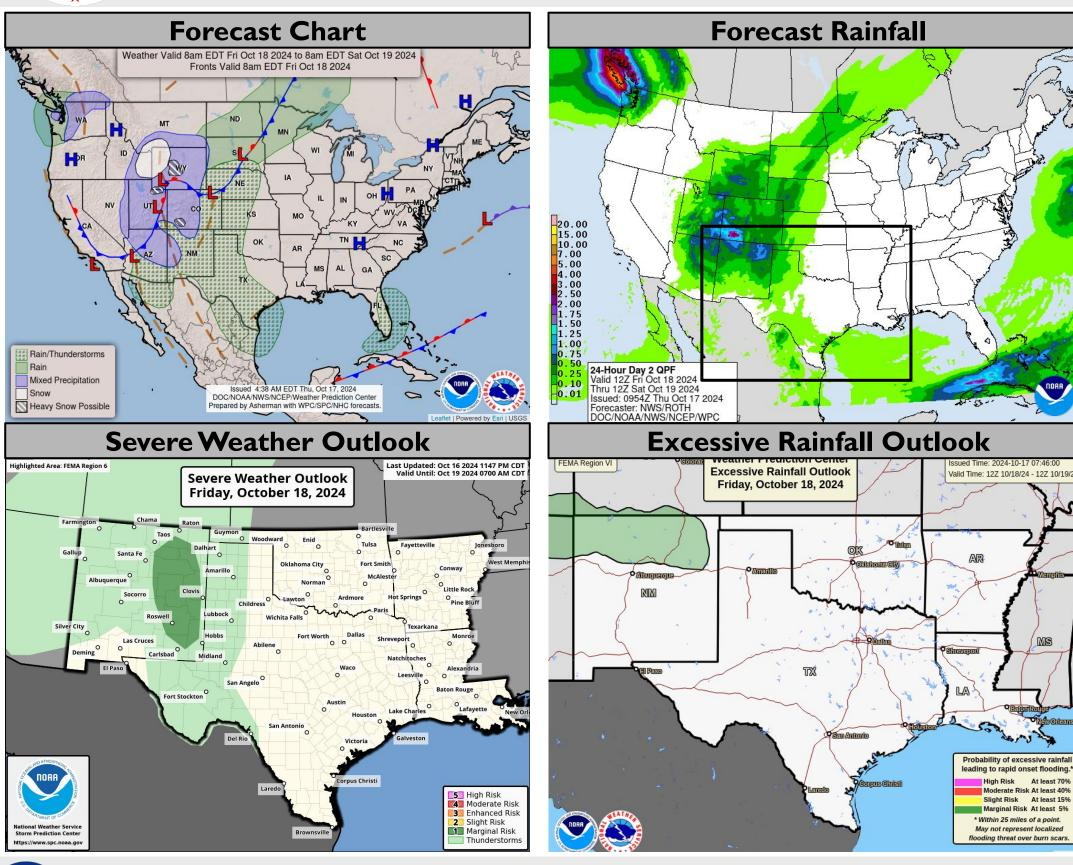








#### Tomorrow's Weather

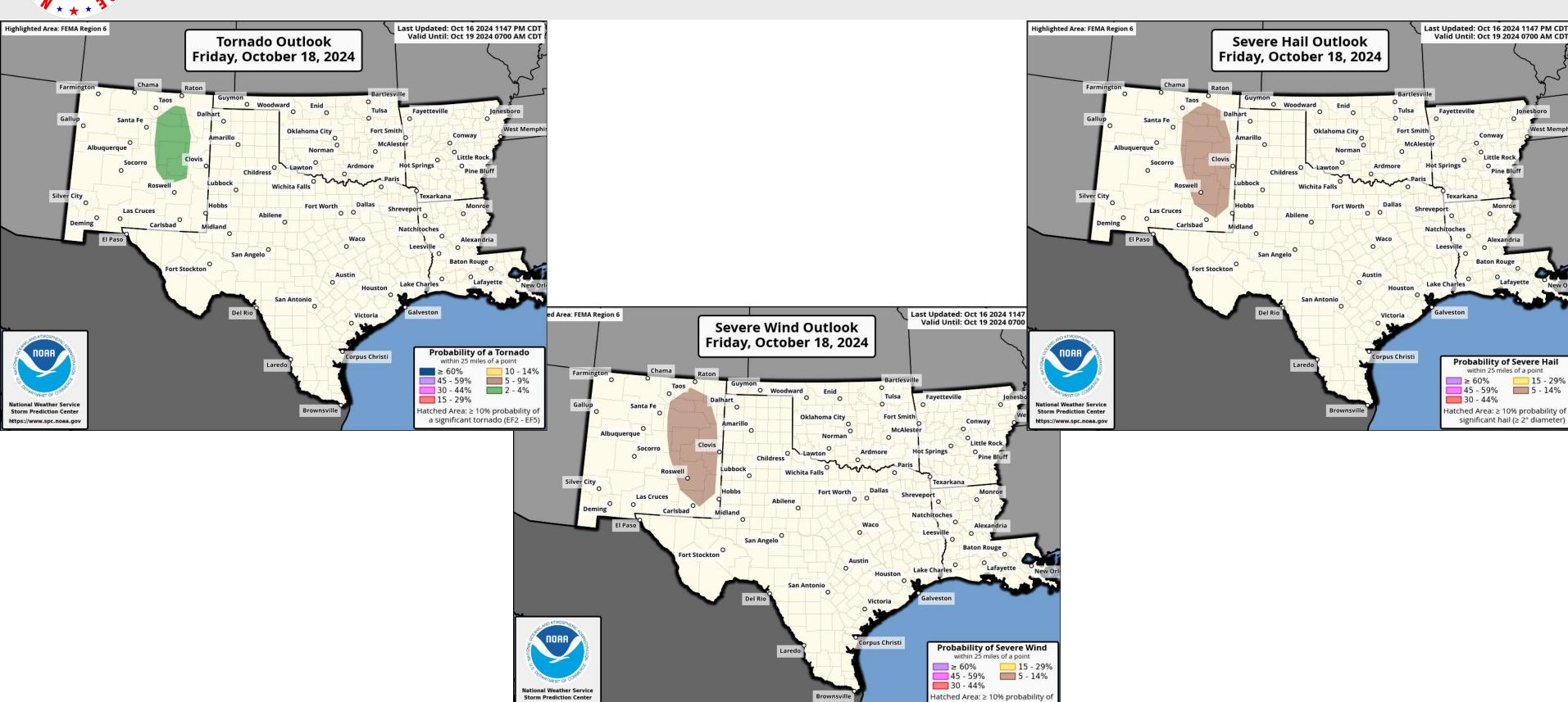


Risk of heavy rainfall leading to flash flooding over N NM, particularly burn scars.

Marginal risk for severe storms in E NM.



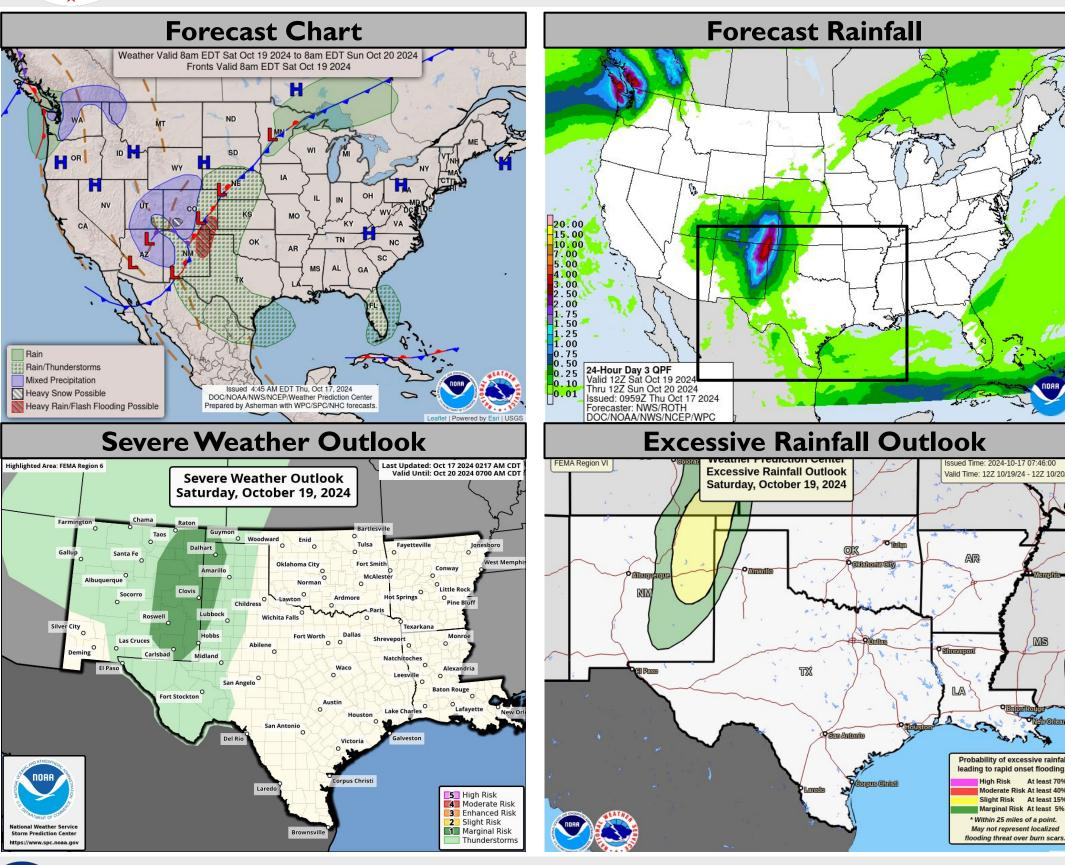
#### Tomorrow's Tornado & Severe Wind / Hail Probabilities







## Saturday's Weather

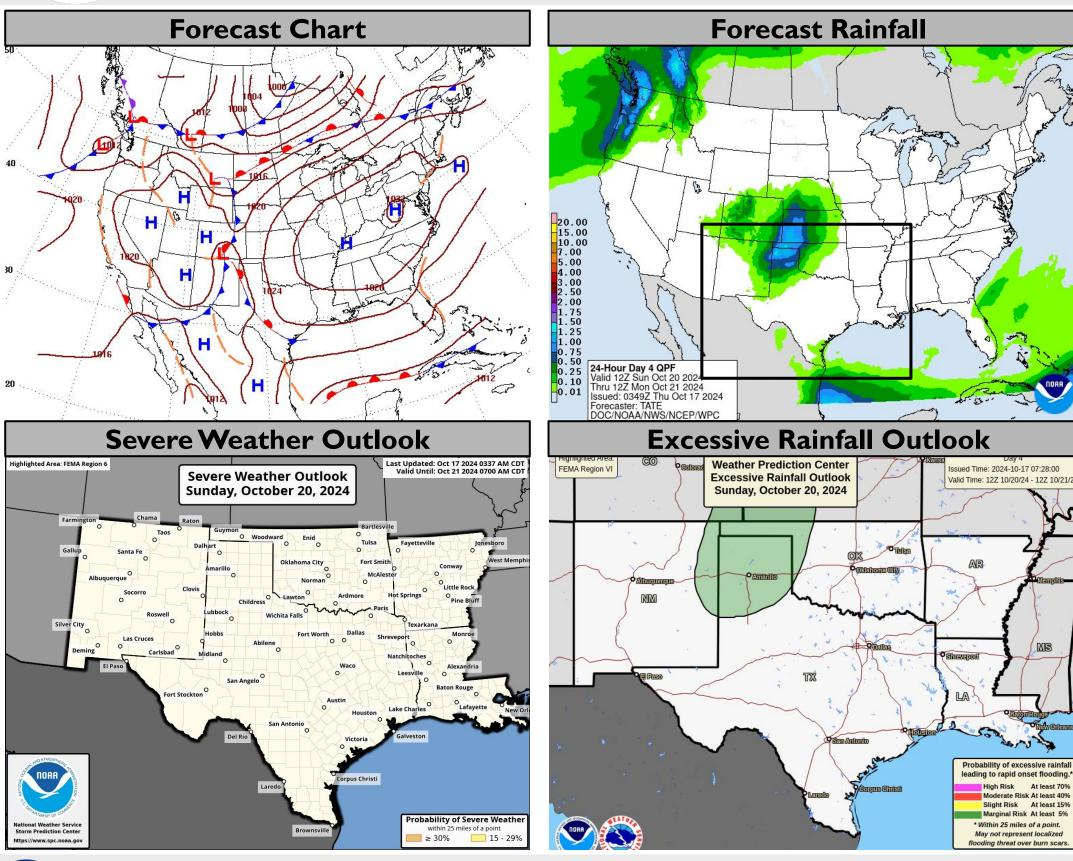


Slight risk of heavy rainfall leading to flash flooding over NE NM, particularly burn scars, and into W OK/TX Panhandles.

Marginal risk for severe storms in E NM,W OK/TX Panhandles.



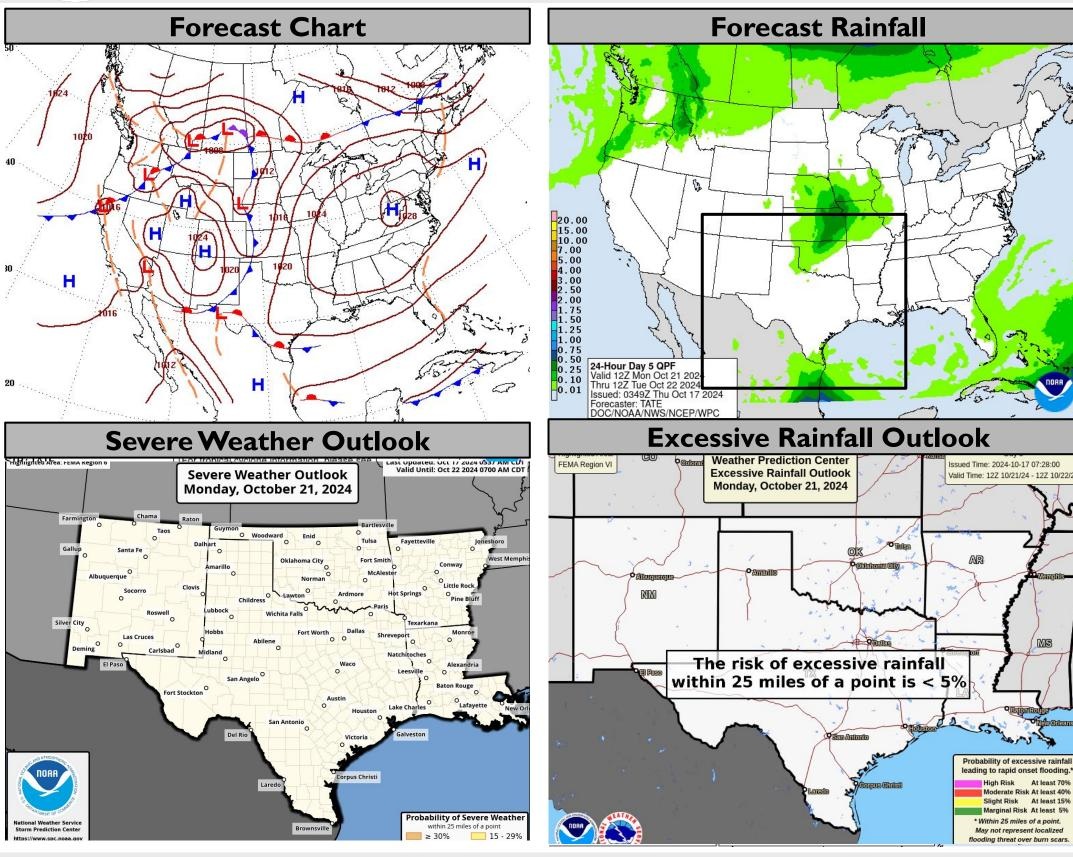
# Sunday's Weather



Risk of heavy rainfall leading to flash flooding over N NM, particularly burn scars, and into OK/TX Panhandles.



# Monday's Weather

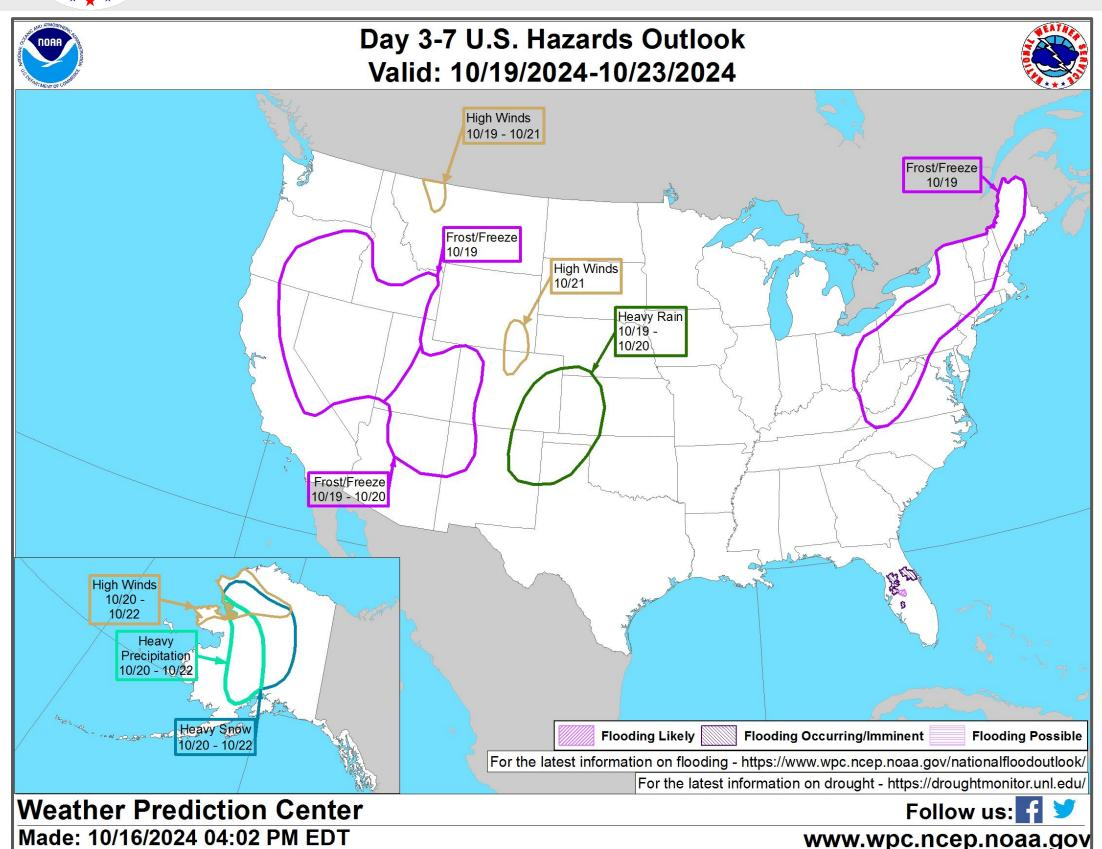


No significant weather expected.





#### "Day 3-7" Hazards Outlook



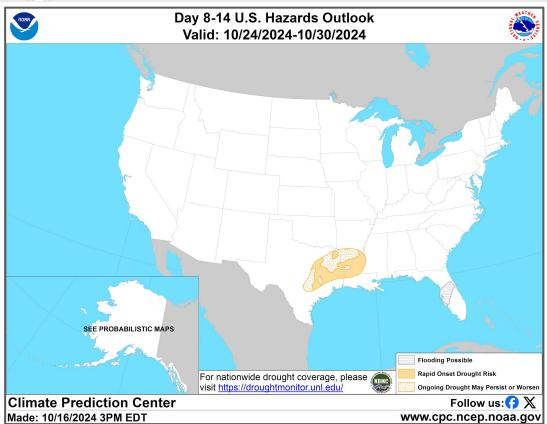
NOTE: These outlooks are issued in the afternoon and only issued on weekdays. Because of that and the fact that these slides are issued in the mornings:

- 1. The "day 3-7" will really be days 2-6
- 2. This slide will be hidden on Mondays and Sundays so the data/information is not too old

For additional information on this outlook go to <a href="https://origin.wpc.ncep.noaa.gov/threats/threats.php">https://origin.wpc.ncep.noaa.gov/threats/threats.php</a>



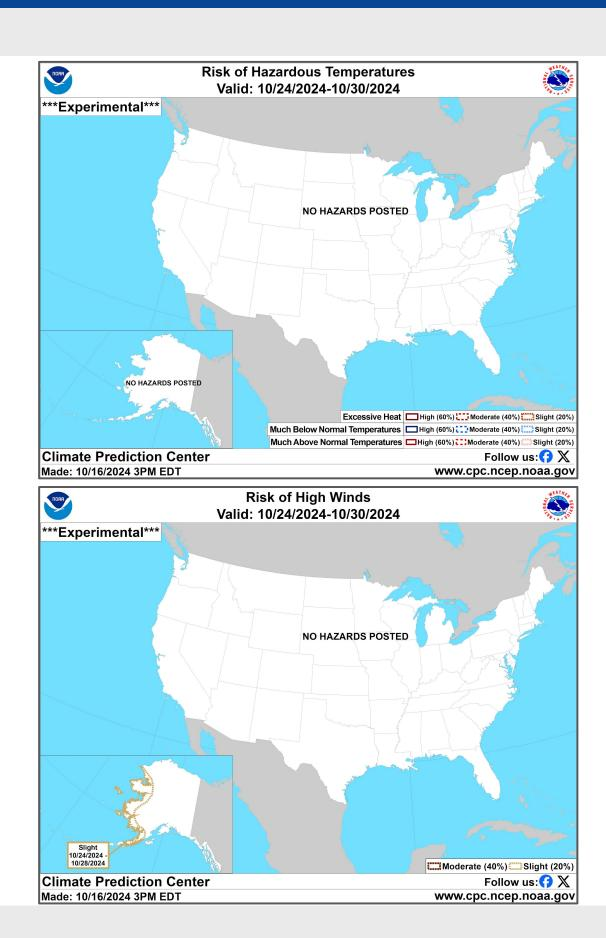
### "Day 8-14" Hazards Outlook

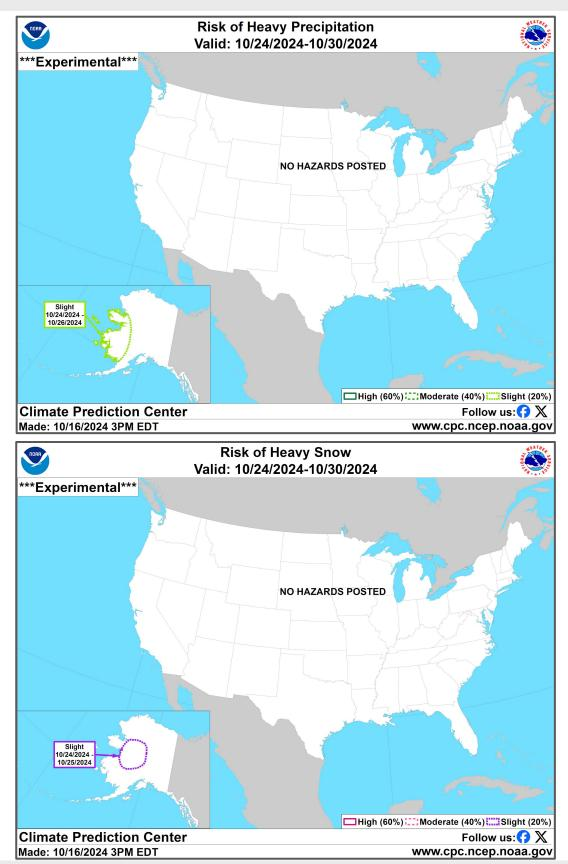


NOTE: These outlooks are issued in the afternoon and only issued on weekdays. Because of that and the fact that these slides are issued in the mornings:

- I. The "day 8-14" will really be days 7-13
- 2. This slide will be hidden on Mondays and Sundays so the data/information is not too old

For additional information on this outlook go to <a href="https://www.cpc.ncep.noaa.gov/products/predictio">https://www.cpc.ncep.noaa.gov/products/predictio</a> <a href="mailto:ns/threats/threats.php">ns/threats/threats.php</a>



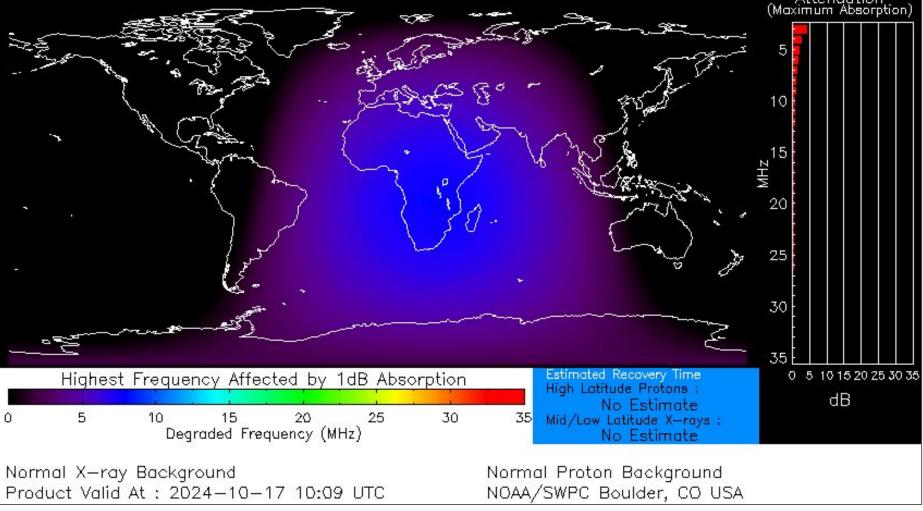







# Space Weather 3-Day Forecast

	Thursday, Oct 17	Friday, Oct 18	Saturday, Oct 19
Geomagnetic Storms	Unsettled (Max Kp = 3)	Active (Max Kp = 4)	Unsettled (Max Kp = 3)
Solar Radiation Storm (S1-S5)	15%	15%	15%
Radio Blackout (R1-R2)	80%	75%	65%
Radio Blackout (R3-R5)	20%	15%	5%



**Space Weather Storm Scales** 

**Latest 3-Day Space Weather Forecast** 





Weather "Threat" Matrix for FEMA Region VI				
Color	Definition	Criteria	Example(s)	
Green	Little to None Safety: Rarely a Direct Threat to Life and Property Impact Potential: Typically Results in Little Inconvenience to Daily Routines	Severe: Marginal Risk from SPC Flooding: Minor flooding expected over localized areas Tropical: None Fire Weather: No Watches/Warnings, fuel moisture above 10% or green up active	Thunderstorms expected over LA this afternoon; a few may produce winds to knock down a few trees  Something that happens almost every day in a particular season such as seabreeze storms in coastal TX	
Yellow	Minor Safety: Rarely a Direct Threat to Life and Property Impact Potential: Typically Results in Some Inconvenience to Daily Life	Severe: Slight Risk from SPC Flooding: Nuisance flooded expected for a widespread area, or Minor flooding expected over isolated areas Tropical: A weak tropical wave expected to move towards or near any coastline Fire Weather: Red Flag Watches/Warnings and/or SPC outlines enhanced or critical fire outlook	<ul> <li>2-3 inches of rainfall expected over central AR today and tonight; some mino (brief) street flooding possible</li> <li>Scattered severe storms possible, one or two tornadoes expected, along with reports of strong winds/wind damage and ~1" hail</li> </ul>	
Orange	Moderate Safety: Often Threatening to Life and Property, Some Damage Unavoidable Impact Potential: Typically Results in Minor Disruption to Daily Life	Severe: Enhanced Risk from SPC Flooding: Minor flooding expected over a widespread area (including urban locations), or Moderate flooding expected over isolated areas Tropical: A Tropical Storm expected to move towards or near any coastline Fire: Critical fire outlook for more than 2 consecutive days, Warnings for 2 or more consecutive days, D3-D4 drought conditions	<ul> <li>A snow/sleet mix is expected to move through or near the DFW area tomorrow morning; travel impacts likely</li> <li>Numerous severe storms possible, a few tornadoes possible along with several reports of wind damage along with damaging hail</li> <li>Some large fires reported, burn bans advertised, critical conditions expected</li> </ul>	
Red	Major Safety: Extensive Property Damage Likely, Life Saving Actions Also will be Needed Impact Potential: Will likely result in Large Disruption to Daily Life	Severe: Moderate Risk from SPC Flooding: Moderate flooding expected over a widespread area (including urban locations) Tropical: A Hurricane expected to move towards or near any coastline Fire: Large areas of critical conditions for 2 or more days, Warnings for 3 or more days, Severe to extreme drought	<ul> <li>A Category 1 hurricane will be moving towards the NW Gulf in the next few day.</li> <li>Widespread severe storms likely, strong tornadoes, widespread wind damage, and destructive hail</li> <li>Large fires ongoing throughout the area with critical fire weather conditions expected to continue</li> </ul>	
Purple	Extreme Safety: Property Damage Unavoidable, Immediate Action to Save Life will be Needed Impact Potential: Typically Results in Long-Lived Widespread Major Disruption to Daily Life	Severe: High Risk from SPC Flooding: Major flooding expected over a widespread area (including urban locations) Tropical: A Major Hurricane (Cat3 or greater) expected to move towards or near any coastline Fire: Large area of critical conditions for 2 or more days, Warnings for 3 or more days, Long term (months) of severe to extreme drought	<ul> <li>A Category 4 hurricane is headed toward:         the SE LA; major storm surge, flooding         and damaging winds anticipated to begin         tomorrow</li> <li>Widespread severe storms expected,         tornado outbreak probable with long-         lived, very widespread and particularly         intense storms</li> </ul>	

Criteria for the color codes in this briefing is to the left, please provide any feedback to

sr-srh.roc@noaa.gov



#### **National Weather Service**

Southern Region Headquarters Regional Operations Center Fort Worth, TX



Phone: (682) 703-3747



Facebook: NWSSouthern



E-mail: sr-srh.roc@noaa.gov



**Twitter:** NWSSouthern



Web: www.weather.gov/srh