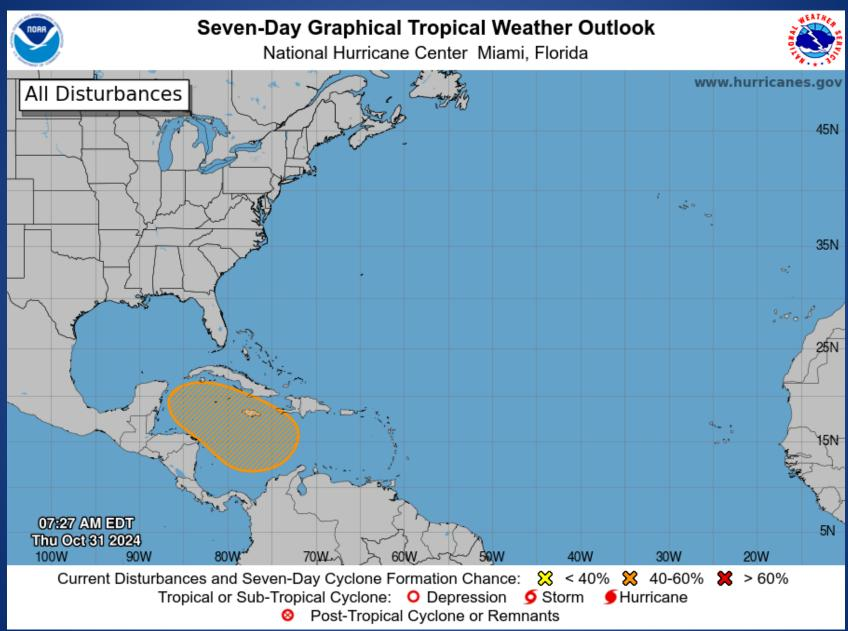
#### Texas Division of Emergine Sterran Handred Ochitree Lepont Management Texas Starse Office Lepont Starse Starse Office Starse Office Lepont Starse Starse Office Sta



#### **Tropical Weather Awareness**



### Incidents Reported to the State Operations Center (last 24 hours)

DATE	SUBJECT	LOCATION
10/30/24	Update Report #3 of the Maley Fire	Throckmorton County
10/30/24	Final Report of a Boil Water Notice	Rusk County
10/30/24	Final Report of the Boil Water	Wood County
10/30/24	Final Report of a Boil Water Notice Van Zandt County	
10/30/24	Final Report of the Maley Fire Throckmorton Coun	
10/30/24	Initial Report of a Wildfire Wichita County	
10/30/24	Update Report of the Clara Fire Wichita County	
10/30/24	Initial Report of the Bootville Fire Caldwell County	
10/30/24	Final Report of the Western Front FireCherokee County	
10/30/24	Update Report #2 of the Clara Fire	Wichita County
10/30/24	Initial Report of the Airport Fire Potter County	
10/30/24	Update Report of the Airport Fire Potter County	
10/30/24	Update Report of the Bootville Fire Caldwell Fire	

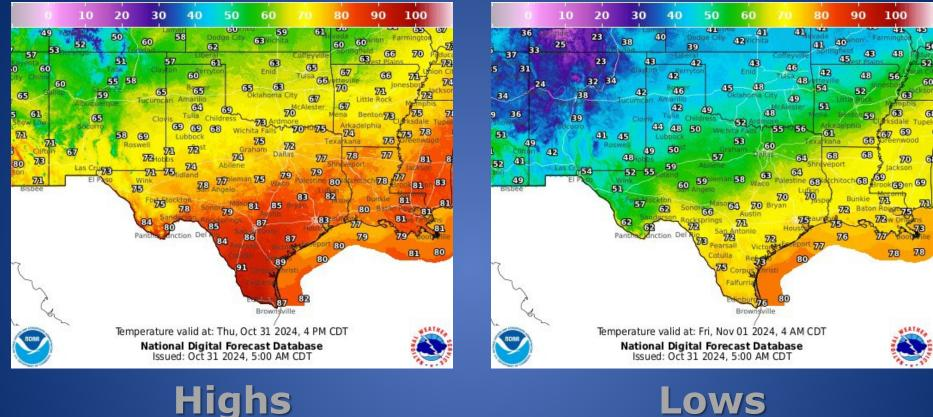
### Incidents Reported to the State Operations Center (last 24 hours)

DATE	SUBJECT	LOCATION
10/30/24	Final Report of the Airport Fire	Potter County
10/30/24	Initial Report of a Gas Leak	Smith County

#### Informational Products Distributed by the State Operations Center

DATE	SUBJECT	
10/30/24	NWS Corpus Christi: High Risk of Rip Currents Now in Effect	
10/30/24	NWS Fort Worth: Strong to Severe Storms Late Today-Tonight, Active Pattern Through the Weekend	
10/31/24	NWS El Paso, TX/Santa Teresa, NM: NWS Weather Hazards Outlook - October 31st, 2024	
10/31/24	NWS Brownsville: Dangerous Currents for Swimmers Along the Lower Texas Barrier Islands into Tonight	
10/31/24	NWS Corpus Christi: Coastal Flood Advisory	
10/31/24	Daily NWS Threat Brief for FEMA Region 6	

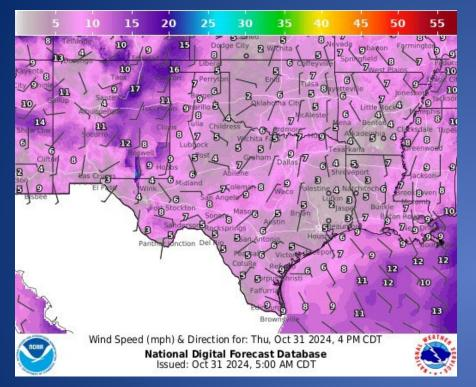
# Weather Forecast



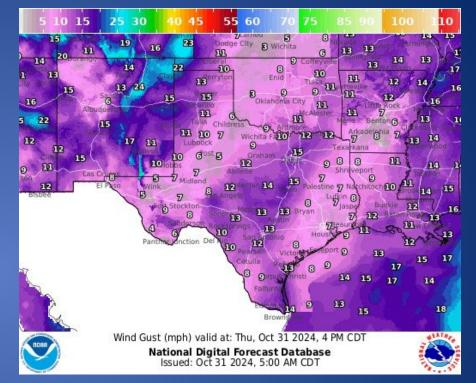
Lows

a

# Weather Forecast

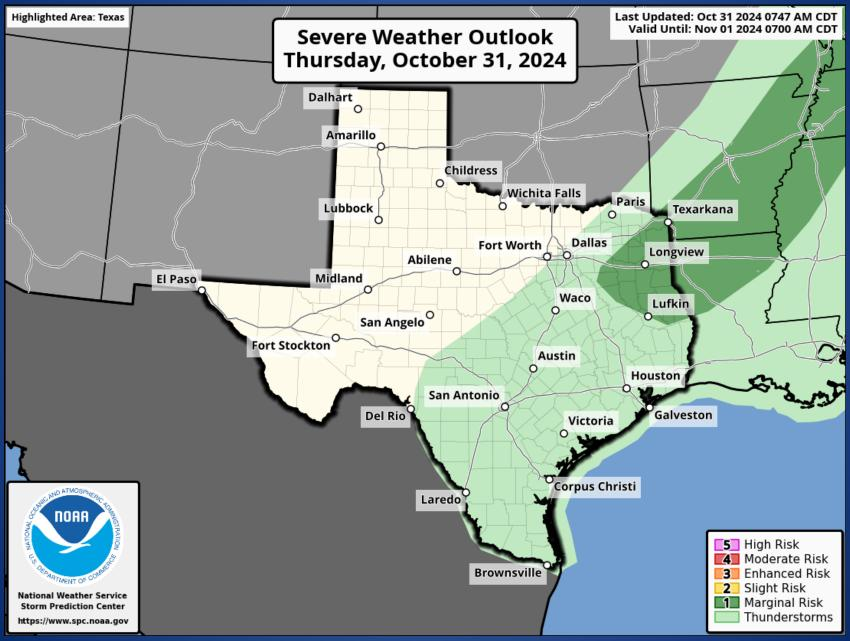


#### Wind Speeds



Gusts

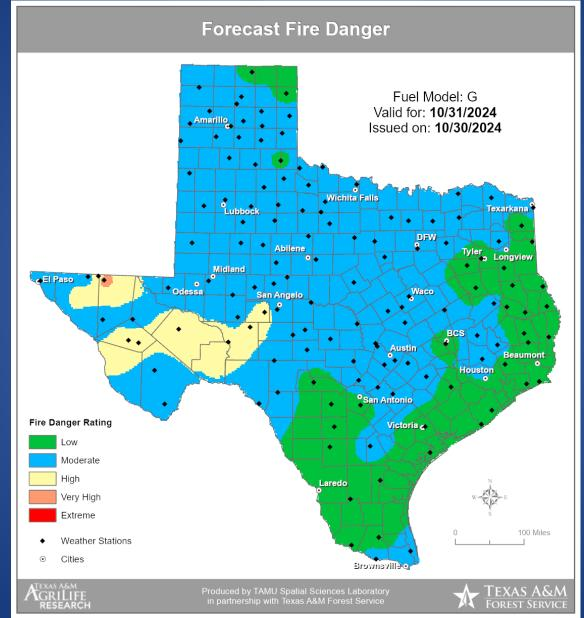
# **Hazardous Weather**



## Weather Warnings/Advisories Issued

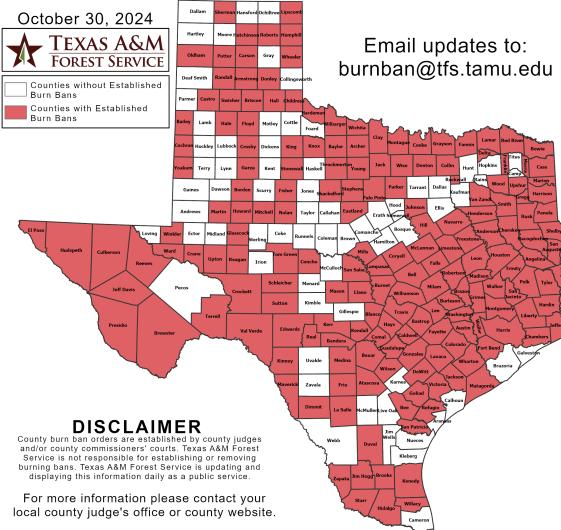
DATE	WARNING TYPE	LOCATION
10/30/24	Freeze Warning	Bailey, Castro, Lamb and Parmer Counties

# **Fire Danger Forecast**



# Burn Ban

#### **OUTDOOR BURN BANS**



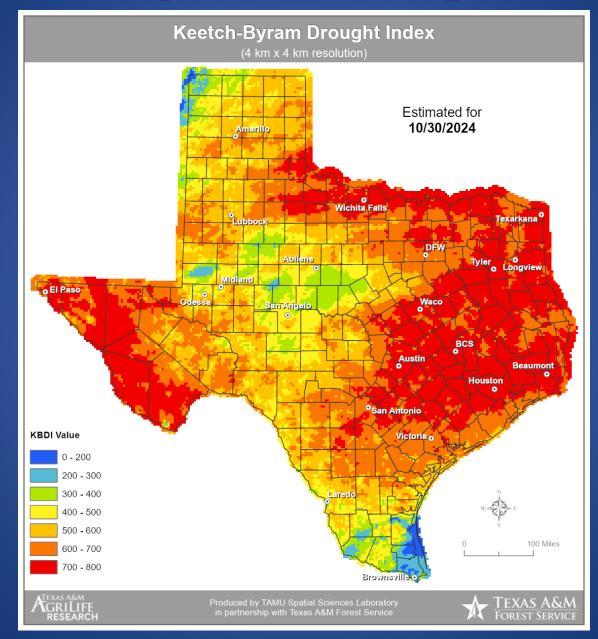
#### **Counties with Burn Bans: 184**

Gonzales Anderson Angelina Gravson Archer Gregg Armstrong Grimes Atascosa Guadalupe Austin Hale Bailev Hall Bandera Hardeman Bastrop Hardin Baylor Harris Harrison Bee Bell Hays Hemphill Bexar Henderson Blanco Borden Hidalgo Bowie Hill Brazos Houston Brewster Howard Briscoe Hudspeth Brooks Hutchinson Burleson Jack Burnet Jackson Caldwell Jasper Carson Jeff Davis Cass Jefferson Castro Jim Hogg Chambers Johnson Cherokee Kendall Childress Kenedy Clav Kerr Cochran King Collin Kinnev Colorado Knox Comal Lamar Concho Lampasas Cooke La Salle Coryell Lavaca Crane Lee Crockett Leon Crosby Liberty Culberson Limestone Delta Lipscomb Denton Llano DeWitt McLennan Dimmit Madison Donley Marion Duval Martin Eastland Mason Edwards Matagorda El Paso Mayerick Falls Medina Fannin Milam Fayette Mills Fisher Mitchell Floyd Montague Fort Bend Montgomery Franklin Morris Freestone Nacogdoches Yoakum Frio Navarro Garza Newton Glasscock Nolan Goliad Oldham

Orange Palo Pinto Panola Parker Polk Potter Presidio Randall Reagan Real Red River Reeves Refuaio Roberts Robertson Rockwall Rusk Sabine San Augustine San Jacinto San Patricio San Saba Schleicher Shackelford Shelby Sherman Smith Starr Stephens Stonewall Sutton Swisher Terrell Throckmorton Tom Green Travis Trinity Tyler Upshur Upton Val Verde Van Zandt Victoria Walker Waller Ward Washington Wharton Wheeler Wichita Wilbarger Willacv Williamson Wilson Winkler Wise Wood Young Zapata

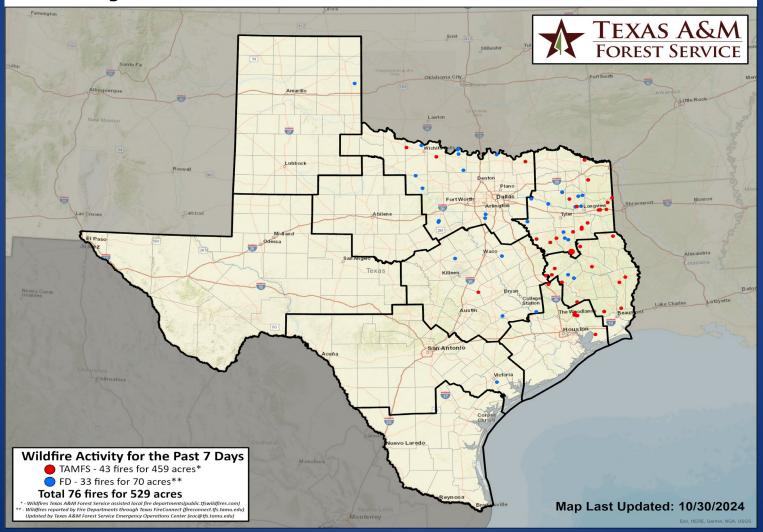
**RED FLAG WARNINGS: www.weather.gov** Additional map formats available at https://tfsweb.tamu.edu/Burnbans/

# **Keetch-Byram Drought Index**



# Fire Activity (\*Last 24 Hours)

Report of 551 (+13) fires and 1,281,075 (+218) acres have been burned this year. There are 184 (+3) counties with burn bans. The Keetch–Byram Drought Index list contains 240 (+1) counties with an average over 400.



# Training

DATES		TITLE	COURSE	LOCATION
10/28/24	11/01/24	ncident Command System (ICS) Curricula (Train-the-Trainer) G-449		Houston
10/28/24	10/31/24	/24 NIMS ICS All-Hazards Operations L-958 A Section Chief Course		Austin
10/29/24	10/31/24	/24Intermediate Incident Command System for Expanding IncidentsG-300Corpus Chr		Corpus Christi
10/29/24	24 10/31/24 Preventative Radiological/Nuclear PRNDOR Midland		Midland	
		Advanced Incident Command System for Complex Incidents	G-400	Mission

# **Statewide Significant Events**

DATES		LOCATION	EVENT
10/25/24	11/03/24	Houston	International Quilts Market & Festival