



Prepared by Melissa Beat

FEMA Region 6 Weather Threat Briefing

Monday, November 04, 2024

Disclaimer: The purpose of this briefing is to provide a <u>Regional</u> weather threat assessment and is meant as a general overview. County/Parish decision makers should consult their local NWS forecast offices for the latest detailed, local weather information.

To find your local NWS forecast office, go to <u>www.weather.gov/srh</u>.



- Slight to enhanced risk for severe storms over OK, WAR, N/E/Cntl TX today. Threats include hail, damaging winds and a few strong tornadoes.
- Slight risk of excessive rainfall/flash flooding over E OK, W AR, NW LA, NETX today. Marginal risk for excessive rainfall Tuesday over E AR, LA and E TX.
- Snow in NM, WTX/OK Panhandles today bring minor impacts to travel.
- Next storm system will bring chances of snow to the mountains of N NM Wed/Thu and marginal risk for heavy rainfall over OK and NTX on Thursday/Friday.
- Tropical Weather:
 - PTC 18 in the Caribbean is expected to strengthen and move into the Gulf of Mexico by mid-week.
 Significant impacts are not expected for FEMA 6 but will monitor LA late week.
 - A system near the southern Bahamas has a low chance of development (20% in 7 days). No impacts to FEMA 6.





FEMA Region 6 Threat Matrix

Next 5 Days

Monday, Nov 4	Tuesday, Nov 5	Wednesday, Nov 6	Thursday, Nov 7	Friday, Nov 8
OK, WAR, N/NETX WAR, N/Cntl/ETX	ETX, LA, SE AR			
E OK,W AR, NETX, NW LA	ETX, LA, EAR		OK, NTX	OK, NW/Panhandle TX
				LA
N NM,W OK/TX Panhandles		N NM	N NM	
ОК				
	OK,WAR, N/NETX WAR, N/Cntl/ETX E OK,WAR, NETX, NW LA N NM,W OK/TX Panhandles	OK,WAR, N/NETX WAR, N/Cntl/ETX E OK,WAR, NETX, NW LA N NM,W OK/TX Panhandles	OK, WAR, N/NETX WAR, N/Cntl/ETX E OK, WAR, NETX, NW LA ETX, LA, SEAR NNM, WOK/TX Panhandles	OK, W AR, N/NETX W AR, N/Cntl/ETX E OK, W AR, NETX, NW LA ETX, LA, EAR OK, NTX N NM, W OK/TX Panhandles N NM N NM N NM

Threat levels are based on FEMA Region 6 criteria. State or local threat level criteria may differ.
For more details on the colors in the threat matrix refer to the last slide in this briefing.

	-				
Risk Levels	Little to None	Minor	Moderate	Major	Extreme

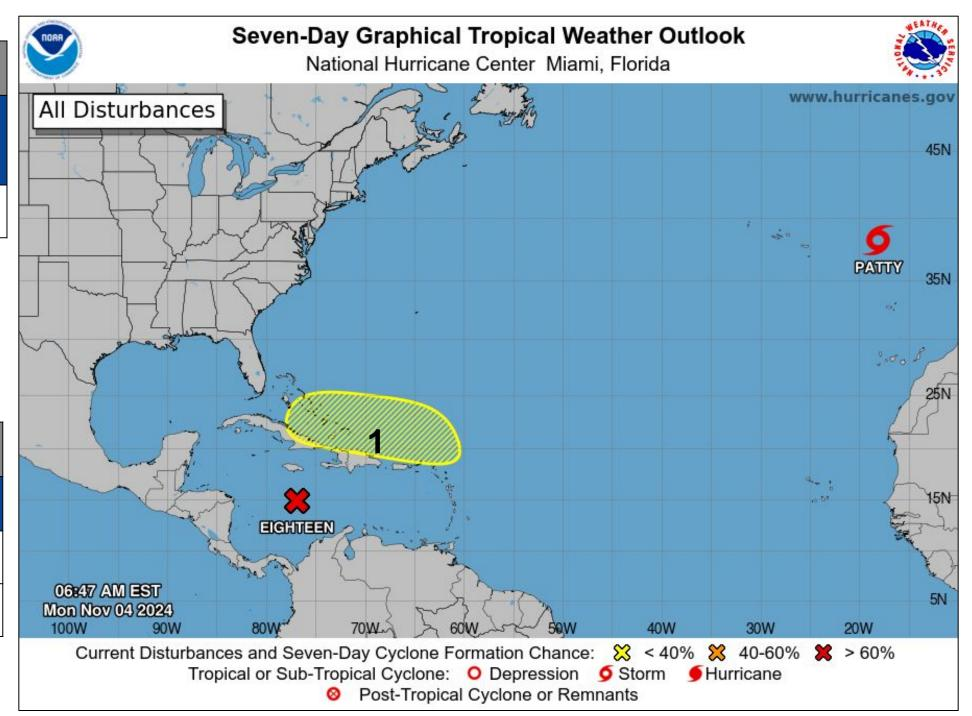




Tropical Weather Outlook – Atlantic/Gulf

Areas of Possible Development			
Area Chance of Development		Potential Impacts to FEMA 6	
1	Low	None	

Active Tropical Cyclones			
Storm Potential Impacts to FEMA 6			
Patty	None		
PTC 18	Minor impacts to LA late week possible		



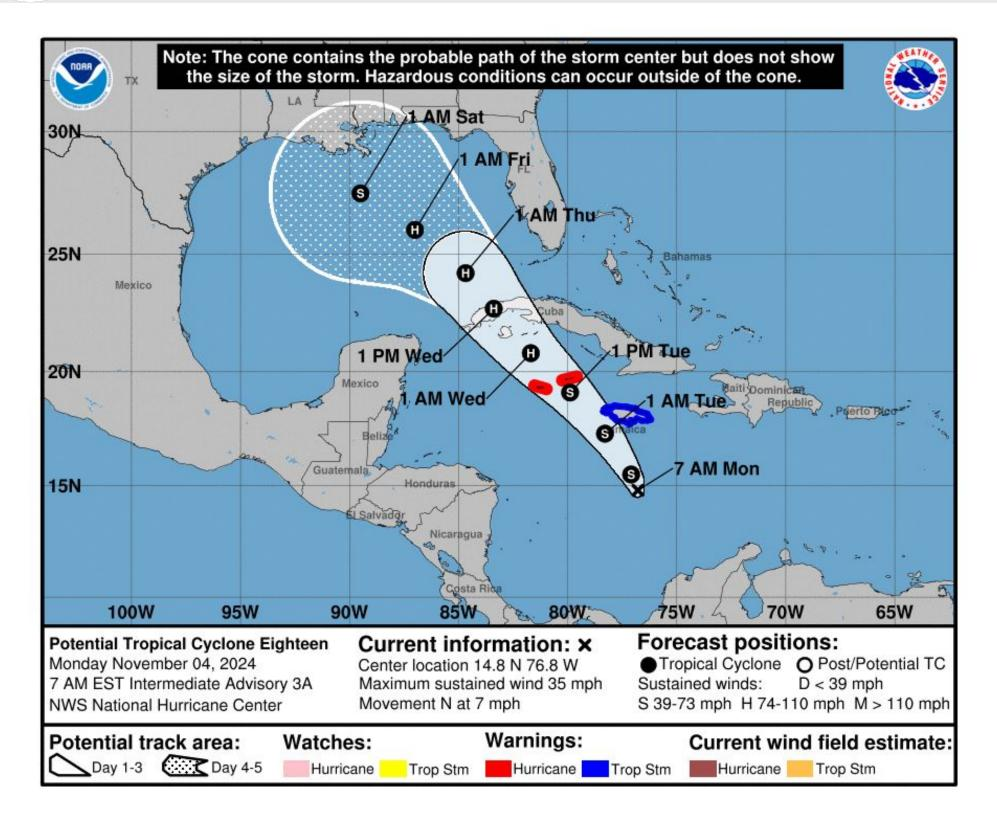
See http://www.hurricanes.gov for the latest on the tropics or any active storms





PTC 18

See http://www.hurricanes.gov for the latest on the tropics or any active storms

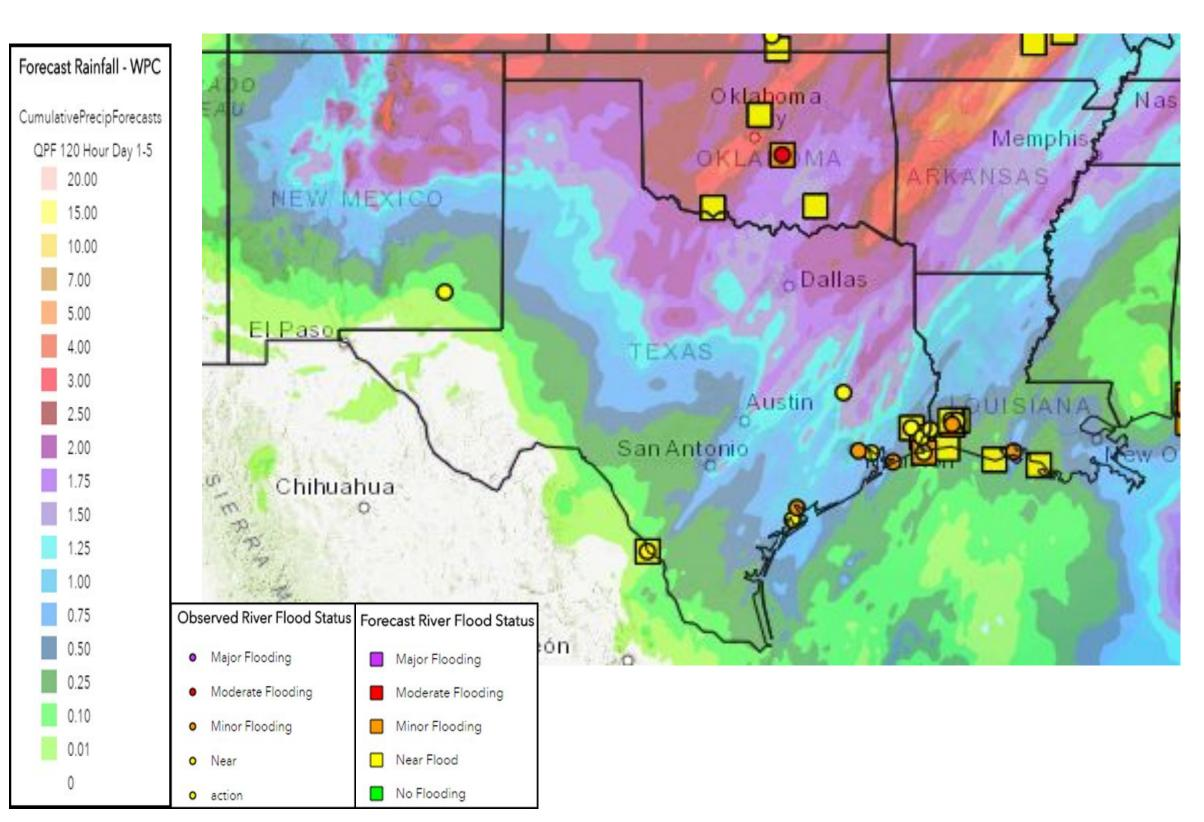


Monitoring for impacts along the LA coast late week.



5-Day Precipitation Forecast & River Flood Status

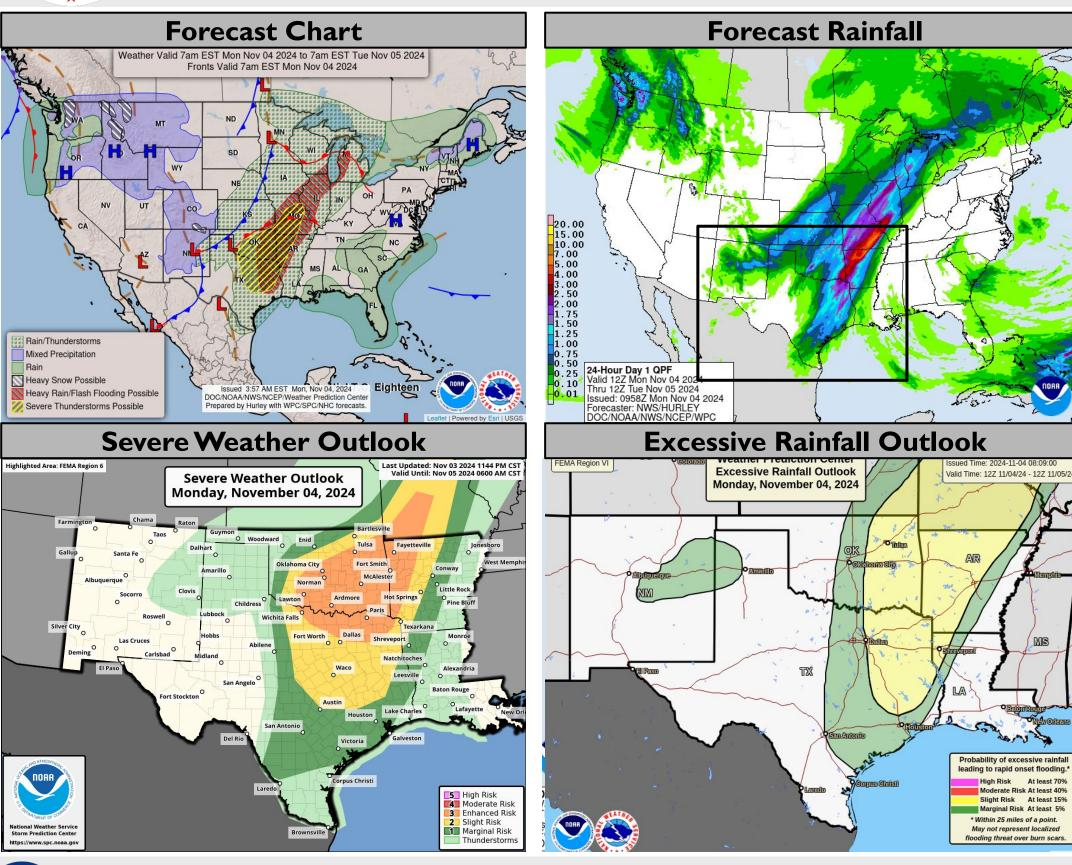
Note: Even though the image displays 5 days of forecasted rainfall, river forecasts only include 1-2 days of rainfall



Moderate river flooding over OK with only rural areas affected.



Today's Weather



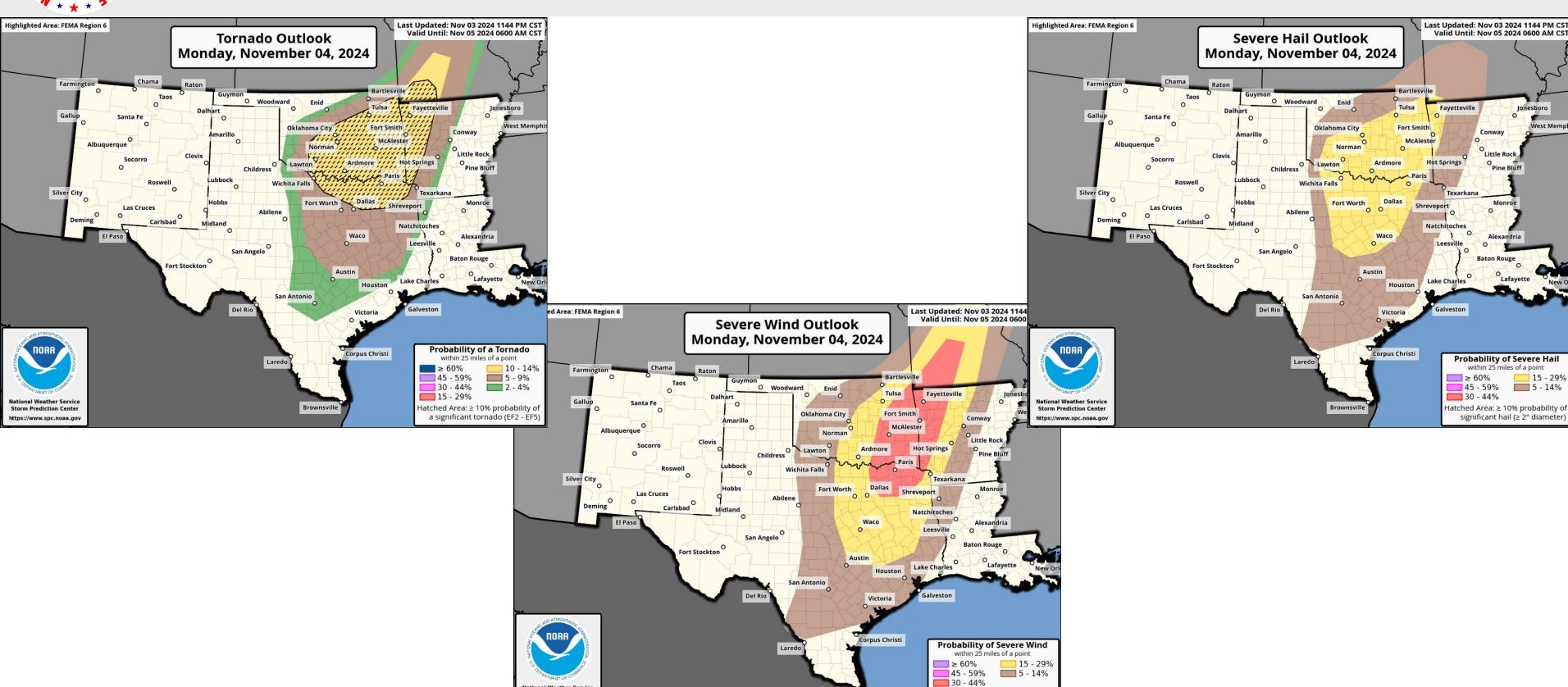
Slight to enhanced risk for severe storms across OK, WAR, eastern half of TX

Slight risk for excessive rainfall/flash flooding over E OK, NETX, NW LA,W AR.

Snow may bring minor impacts to travel in NM and WTX/OK Panhandles.



Today's Tornado & Severe Wind / Hail Probabilities



Hatched Area: ≥ 10% probability o



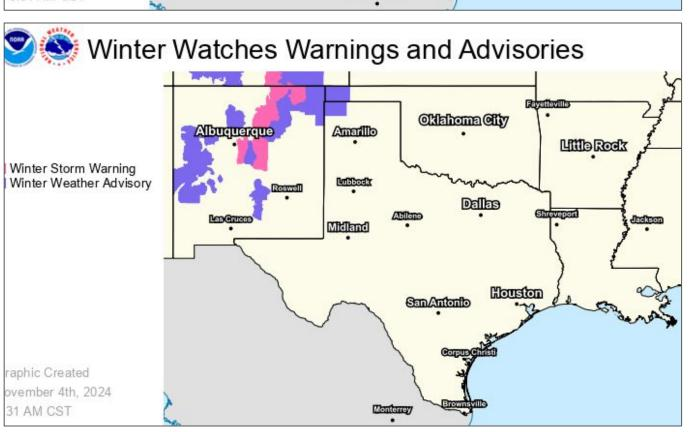
Watches, Warnings, and Advisories

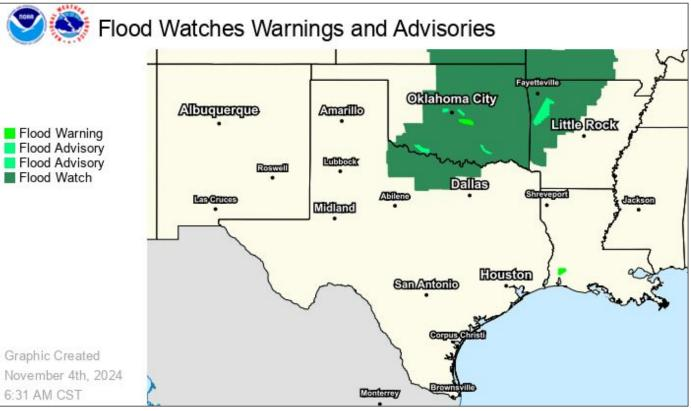
Wind, Severe, Winter, and Flood Hazards





Flood Watch through this afternoon over OK, NW AR and NW TX.
Winter Storm Warning & Winter Weather
Advisories for NM, W
TX/OK Panhandles.



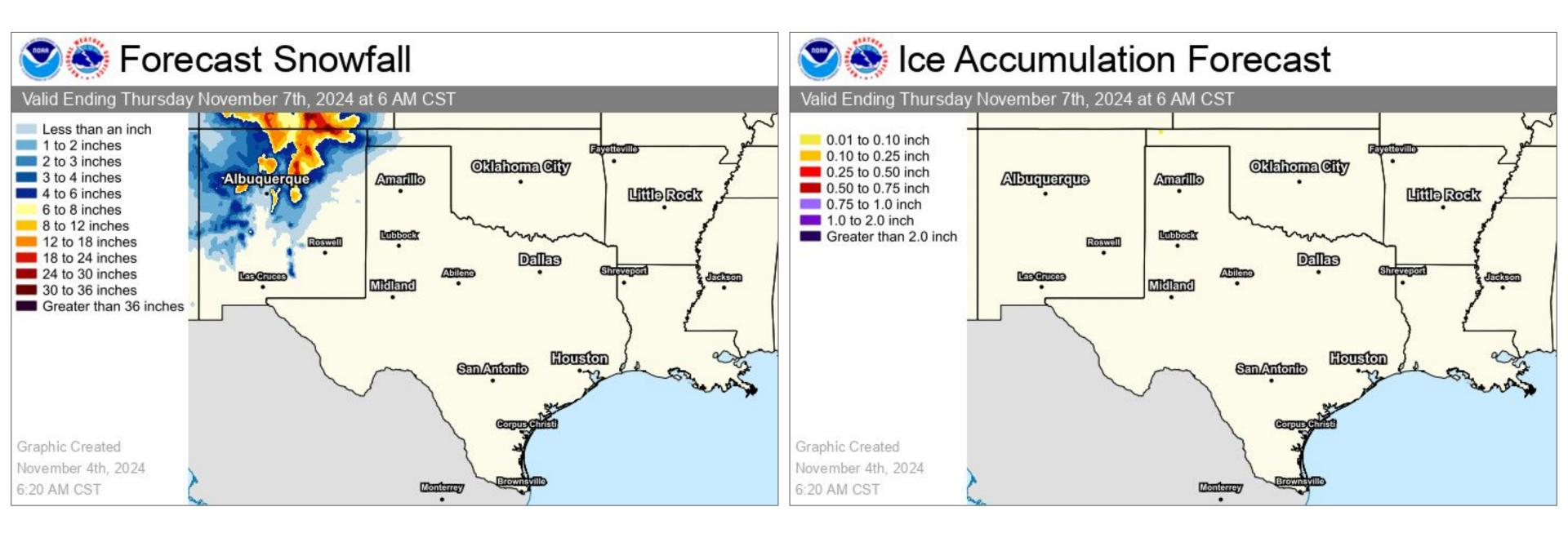






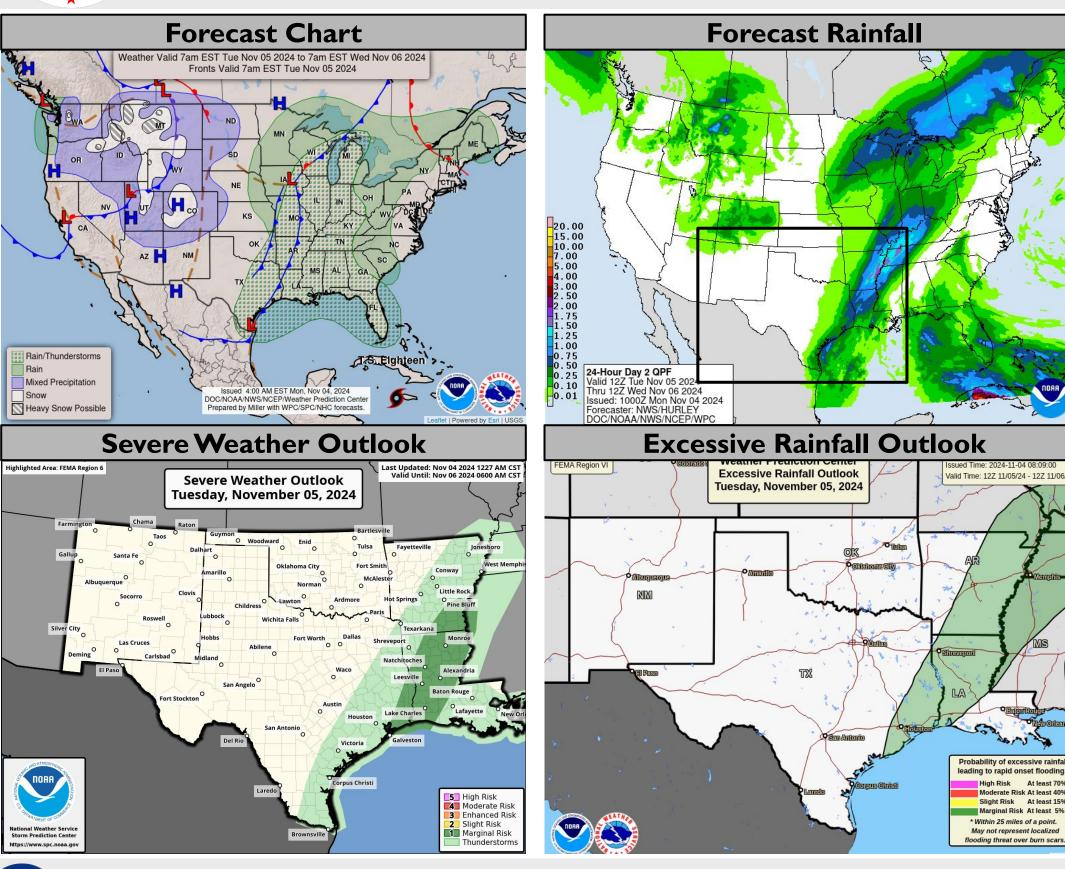
Winter Weather

Through the next 3 days





Tomorrow's Weather

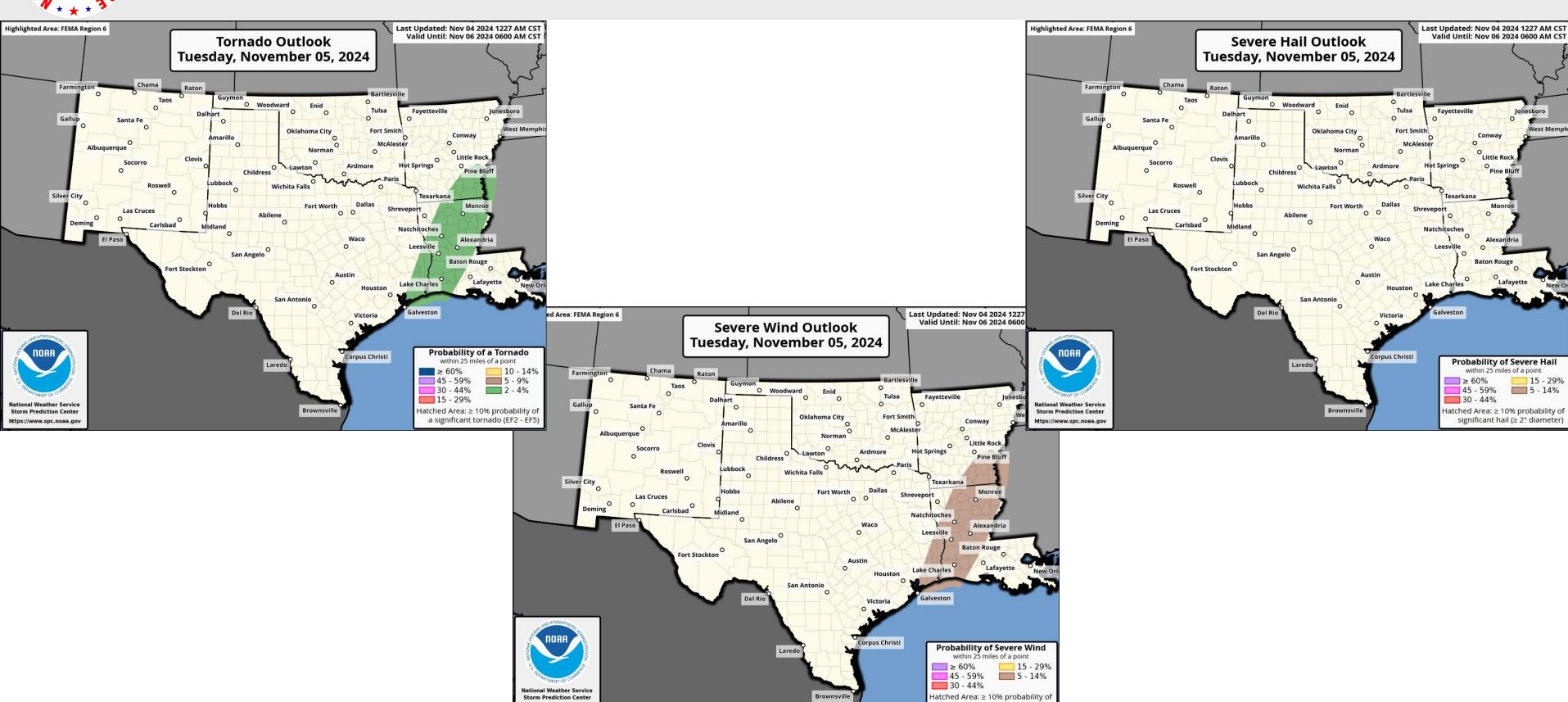


Marginal risk for excessive rainfall/flash flooding over EAR, ETX, LA.

Marginal risk for severe storms over SEAR, ETX, LA.

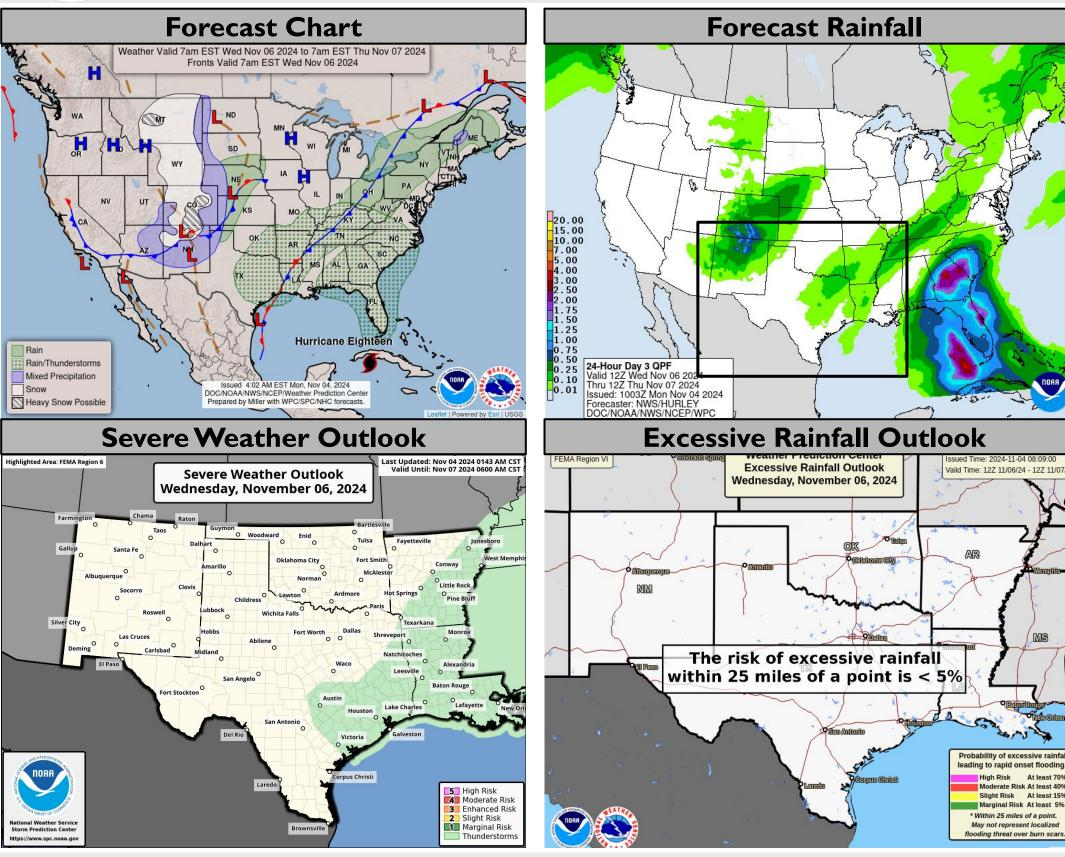


Tomorrow's Tornado & Severe Wind / Hail Probabilities





Wednesday's Weather

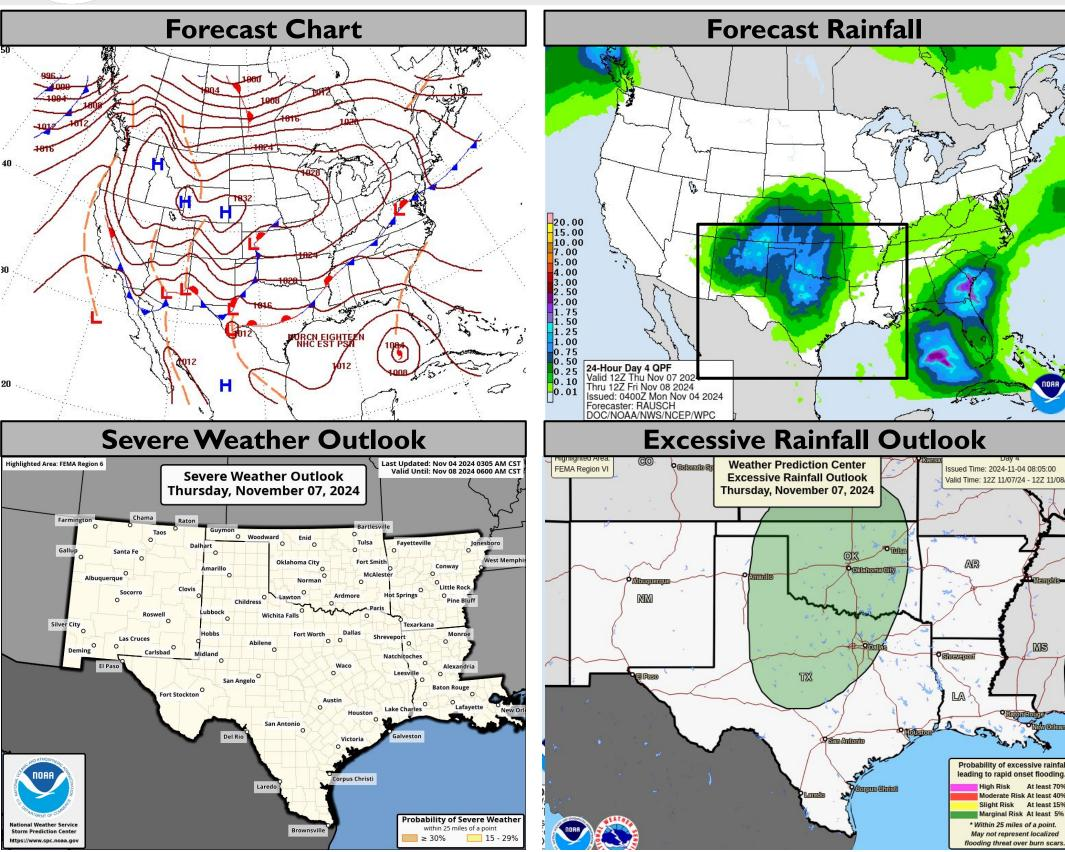


Snow in the N NM mountains.





Thursday's Weather

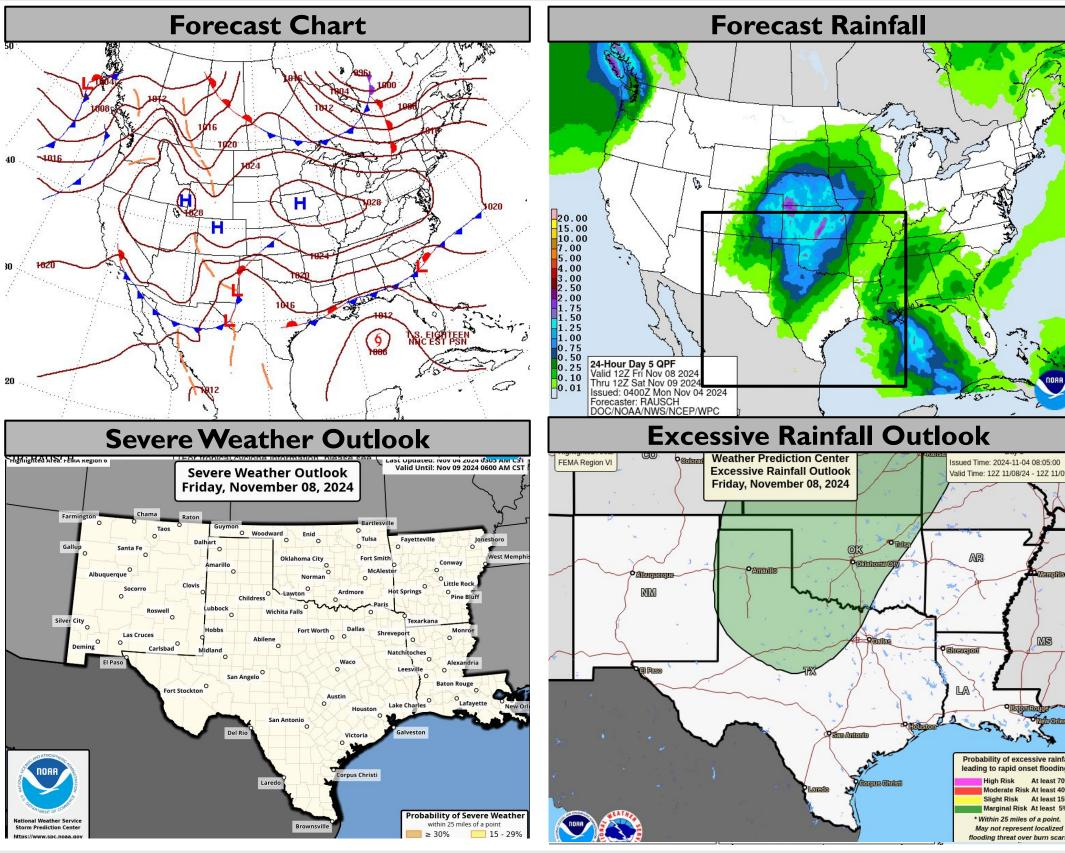


Marginal risk for excessive rainfall over OK, NTX

Snow in the N NM mountains.



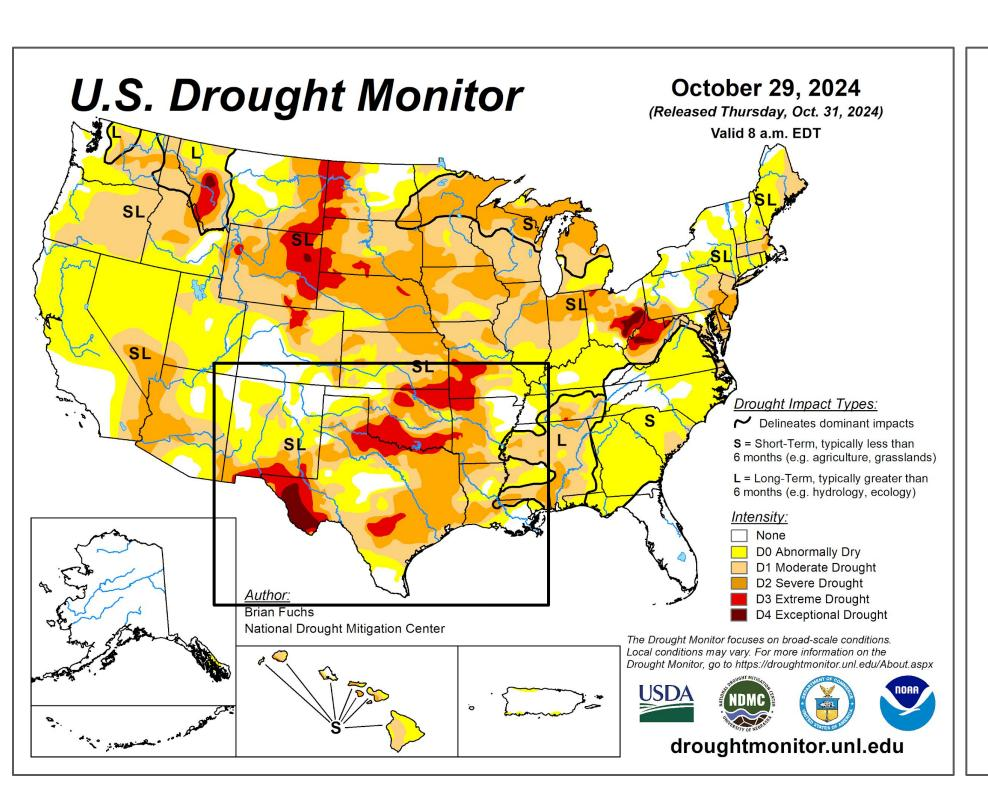
Friday's Weather

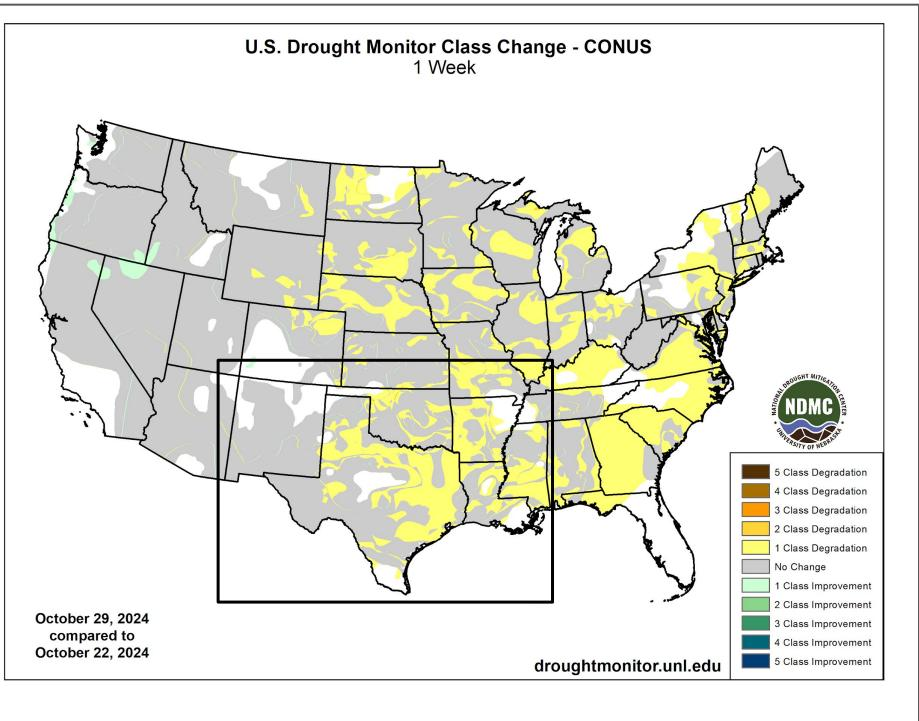


No significant weather expected.



Drought Monitor



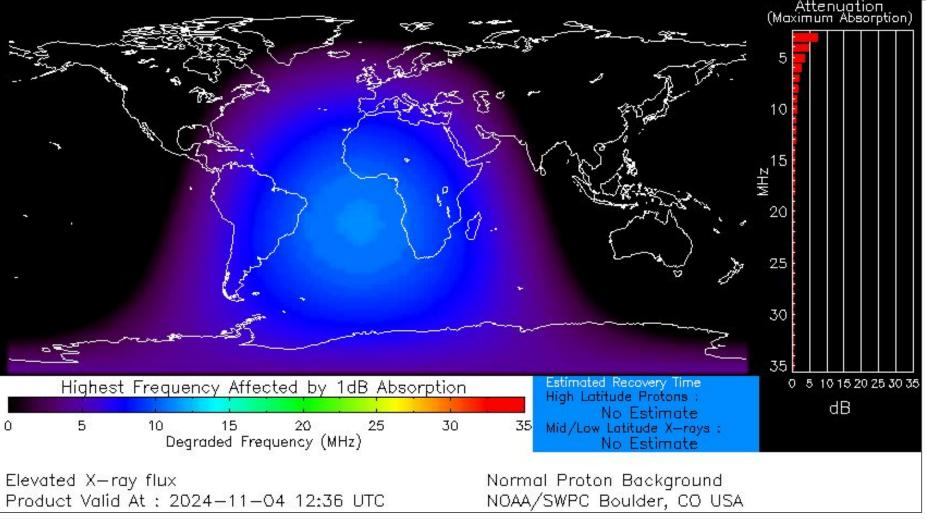







Space Weather 3-Day Forecast

	Monday, Nov 4	Tuesday, Nov 5	Wednesday, Nov 6
Geomagnetic Storms	Unsettled (Max Kp = 3)	Quiet (Max Kp = 2)	Quiet (Max Kp = 2)
Solar Radiation Storm (S1-S5)	20%	10%	5%
Radio Blackout (R1-R2)	95%	80%	75%
Radio Blackout (R3-R5)	30%	30%	20%



Space Weather Storm Scales

Latest 3-Day Space Weather Forecast





Weather "Threat" Matrix for FEMA Region VI				
Color	Definition	Criteria	Example(s)	
Green	Little to None Safety: Rarely a Direct Threat to Life and Property Impact Potential: Typically Results in Little Inconvenience to Daily Routines	Severe: Marginal Risk from SPC Flooding: Minor flooding expected over localized areas Tropical: None Fire Weather: No Watches/Warnings, fuel moisture above 10% or green up active	Thunderstorms expected over LA this afternoon; a few may produce winds to knock down a few trees Something that happens almost every day in a particular season such as seabreeze storms in coastal TX	
Yellow	Minor Safety: Rarely a Direct Threat to Life and Property Impact Potential: Typically Results in Some Inconvenience to Daily Life	Severe: Slight Risk from SPC Flooding: Nuisance flooded expected for a widespread area, or Minor flooding expected over isolated areas Tropical: A weak tropical wave expected to move towards or near any coastline Fire Weather: Red Flag Watches/Warnings and/or SPC outlines enhanced or critical fire outlook	 2-3 inches of rainfall expected over central AR today and tonight; some mino (brief) street flooding possible Scattered severe storms possible, one or two tornadoes expected, along with reports of strong winds/wind damage and ~1" hail 	
Orange	Moderate Safety: Often Threatening to Life and Property, Some Damage Unavoidable Impact Potential: Typically Results in Minor Disruption to Daily Life	Severe: Enhanced Risk from SPC Flooding: Minor flooding expected over a widespread area (including urban locations), or Moderate flooding expected over isolated areas Tropical: A Tropical Storm expected to move towards or near any coastline Fire: Critical fire outlook for more than 2 consecutive days, Warnings for 2 or more consecutive days, D3-D4 drought conditions	 A snow/sleet mix is expected to move through or near the DFW area tomorrow morning; travel impacts likely Numerous severe storms possible, a few tornadoes possible along with several reports of wind damage along with damaging hail Some large fires reported, burn bans advertised, critical conditions expected 	
Red	Major Safety: Extensive Property Damage Likely, Life Saving Actions Also will be Needed Impact Potential: Will likely result in Large Disruption to Daily Life	Severe: Moderate Risk from SPC Flooding: Moderate flooding expected over a widespread area (including urban locations) Tropical: A Hurricane expected to move towards or near any coastline Fire: Large areas of critical conditions for 2 or more days, Warnings for 3 or more days, Severe to extreme drought	 A Category 1 hurricane will be moving towards the NW Gulf in the next few day. Widespread severe storms likely, strong tornadoes, widespread wind damage, and destructive hail Large fires ongoing throughout the area with critical fire weather conditions expected to continue 	
Purple	Extreme Safety: Property Damage Unavoidable, Immediate Action to Save Life will be Needed Impact Potential: Typically Results in Long-Lived Widespread Major Disruption to Daily Life	Severe: High Risk from SPC Flooding: Major flooding expected over a widespread area (including urban locations) Tropical: A Major Hurricane (Cat3 or greater) expected to move towards or near any coastline Fire: Large area of critical conditions for 2 or more days, Warnings for 3 or more days, Long term (months) of severe to extreme drought	 A Category 4 hurricane is headed toward: the SE LA; major storm surge, flooding and damaging winds anticipated to begin tomorrow Widespread severe storms expected, tornado outbreak probable with long- lived, very widespread and particularly intense storms 	

Criteria for the color codes in this briefing is to the left, please provide any feedback to

sr-srh.roc@noaa.gov



National Weather Service

Southern Region Headquarters Regional Operations Center Fort Worth, TX



Phone: (682) 703-3747



Facebook: NWSSouthern



E-mail: sr-srh.roc@noaa.gov



Twitter: NWSSouthern



Web: www.weather.gov/srh