



Prepared by Mark Wiley

FEMA Region 6 Weather Threat Briefing

Thursday, November 14, 2024

Disclaimer: The purpose of this briefing is to provide a <u>Regional</u> weather threat assessment and is meant as a general overview. County/Parish decision makers should consult their local NWS forecast offices for the latest detailed, local weather information.

To find your local NWS forecast office, go to <u>www.weather.gov/srh</u>.



Summary

- Minor to isolated moderate river flooding over AR and LA through the week.
- Slight risk (level 2 out 5) of severe storms over WTX on Sunday and over NTX on Monday.
- Marginal risk (level I out of 4) for excessive rainfall leading to flash flooding across E NM, NW/WTX,W OK on Sunday and over the TX/OK Panhandles,W OK on Monday.
- Tropical Depression 19 has formed in the Caribbean and is forecast to move towards the Yucatan Peninsula. There is low confidence on track/intensity for the system next week due to land interactions with the Yucatan, but no impacts to FEMA Region 6 in the next 7 days.





FEMA Region 6 Threat Matrix

Next 5 Days

	Thursday, Nov 14	Friday, Nov 15	Saturday, Nov 16	Sunday, Nov 17	Monday, Nov 18
Severe Storms				WTX	NTX
Heavy Rain / Flash Flooding				E NM,W/NWTX,W OK	TX/OK Panhandles, W OK
Fire Weather					
Tropical					
Winter Weather					
River Flooding	LA	LA,AR	LA,AR	LA	LA
	AR				

Threat levels are based on FEMA Region 6 criteria. State or local threat level criteria may differ.
For more details on the colors in the threat matrix refer to the last slide in this briefing.

	-				
Risk Levels	Little to None	Minor	Moderate	Major	Extreme

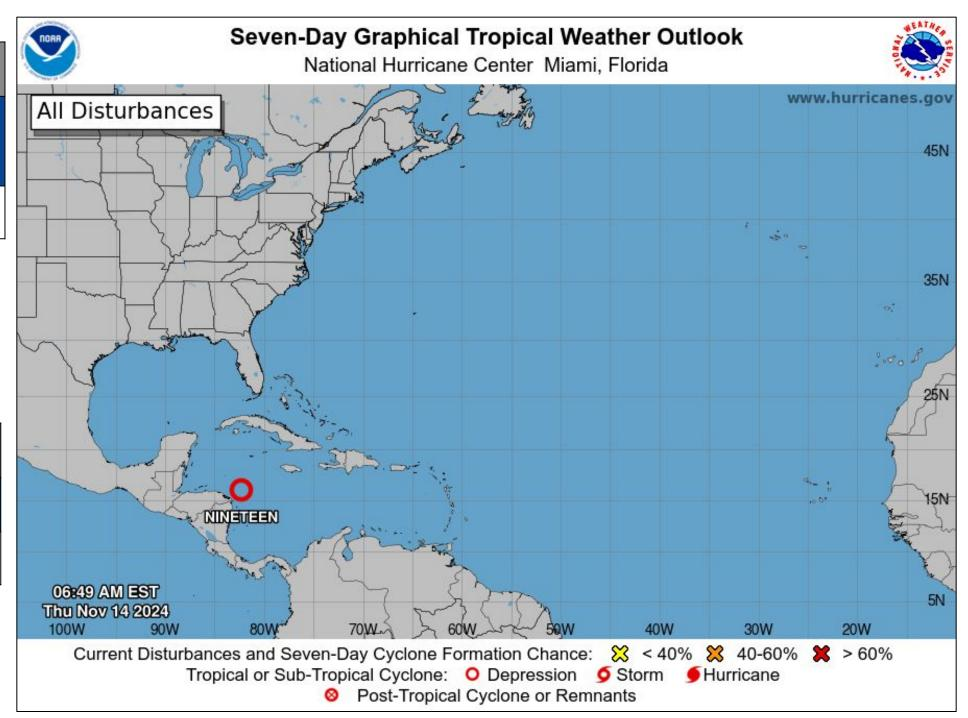




Tropical Weather Outlook – Atlantic/Gulf

Areas of Possible Development				
Area Chance of Development		Potential Impacts to FEMA 6		

Active Tropical Cyclones			
Storm	Potential Impacts to FEMA 6		
TD 19	None in the next 7 days		



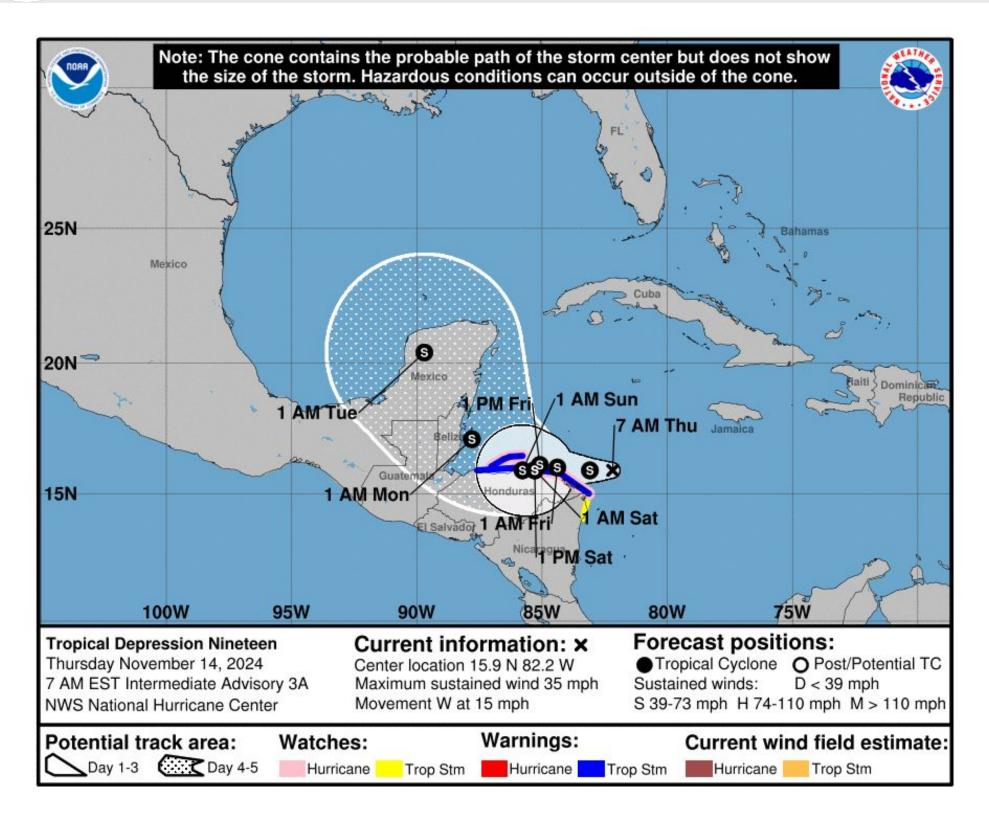
See http://www.hurricanes.gov for the latest on the tropics or any active storms





Tropical Depression 19

See http://www.hurricanes.gov for the latest on the tropics or any active storms



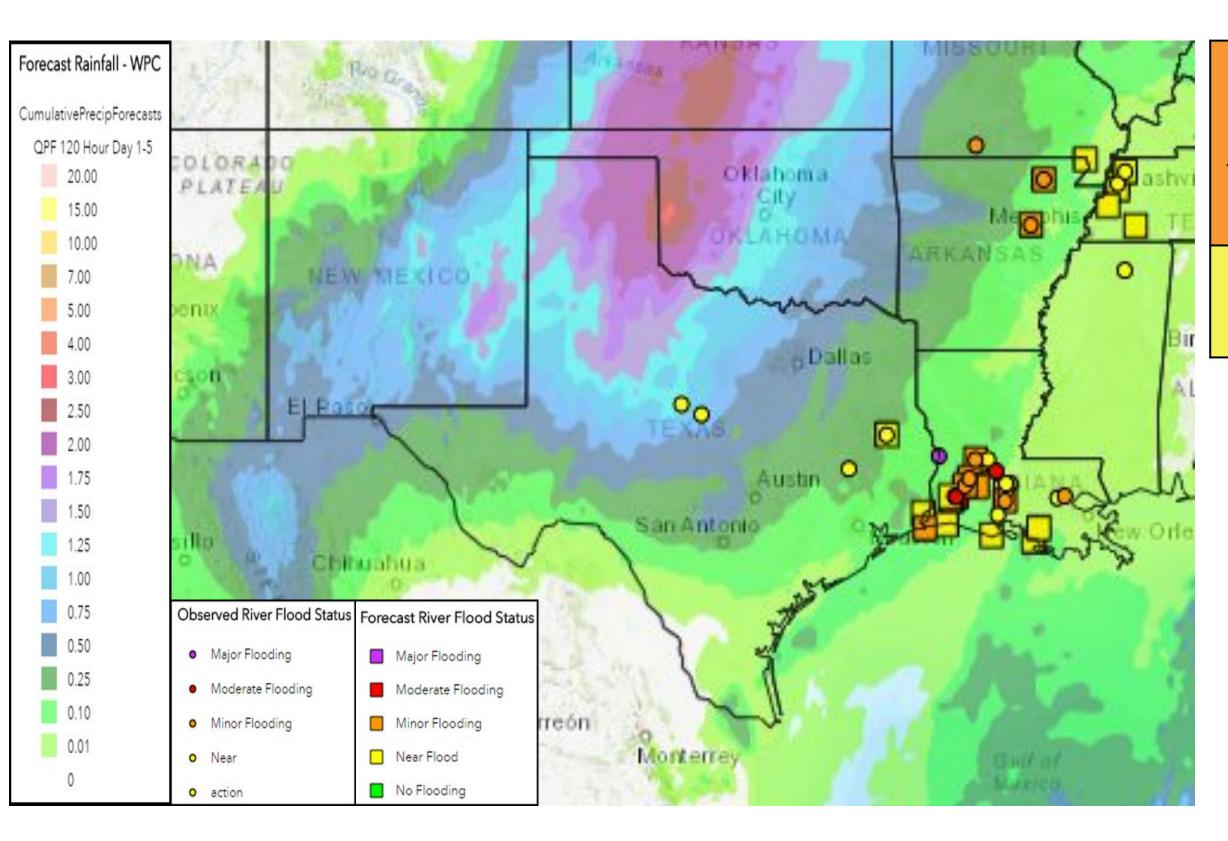
Tropical Depression 19 has formed in the Caribbean and is forecast to move towards the Yucatan Peninsula. There is low confidence on track/intensity for the system next week due to land interactions with the Yucatan.

No impacts to FEMA 6.



5-Day Precipitation Forecast & River Flood Status

Note: Even though the image displays 5 days of forecasted rainfall, river forecasts only include 1-2 days of rainfall

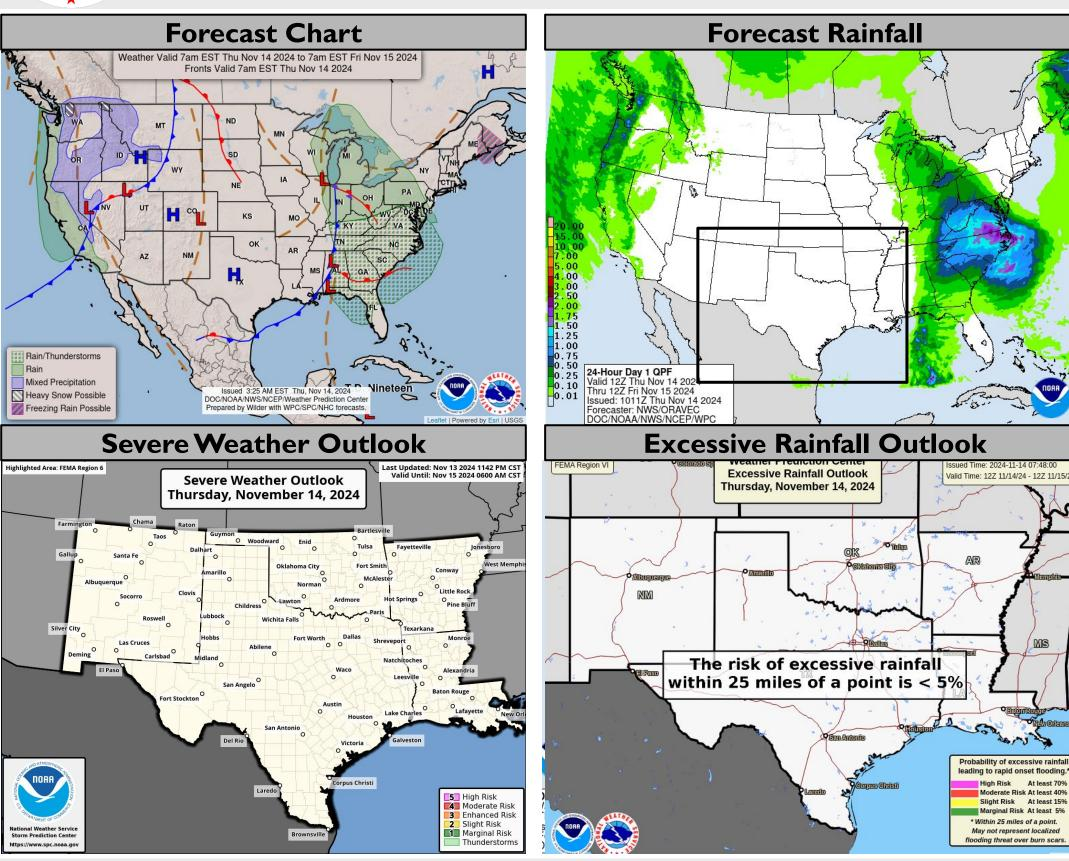


Isolated moderate river flooding in LA, affecting secondary roads near the Calcasieu River, Bayou Nezpique, and Bayou Cocodrie.

Minor river flooding over AR. Mainly agricultural impacts.



Today's Weather

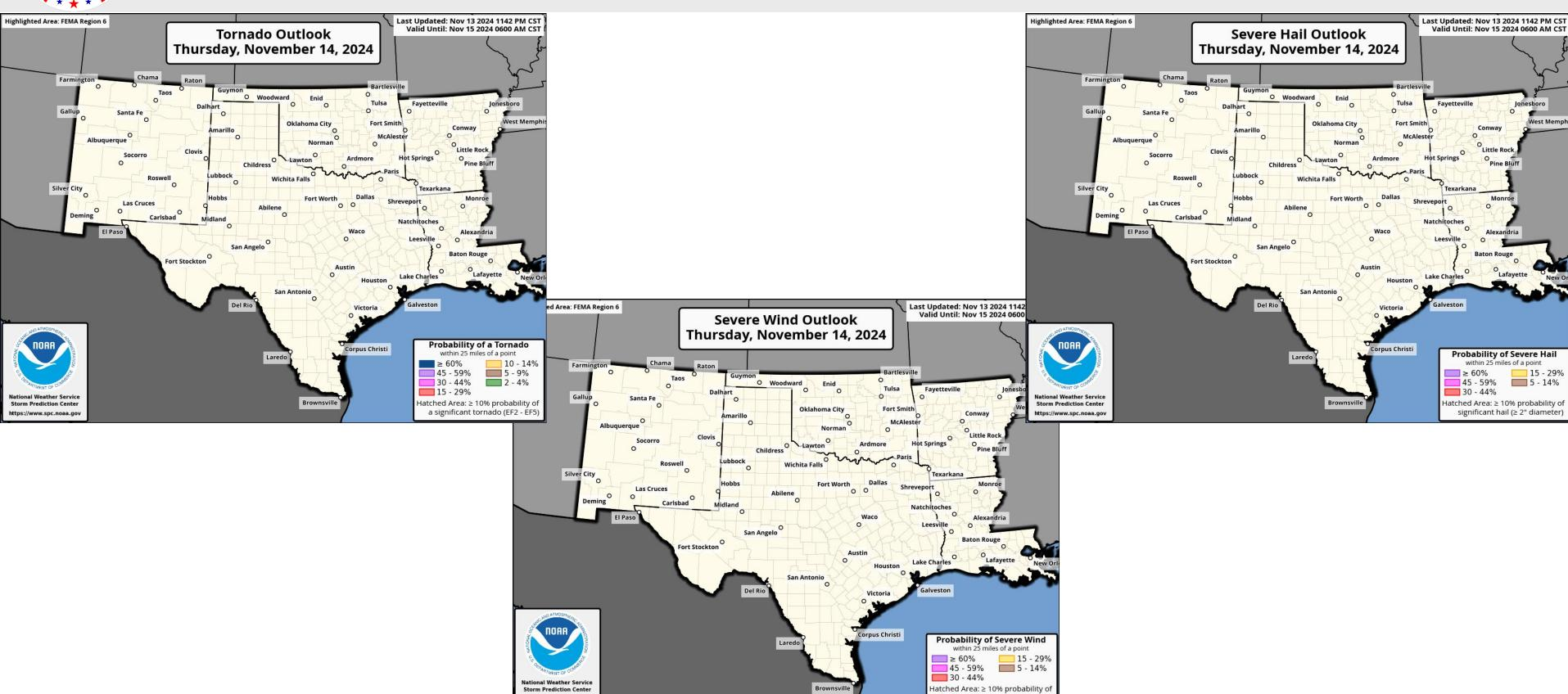


No significant weather expected.





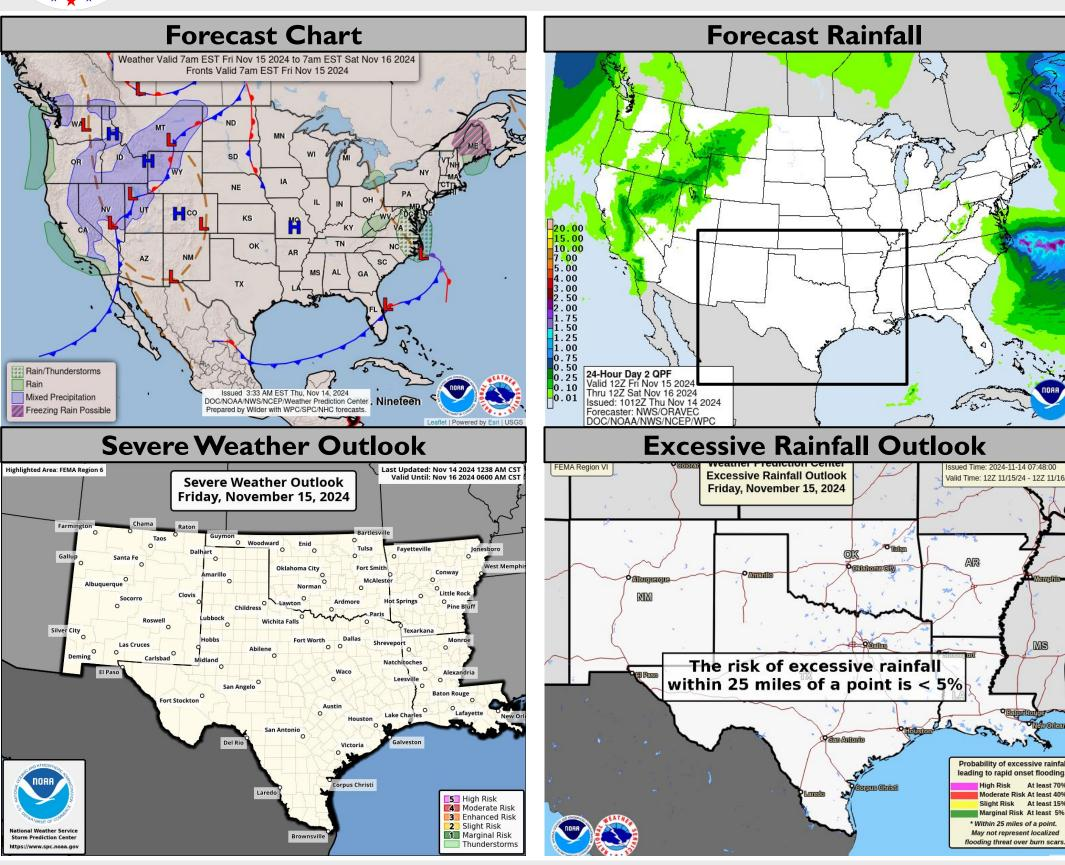
Today's Tornado & Severe Wind / Hail Probabilities







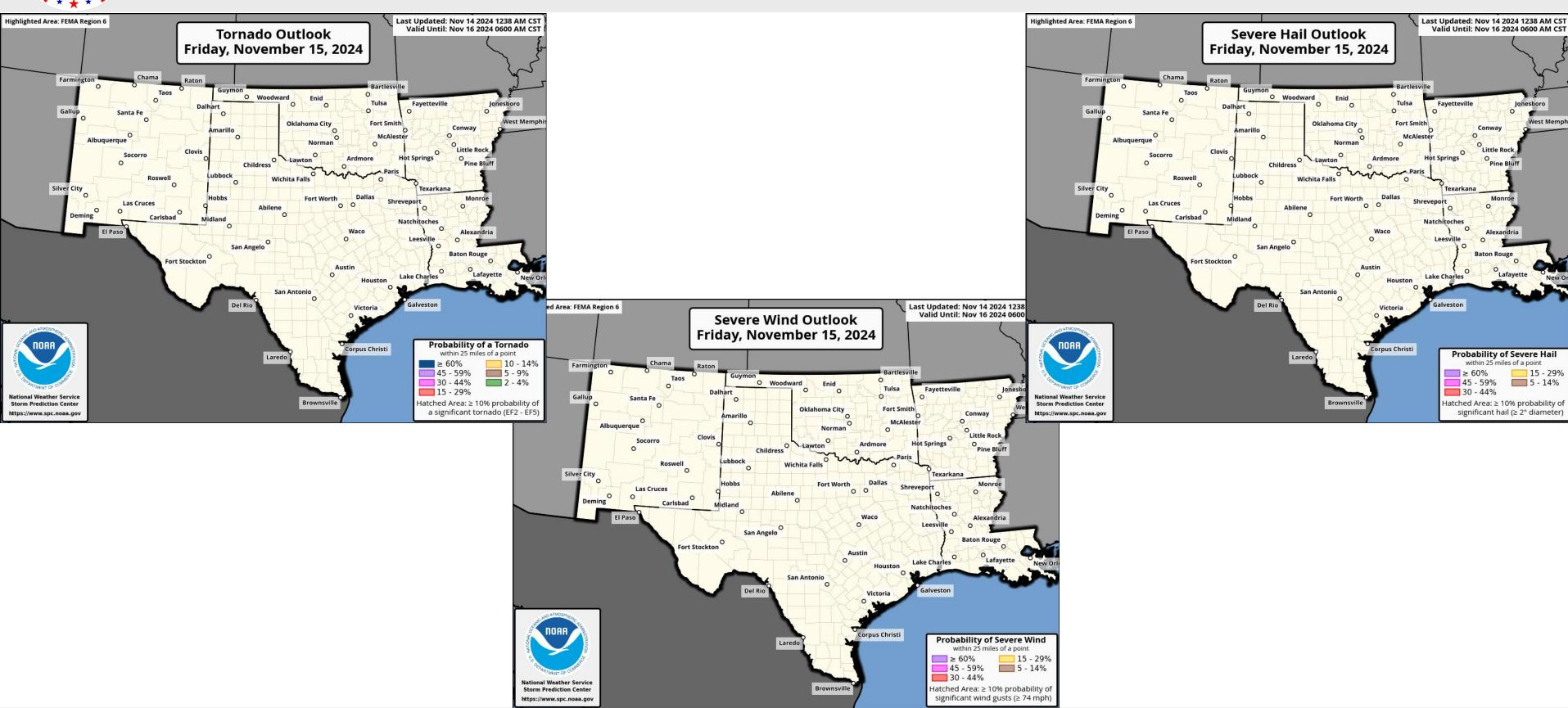
Tomorrow's Weather



No significant weather expected.



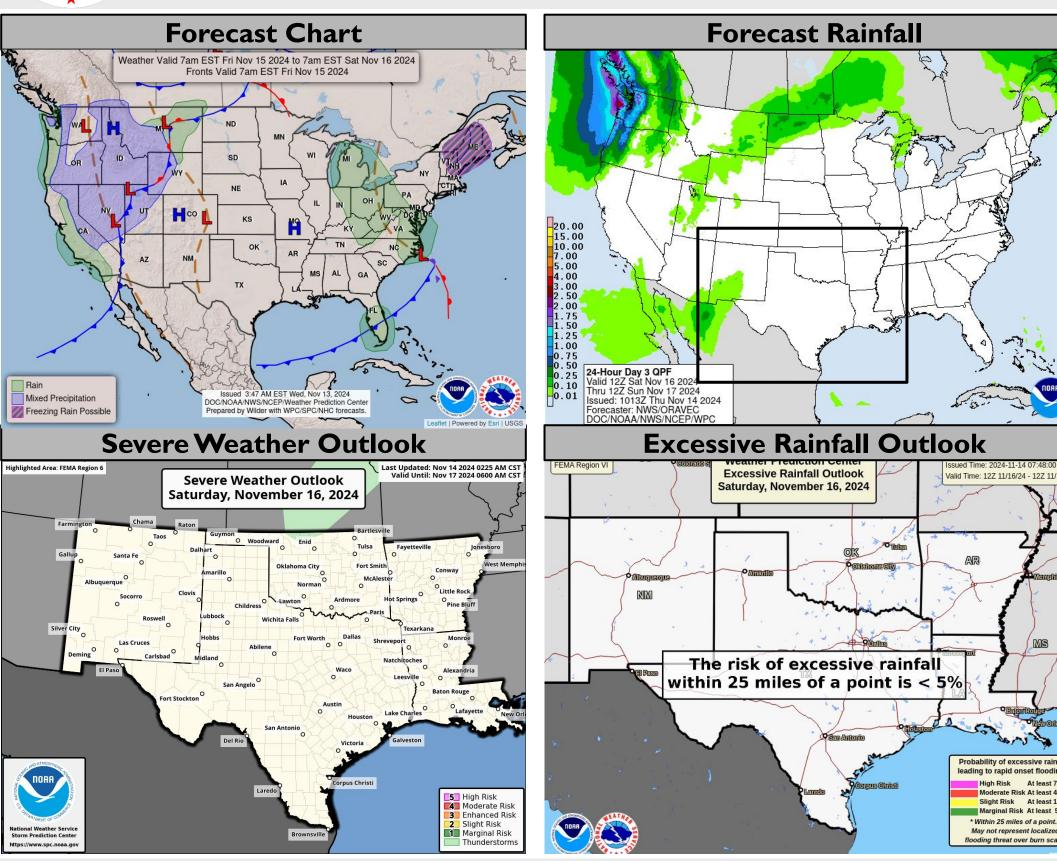
Tomorrow's Tornado & Severe Wind / Hail Probabilities







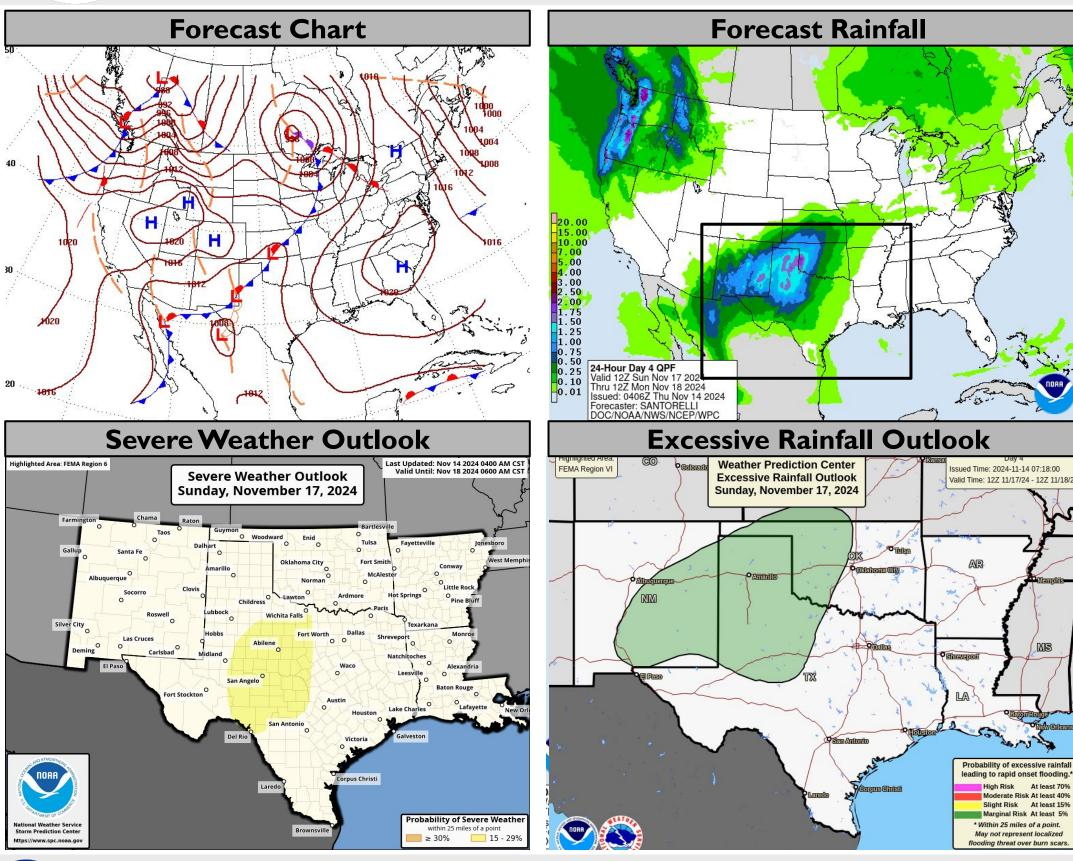
Saturday's Weather



No significant weather expected.



Sunday's Weather

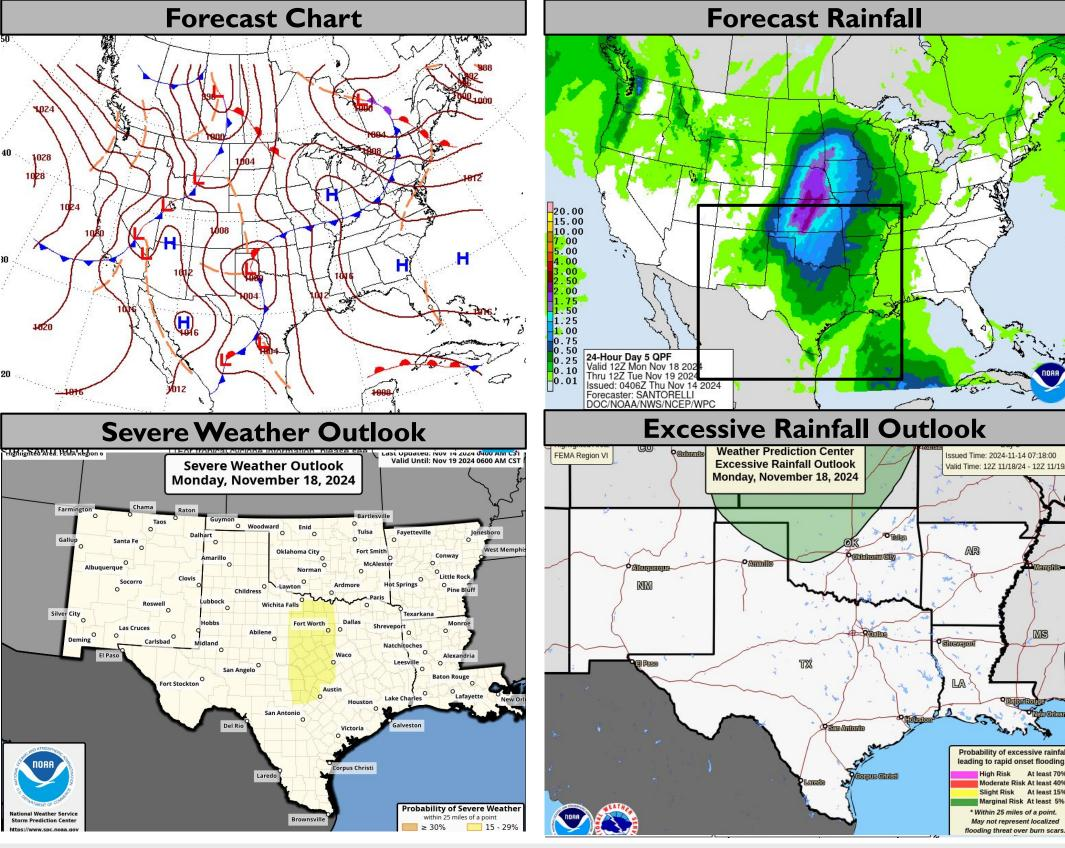


Slight risk for severe storms over WTX

Marginal risk for excessive rainfall across E NM, W/NW TX, W OK.



Monday's Weather

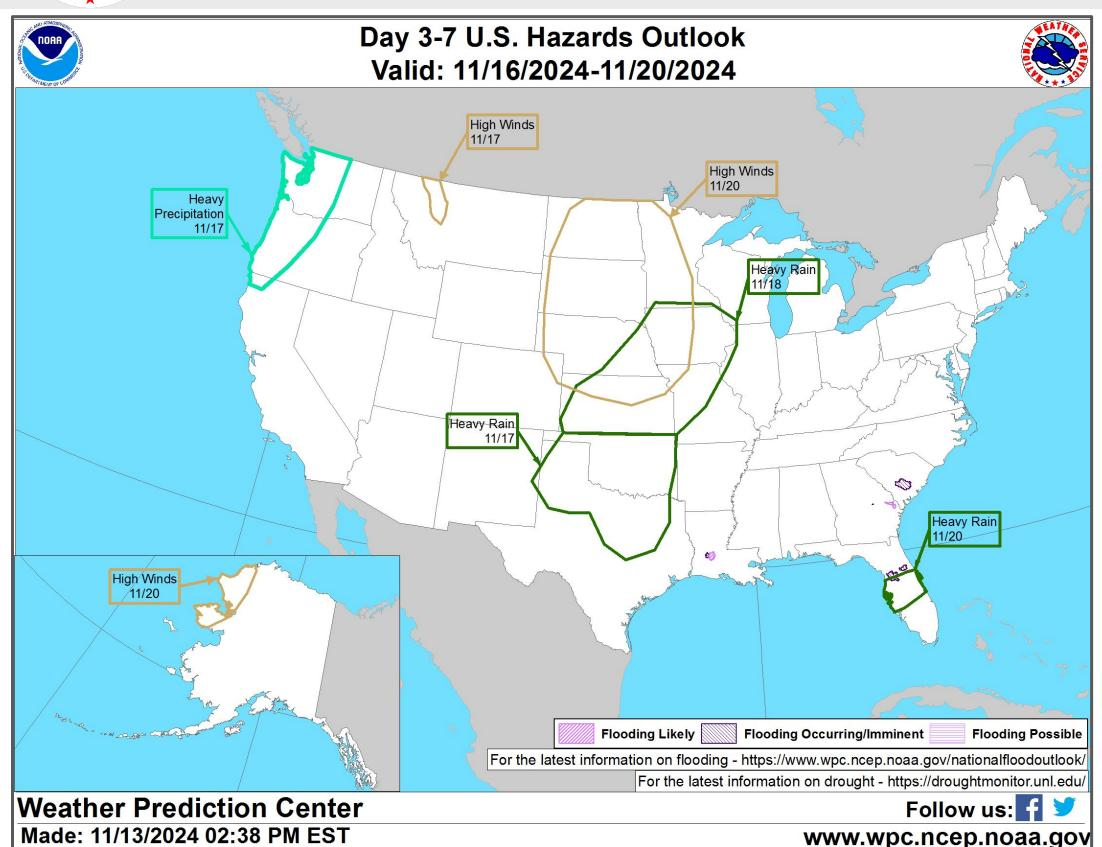


Slight risk for severe storms over NTX

Marginal risk for excessive rainfall across the TX/OK Panhandles and W OK.



"Day 3-7" Hazards Outlook



NOTE: These outlooks are issued in the afternoon and only issued on weekdays. Because of that and the fact that these slides are issued in the mornings:

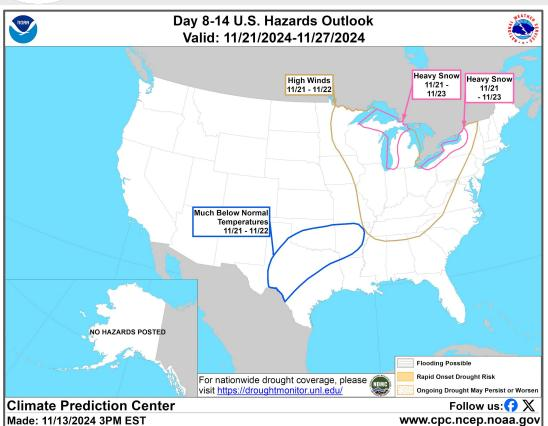
- 1. The "day 3-7" will really be days 2-6
- 2. This slide will be hidden on Mondays and Sundays so the data/information is not too old

For additional information on this outlook go to https://origin.wpc.ncep.noaa.gov/threats/threats.php





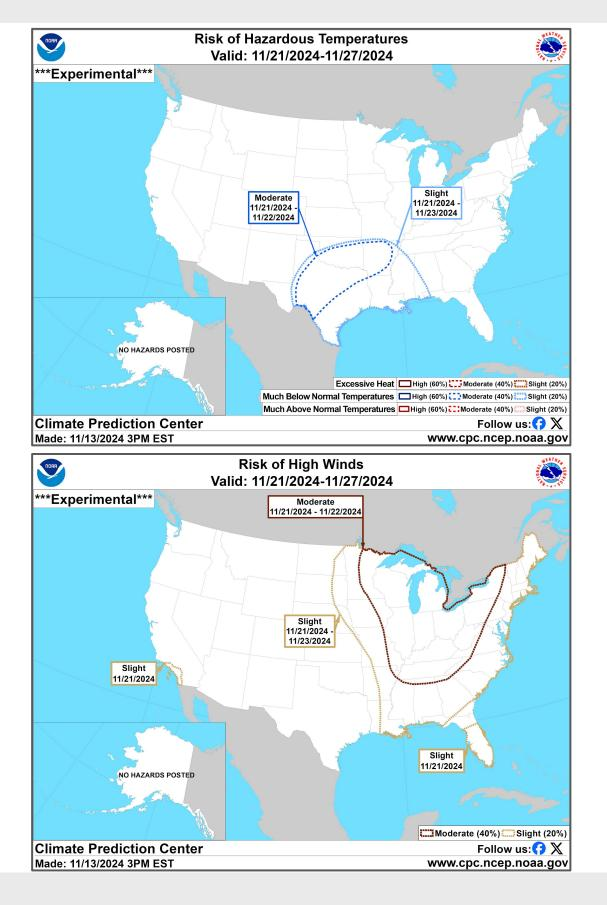
"Day 8-14" Hazards Outlook

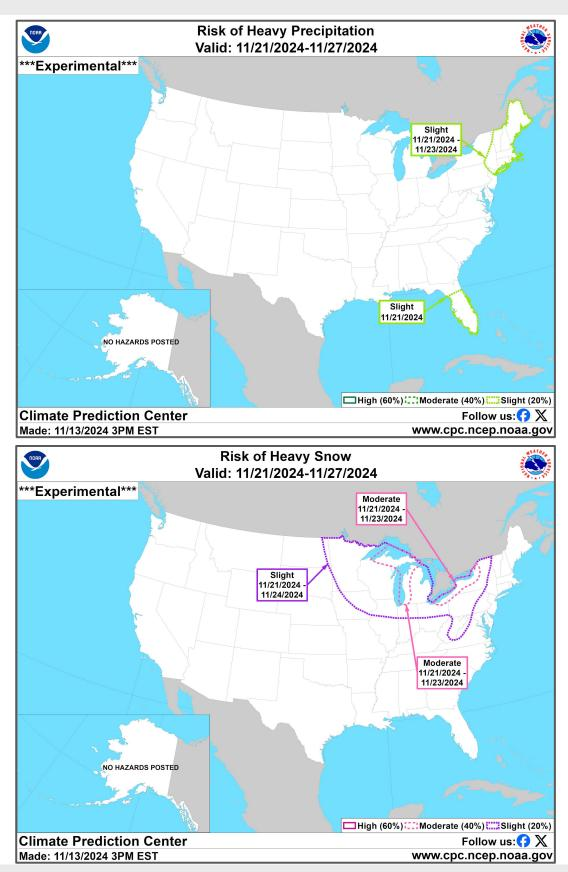


NOTE: These outlooks are issued in the afternoon and only issued on weekdays. Because of that and the fact that these slides are issued in the mornings:

- I. The "day 8-14" will really be days 7-13
- 2. This slide will be hidden on Mondays and Sundays so the data/information is not too old

For additional information on this outlook go to https://www.cpc.ncep.noaa.gov/products/predictio ns/threats/threats.php



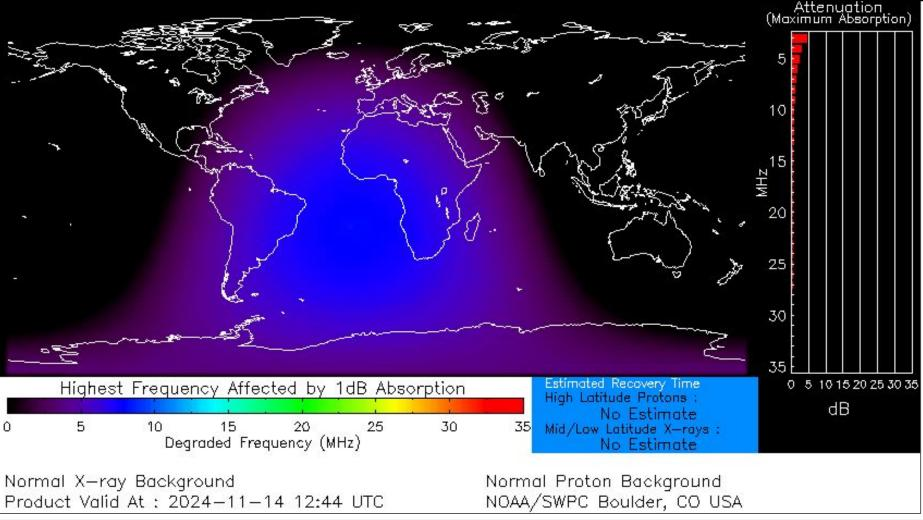







Space Weather 3-Day Forecast

	Thursday, Nov 14	Friday, Nov 15	Saturday, Nov 16
Geomagnetic Storms	Active (Max Kp = 4)	Unsettled (Max Kp = 3)	Unsettled (Max Kp = 3)
Solar Radiation Storm (S1-S5)	10%	10%	10%
Radio Blackout (R1-R2)	60%	60%	60%
Radio Blackout (R3-R5)	20%	20%	20%



Space Weather Storm Scales

Latest 3-Day Space Weather Forecast





Weather "Threat" Matrix for FEMA Region VI				
Color	Definition	Criteria	Example(s)	
Green	Little to None Safety: Rarely a Direct Threat to Life and Property Impact Potential: Typically Results in Little Inconvenience to Daily Routines	Severe: Marginal Risk from SPC Flooding: Minor flooding expected over localized areas Tropical: None Fire Weather: No Watches/Warnings, fuel moisture above 10% or green up active	Thunderstorms expected over LA this afternoon; a few may produce winds to knock down a few trees Something that happens almost every day in a particular season such as seabreeze storms in coastal TX	
Yellow	Minor Safety: Rarely a Direct Threat to Life and Property Impact Potential: Typically Results in Some Inconvenience to Daily Life	Severe: Slight Risk from SPC Flooding: Nuisance flooded expected for a widespread area, or Minor flooding expected over isolated areas Tropical: A weak tropical wave expected to move towards or near any coastline Fire Weather: Red Flag Watches/Warnings and/or SPC outlines enhanced or critical fire outlook	 2-3 inches of rainfall expected over central AR today and tonight; some mino (brief) street flooding possible Scattered severe storms possible, one or two tornadoes expected, along with reports of strong winds/wind damage and ~1" hail 	
Orange	Moderate Safety: Often Threatening to Life and Property, Some Damage Unavoidable Impact Potential: Typically Results in Minor Disruption to Daily Life	Severe: Enhanced Risk from SPC Flooding: Minor flooding expected over a widespread area (including urban locations), or Moderate flooding expected over isolated areas Tropical: A Tropical Storm expected to move towards or near any coastline Fire: Critical fire outlook for more than 2 consecutive days, Warnings for 2 or more consecutive days, D3-D4 drought conditions	 A snow/sleet mix is expected to move through or near the DFW area tomorrow morning; travel impacts likely Numerous severe storms possible, a few tornadoes possible along with several reports of wind damage along with damaging hail Some large fires reported, burn bans advertised, critical conditions expected 	
Red	Major Safety: Extensive Property Damage Likely, Life Saving Actions Also will be Needed Impact Potential: Will likely result in Large Disruption to Daily Life	Severe: Moderate Risk from SPC Flooding: Moderate flooding expected over a widespread area (including urban locations) Tropical: A Hurricane expected to move towards or near any coastline Fire: Large areas of critical conditions for 2 or more days, Warnings for 3 or more days, Severe to extreme drought	 A Category 1 hurricane will be moving towards the NW Gulf in the next few day. Widespread severe storms likely, strong tornadoes, widespread wind damage, and destructive hail Large fires ongoing throughout the area with critical fire weather conditions expected to continue 	
Purple	Extreme Safety: Property Damage Unavoidable, Immediate Action to Save Life will be Needed Impact Potential: Typically Results in Long-Lived Widespread Major Disruption to Daily Life	Severe: High Risk from SPC Flooding: Major flooding expected over a widespread area (including urban locations) Tropical: A Major Hurricane (Cat3 or greater) expected to move towards or near any coastline Fire: Large area of critical conditions for 2 or more days, Warnings for 3 or more days, Long term (months) of severe to extreme drought	 A Category 4 hurricane is headed toward: the SE LA; major storm surge, flooding and damaging winds anticipated to begin tomorrow Widespread severe storms expected, tornado outbreak probable with long- lived, very widespread and particularly intense storms 	

Criteria for the color codes in this briefing is to the left, please provide any feedback to

sr-srh.roc@noaa.gov



National Weather Service

Southern Region Headquarters Regional Operations Center Fort Worth, TX



Phone: (682) 703-3747



Facebook: NWSSouthern



E-mail: sr-srh.roc@noaa.gov



Twitter: NWSSouthern



Web: www.weather.gov/srh