





## FEMA Region 6 Weather Threat Briefing Tuesday, November 19, 2024

**Disclaimer:** The purpose of this briefing is to provide a <u>**Regional**</u> weather threat assessment and is meant as a general overview. County/Parish decision makers should consult their local NWS forecast offices for the latest detailed, local weather information. To find your local NWS forecast office, go to <u>www.weather.gov/srh</u>.



National Oceanic and Atmospheric Administration U.S. Department of Commerce

Prepared by **Brian Hoeth** 



- Slight risk (level 2 of 4) for heavy rainfall/flash flooding and Marginal risk (level 1 of 5) for severe storms across SE LA today.
- Isolated minor river flooding in LA through the week.
- Tropical cyclone activity is not expected the next 7 days.



National Oceanic and Atmospheric Administration U.S. Department of Commerce








### FEMA Region 6 Threat Matrix

#### Next 5 Days

	Tuesday, Nov 19	Wednesday, Nov 20	Thursday, Nov 21	Friday, Nov 22	Saturday, Nov 23
Severe Storms	SE LA				
Heavy Rain / Flash Flooding	SE LA				
Fire Weather					
Tropical					
Winter Weather					
River Flooding	LA	LA	LA	LA	LA
*Thread levels are based on FEMA Design / anitania State and shuged level anitania mean differ *					

\*Threat levels are based on FEMA Region 6 criteria. State or local threat level criteria may differ.\*

For more details on the colors in the threat matrix refer to the last slide in this briefing.



Major	Extreme
Natio	nal Weather Service
	Southern Region

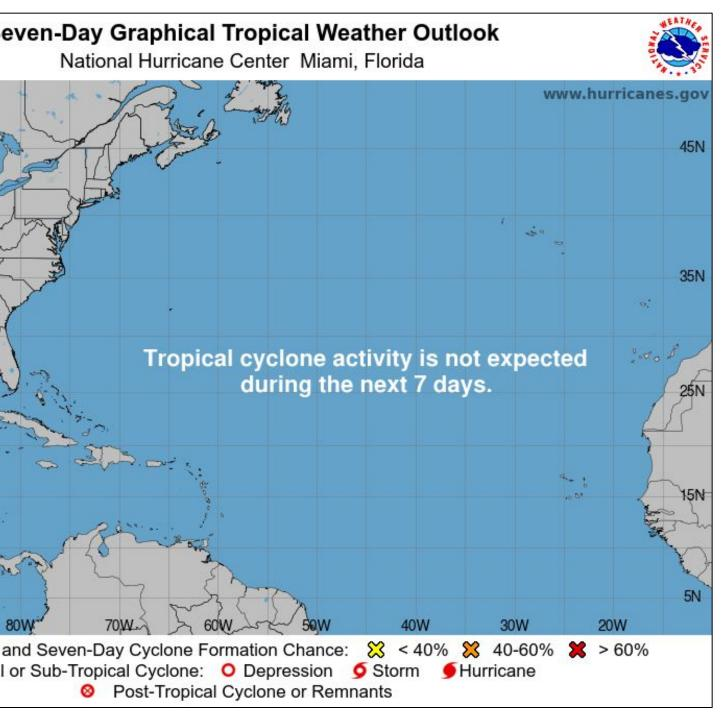


### Tropical Weather Outlook – Atlantic/Gulf

	Areas of	Possible Development	Se
Area	Chance of Development	Potential Impacts to FEMA 6	No Disturbances
-	-	-	
	Active	e Tropical Cyclones	A Com
Storm		Potential Impacts to FEMA 6	
-		-	06:30 AM EST
			Tue Nov 19 2024 100W 90W 8
			Current Disturbances an Tropical o

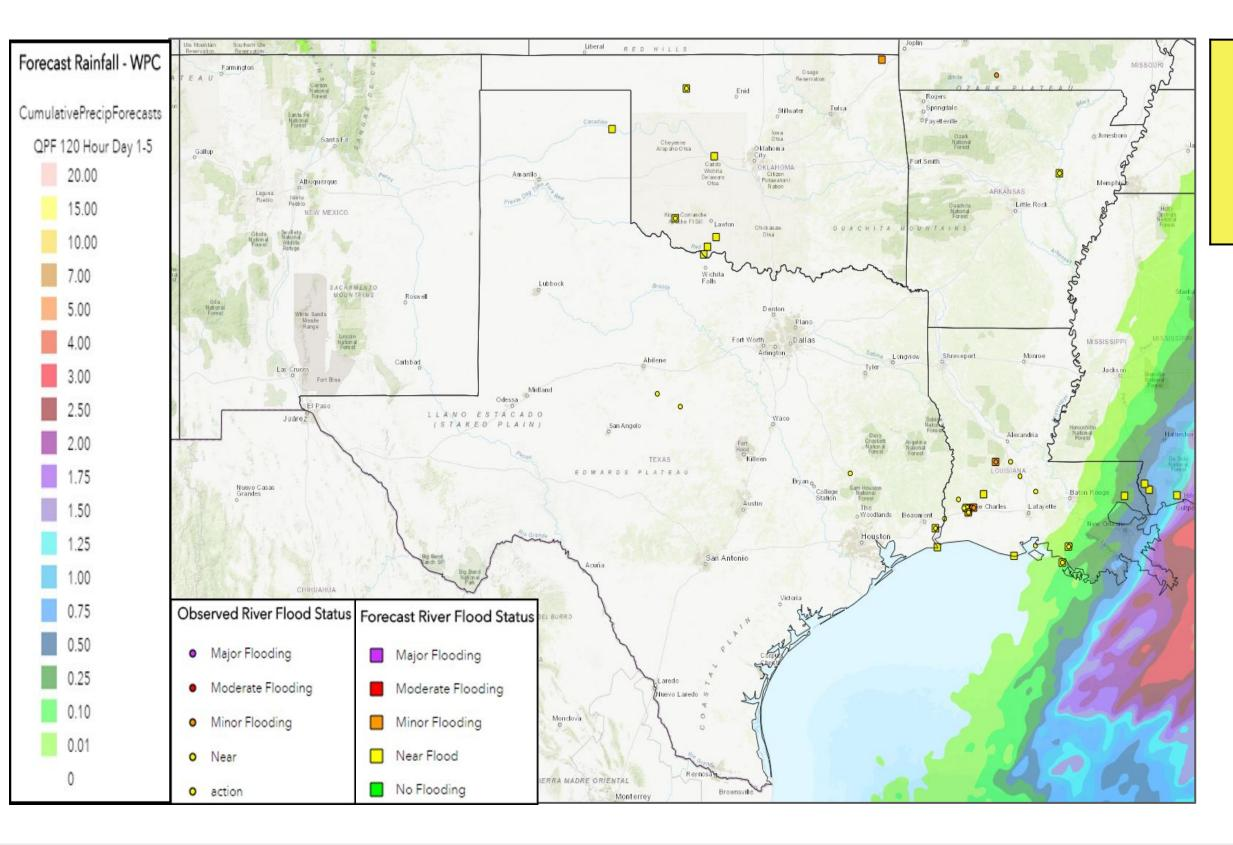
#### See <a href="http://www.hurricanes.gov">http://www.hurricanes.gov</a> for the latest on the tropics or any active storms





### 5-Day Precipitation Forecast & River Flood Status

Note: Even though the image displays 5 days of forecasted rainfall, river forecasts only include 1-2 days of rainfall





#### **National Oceanic and** Atmospheric Administration

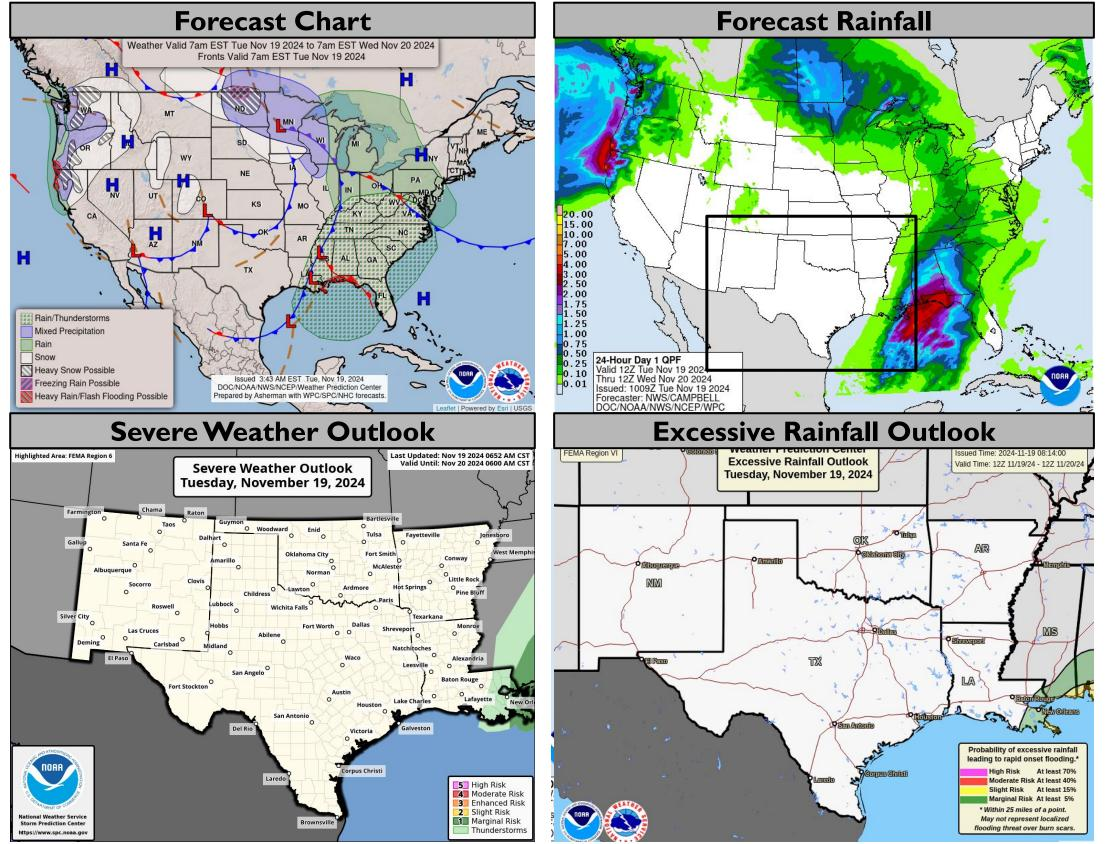
#### See <u>https://water.noaa.gov/</u> for latest river flooding

U.S. Department of Commerce

### Isolated minor river flooding in LA, affecting secondary roads and forested areas near the Calcasieu **River.**



### Today's Weather





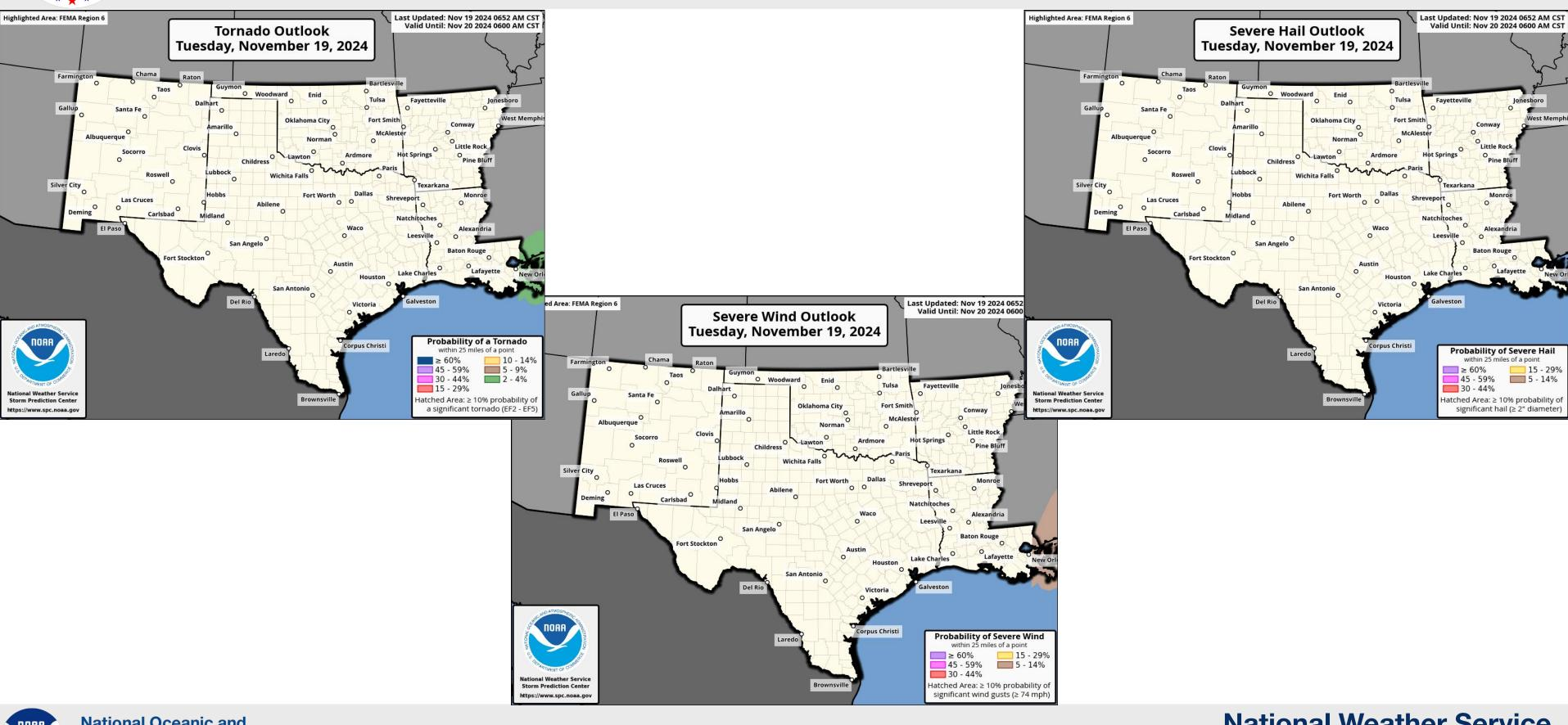
National Oceanic and Atmospheric Administration

U.S. Department of Commerce

### Slight risk (level 2 of 4) for heavy rainfall/flash flooding and Marginal risk (level 1 of 5) for severe storms across SE LA.

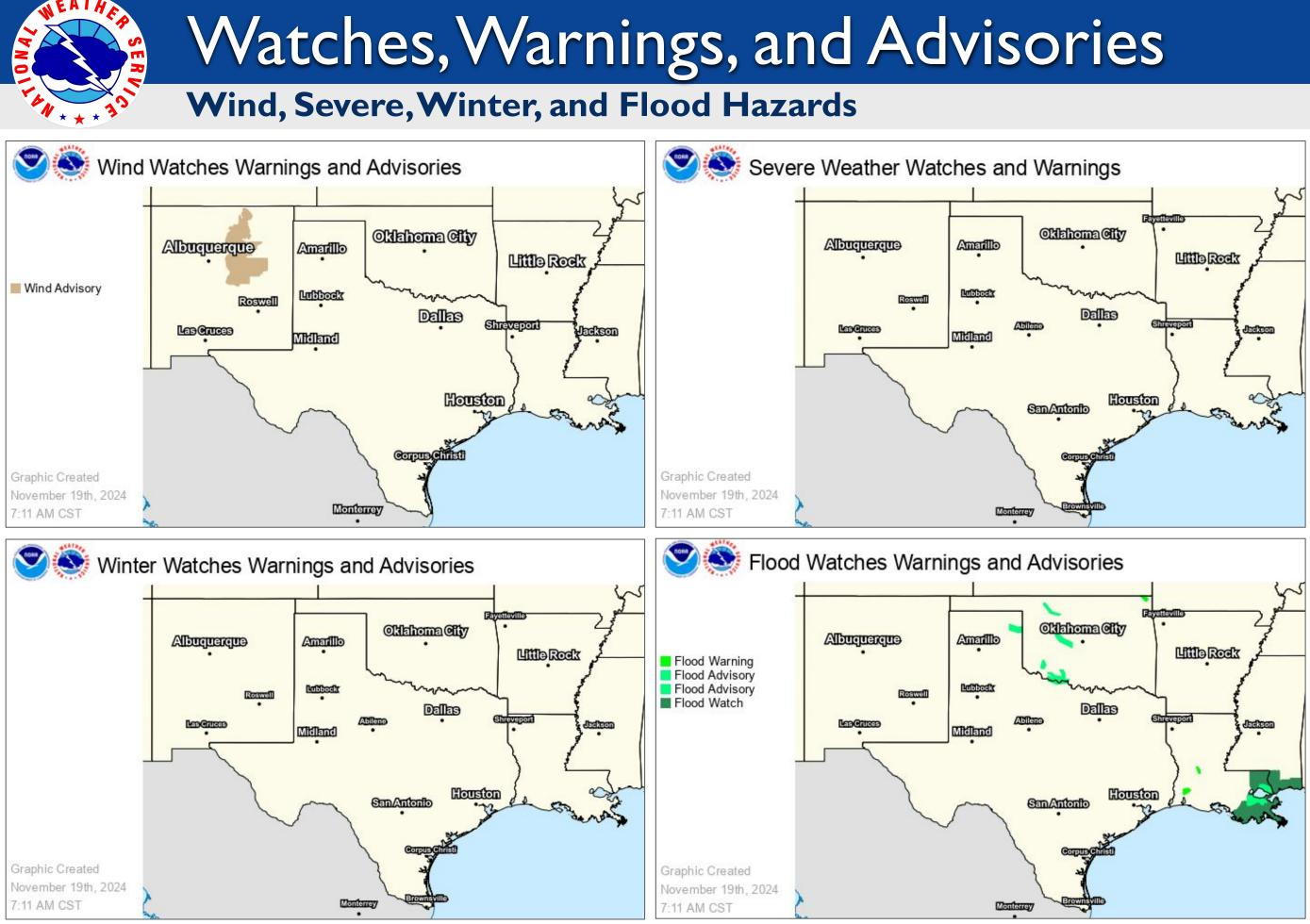


### Today's Tornado & Severe Wind / Hail Probabilities



National Oceanic and Atmospheric Administration

U.S. Department of Commerce





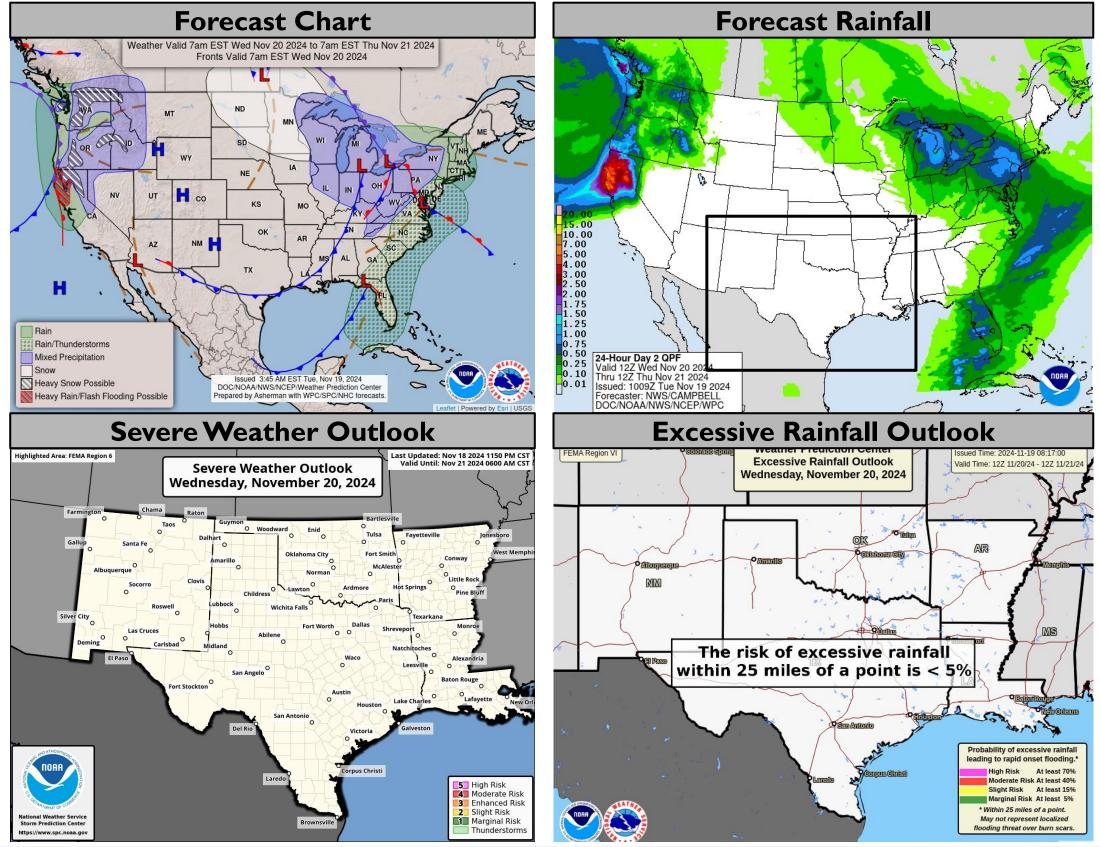
**National Oceanic and** Atmospheric Administration

U.S. Department of Commerce

### **Flood watch through** noon today for SE LA.



### Tomorrow's Weather





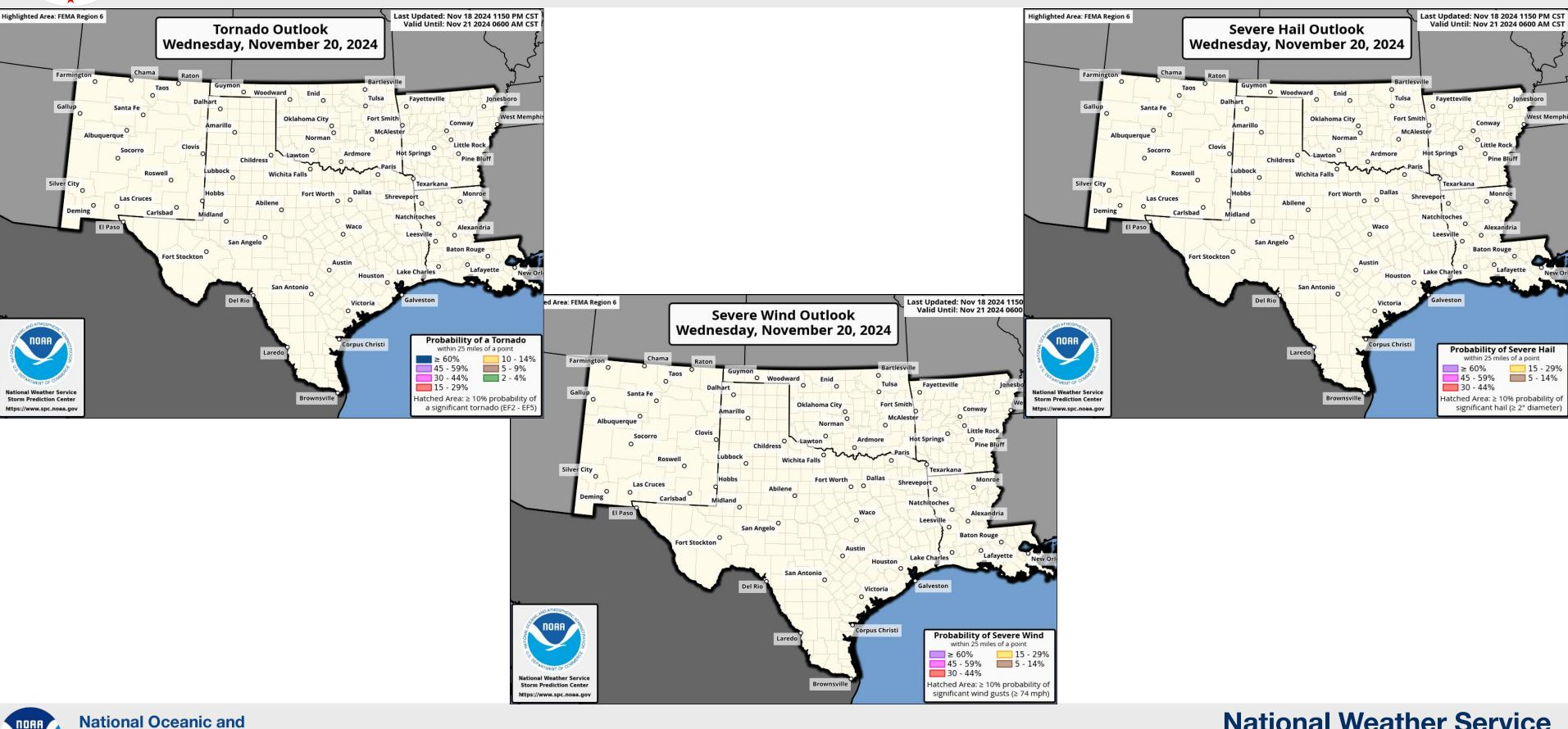
National Oceanic and Atmospheric Administration

U.S. Department of Commerce

#### No significant weather expected.



### Tomorrow's Tornado & Severe Wind / Hail Probabilities

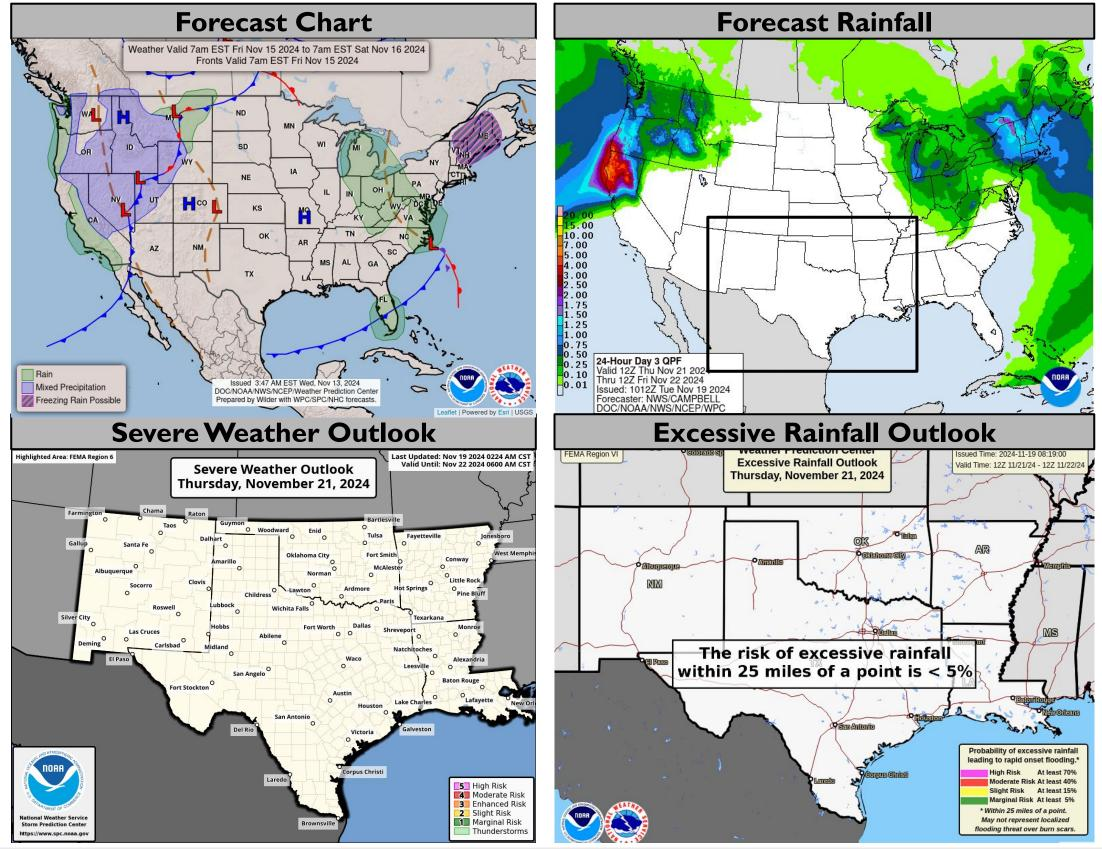


Atmospheric Administration

U.S. Department of Commerce



### Thursday's Weather





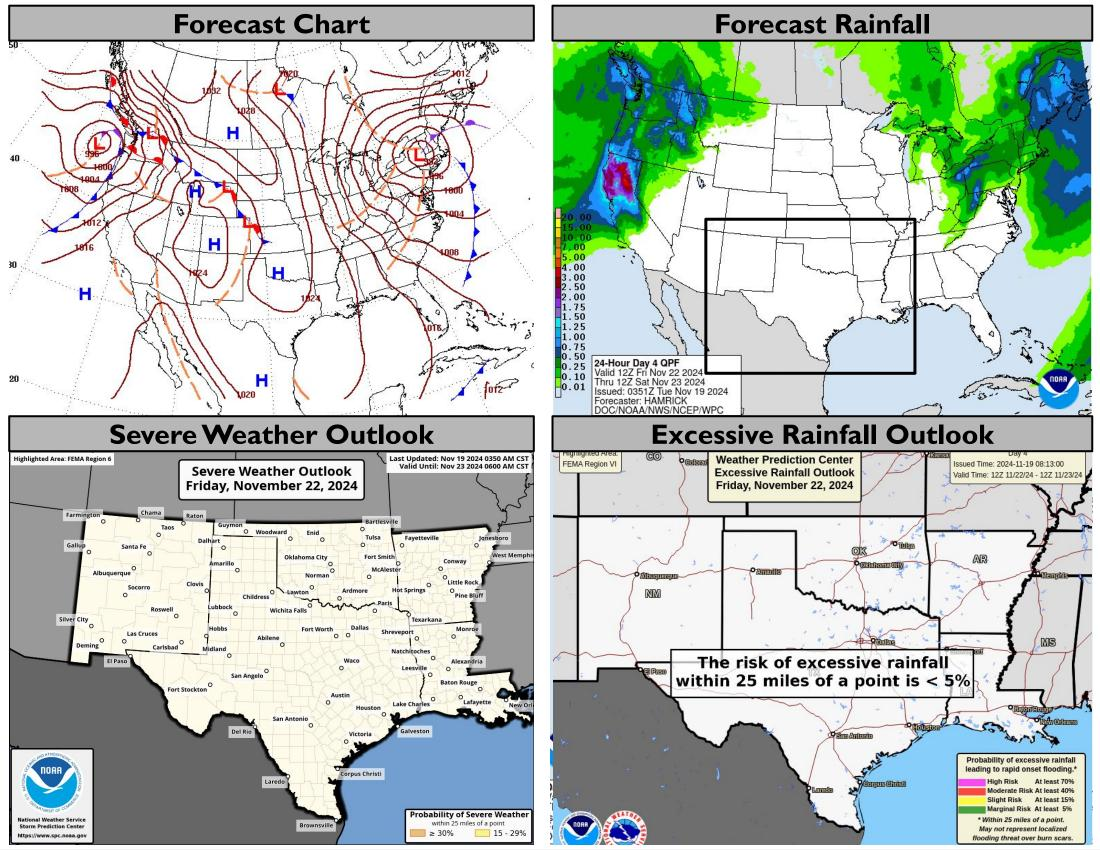
National Oceanic and Atmospheric Administration

U.S. Department of Commerce

#### No significant weather expected.



### Friday's Weather

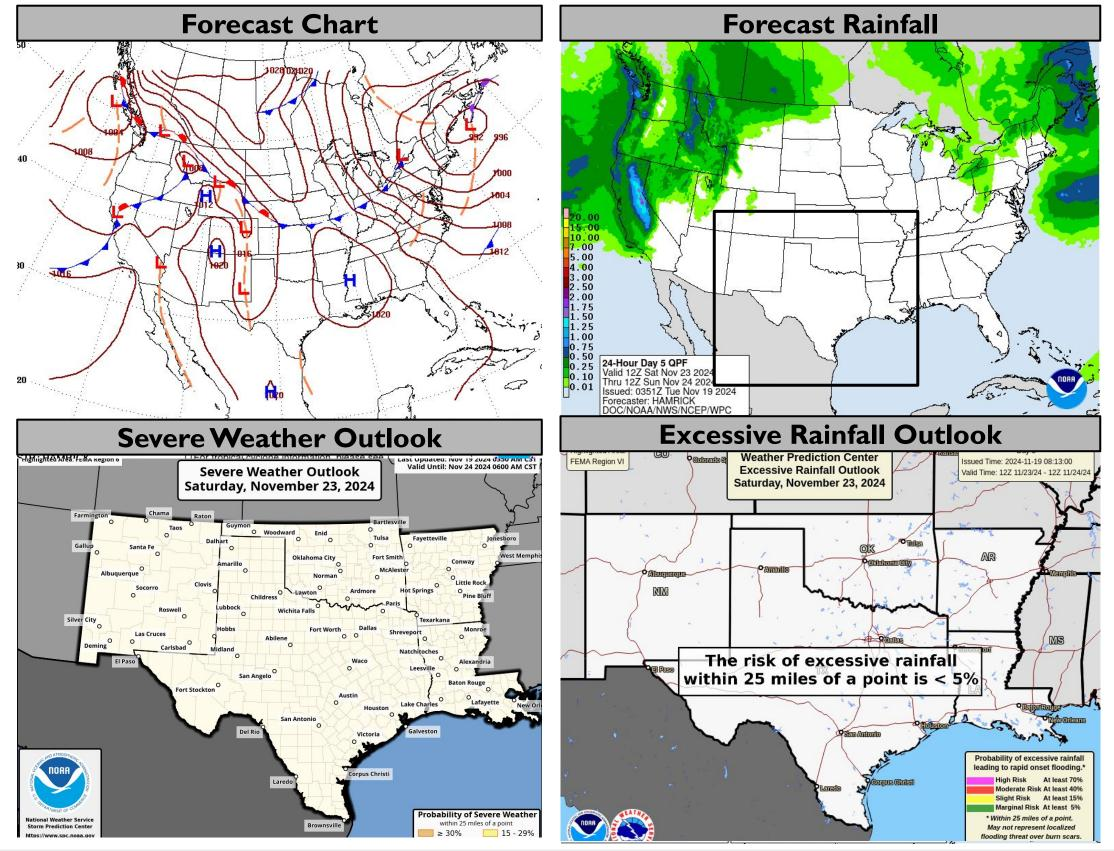




### No significant weather expected.



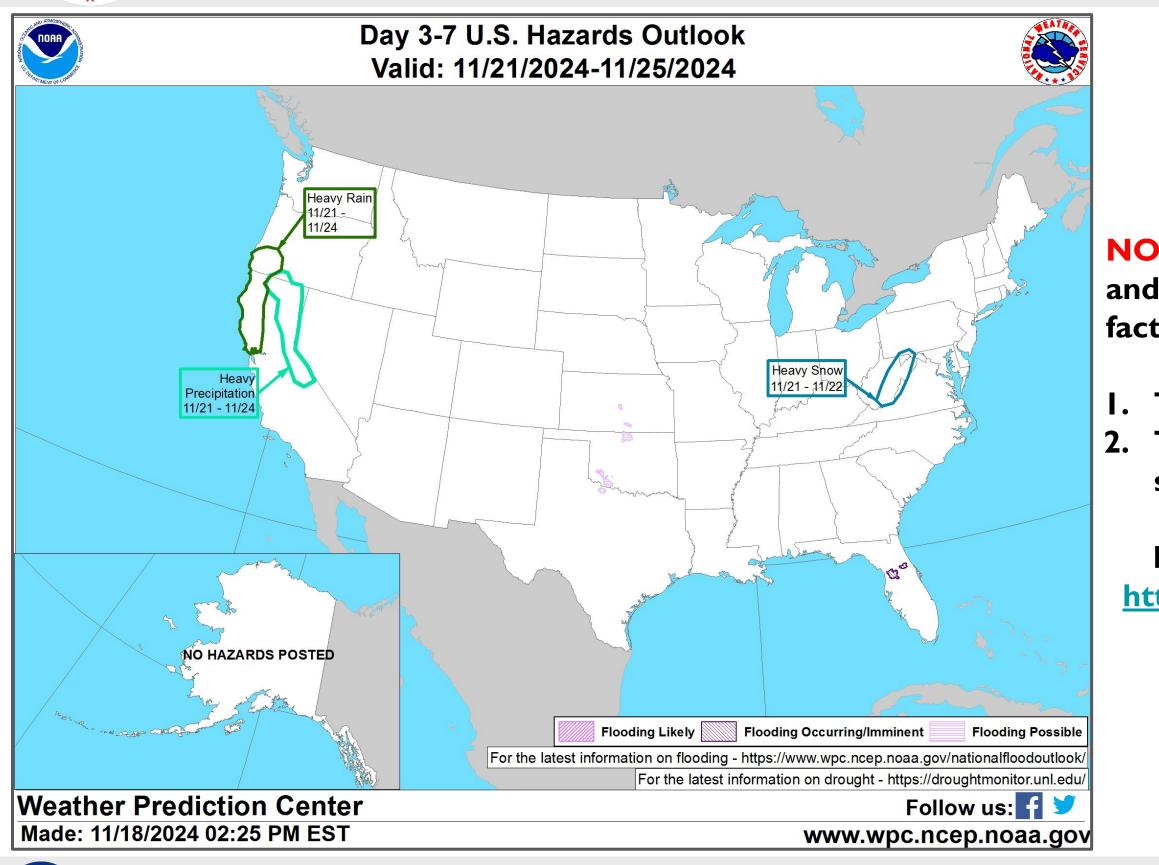
### Saturday's Weather





### No significant weather expected.

### "Day 3-7" Hazards Outlook



National Oceanic and Atmospheric Administration

U.S. Department of Commerce

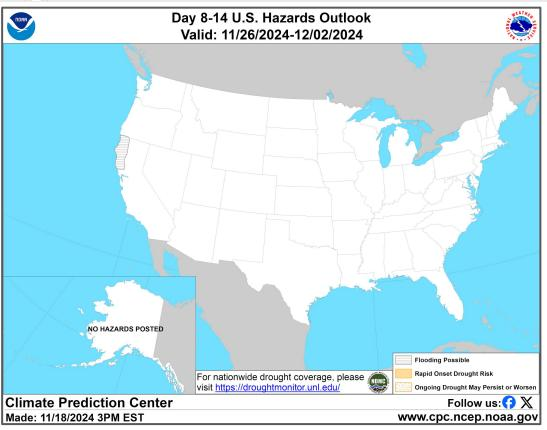
**NOTE:** These outlooks are issued in the afternoon and only issued on weekdays. Because of that and the fact that these slides are issued in the mornings:

The "day 3-7" will really be days 2-6
 This slide will be hidden on Mondays and Sundays so the data/information is not too old

For additional information on this outlook go to <a href="https://origin.wpc.ncep.noaa.gov/threats/threats.php">https://origin.wpc.ncep.noaa.gov/threats/threats.php</a>



### "Day 8-14" Hazards Outlook

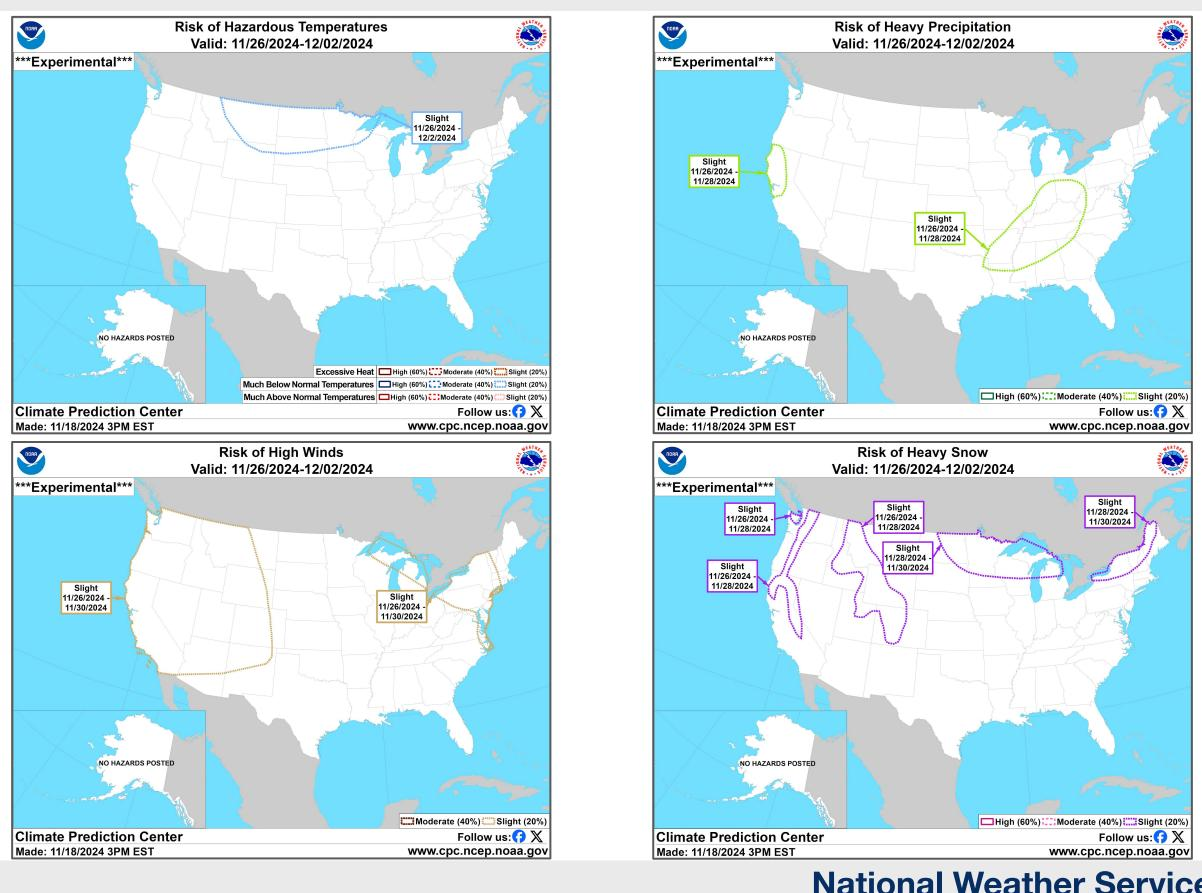


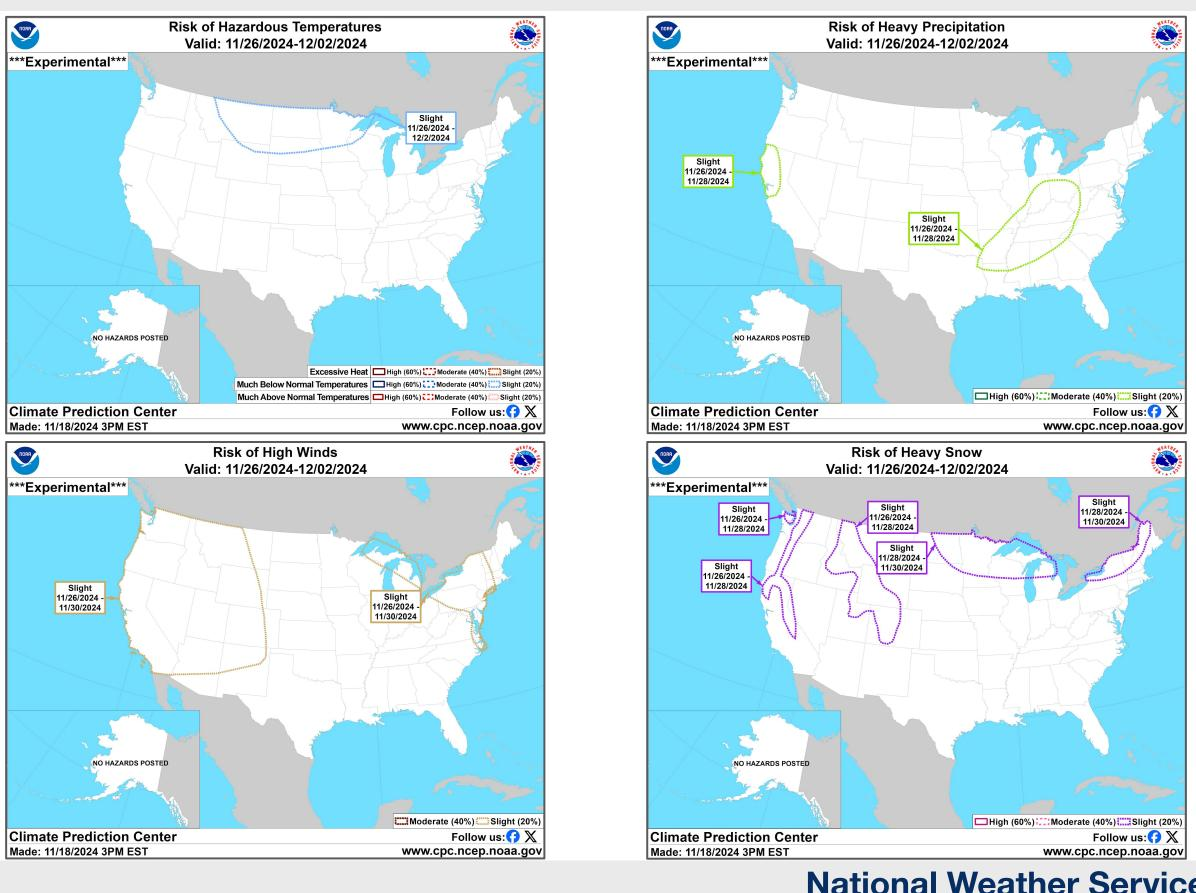
**NOTE:** These outlooks are issued in the afternoon and only issued on weekdays. Because of that and the fact that these slides are issued in the mornings:

- I. The "day 8-14" will really be days 7-13
- 2. This slide will be hidden on Mondays and Sundays so the data/information is not too old

For additional information on this outlook go to https://www.cpc.ncep.noaa.gov/products/predictio ns/threats/threats.php

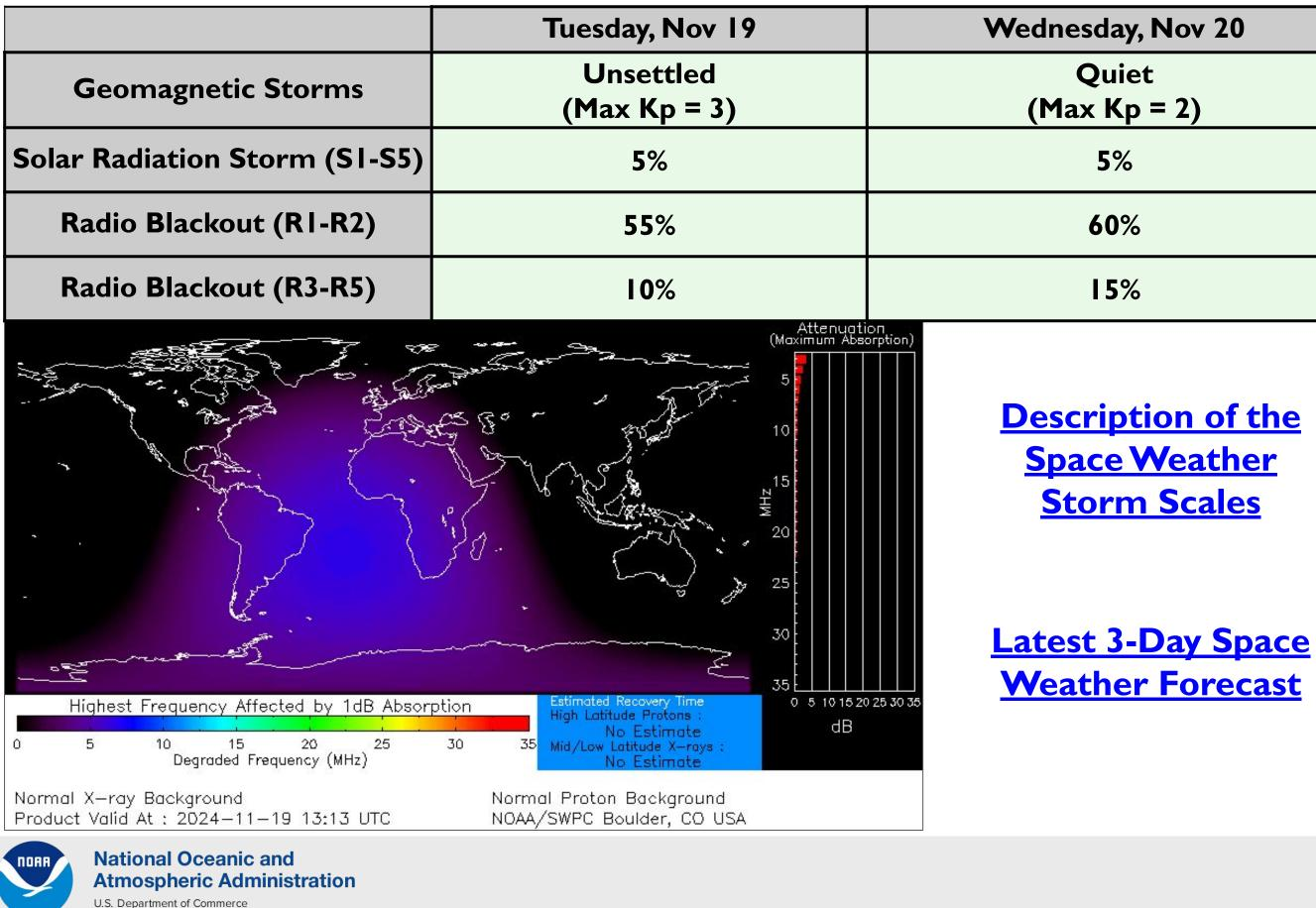









### Space Weather 3-Day Forecast



ov 20	Thursday, Nov 21
2)	Quiet (Max Kp = 2)
2)	(Max  Kp = 2)
	5%
	60%
	I 5%



	Weather "Threat" Matrix for FEMA Region VI					
Color	Definition	Criteria				
Green	Little to None Safety: Rarely a Direct Threat to Life and Property Impact Potential: Typically Results in Little Inconvenience to Daily Routines	Severe: Marginal Risk from SPC Flooding: Minor flooding expected over localized areas Tropical: None Fire Weather: No Watches/Warnings, fuel moisture above 10% or green up active	<ul> <li>Thunderstore</li> <li>afternoon;</li> <li>knock down</li> <li>Something</li> <li>day in a particular seabreezed</li> </ul>			
Yellow	<b>Minor</b> Safety: Rarely a Direct Threat to Life and Property Impact Potential: Typically Results in Some Inconvenience to Daily Life	Severe: Slight Risk from SPC Flooding: Nuisance flooded expected for a widespread area, or Minor flooding expected over isolated areas Tropical: A weak tropical wave expected to move towards or near any coastline Fire Weather: Red Flag Watches/Warnings and/or SPC outlines enhanced or critical fire outlook	<ul> <li>2-3 inches of central AR (brief) streed (brief) streed streed streed streed two tornad reports of streed and ~1" hat</li> </ul>			
Orange	<b>Moderate</b> Safety: Often Threatening to Life and Property, Some Damage Unavoidable Impact Potential: Typically Results in Minor Disruption to Daily Life	Severe: Enhanced Risk from SPC Flooding: Minor flooding expected over a widespread area (including urban locations), or Moderate flooding expected over isolated areas Tropical: A Tropical Storm expected to move towards or near any coastline Fire: Critical fire outlook for more than 2 consecutive days, Warnings for 2 or more consecutive days, D3-D4 drought conditions	<ul> <li>A snow/sle through or morning; tr</li> <li>Numerous tornadoes reports of v damaging h</li> <li>Some large advertised,</li> </ul>			
Red	Major Safety: Extensive Property Damage Likely, Life Saving Actions Also will be Needed Impact Potential: Will likely result in Large Disruption to Daily Life	Severe: Moderate Risk from SPC Flooding: Moderate flooding expected over a widespread area (including urban locations) Tropical: A Hurricane expected to move towards or near any coastline Fire: Large areas of critical conditions for 2 or more days, Warnings for 3 or more days, Severe to extreme drought	<ul> <li>A Category towards the</li> <li>Widespread tornadoes, and destrue</li> <li>Large fires with critical expected to</li> </ul>			
Purple	<b>Extreme</b> Safety: Property Damage Unavoidable, Immediate Action to Save Life will be Needed Impact Potential: Typically Results in Long-Lived Widespread Major Disruption to Daily Life	Severe: High Risk from SPC Flooding: Major flooding expected over a widespread area (including urban locations) Tropical: A Major Hurricane (Cat3 or greater) expected to move towards or near any coastline Fire: Large area of critical conditions for 2 or more days, Warnings for 3 or more days, Long term (months) of severe to extreme drought	<ul> <li>A Category the SE LA; r and damag tomorrow</li> <li>Widespreat tornado ou lived, very intense sto</li> </ul>			

#### Example(s)

torms expected over LA this n; a few may produce winds to wn a few trees

ng that happens almost every particular season such as

e storms in coastal TX

s of rainfall expected over R today and tonight; some minor eet flooding possible

l severe storms possible, one or adoes expected, along with f strong winds/wind damage nail

leet mix is expected to move or near the DFW area tomorrow travel impacts likely

is severe storms possible, a few s possible along with several f wind damage along with g hail

ge fires reported, burn bans d, critical conditions expected

ry 1 hurricane will be moving the NW Gulf in the next few days ad severe storms likely, strong s, widespread wind damage, ructive hail

s ongoing throughout the area cal fire weather conditions to continue

ry 4 hurricane is headed towards ; major storm surge, flooding aging winds anticipated to begin v

ad severe storms expected, outbreak probable with longy widespread and particularly torms Criteria for the color codes in this briefing is to the left, please provide any feedback to

sr-srh.roc@noaa.gov



### **National Weather Service**

Southern Region Headquarters Regional Operations Center Fort Worth, TX





# ters

Facebook: NWSSouthern

Twitter: NWSSouthern