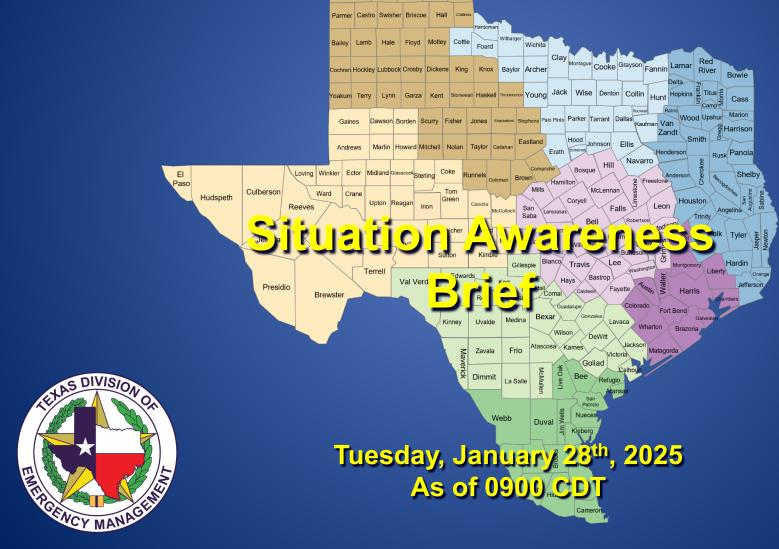
Texas Division of Emergine Storman Hansford Ochitree Lyscont Harvey References Annual Management Texas Stare Filter Carson Of Meeter Deartoring Randol Power of Participations Center



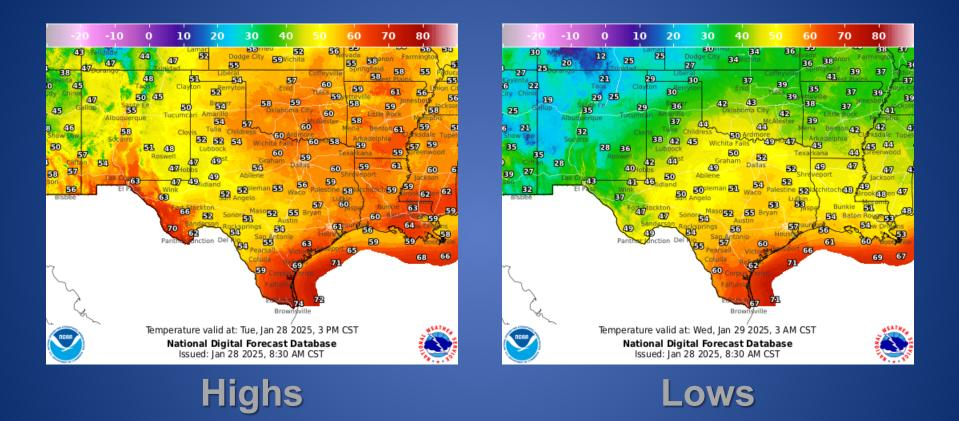
Incidents Reported to the State Operations Center (last 24 hours)

DATE	SUBJECT	LOCATION
01/27/25	Initial Report of a Cyber Incident	Jefferson County
01/27/25	Initial report of a Boil Water Notice	Fort Bend County
01/27/25	Final Report of a Boil Water Notice	Brazoria County

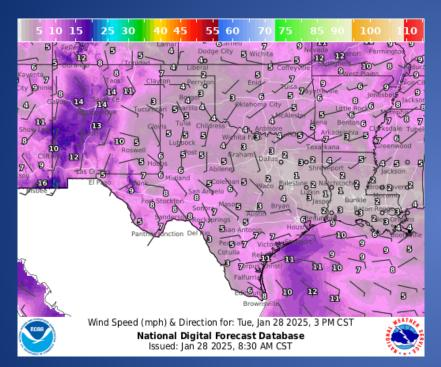
Informational Products Distributed by the State Operations Center

DATE	SUBJECT
01/27/25	25-0003 20JAN Winter Weather SITREP 7
01/27/25	NWS West Gulf RFC: Locally Heavy Rainfall Expected This Week, Rivers Will Respond
01/27/25	Texas A&M Forest Service Fire Potential Update
01/27/25	NWS Midland/Odessa: Weekly Weather Hazards Briefing Jan. 27 - Feb. 2
01/27/25	NWS Brownsville: February-April 2025 Climate Outlook: Not Expecting Another Arctic Blast as Forecast for Dry Trends and Warmer Than Normal Temperatures Remain Intact
01/27/25	TDEM Seeks Participants for The Texas Emergency Management Academy
01/28/25	NWS Lake Charles, LA: Increasing Risk for Severe Weather Thursday

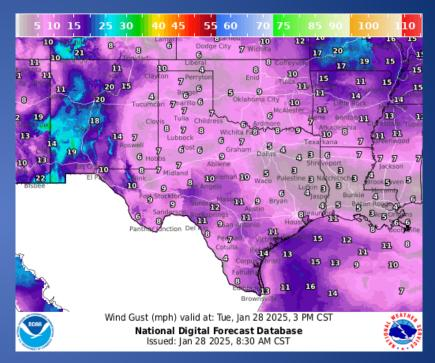
Weather Forecast



Weather Forecast

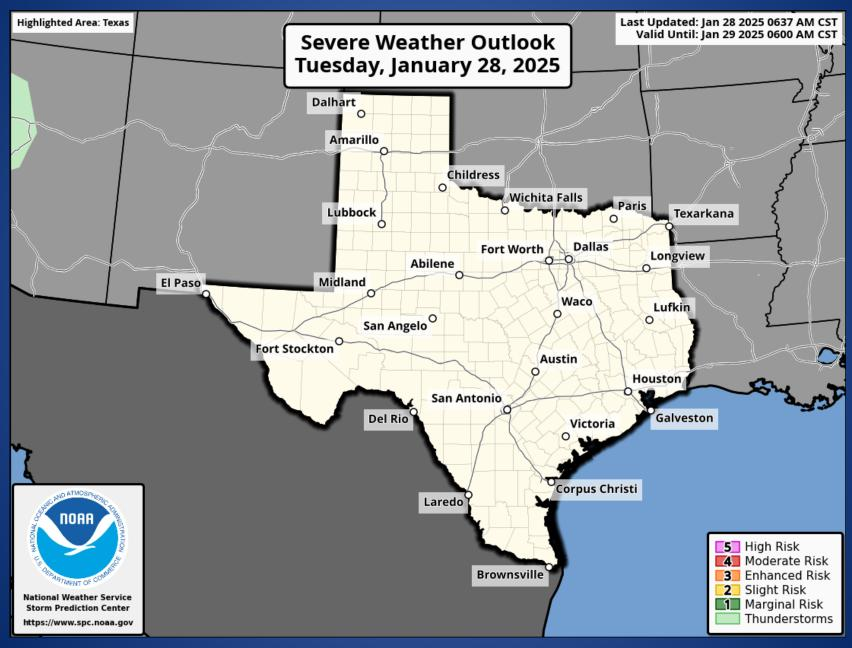


Wind Speeds




Gusts

Hazardous Weather

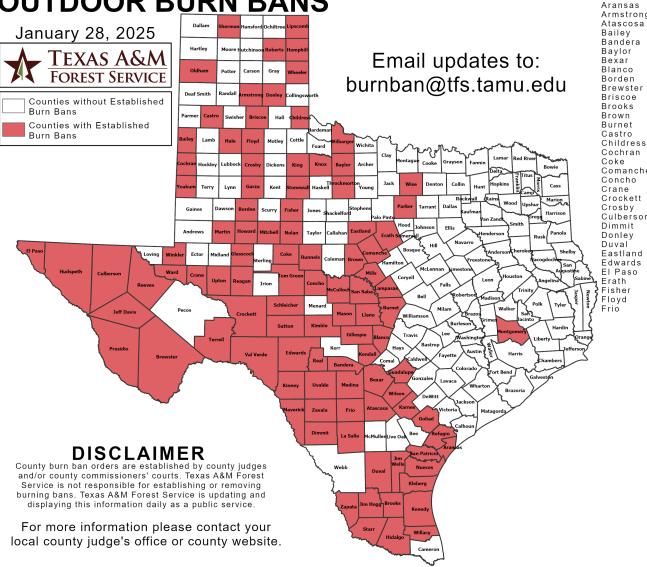


Fire Danger Forecast



Burn Ban

OUTDOOR BURN BANS

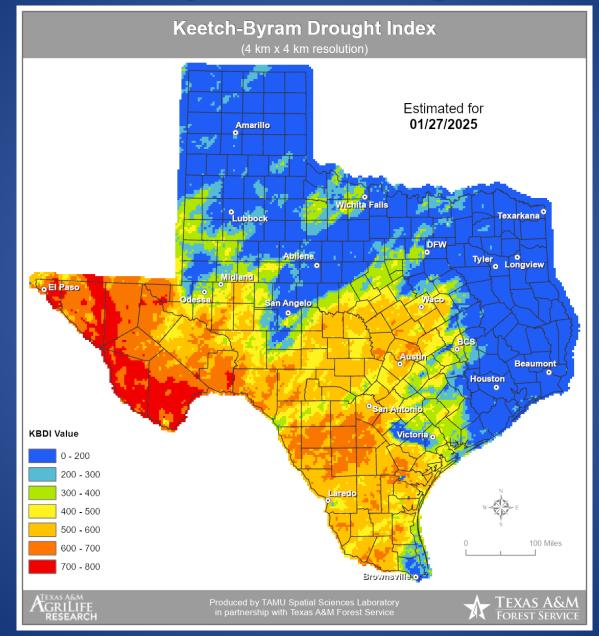


Counties	with	Burn	Bans:	101
----------	------	------	-------	-----

-		
g	Garza Gillespie Glasscock Goliad Guadalupe Hale Hemphill Hidalgo Howard Hudspeth Jeff Davis Jim Hogg Jim Wells Karnes Kenedy	Nueces Oldham Parker Presidio Reagan Real Reeves Refugio Roberts Runnels San Patricio San Patricio San Patricio San Saba Schleicher Sherman Starr Stonewall
	Kimble	Sutton
е	King Kinney	Terrell Throckmorton
e	Kleberg	Tom Green
	Knox	Upton
	Lampasas	Uvalde
	La Salle	Val Verde
n	Lipscomb	Ward
	Llano	Wheeler
	McCulloch Martin	Wilbarger Willacy
	Mason	Wilson
	Maverick	Winkler
	Medina	Wise
	Mills	Yoakum
	Mitchell	Zapata
	Montgomery Nolan	Zavala

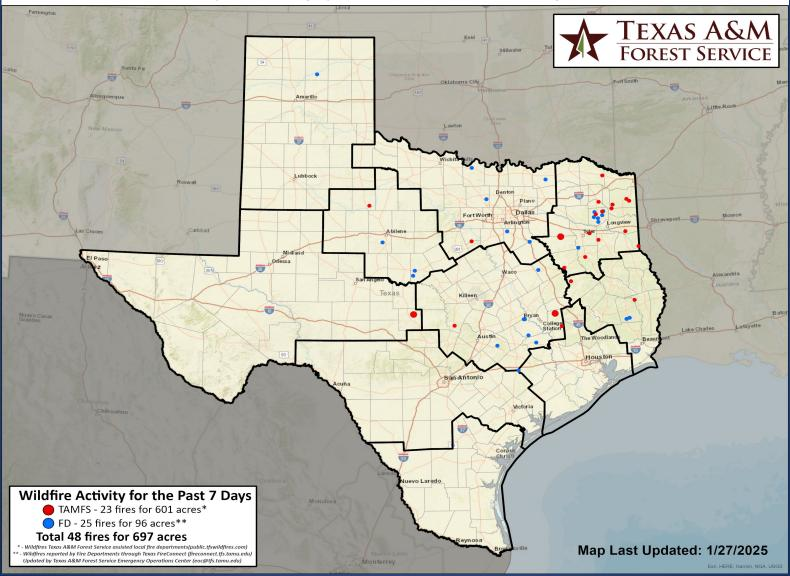
RED FLAG WARNINGS: www.weather.gov Additional map formats available at https://tfsweb.tamu.edu/Burnbans/

Keetch-Byram Drought Index



Fire Activity (*Last 24 Hours)

Report of 31 (No Change) fires and 1274 (No Change) acres have been burned this year. There are 101 (+1) counties with burn bans. The Keetch–Byram Drought Index list contains 79 (No Change) counties with an average over 400.



Training

DATES		TITLE	COURSE	LOCATION
01/28/25	01/28/25	Debris Management	G-202	El Paso
01/28/25	01/28/25	Local Mitigation Planning Training	G-318	Austin
01/28/25	01/28/25	Public Safety CBRNE Response Sampling Techniques and Guidelines	PER-222	Austin

Statewide Significant Events

DATES		LOCATION	EVENT
01/17/25	02/08/25	Ft Worth	Fort Worth Stock Show and Rodeo

Exercises

DATES		AGENCY/LOCATION	TYPE: EXERCISE NAME
01/28/25	01/28/25	None	None
01/29/25		Rio Grande Juice Company 702 E Interstate Highway 2Mission, TX 78572	Rio Grande Juice Co. HAZMAT Release