



Prepared by Melissa Beat

FEMA Region 6 Weather Threat Briefing

Thursday, January 30, 2025

Disclaimer: The purpose of this briefing is to provide a <u>Regional</u> weather threat assessment and is meant as a general overview. County/Parish decision makers should consult their local NWS forecast offices for the latest detailed, local weather information.

To find your local NWS forecast office, go to <u>www.weather.gov/srh</u>.



- Slight risk (level 2 of 5) of severe storms today over ETX, LA. Marginal risk (level 1 of 5) Fri over far SE LA.
- Slight risk (level 2 of 4) of heavy rainfall/flash flooding today over SE OK, AR, NETX.
- Minor impacts (level 2 of 5) from snow today over N NM.
- Minor with isolated moderate river flooding expected into the weekend in N/ETX, SE OK, AR, LA.





FEMA Region 6 Threat Matrix

Next 7 days

	Thursday, Jan 30	Friday, Jan 3 I	Saturday, Feb I	Sunday, Feb 2	Monday, Feb 3	Tuesday, Feb 4	Wednesday, Feb 5
Severe Storms	ETX, LA	Far SE LA					
Heavy Rain / Flash Flooding	SE OK, AR, NETX						
Fire Weather							
Winter	N NM						
River Flooding	N/ETX, SE OK, AR, LA	N/ETX, SE OK, AR, LA	N/ETX, SE OK, AR, LA	N/ETX,LA	ETX,LA	ETX,LA	ETX,LA

Threat levels are based on FEMA Region 4 criteria. State or local threat level criteria may differ.

For more details on the colors in the threat matrix refer to the last slide in this briefing.

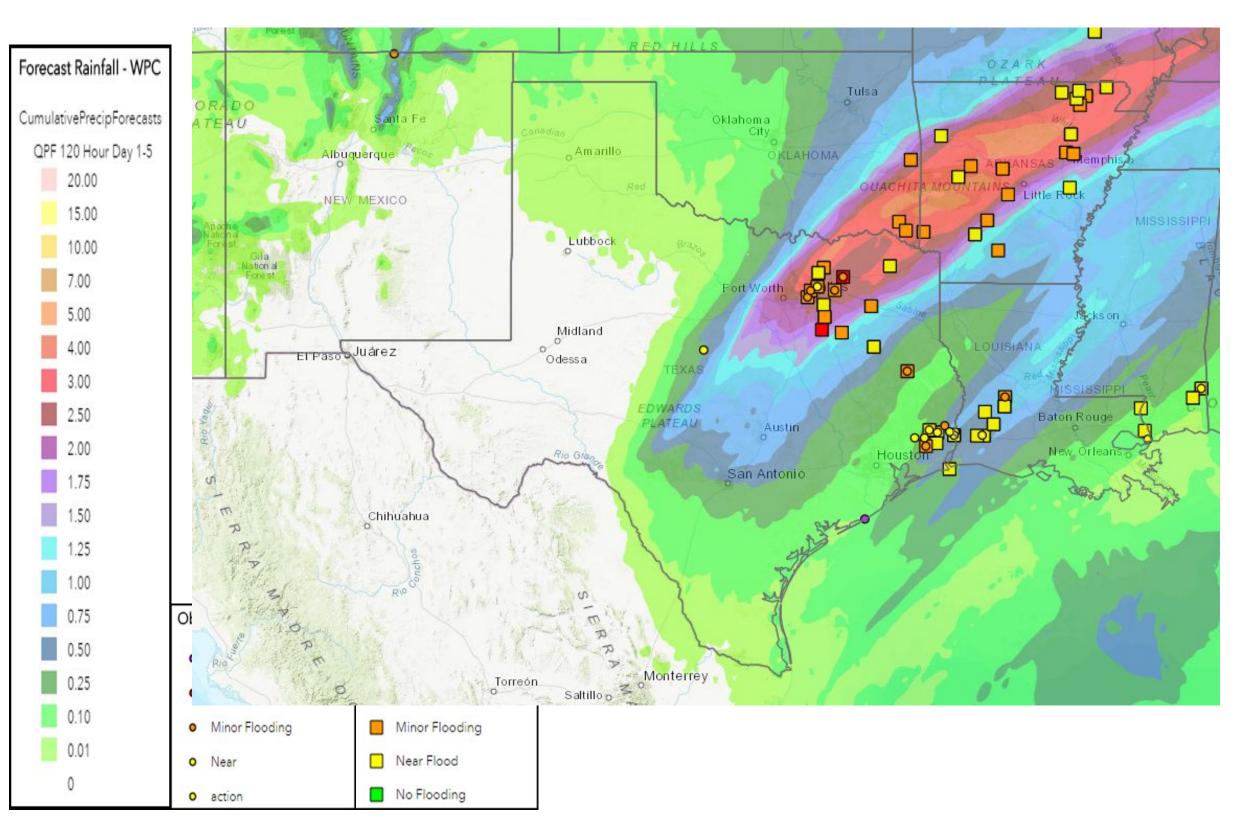
Risk Levels Little to None Minor Moderate Major Extreme





5-Day Precipitation Forecast & River Flood Status

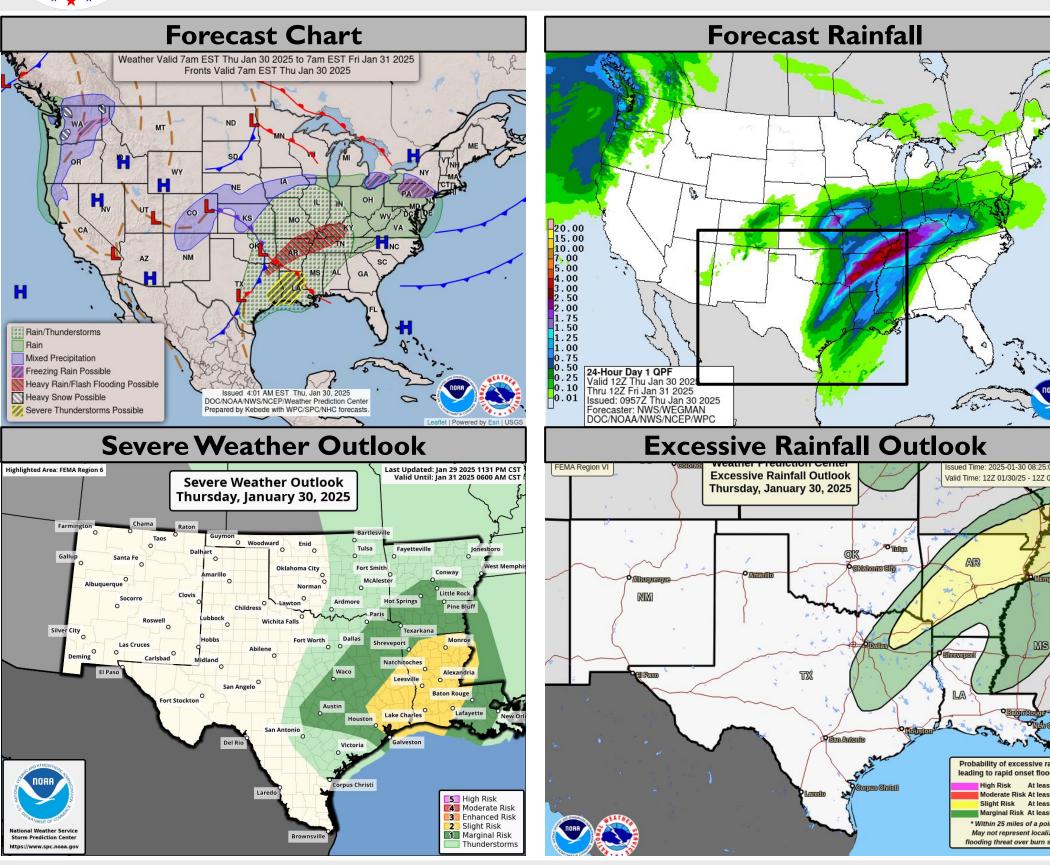
Note: Even though the image displays 5 days of forecasted rainfall, river forecasts only include 1-2 days of rainfall



Minor with isolated moderate river flooding expected in N/ETX, SE OK, AR, LA into the weekend with flooding of low-lying pastures, swampland, and secondary roads.



Today's Weather



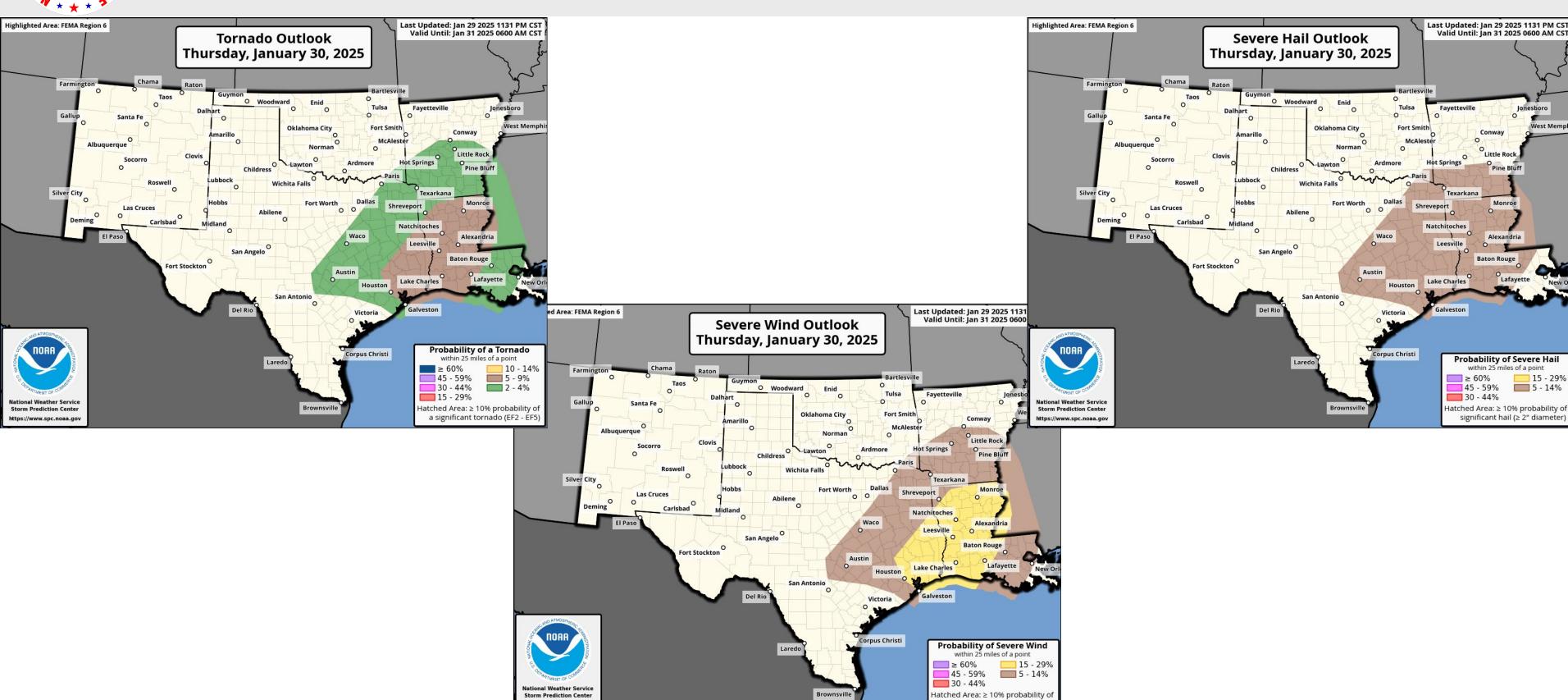
Slight risk (level 2 of 5) of severe storms over ETX, LA.

Slight risk (level 2 of 4) of heavy rainfall/flash flooding over SE OK, AR, NE TX.

Widespread minor with isolated moderate travel impacts in N NM due to accumulating snow.



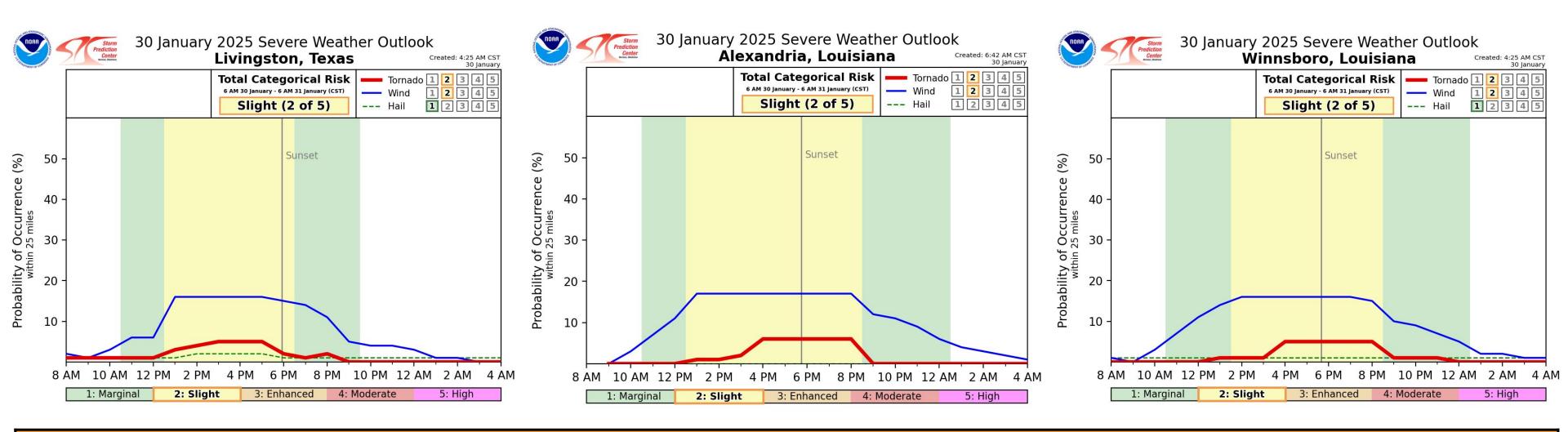
Today's Tornado & Severe Wind / Hail Probabilities







Today's Severe Thunderstorm Timing



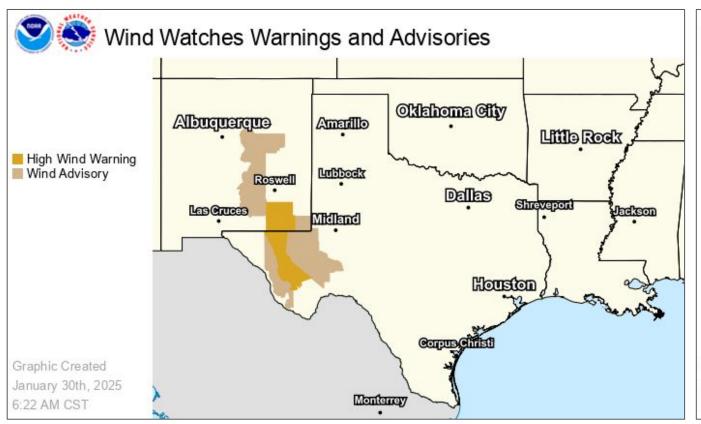
Chances are highest for severe thunderstorm hazards between I PM and 7 PM CT today for FEMA Region 6.

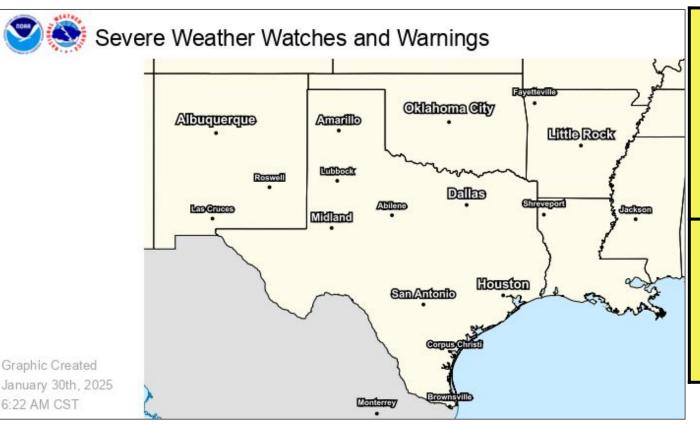




Watches, Warnings, and Advisories

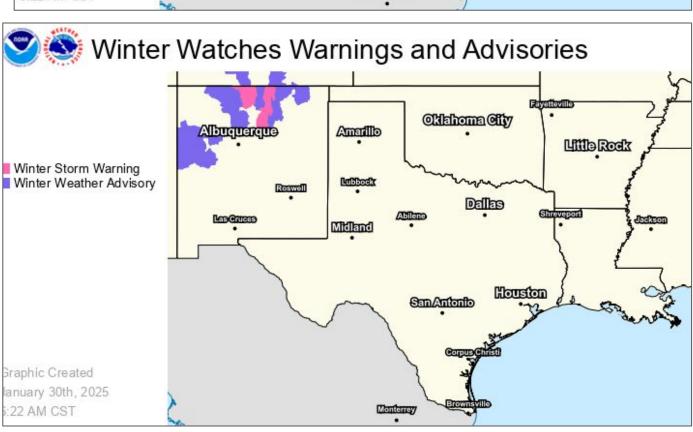
Wind, Severe, Winter, and Flood Hazards

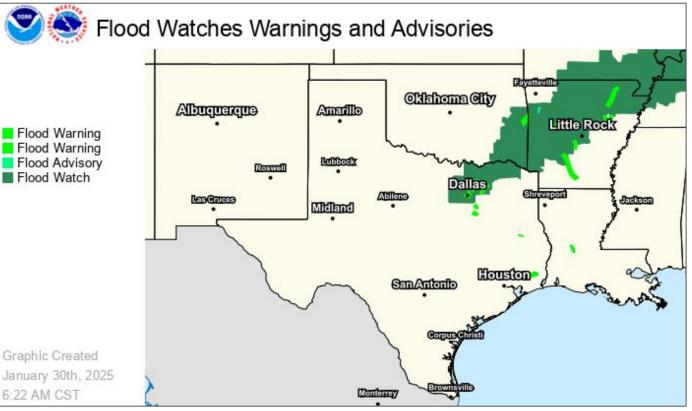




Winter Storm Warnings and Advisories in N NM for snow through late tonight.

Flood Watches in E OK, AR, N TX for heavy rain through this afternoon.



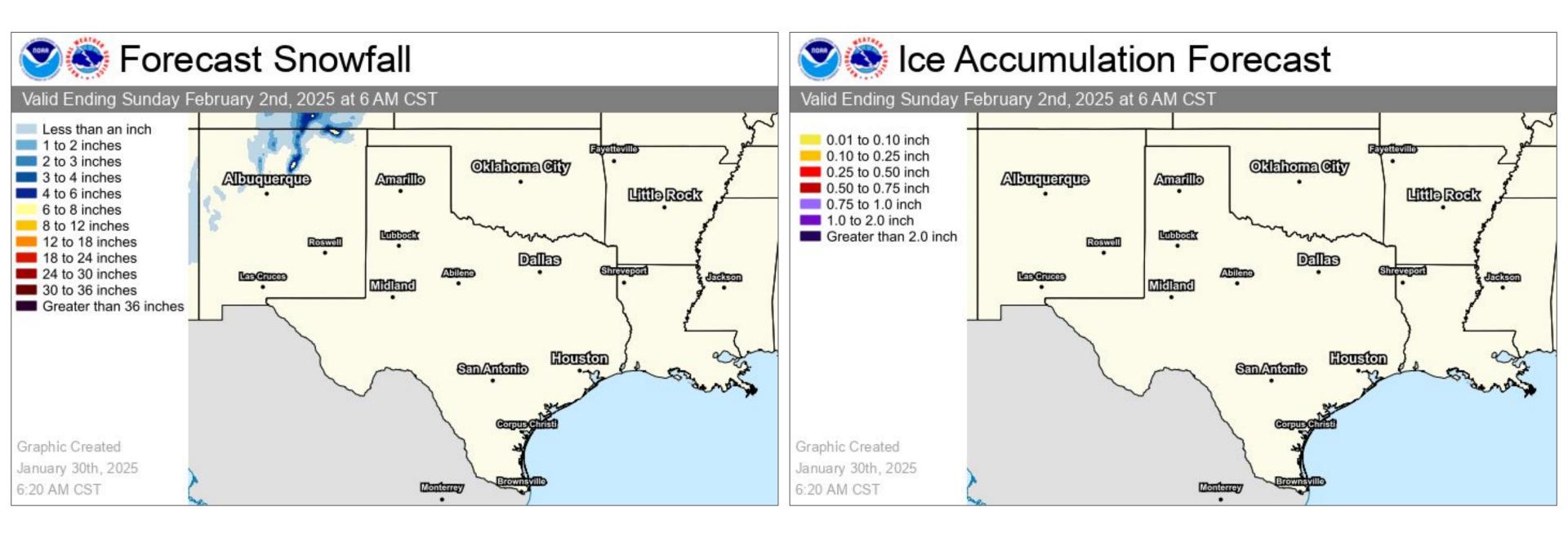






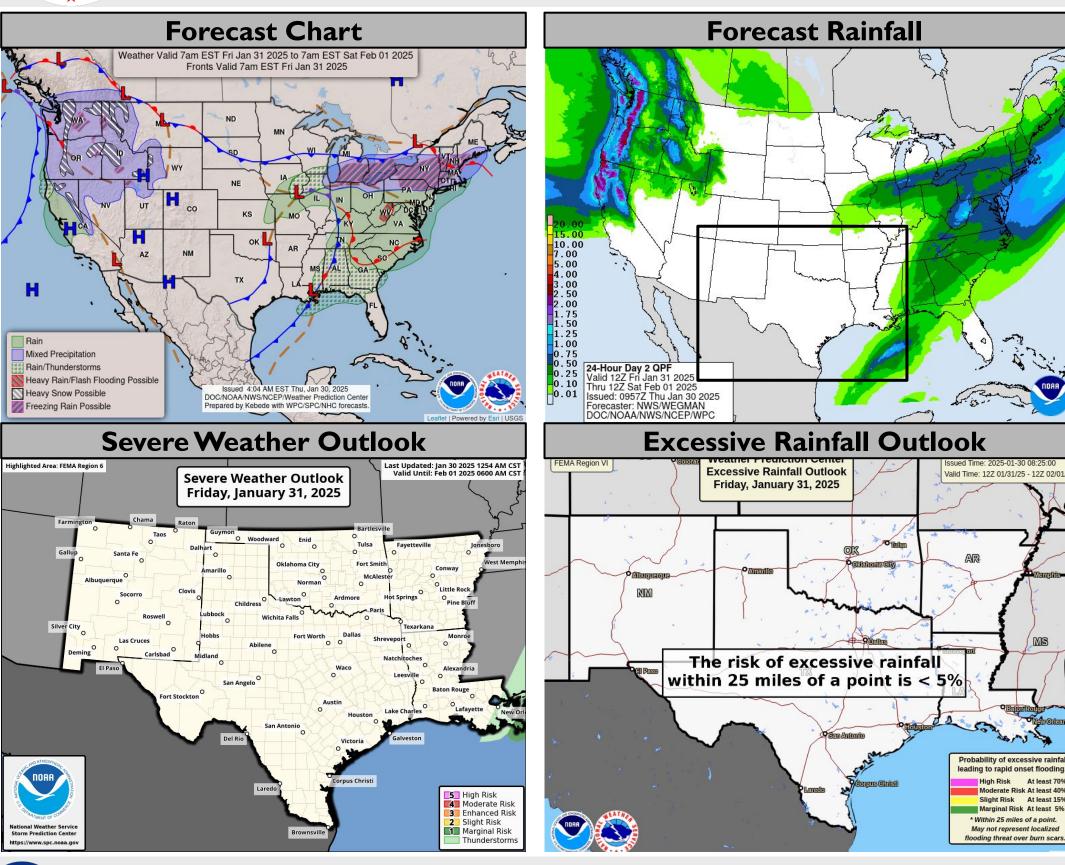
Winter Weather

Through the next 3 days





Tomorrow's Weather

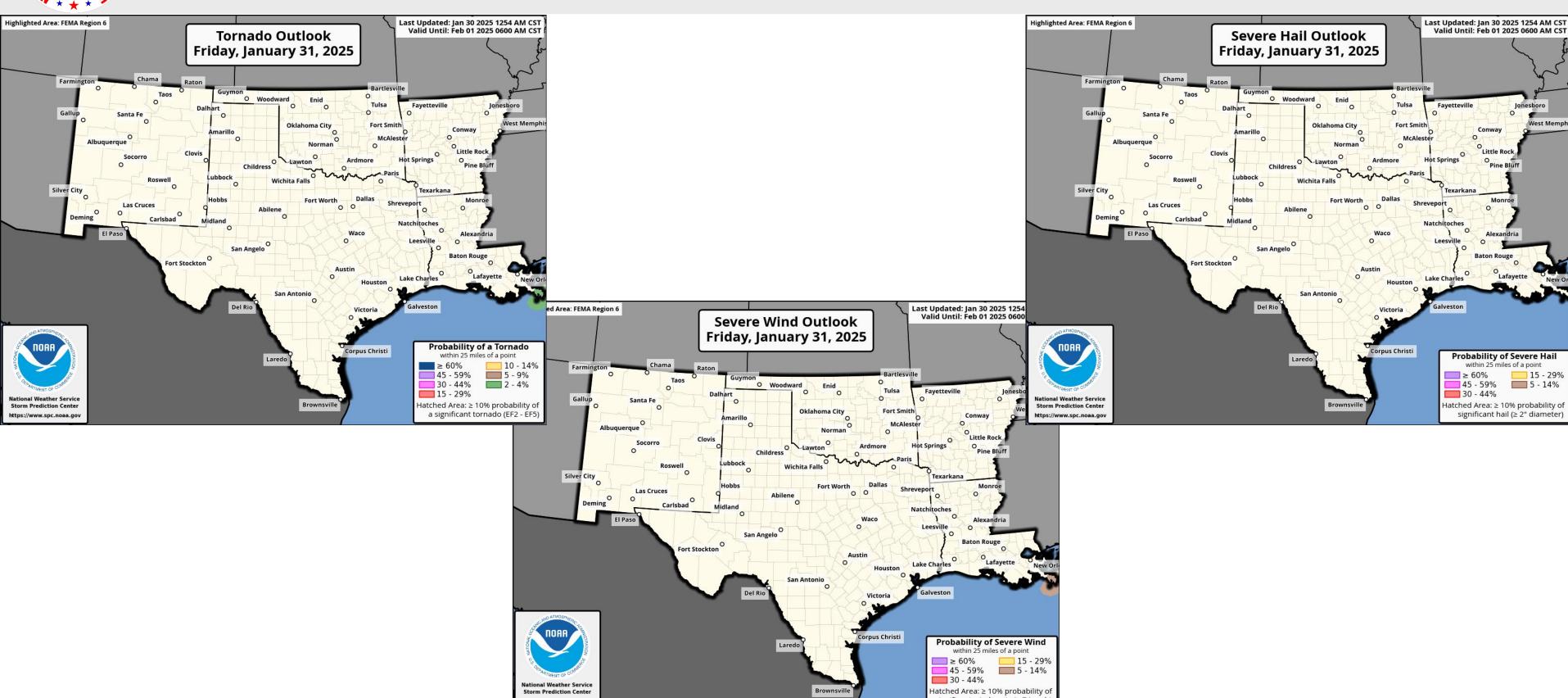


Marginal risk (level 1 of 5) of severe storms over far SE LA.



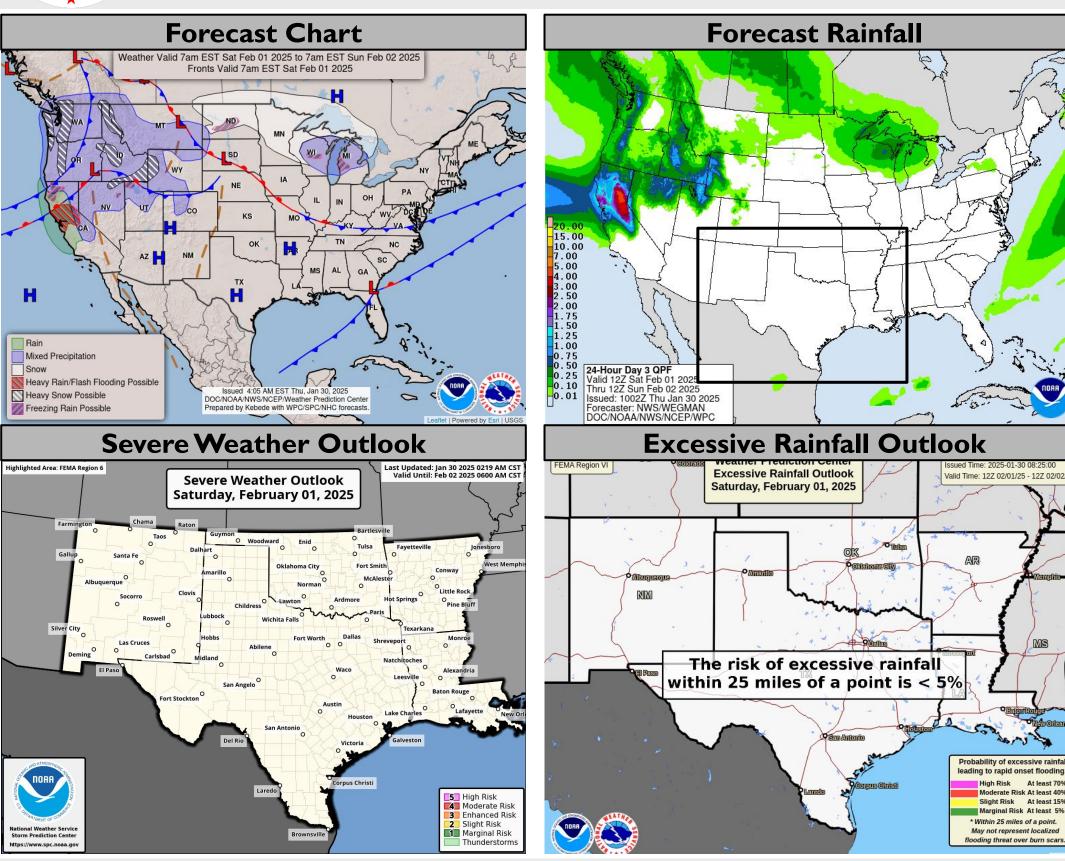


Tomorrow's Tornado & Severe Wind / Hail Probabilities



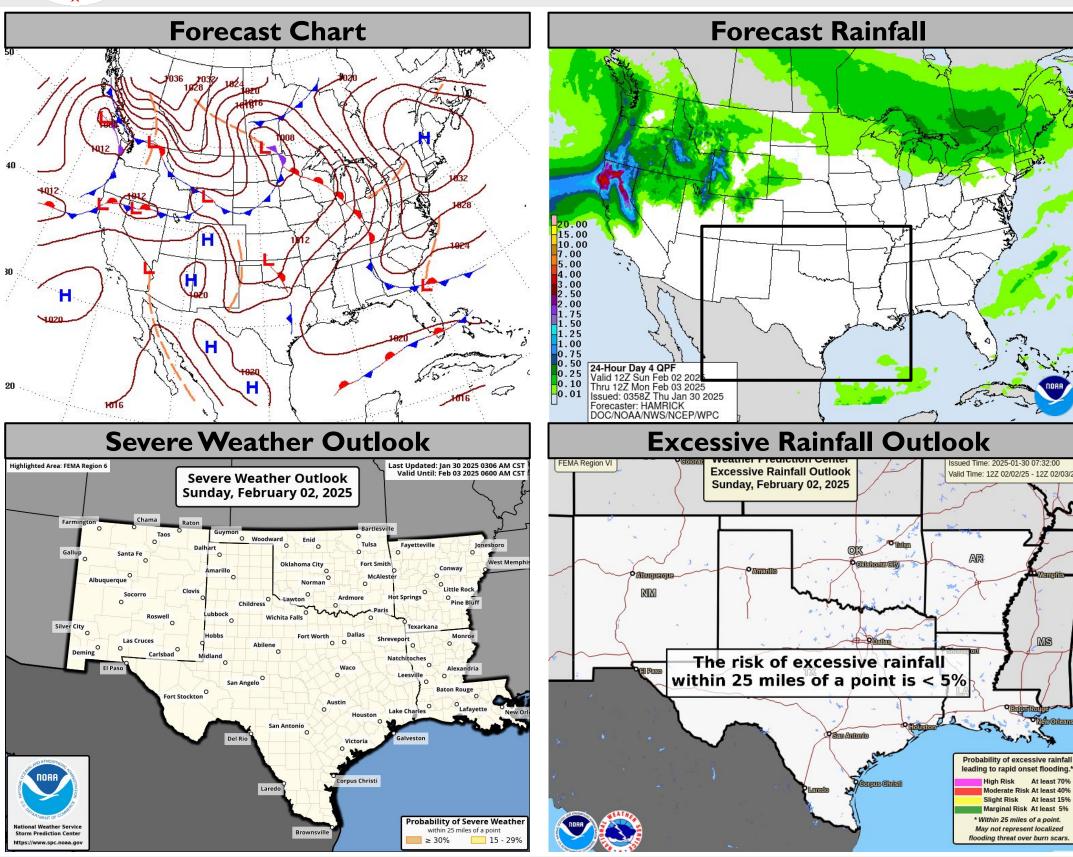


Saturday's Weather





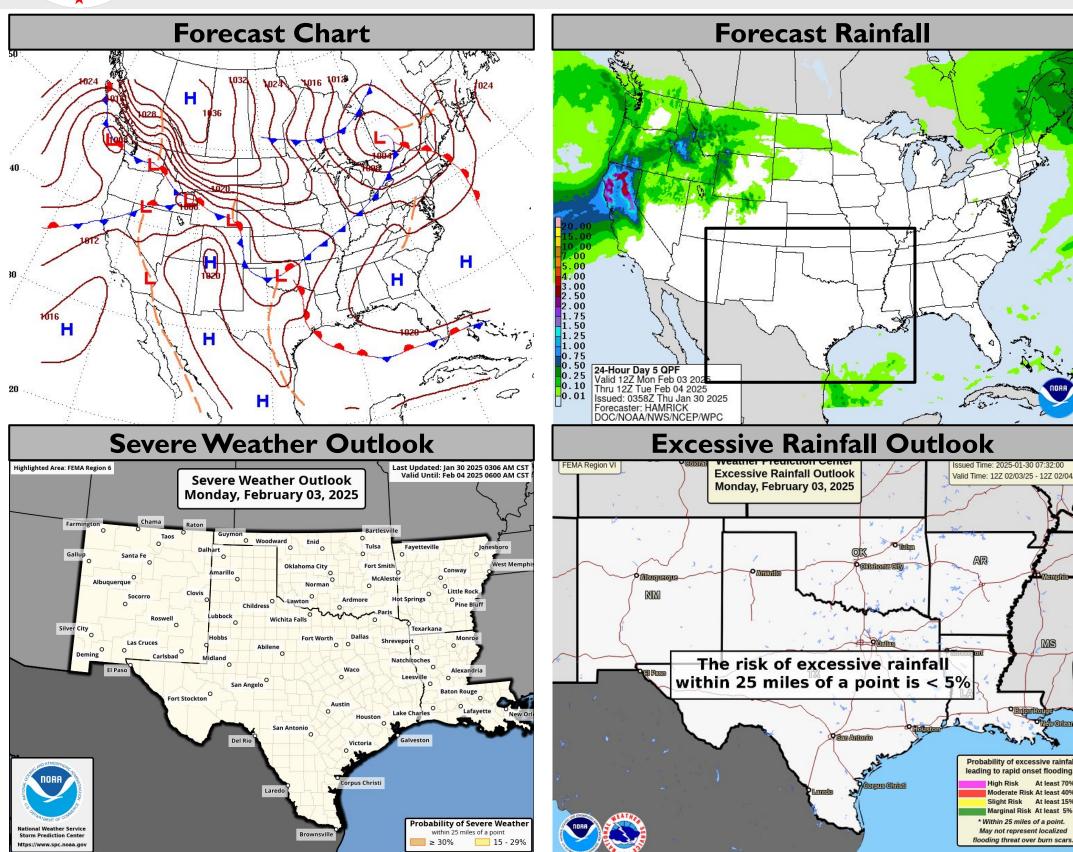
Sunday's Weather





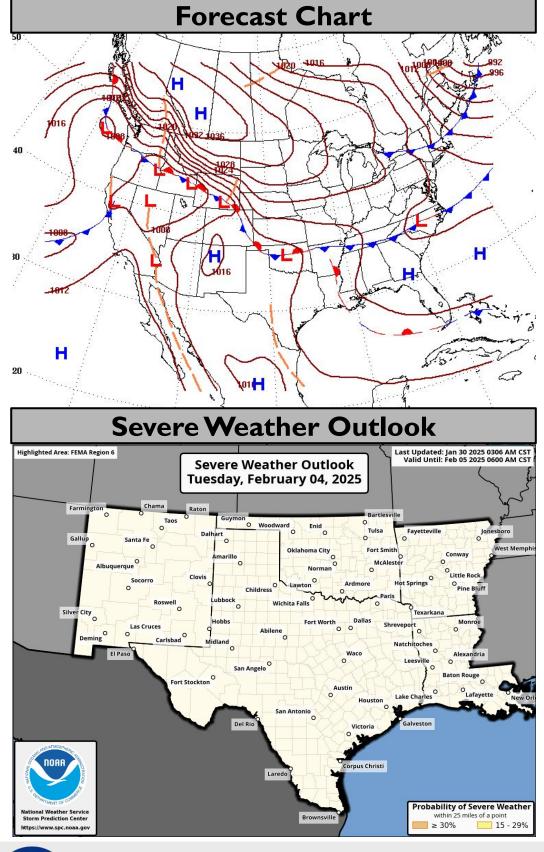


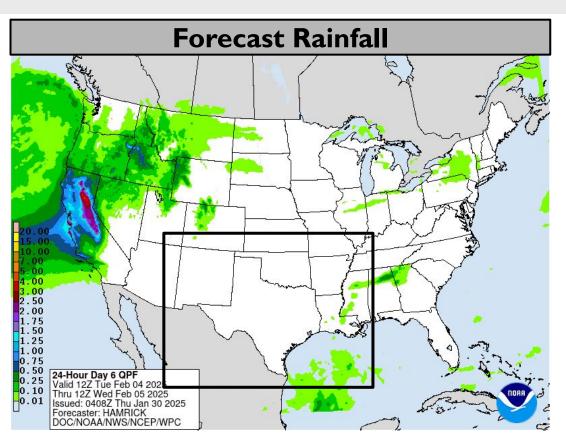
Monday's Weather





Tuesday's Weather

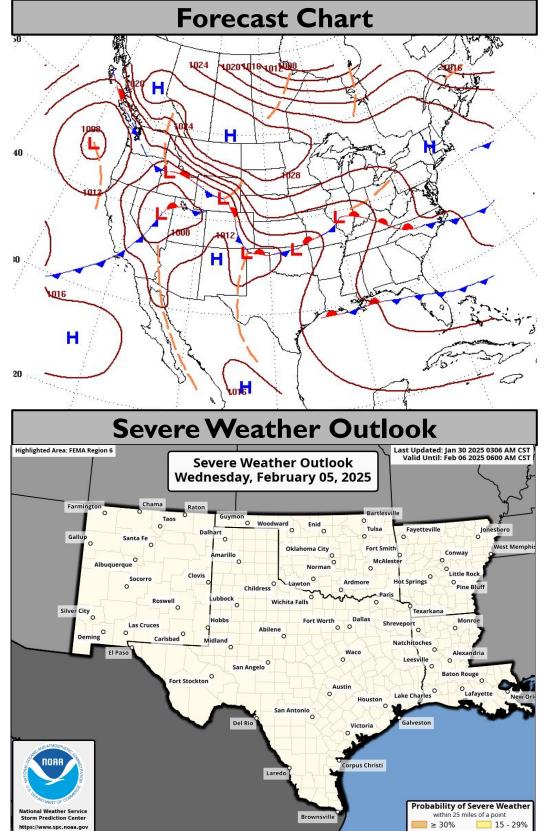


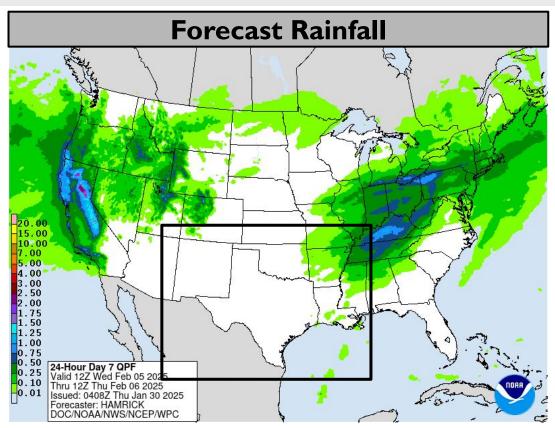


Excessive Rainfall Outlooks not available beyond Day 5



Wednesday's Weather

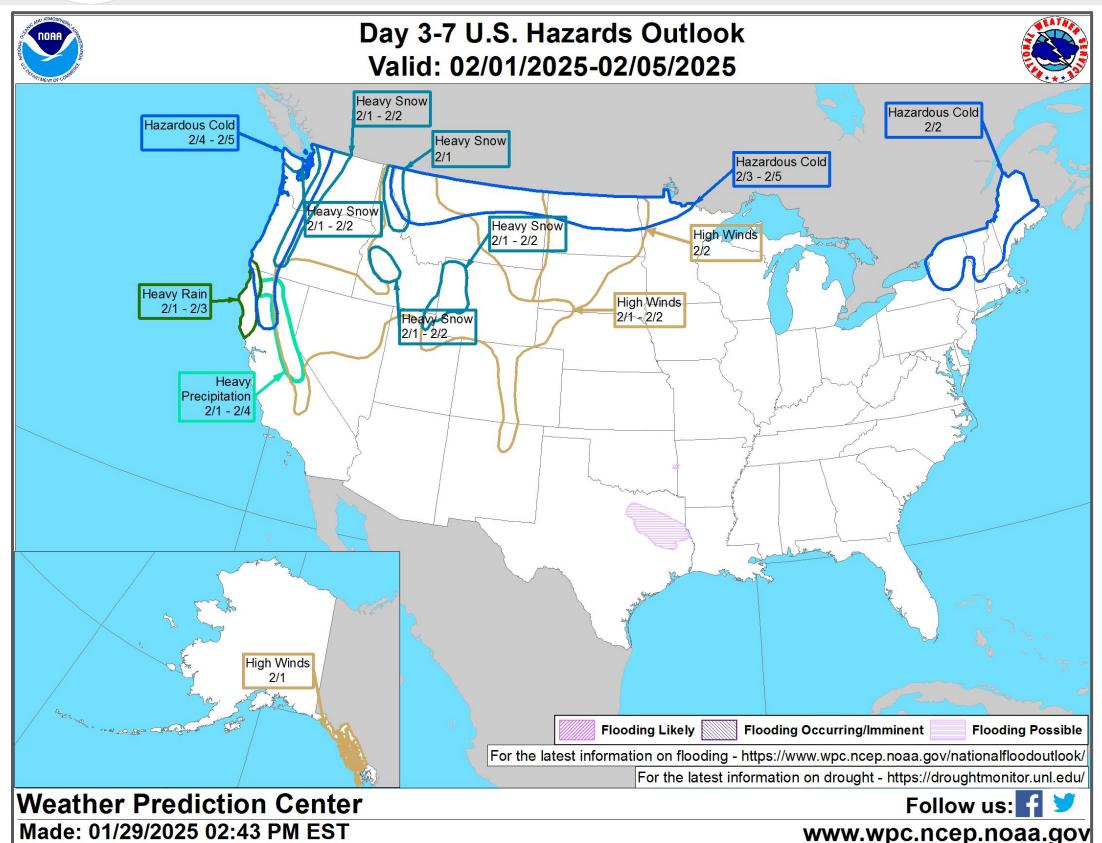




Excessive Rainfall Outlooks not available beyond Day 5



"Day 3-7" Hazards Outlook



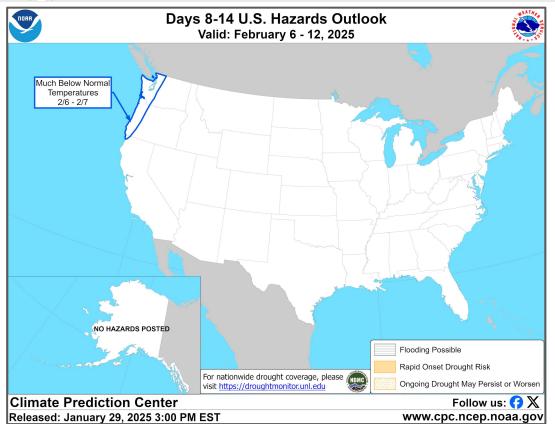
NOTE: These outlooks are issued in the afternoon and only issued on weekdays. Because of that and the fact that these slides are issued in the mornings:

- I. The "day 3-7" will really be days 2-6
- 2. This slide will be hidden on Mondays and Sundays so the data/information is not too old

For additional information on this outlook go to https://origin.wpc.ncep.noaa.gov/threats/threats.php



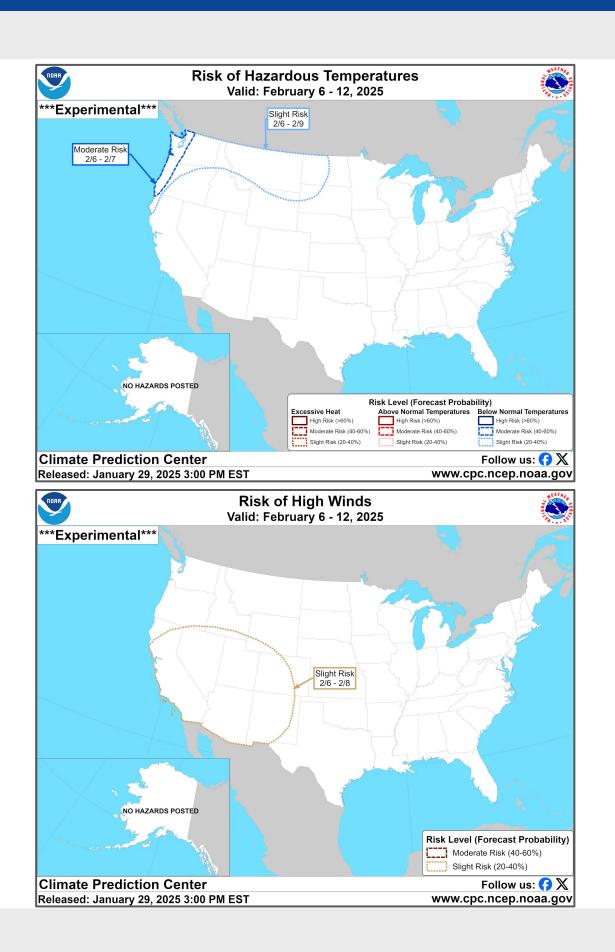
"Day 8-14" Hazards Outlook

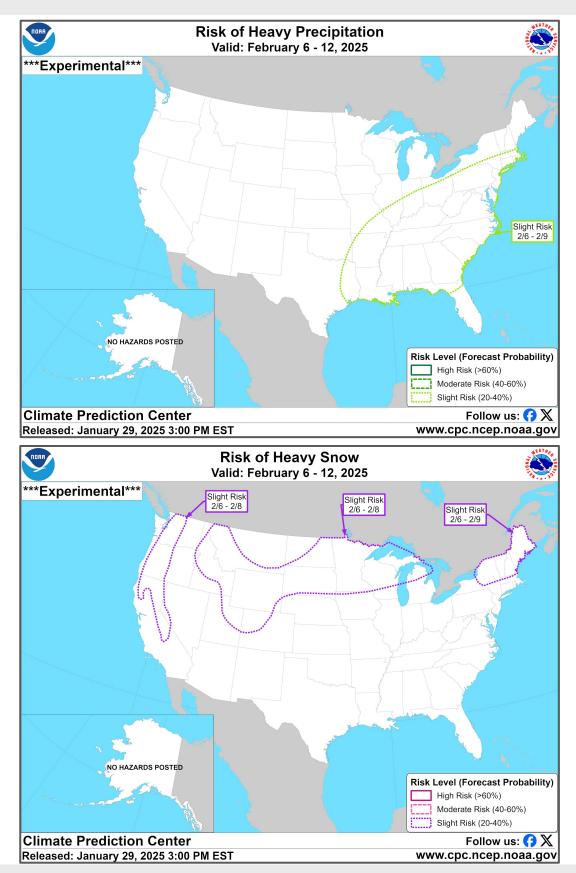


NOTE: These outlooks are issued in the afternoon and only issued on weekdays. Because of that and the fact that these slides are issued in the mornings:

- I. The "day 8-14" will really be days 7-13
- 2. This slide will be hidden on Mondays and Sundays so the data/information is not too old

For additional information on this outlook go to https://www.cpc.ncep.noaa.gov/products/predictio ns/threats/threats.php



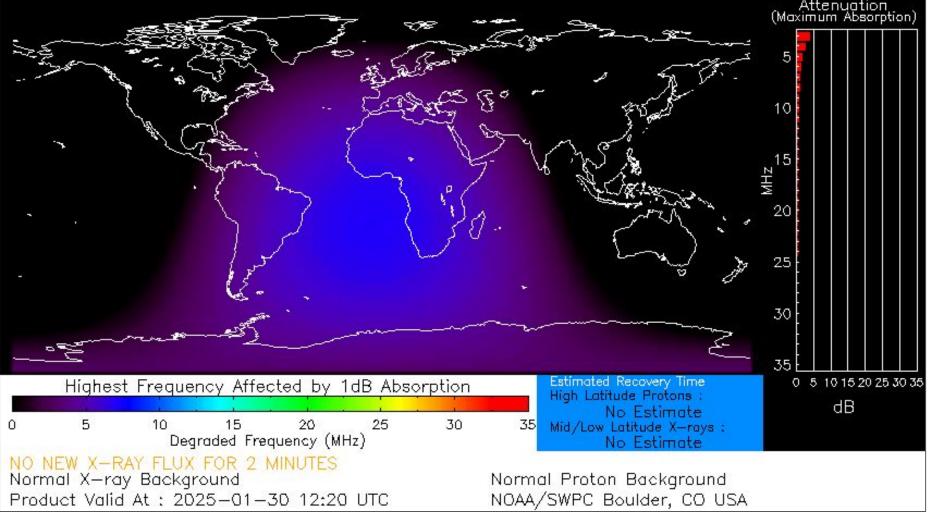






Space Weather 3-Day Forecast

	Thursday, Jan 30	Friday, Jan 3 I	Saturday, Feb I
Geomagnetic Storms	Unsettled (Max Kp = 3)	Unsettled (Max Kp = 3)	Active (Max Kp = 4)
Solar Radiation Storm (SI-S5)	1%	1%	1%
Radio Blackout (R1-R2)	35%	35%	35%
Radio Blackout (R3-R5)	5%	5%	5%



Space Weather Storm Scales

Latest 3-Day Space Weather Forecast

Updated SDO/HMI imagery from NASA is currently unavailable.



Weather "Threat" Matrix for FEMA Region VI							
Color	Definition	Criteria	Example(s)				
Green	Little to None Safety: Rarely a Direct Threat to Life and Property Impact Potential: Typically Results in Little Inconvenience to Daily Routines	Severe: Marginal Risk from SPC Flooding: Minor flooding expected over localized areas Tropical: None Fire Weather: No Watches/Warnings, fuel moisture above 10% or green up active	Thunderstorms expected over LA this afternoon; a few may produce winds to knock down a few trees Something that happens almost every day in a particular season such as seabreeze storms in coastal TX				
Yellow	Minor Safety: Rarely a Direct Threat to Life and Property Impact Potential: Typically Results in Some Inconvenience to Daily Life	Severe: Slight Risk from SPC Flooding: Nuisance flooded expected for a widespread area, or Minor flooding expected over isolated areas Tropical: A weak tropical wave expected to move towards or near any coastline Fire Weather: Red Flag Watches/Warnings and/or SPC outlines enhanced or critical fire outlook	 2-3 inches of rainfall expected over central AR today and tonight; some mino (brief) street flooding possible Scattered severe storms possible, one or two tornadoes expected, along with reports of strong winds/wind damage and ~1" hail 				
Orange	Moderate Safety: Often Threatening to Life and Property, Some Damage Unavoidable Impact Potential: Typically Results in Minor Disruption to Daily Life	Severe: Enhanced Risk from SPC Flooding: Minor flooding expected over a widespread area (including urban locations), or Moderate flooding expected over isolated areas Tropical: A Tropical Storm expected to move towards or near any coastline Fire: Critical fire outlook for more than 2 consecutive days, Warnings for 2 or more consecutive days, D3-D4 drought conditions	 A snow/sleet mix is expected to move through or near the DFW area tomorrow morning; travel impacts likely Numerous severe storms possible, a few tornadoes possible along with several reports of wind damage along with damaging hail Some large fires reported, burn bans advertised, critical conditions expected 				
Red	Major Safety: Extensive Property Damage Likely, Life Saving Actions Also will be Needed Impact Potential: Will likely result in Large Disruption to Daily Life	Severe: Moderate Risk from SPC Flooding: Moderate flooding expected over a widespread area (including urban locations) Tropical: A Hurricane expected to move towards or near any coastline Fire: Large areas of critical conditions for 2 or more days, Warnings for 3 or more days, Severe to extreme drought	 A Category 1 hurricane will be moving towards the NW Gulf in the next few days Widespread severe storms likely, strong tornadoes, widespread wind damage, and destructive hail Large fires ongoing throughout the area with critical fire weather conditions expected to continue 				
Purple	Extreme Safety: Property Damage Unavoidable, Immediate Action to Save Life will be Needed Impact Potential: Typically Results in Long-Lived Widespread Major Disruption to Daily Life	Severe: High Risk from SPC Flooding: Major flooding expected over a widespread area (including urban locations) Tropical: A Major Hurricane (Cat3 or greater) expected to move towards or near any coastline Fire: Large area of critical conditions for 2 or more days, Warnings for 3 or more days, Long term (months) of severe to extreme drought	 A Category 4 hurricane is headed towards the SE LA; major storm surge, flooding and damaging winds anticipated to begin tomorrow Widespread severe storms expected, tornado outbreak probable with long- lived, very widespread and particularly intense storms 				

Criteria for the color codes in this briefing is to the left, please provide any feedback to

sr-srh.roc@noaa.gov



National Weather Service

Southern Region Headquarters Regional Operations Center Fort Worth, TX



Phone: (682) 703-3747



Facebook: NWSSouthern



E-mail: sr-srh.roc@noaa.gov



Twitter: NWSSouthern



Web: www.weather.gov/srh