Texas Division of Emergan Shorman Hansford Ochiltree Lipscome Management Texas Strate Carson Comparations Center





Wednesday, February, 5th, 2025
As of 0900 CDT

Incidents Reported to the State Operations Center (last 24 hours)

DATE	SUBJECT	LOCATION		
02/04/25	Initial Report of a Boil Water Notice Hardin County			
02/04/25	Final Report of a Boil Water Notice	Trinity County		
02/04/25	Initial Report of a Warehouse Fire	Hidalgo County		
02/04/25	Initial Report of a Boil Water Notice	Bell County		
02/04/25	Initial Report of a Boil Water Notice (Onalaska WSC)	Polk County		
02/04/25	Initial Report of a Boil Water Notice (Pine Shadows East Public Water System)			
02/04/25	Initial Report of the Nockenut Road Fire Guadalupe Coun			
02/04/25	Update Report of a Warehouse Fire Hidalgo County			
02/04/25	Initial and Final Report of a Grassfire	Colorado County		
02/04/25	Final Report of a Boil Water Notice Medina County			
02/04/25	Final Report of the Nockenut Road Fire Guadalupe Count			
02/04/25	Initial and Final Report of a Grassfire Matagorda County			
02/04/25	Initial and Final Report of a School Bus Accident Randall County			
02/04/25	Final Report of a Warehouse Fire	Hidalgo County		
02/04/25	Final Report for the Blue Hills Fire	Moore County		

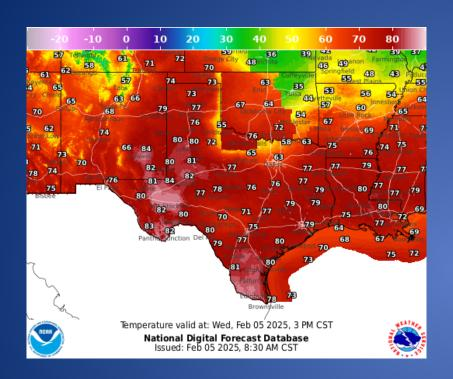
Incidents Reported to the State Operations Center (last 24 hours)

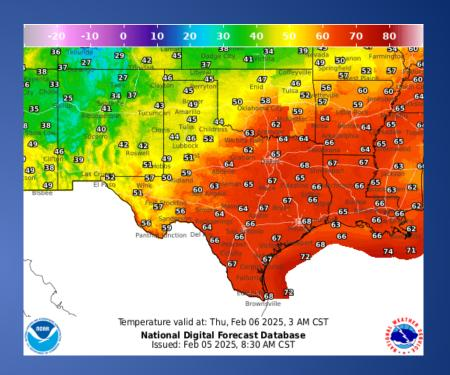
DATE	SUBJECT	LOCATION
02/04/25	Initial and Final Report of a Structure Fire	Hidalgo County

Informational Products Distributed by the State Operations Center

DATE	SUBJECT
ロンハハバンち	NWS El Paso, TX/Santa Teresa, NM: [REGISTER] 3rd Annual Earth, Wind, and Fire Integrated Warning Team Workshop
02/04/25	NWS El Paso, TX/Santa Teresa, NM: NWS Drought Information Statement

Weather Forecast

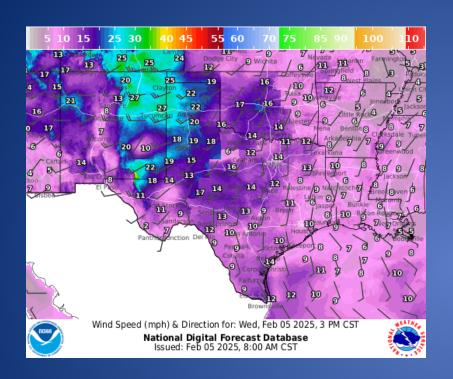


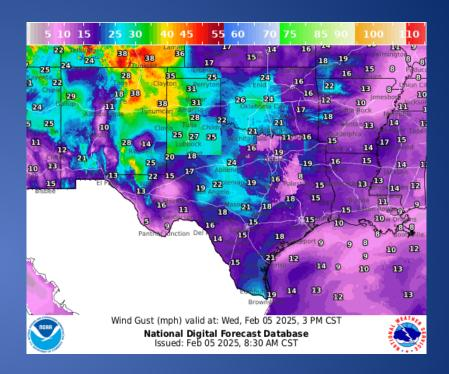


Highs

Lows

Weather Forecast

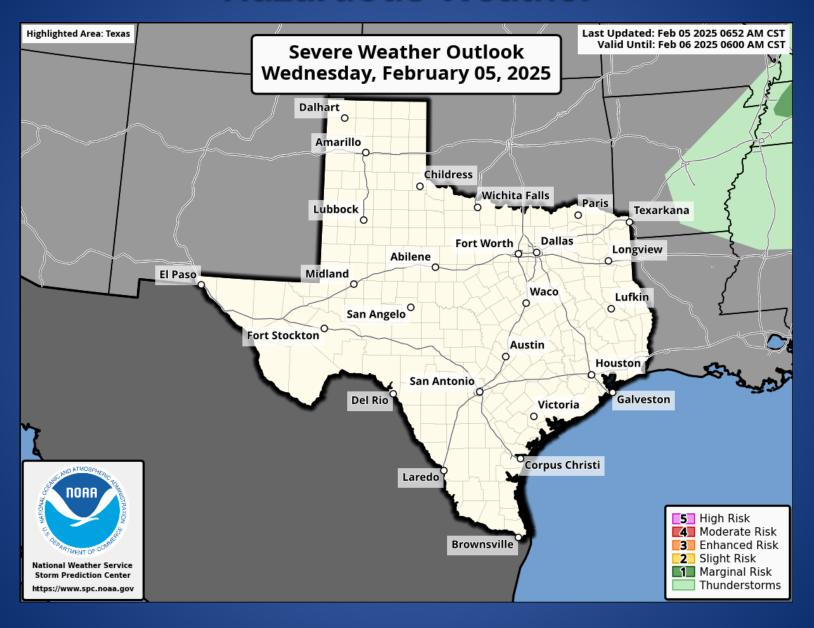




Wind Speeds

Gusts

Hazardous Weather



Weather Warnings/Advisories Issued

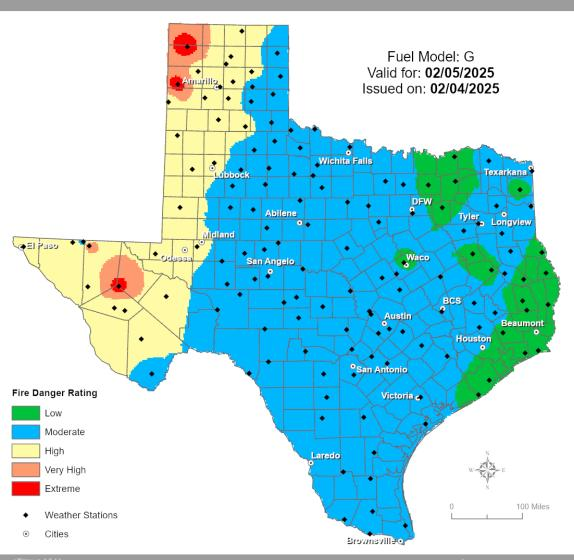
DATE	WARNING TYPE	LOCATION
02/04/25	Dense Fog Advisory Cancellation	Aransas, Bee, Calhoun, Goliad, Jim Wells, Kleberg, Nueces, Refugio, San Patricio and Victoria Counties
02/04/25	Dense Fog Advisory Extended	Aransas, Calhoun, Kleberg, Nueces, Refugio and San Patricio Counties
02/04/25	Flood Warning	Morris, Franklin and Titus Counties
02/04/25	Flood Warning Extension	Anderson, Cherokee, Houston, Smith and Wood Counties
02/04/25	Dense Fog Advisory	Aransas, Bosque, Brazoria, Calhoun, Cameron, Camp, Cass, Chambers, Collin, Comanche, Cooke, Coryell, Dallas, Delta, Eastland, Ellis, Erath, Fannin, Franklin, Galveston, Grayson, Gregg, Hamilton, Hardin, Harris, Harrison, Hemphill, Henderson, Hill, Hood, Hopkins, Hunt, Jack, Jackson, Jasper, Jefferson, Johnson, Kaufman, Kenedy, Kleberg, Lamar, Limestone, Marion, Matagorda, McLennan, Montague, Morris, Navarro, Newton, Nueces, Orange, Palo Pinto, Parker, Rains, Red River, Refugio, Rockwall, San Patricio, Smith, Somervell, Stephens, Tarrant, Titus, Tyler, Upshur, Van Zandt, Willacy Bowie, Wise, Wood and Young Counties

Weather Warnings/Advisories Issued

DATE	WARNING TYPE	LOCATION
02/05/25	Freezing Fog Advisory	Gray, Hansford, Hemphill, Hutchinson, Lipscomb, Ochiltree, Roberts and Wheeler Counties
02/05/25	Dense Fog Advisory	Bailey, Briscoe, Castro, Childress, Cochran, Cottle, Crosby, Dickens, Floyd, Garza, Hale, Hall, Hockley, Kent, King, Lamb, Lubbock, Lynn, Motley, Parmer, Stonewall, Swisher, Terry, and Yoakum Counties
02/05/25 Dense Fog Advisory Extension		Bowie, Camp, Cass, Franklin, Gregg, Harrison, Marion, Morris, Red River, Smith, Titus, Upshur and Wood Counties

Fire Danger Forecast


Forecast Fire Danger





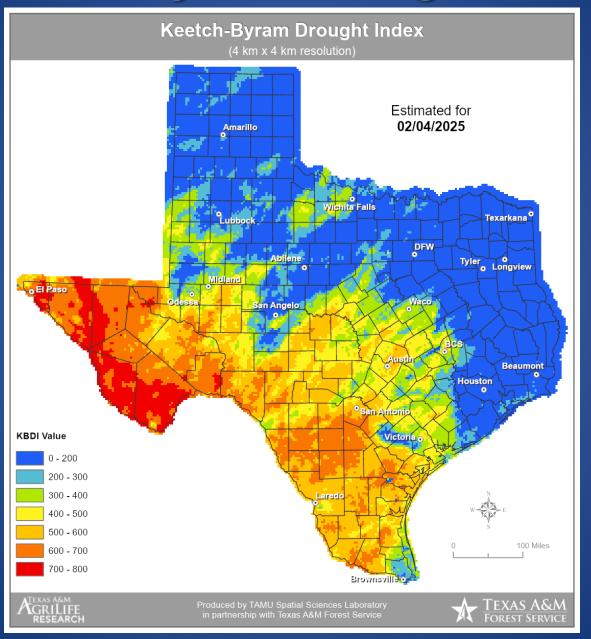


Burn Ban



Additional map formats available at https://tfsweb.tamu.edu/Burnbans/

Keetch-Byram Drought Index

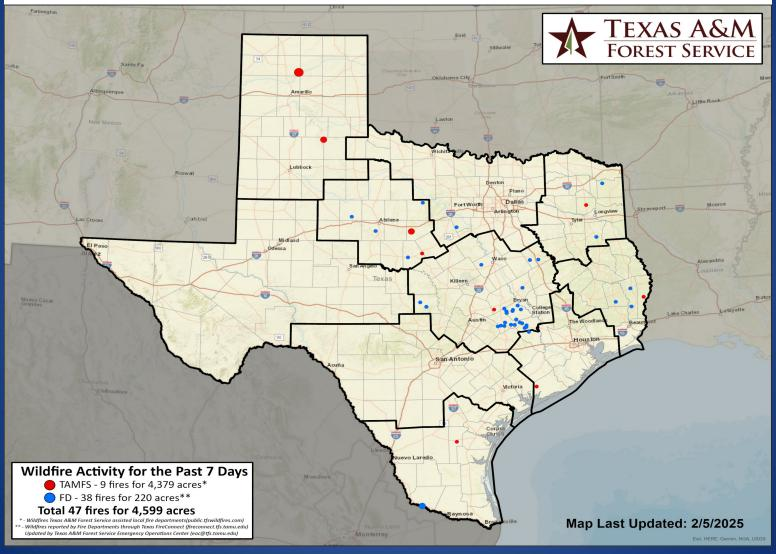


Fire Weather Warnings/Watches/Statements

DATE	WARNING TYPE	LOCATION
02/05/25	Fire Danger Statement	Culberson, Hale, Lubbock, Lynn and Swisher Counties
02/05/25	Red Flag Warning (Fire Weather Warning)	Bailey, Castro, Cochran, Hockley, Lamb, Parmer, Terry and Yoakum

Fire Activity (*Last 24 Hours)

Report of 39 (+2) fires and 5571 (+160) acres have been burned this year. There are 102 (+2) counties with burn bans. The Keetch–Byram Drought Index list contains 72 (+1) counties with an average over 400.



Training

DATES		TITLE	COURSE	LOCATION
02/03/25	02/05/25	ntermediate Incident Command System for Expanding Incidents		San Antonio
02/02/25	02/05/25	Intermediate Incident Command System for Expanding Incidents	G-300	San Marcos
02/04/25	02/06/25	Disaster Accounting Basics	T-ACC600	Austin
02/05/25	02/06/25	Medical Management of Chemical, Biological, Radiological, Nuclear, and Explosive (CBRNE) Events	PER-211	Denton
02/05/25	02/05/25	Executive Guide Public Officials Workshop	T-PUB200	Burkburnett
02/05/25	02/05/25	Watch Operations	T-SOC201	Austin
02/05/25	02/07/25	Advanced Incident Command System G-400		San Antonio

Statewide Significant Events

DATES		LOCATION	EVENT
01/17/25	02/08/25	Fort Worth	Fort Worth Stock Show and Rodeo
02/01/25	02/08/25	Houston	Monster Jam
02/05/25	02/05/25	San Antonio	Cowboy Breakfast