Texas Division of Emergency Hanstord Ochiltre Lipsco Emergency Hanstord Ochiltre Lipsco Texas State Compared Carson Compared Compared





Saturday, February 22025
As of 0900 CD Cameror

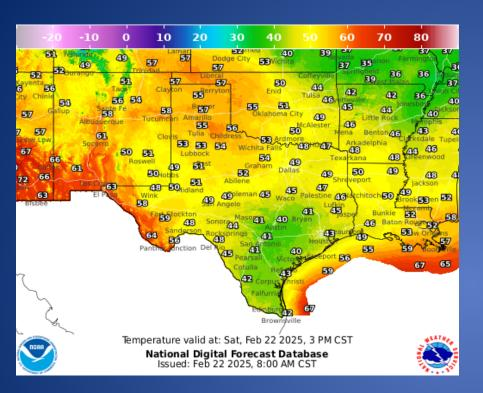
Incidents Reported to the State Operations Center (last 24 hours)

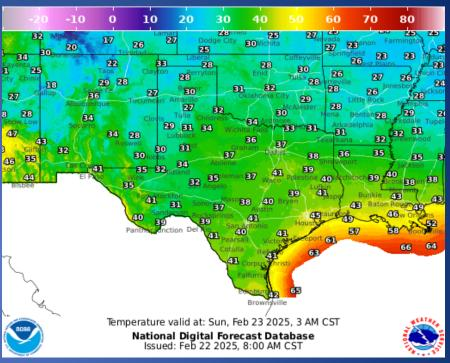
DATE	SUBJECT	LOCATION
02/21/25	Initial Report of a Water Outage	Clay County
02/21/25	Final Report of the Boil Water Notice	Colorado County
02/21/25	Initial Report of a Boil Water Notice	Hardin County
02/21/25	Update Report #4 of a Water Outage	Bee County
02/22/25	PLB Mission 25I1757 Opened	McMullen County

Informational Products Distributed by the State Operations Center

DATE	SUBJECT	
02/21/25	NWS Brownsville: High Risk of Rip Currents	
02/21/25	NWS Austin/San Antonio: SitRep Winter Weather Advisory	
02/21/25	NWS Houston/Galveston: Low Chance of Wintry Precipitation in Brazos Valley Saturday Morning	
02/22/25	NWS Austin/San Antonio: SitRep Winter Update: Winter Weather Advisory Continues This Morning	
02/22/25	NWS Brownsville: High Risk of Rip Currents	
02/22/25	Daily NWS Threat Brief for FEMA Region 6	

Weather Forecast

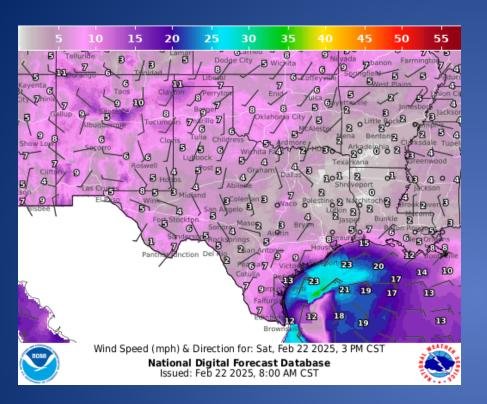


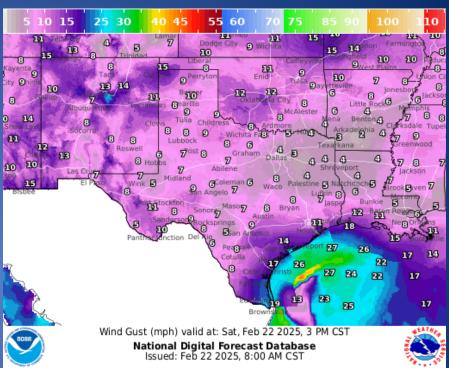


Highs

Lows

Weather Forecast

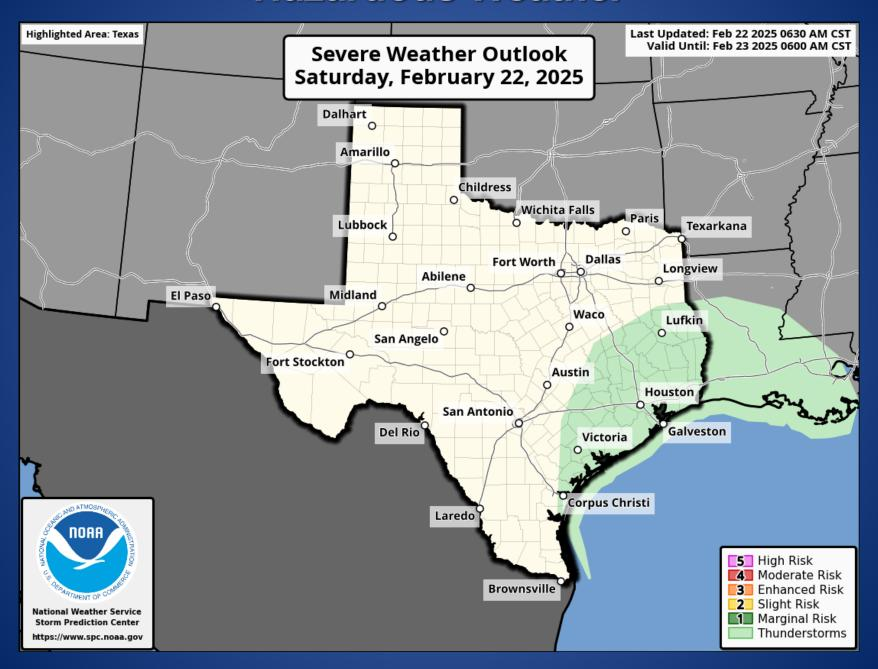




Wind Speeds

Gusts

Hazardous Weather



Hazardous Weather

Weekend Storm System Another coastal Low will approach the region this weekend.

What?

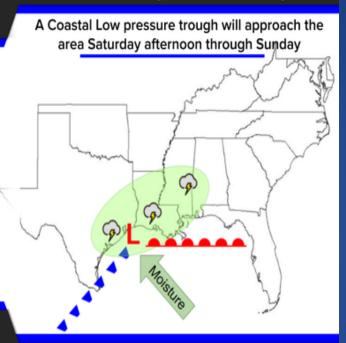
Rainfall will spread across SETX and South Central Louisiana Saturday afternoon into Sunday afternoon as coastal trough lifts across the western Gulf. Periods of heavy rainfall may be possible with the system.

When?

BEGINNING	PEAK	ENDING
Saturday Afternoon	Early Sunday Morning	Late Sunday Afternoon



Saturday into Sunday



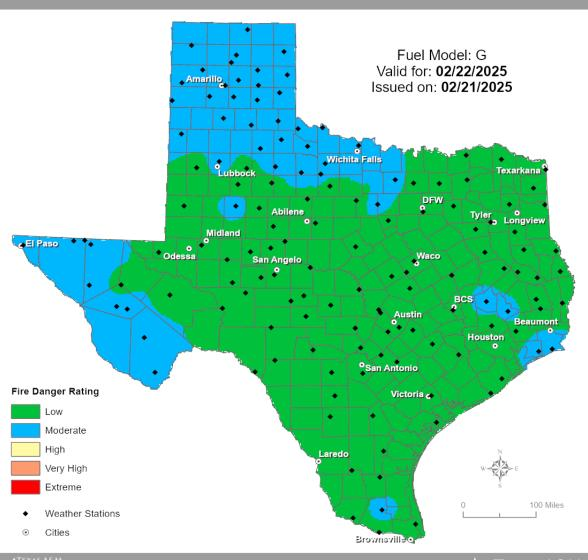
Follow: X (@NWSLakeCharles Listen: NOAA Weather Radio for Latest Forecasts & Warnings

Weather Advisory/Statement/Watch/Warning Issued


DATE	WARNING TYPE	LOCATION
02/21/25	Cold Weather Advisory	Armstrong, Bexar, Carson, Collingsworth, Comal, Dallam, Deaf Smith, Donley, Gonzales, Gray, Guadalupe, Hansford, Hartley, Hays, Hemphill, Hutchinson, Lipscomb, Moore, Ochiltree, Oldham, Potter, Randall, Roberts, Sherman, Wheeler and Wilson Counties
02/21/25	Flood Warning	Anderson, Cherokee, Houston, Nacogdoches, Rusk, San Augustine and Trinity Counties
02/21/25	Small Craft Advisory Aransas, Calhoun, Jackson, Kleberg, Matago Nueces, Refugio, San Patricio and Victoria C	
02/21/25	Winter Weather Advisory	Bandera, Blanco, Kendall and Travis Counties
02/22/25	Airport Weather Warning	Bexar and Travis Counties

Fire Danger Forecast

Forecast Fire Danger

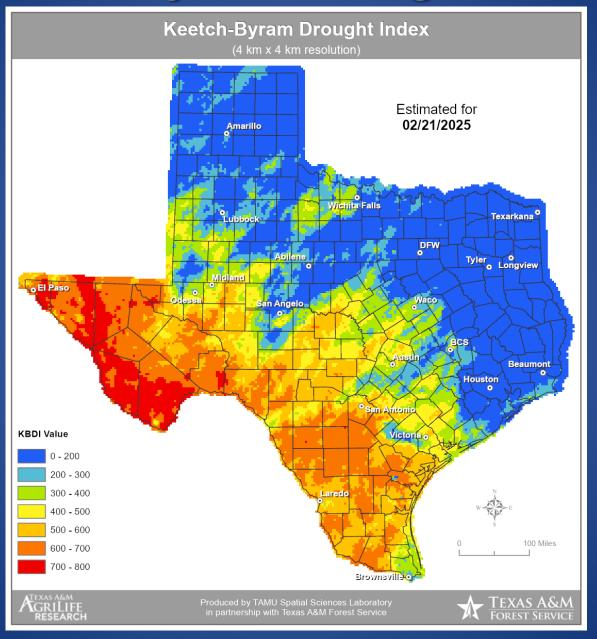


Burn Ban



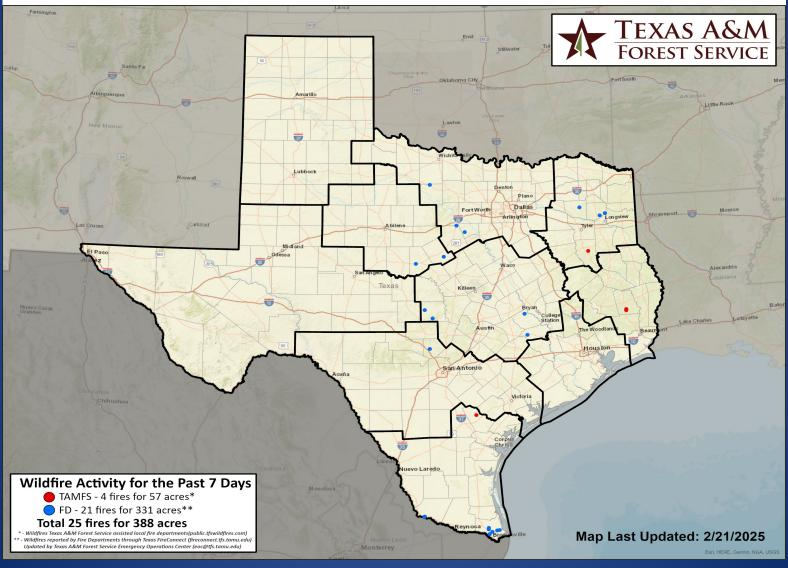
RED FLAG WARNINGS: www.weather.gov Additional map formats available at https://tfsweb.tamu.edu/Burnbans/

Keetch-Byram Drought Index



Fire Activity (*Last 24 Hours)

Report of 58 (No Change) fires and 5,856 (No Change) acres have been burned this year. There are 99 (No Change) counties with burn bans. The Keetch–Byram Drought Index list contains 76 (No Change) counties with an average over 400.



Training

DATES		TITLE COURSE		LOCATION
02/22/25	1 11/1/3//5	Advanced Incident Command System for Complex Incidents	G-400	Robinson

Statewide Significant Events

DA	ΓES	LOCATION	EVENT
02/07/25	02/24/25	San Antonio	San Antonio Stock Show and Rodeo
02/20/25	02/23/24	Dallas	North Texas Auto Expo
02/21/25	02/23/25	Arlington	College Baseball Benefiting Shriners Children's - GLF
02/21/25	03/04/25	Galveston	Mardi Gras Galveston
02/22/25	02/22/25	Arlington	AMA Supercross - AT&T
02/22/25	02/22/25	Austin	MLS: 2025 Austin FC Game 1

Exercises

DATES		AGENCY/LOCATION	TYPE: EXERCISE NAME
02/20/25	02/24/25	TDEM / Disaster City, College Station	Full Scale: TXTF-1 Operational Readiness Exercise
02/22/25	02/22/25	TDEM Region 7 / Alpine	Workshop: Railroad 101 Workshop