# Texas Division of Emergency Hompin Management Texas State Color Control Cont





Sunday, February 23 released 2025

As of 0900 CDT Cameror

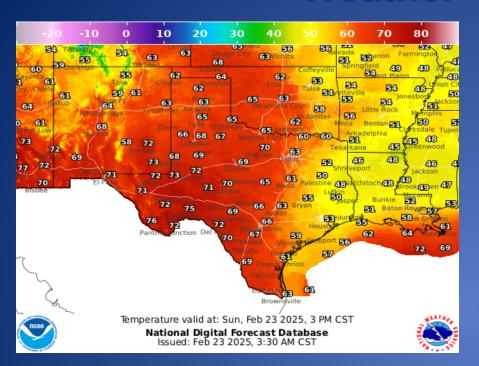
# Incidents Reported to the State Operations Center (last 24 hours)

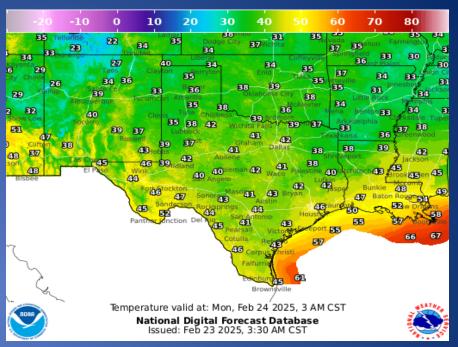
DATE	SUBJECT	LOCATION	
02/22/25	PLB Mission 25I1757 CLOSED	McMullen County	
02/22/25	Initial Report of a Road Closure (FM 539)	Wilson County	
02/22/25	Update Report #5 of a Water Outage Bee County		
02/22/25	Final Report of the Road Closure (FM 539)  Wilson County		
02/22/25	Initial Report of a Road Closure US 87 and CR 482 Wilson County		
02/22/25	Final Report of a Road Closure of US 87 and CR 482 Wilson County		

# Informational Products Distributed by the State Operations Center

DATE	SUBJECT	
02/22/25	NWS Corpus Christi: Rip Current Statement	
02/23/25	NWS Brownsville High Risk of Rip Currents	
02/23/25	Daily NWS Threat Brief for FEMA Region 6	
02/23/25	NWS Corpus Christi: High Risk of Rip Currents	

#### Weather Forecast

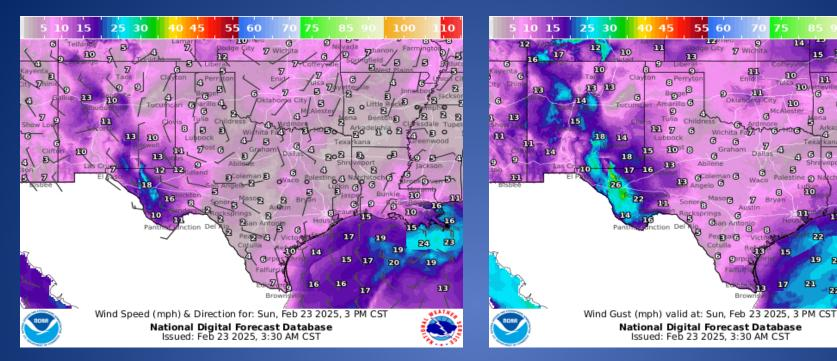




Highs

Lows

#### Weather Forecast



Wind Speeds

Gusts

250

200

28

24

26

15 14

111

Shreveport

19 22

21

10

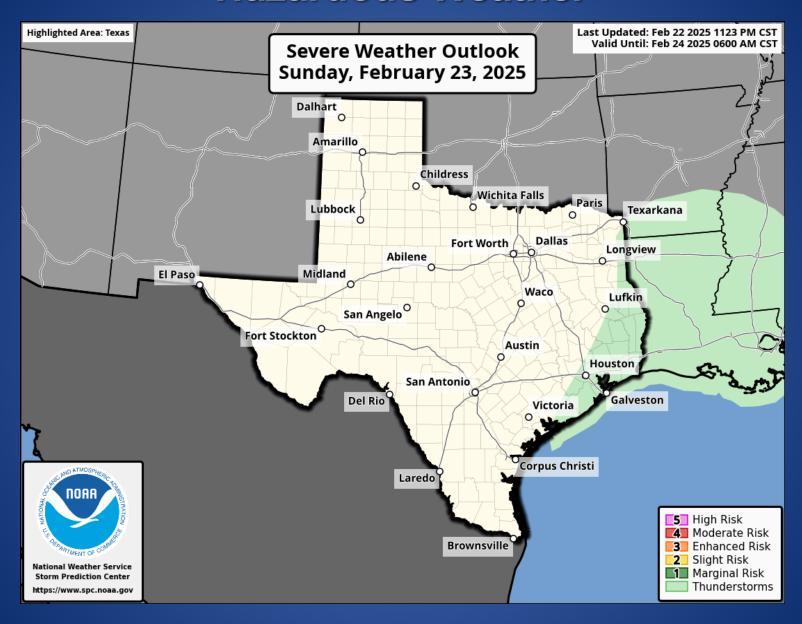
Tulsa 10

4 6

Palestine @ N

8

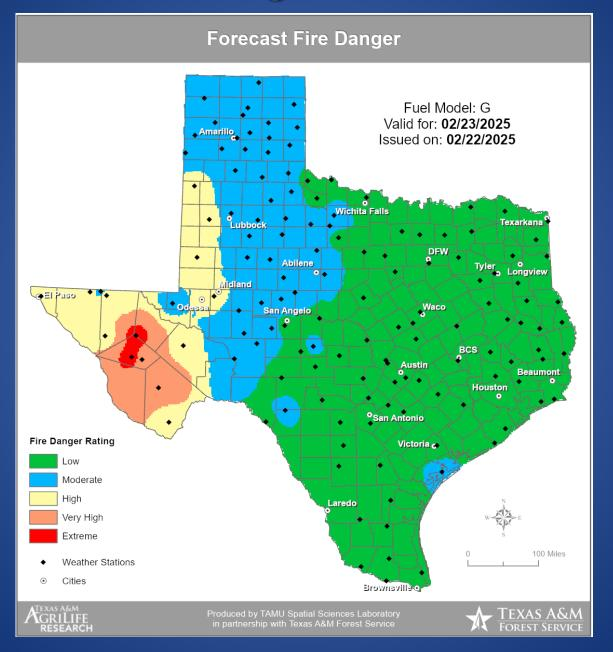
#### **Hazardous Weather**



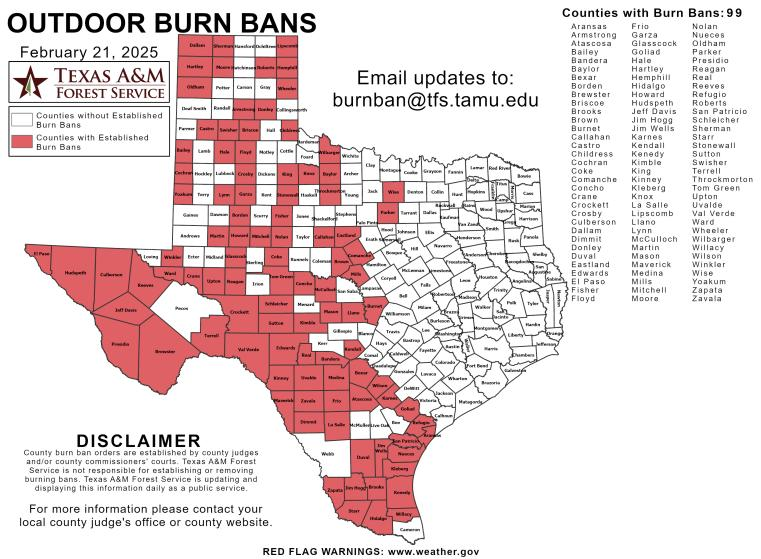
# Weather Advisory/Statement/Watch/Warning Issued

DATE	WARNING TYPE	LOCATION
02/22/25	Flood Warning	Anderson, Cherokee, Houston, Nacogdoches, Rusk, San Augustine, Shelby, Smith and Wood Counties
02/22/25	Special Weather	Brazoria, Chambers, Fort Bend, Galveston, Hardin, Harris, Jasper, Jefferson, Liberty and Orange Counties
02/22/25	Special Marine Warning	Brazoria, Chambers, Galveston, Harris and Jefferson Counties
02/23/25	Airport Weather Warning	Dallas and Tarrant Counties (DFW International Airport)
02/23/25	Marine Warning	Jefferson County

## **Fire Danger Forecast**

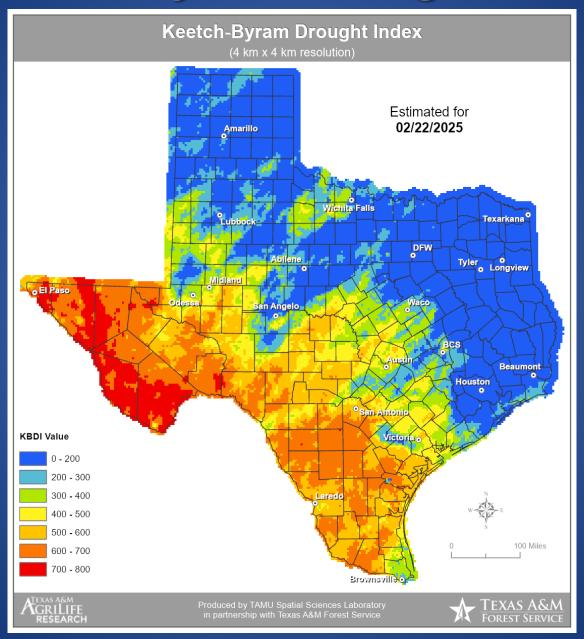


#### **Burn Ban**



Additional map formats available at https://tfsweb.tamu.edu/Burnbans/

# **Keetch-Byram Drought Index**

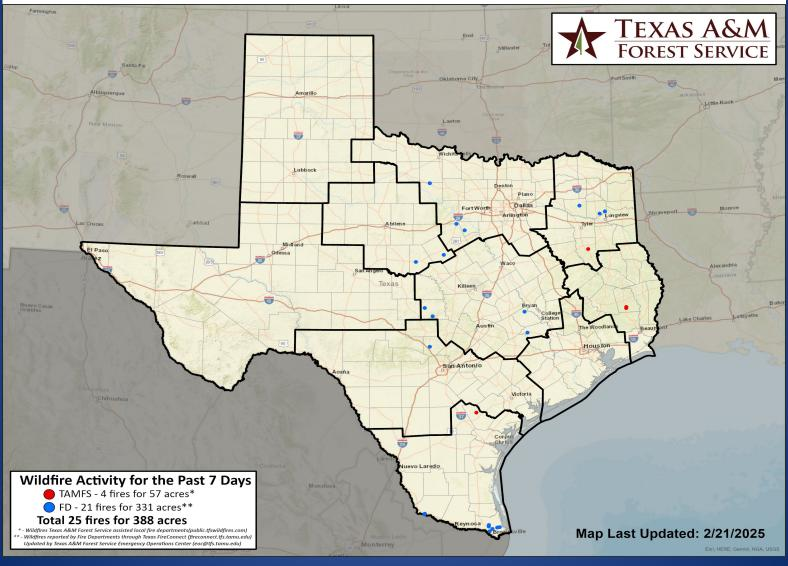


# Fire Weather Warnings/Statements

DATE	WARNING TYPE	LOCATION
02/23/25	Fire Danger Statement	Brewster, Culberson, Jeff Davis, Pecos, Presidio, Reeves and Terrell Counties

### Fire Activity (\*Last 24 Hours)

Report of 58 (No Change) fires and 5,856 (No Change) acres have been burned this year. There are 99 (No Change) counties with burn bans. The Keetch–Byram Drought Index list contains 76 (No Change) counties with an average over 400.



### **Training**

DATES		TITLE CO		LOCATION
02/22/25		Advanced Incident Command System for Complex Incidents	G-400	Robinson

### **Statewide Significant Events**

DA	ΓES	LOCATION	EVENT
02/07/25	02/24/25	San Antonio	San Antonio Stock Show and Rodeo
02/20/25	02/23/24	Dallas	North Texas Auto Expo
02/21/25	02/23/25	Arlington	College Baseball Benefiting Shriners Children's - GLF
02/21/25	03/04/25	Galveston	Mardi Gras Galveston

## **Exercises**

DATES		AGENCY/LOCATION	TYPE: EXERCISE NAME
02/20/25	02/24/25	TDEM / Disaster City, College Station	Full Scale: TXTF-1 Operational Readiness Exercise