#### Texas Division of Emergine Sterran Harstor Ochitree Lipson Management Texas Sterran Letter Carson Dear String Texas Sterran Letter Carson Dear Ster



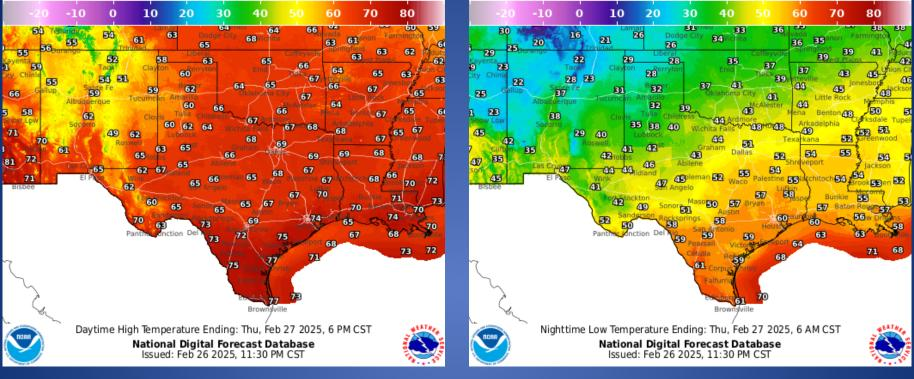
# Incidents Reported to the State Operations Center (last 24 hours)

DATE	SUBJECT	LOCATION
02/26/25	Initial Report of Boil Water Notice	Jack County
02/26/25	Update Report of a Wildfire	Kimble County
02/26/25	Final Report of the Boil Water Notice	Hardin County
02/26/25	Final Report of the Sandy Bluff Wildfire	Limestone County
02/26/25	Initial and Final Report of a Grass Fire	Bee County
02/26/25	Initial Report of the West Owl Fire	Hockley County
02/26/25	Initial and Final Report of the Benavides Fire	Palo Pinto County
02/26/25	Update Report of the West Owl Fire	Hockley County
02/26/25	Update Report #2 of a Wildfire	Kimble County
02/26/25	Final Report of a Boil Water Notice	Calhoun County
02/26/25	Final Report of the Hickory Creek Fire	Blanco County
02/26/25	Update Report #2 of the West Owl Fire	Hockley County
02/26/25	Final Report of the West Owl Fire	Hockley County
02/26/25	Preliminary Earthquake Report (M3.0)	Reeves County
02/26/25	Preliminary Earthquake Report (M3.4)	Martin County
02/27/25	Initial Report of a Road Closure (US 97)	Wilson County

# Informational Products Distributed by the State Operations Center

DATE	SUBJECT
02/27/25	NWS El Paso, TX/Santa Teresa, NM: Weather Hazards Outlook
02/27/25	NWS Lake Charles, LA: Increasing Severe Weather Risk For Mardi Gras
02/27/25	Daily NWS Threat Brief for FEMA Region 6

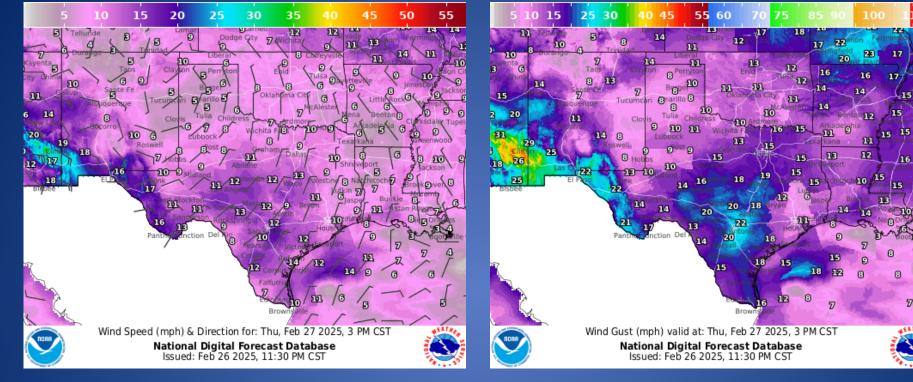
#### **Weather Forecast**



Highs

Lows

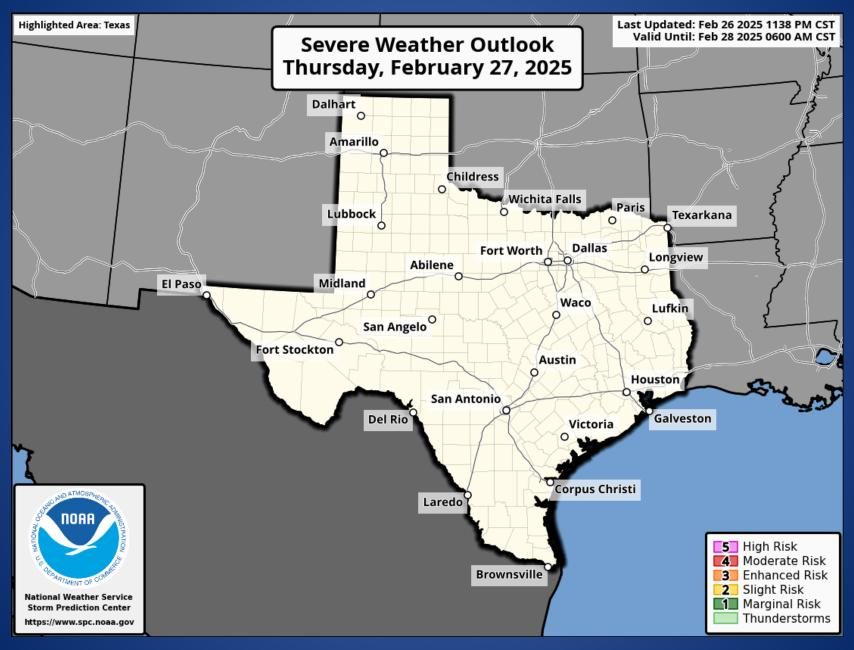
#### Weather Forecast



#### Wind Speeds



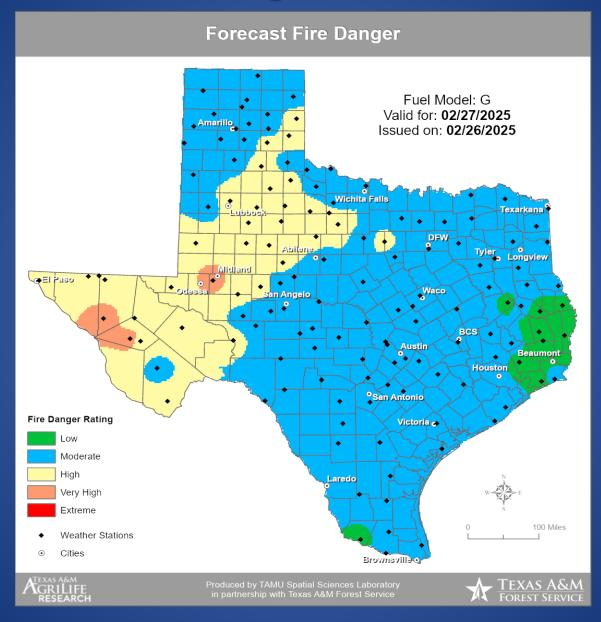
### **Hazardous Weather**



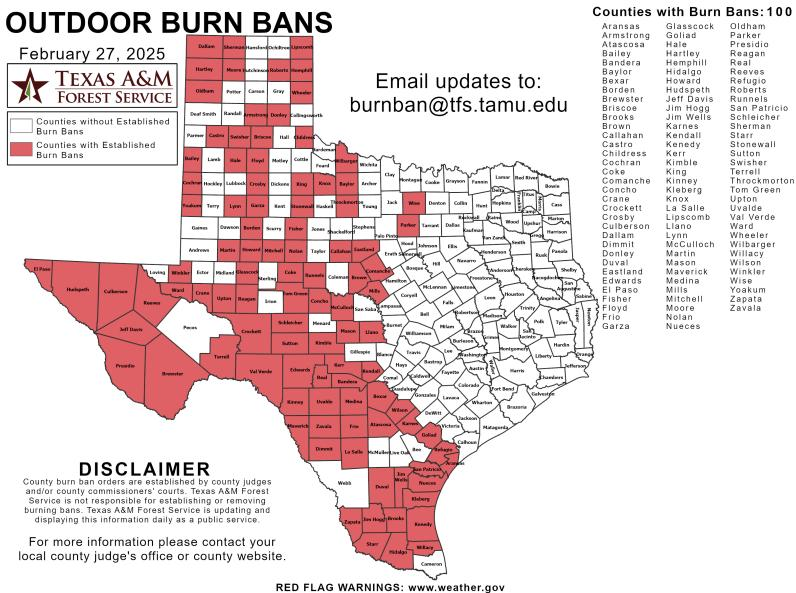
# Weather Advisory/Statement/Watch/Warning Issued

DATE	WARNING TYPE	LOCATION
02/26/25	Flood Warning	Hardin, Jasper, Jefferson, Nacogdoches, Orange, Rusk, San Augustine and Shelby Counties
02/26/25	Airport Weather Warning	Nueces County
02/26/25	Dense Fog Advisory	Hardin, Jasper, Jefferson, Newton, Orange and Tyler Counties
02/26/25	Marine Dense Fog Advisory	Chambers, Galveston and Harris Counties
02/26/25	Wind Advisory	El Paso County
02/27/25	Airport Weather Warning	Dallas County
02/27/25	Marine Dense Fog Advisory	Aransas, Calhoun and Refugio Counties
02/27/25	Special Weather Statement	Aransas, Calhoun, Kleberg, Nueces, Refugio, San Patricio and Victoria Counties

#### **Fire Danger Forecast**

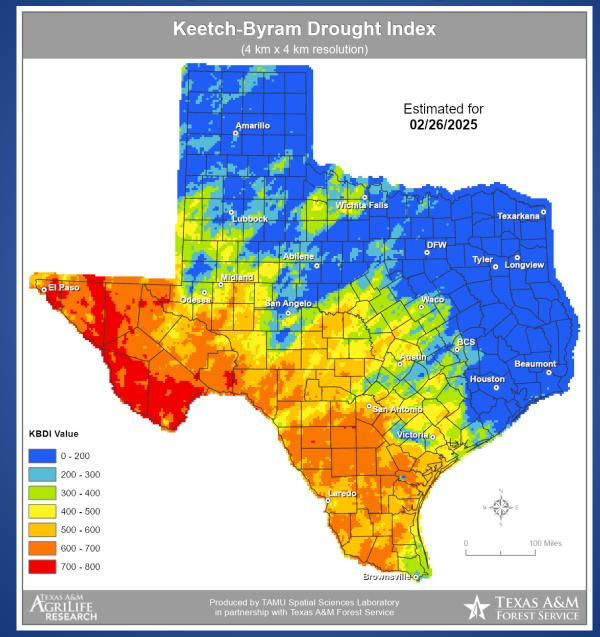


#### **Burn Ban**



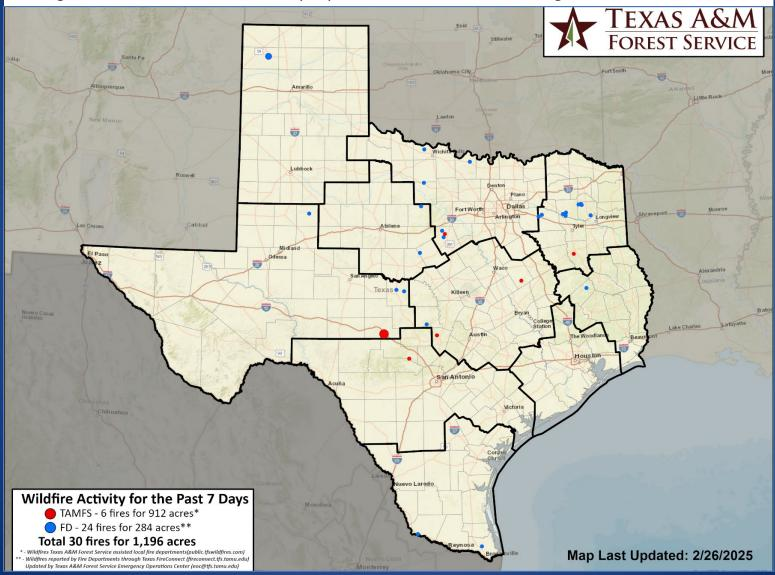
Additional map formats available at https://tfsweb.tamu.edu/Burnbans/

# **Keetch-Byram Drought Index**



# Fire Activity (\*Last 24 Hours)

Report of 63 (+5) fires and 6,735 (+882) acres have been burned this year. There are 100 (No Change) counties with burn bans. The Keetch–Byram Drought Index list contains 79 (+2) counties with an average over 400.



# Training

		TITLE	COURSE	LOCATION
02/25/25	02/27/25	Intermediate Incident Command System for Expanding Incidents	G-300	Corpus Christi
02/26/25	02/28/25	Intermediate Incident Command System for Expanding IncidentsG-300Hous		Houston
02/27/25	02/27/25	Management of Spontaneous Volunteers in Disasters	G-489	Harlingen

#### **Statewide Significant Events**

DATES		LOCATION	EVENT
02/21/25	03/04/25	Galveston	Mardi Gras Galveston
02/27/25	03/01/25	Houston	HLSR - BBQ Cook-Off

# **Exercises**

DATES	AGENCY/LOCATION	TYPE: EXERCISE NAME
02/27/25	El Paso Regional Communication Center/ El Paso	Pandemic Functional Exercise
02/27/25	Moore County	SNS Chempack Tabletop