Texas Division of Emergine Sterran Harstor Ochitree Lipson Management Texas Sterran Letter Carson Dear String Texas Sterran Letter Carson Dear Sterran Letter Car



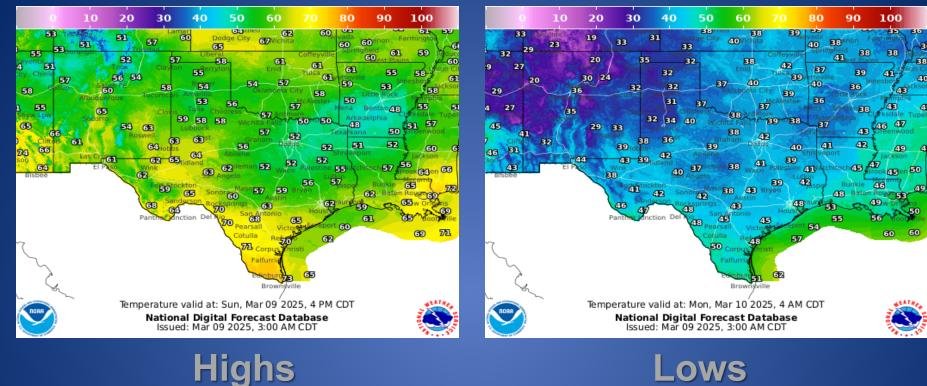
Incidents Reported to the State Operations Center (last 24 hours)

DATE	SUBJECT	LOCATION
03/08/25	Initial Report of a Boil Water Notice	Dickens County
03/08/25	Update Report #2 of a Boil Water Notice	Brooks County
03/08/25	Final Report of the Sycamore Fire	Val Verde County
03/08/25	Initial Report of a Road Closure (IH 35)	Denton County
03/08/25	Initial Report of a Road Closure (US-59)	Jackson County
03/08/25	Initial Report of the Mouse Fire	Bastrop County
03/08/25	Final Report of the Twin Oryx Fire	La Salle County
03/08/25	Update Report of the Mouse Fire	Bastrop County
03/08/25	Initial Report of a Water Rescue	Jackson County
03/08/25	Final Report of a Road Closure (IH 35)	Denton County
03/08/25	Final Report of a Road Closure (US-59)	Jackson County
03/08/25	Final Report of a Water Rescue	Jackson County
03/08/25	Initial Report of a Natural Gas Line Break Kaufman Coun	

Informational Products Distributed by the State Operations Center

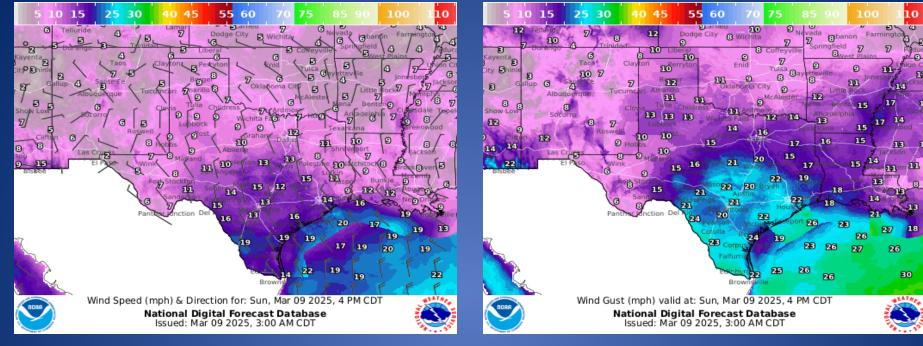
DATE	SUBJECT	
03/09/25	Daily NWS Threat Brief for FEMA Region 6	

Weather Forecast



Lows

Weather Forecast



Wind Speeds

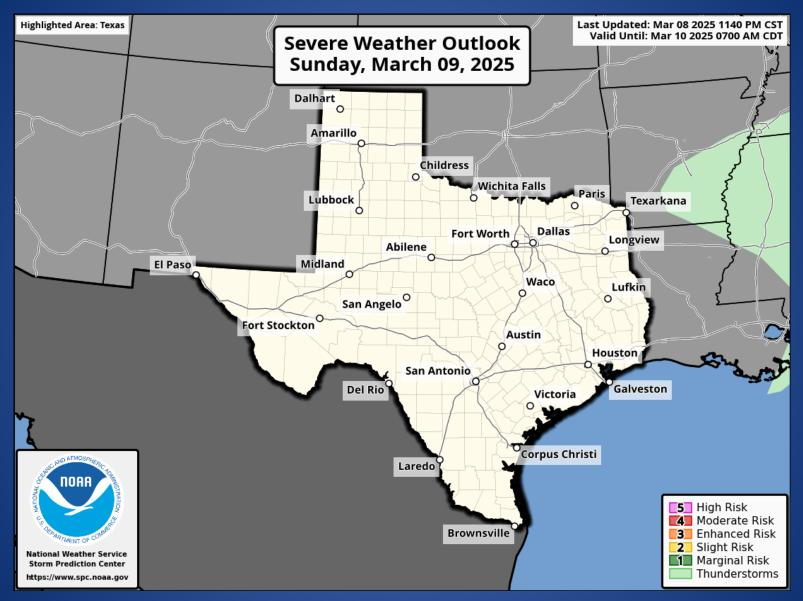


0

ពរា

8

Hazardous Weather



Hazardous Weather



Elevated fire weather conditions with very high fire danger is expected through this afternoon across Deep South Texas. A Rangeland Fire Danger Statement is in effect from 10 AM to 7 PM. All precautions should be taken to prevent open flames or sparks.

Elevated to critical fire weather may develop across at least parts of the South Plains area each afternoon this week. The greatest chance for critical conditions will be Friday when a strong storm system moves out onto the central High Plains.

Hazardous Weather

Critical Fire Weather Conditions

Extended Period for Much of This Week

Increased Risk for Rapid Fire Spread



What to Expect

Strong winds, low humidity, and dry vegetation will continue for much of this week, producing multiple days of Near Critical to Critical fire weather conditions Tuesday through Saturday

Wednesday & Friday look to be the most hazardous days for fire spread. There are at least moderate chances of humidity values below 20% combining with winds gusting over 30 mph.

Actions to take

- → Clear brush away from your home
- → Don't drive on dry grass
- → Avoid outdoor burning
- → Don't throw cigarette butts out the window
- → Make sure chains are not dragging from your car



Follow: 🗶 👔 @NWSSanAngelo

Strong winds, low humidity, and dry grass and brush will continue for most of the upcoming week. This could result in multiple days of Near Critical to Critical fire weather conditions.

Weather Advisory/Statement/Watch/Warning

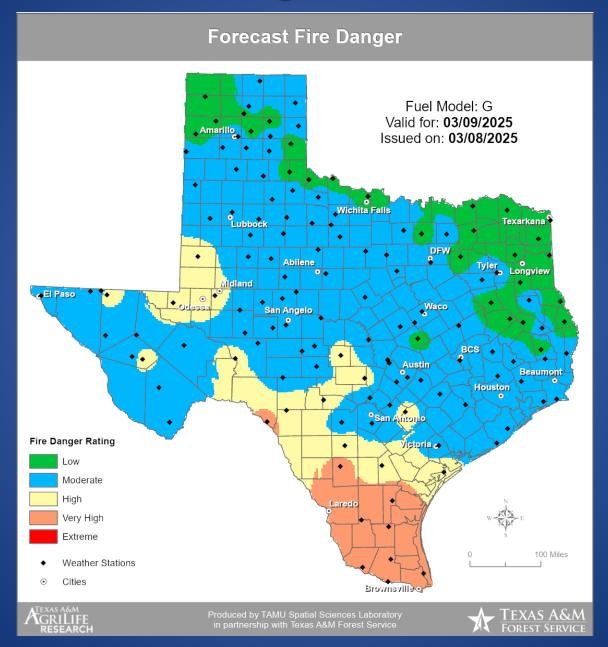
Issued

DATE	WARNING TYPE	LOCATION
03/08/25	Dense Fog Advisory	Calhoun, Cameron, Galveston, Kenedy, Matagorda and Willacy Counties
03/08/25	Special Weather Statement	Aransas, Archer, Bastrop, Bee, Bowie, Caldwell, Calhoun, Camp, Cass, Cherokee, Clay, Duval, Ellis, Fannin, Franklin, Goliad, Gregg, Grimes, Hardin, Harrison, Henderson, Houston, Jasper, Jim Wells, Kaufman, Kleberg, Lamar, Liberty, Live Oak, Madison, Marion, McMullen, Montgomery, Morris, Navarro, Newton, Nueces, Refugio, Rusk, San Jacinto, San Patricio, Smith, Titus, Travis, Trinity, Upshur, Victoria, Walker and Waller Counties
03/08/25	Small Craft AdvisoryAransas, Calhoun, Cameron, Galveston, Jackson, Kenedy, Kleberg, Matagorda, Nueces San Patricio, Refugio and Willacy Counties	
03/08/25	Flood Warning Anderson, Cherokee, Houston, Hunt, Smith and Woo Counties	
03/08/25	Winter Weather Advisory	Briscoe, Castro, Childress, Floyd, Hale, Hall, Hardeman, Parmer and Swisher Counties
03/08/25	Airport Weather Warning	Potter, Nueces and Randall Counties


Weather Advisory/Statement/Watch/Warning Issued

DATE	WARNING TYPE	LOCATION
03/08/25	Severe Thunderstorm Warning	Gregg, Hardin, Harrison, Houston, Madison, Polk, Rusk, San Jacinto, Trinity, Tyler and Walker Counties
03/08/25	Drought Information Statement	Brooks, Cameron, Hidalgo, Jim Hogg, Kenedy, Starr, Willacy and Zapata Counties
03/08/25	Wind Advisory	Atascosa, Bastrop, Bexar, Brazoria, Caldwell, Chambers, Comal, DeWitt, Fayette, Frio, Galveston, Gonzales, Guadalupe, Hays, Jackson, Karnes, Lavaca, Lee, Matagorda, Medina, Travis, Williamson and Wilson Counties
03/09/25	Small Craft Advisory	Matagorda Bay and Galveston Bay
03/09/25	Flood Warning	Hunt County

Fire Danger Forecast

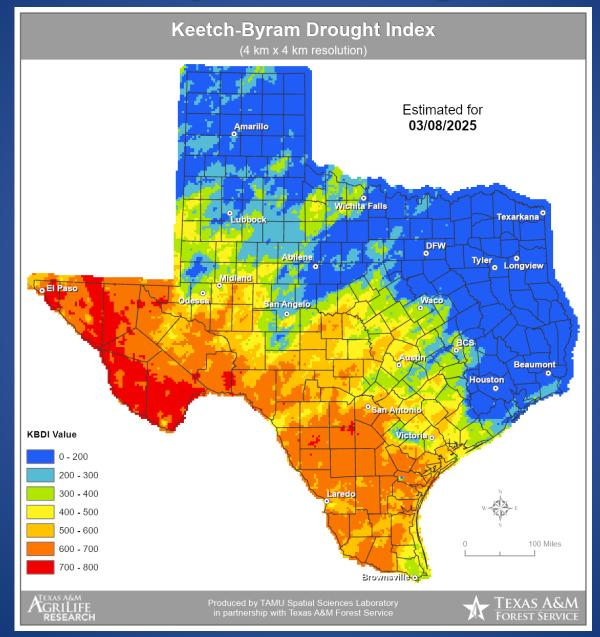


Burn Ban



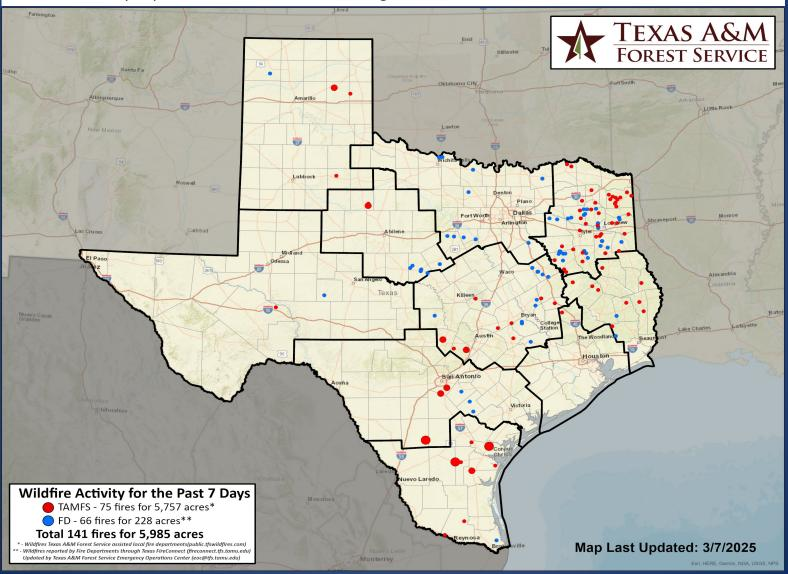
Additional map formats available at https://tfsweb.tamu.edu/Burnbans/

Keetch-Byram Drought Index



Fire Activity (*Last 24 Hours)

Report of 144 (+8) fires and 10,956 (+80) acres have been burned this year. There are 111 (+0) counties with burn bans. The Keetch–Byram Drought Index list contains 88 (+1) counties with an average over 400.



Training

Dates		TITLE	COURSE	LOCATION
03/07/25	03/09/25	Community Emergency Response Team Basic Training	G-317	Ft Worth

Statewide Significant Events

DA	TES	LOCATION	EVENT
03/06/25	03/09/25	Fulton	Fulton Oyster Fest
03/08/25	03/15/25	Houston	Spring Break at Hermann Park
03/08/25	03/23/25	Houston	Houston Livestock Show and Rodeo
03/07/25	03/16/25	Waxahachie	Tulipalooza
03/07/25	03/15/25	Austin	SXSW Conference & Festival

Exercises

Dates		AGENCY/LOCATION	TYPE: EXERCISE NAME
03/10/25	03/10/25	TDEM / La Porte	Sylvan Beach Festival Exercise