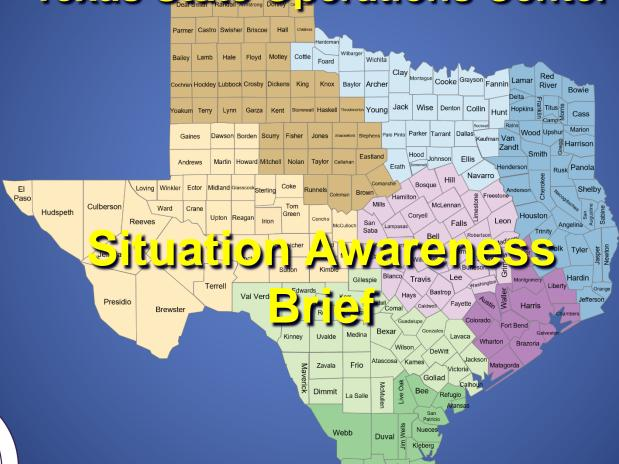
# Texas Division of Emergency Hampulanagement Texas State Cylegerations Center





Monday, March Oth, 2025
As of 0900 Cm

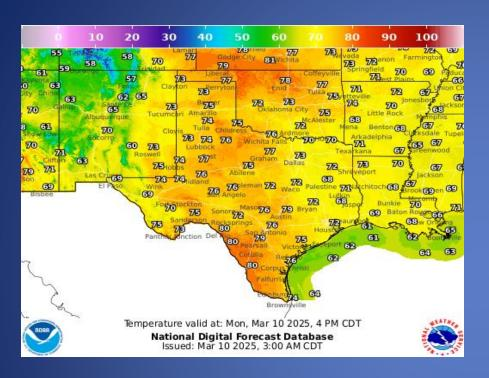
# Incidents Reported to the State Operations Center (last 24 hours)

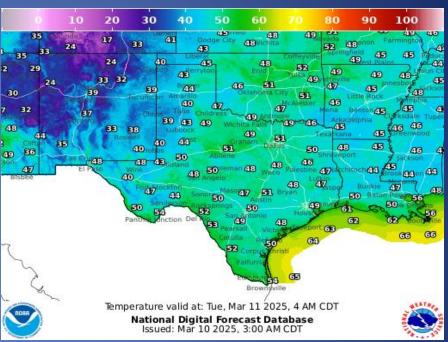
DATE	SUBJECT	LOCATION
03/09/25	Final Report of the Natural Gas Line Break in	Kaufman County
03/09/25	Initial Report of a HazMat Spill	Matagorda County
03/09/25	Final Report of the Mouse Fire	Bastrop County
03/09/25	Final Report of a HazMat Spill	Matagorda County
03/09/25	Initial Report of a Road Closure (US 90)	Bexar County
03/09/25	Update Report of a Road Closure (US 90)	Bexar County
03/09/25	Final Report of the Railway Fire	San Patricio County
03/03/25	Final Report of the Welder Fire	San Patricio County

# Informational Products Distributed by the State Operations Center

DATE	SUBJECT
03/09/25	NWS Southern Region ROC: State of Texas Weekly Outlook
03/10/25	NWS El Paso, TX/Santa Teresa, NM: Monday Morning Weather Hazards Outlook
03/10/25	Daily NWS Threat Brief for FEMA Region 6
03/10/25	NWS Midland/Odessa: Weekly Weather Hazards Briefing Mar. 10 - 16

#### Weather Forecast

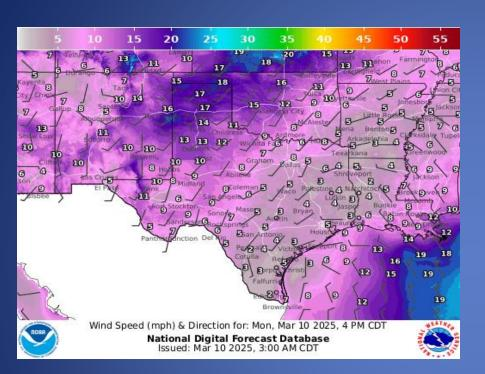


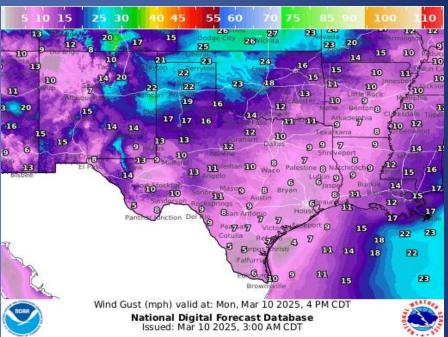


Highs

Lows

#### Weather Forecast

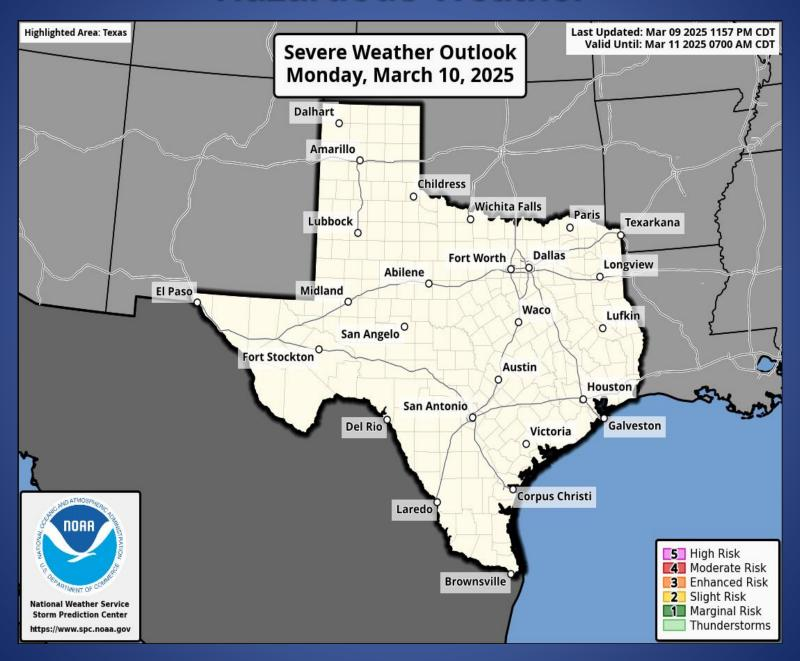




Wind Speeds

Gusts

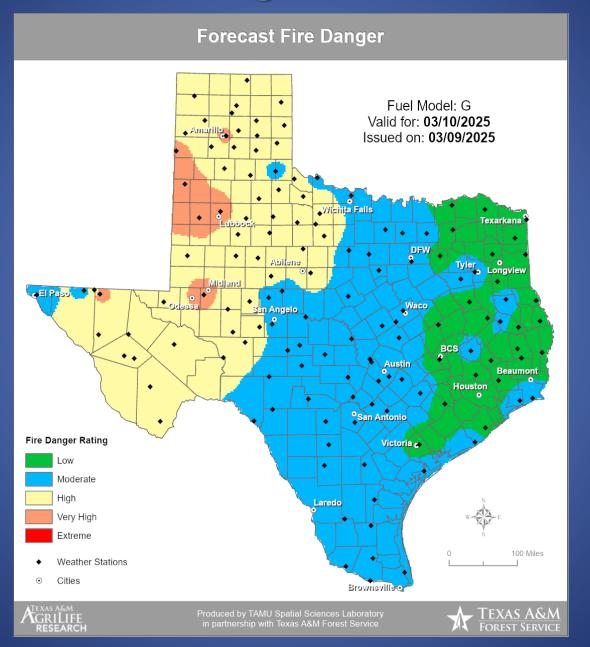
#### **Hazardous Weather**




# Weather Advisory/Statement/Watch/Warning Issued

DATE	WARNING TYPE	LOCATION
03/09/24	Flood Warning	Anderson, Cherokee, Houston and Hunt Counties
03/09/24	Airport Weather Warning	Nueces County
03/09/25	Small Craft Advisory	Jefferson and Orange Counties
03/09/25	Low Water Advisory	Jefferson and Orange Counties
03/10/25	Low Water Advisory	Jefferson and Orange Counties

### **Fire Danger Forecast**

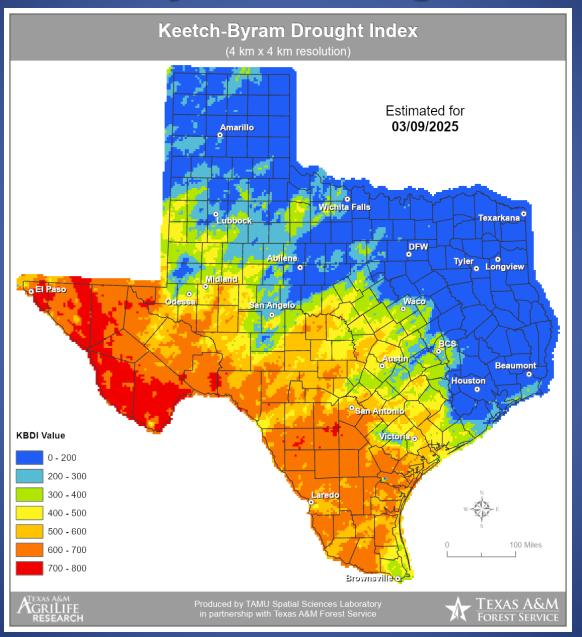


#### **Burn Ban**



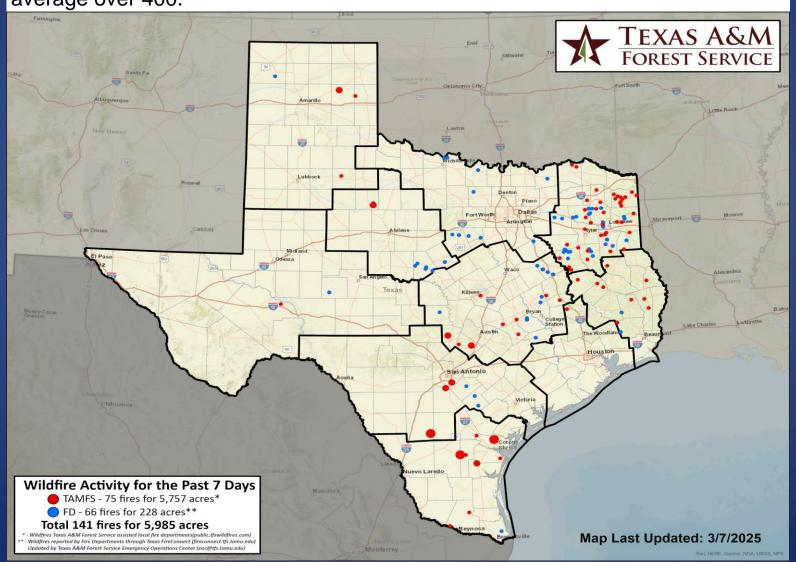
Additional map formats available at https://tfsweb.tamu.edu/Burnbans/

# **Keetch-Byram Drought Index**



### Fire Activity (\*Last 24 Hours)

Report of 144 (No Change) fires and 10,956 (No Change) acres have been burned this year. There are 111 (No Change) counties with burn bans. The Keetch–Byram Drought Index list contains 88 (No Change) counties with an average over 400.



## **Training**

Dates		TITLE	COURSE	LOCATION
03/10/25	03/12/25	Intermediate Incident Command System for Expanding Incidents	G-300	Childress
03/10/25	03/12/25	Intermediate Incident Command System for Expanding Incidents  G-300		Houston
03/10/25	03/14/25	NIMS ICS All-Hazards Incident Commander Course	L-950	Austin
03/10/25	03/13/25	Texas Emergency Management Response to Recovery Course	T-PUB250	Arlington

### **Statewide Significant Events**

DA	ΓES	LOCATION	EVENT
03/07/25	03/16/25	Waxahachie	Tulipalooza
03/08/25	03/15/25	Houston	Spring Break at Hermann Park
03/09/25	03/11/25	San Antonio	UIL Girls and Boys Basketball Tournaments
03/06/25	03/23/25	Houston	Houston Livestock Show and Rodeo

#### **Exercises**

Dates	AGENCY/LOCATION	TYPE: EXERCISE NAME
03/10/25	CISA Workshop-Cyber Security/La Porte	Tabletop: Sylvan Beach Festival Exercise
03/11/25 CISA Workshop-Cyber Security/ Socorro ISD		Workshop: Socorro ISD