Texas Division of Emergency Inter Carson Ochitre Lipson Texas Sing inter Carson Of Texas Sing inter Carson Of Bearsman Harston Ochitre Lipson Texas Sing inter Carson Of Mapper Dear Sing inter Carson Of Mapper



Incidents Reported to the State Operations Center (last 24 hours)

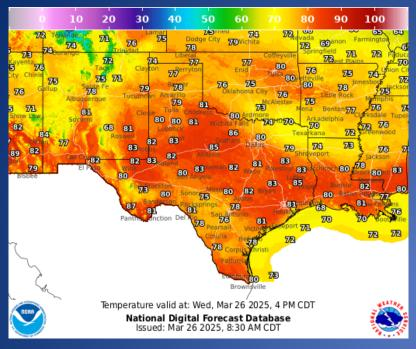
DATE	SUBJECT	LOCATION
03/25/25	Initial and Final Report of a Road Closure (FM 117 & FM 1025)	Zavala County
03/25/25	Report of the County Road 2110 Fire	Newton County
03/25/25	Initial and Final Report of a Road Closure (IH 37)	Atascosa County
03/25/25	Final Report of the 3001 Fire	Marion County
03/25/25	Initial Report of a Boil Water Notice	Hardeman County
03/25/25	Initial and Final Report of the Elbow Ridge Fire	Nacogdoches County
03/25/25	Initial Report of a Water Shortage Wilson Cour	

Informational Products Distributed by the State Operations Center

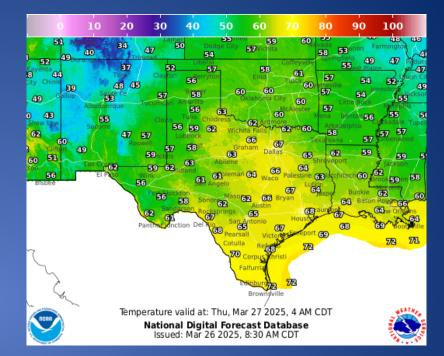
DATE	SUBJECT	
03/25/25	NWS West Gulf RFC: Very Heavy Rainfall Expected This WeekWill Watch For River Flooding	
03/25/25	NWS Austin/San Antonio: NWS Update - Locally Heavy Rain and Isolated Severe Storms Wednesday-Friday	
03/25/25	NWS Norman, OK: Spring Severe Weather Outlook 2025	
03/25/25	NWS Lake Charles, LA: DSS Briefing Packet	
03/25/25	NWS Brownsville: Severe Weather and Flooding Potential Wednesday and Thursday	
03/26/25	NWS Austin/San Antonio: Locally Heavy Rain and Severe Storms Wednesday- Friday	
03/26/25	NWS Houston/Galveston: Localized Heavy Rain and Isolated Strong Storms possible Thursday through Friday Flood Watch Issued for Portions of the Area	

Ē

Weather Forecast



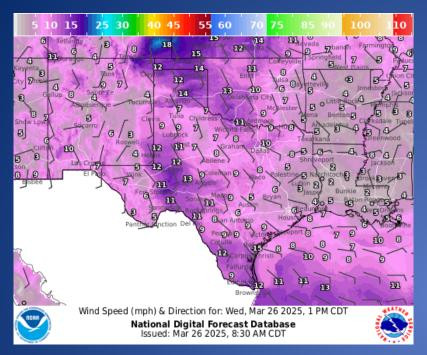
Highs



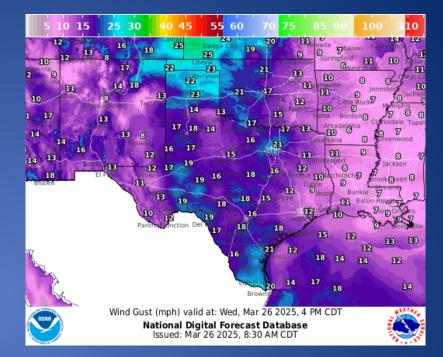
Lows

Ē

Weather Forecast

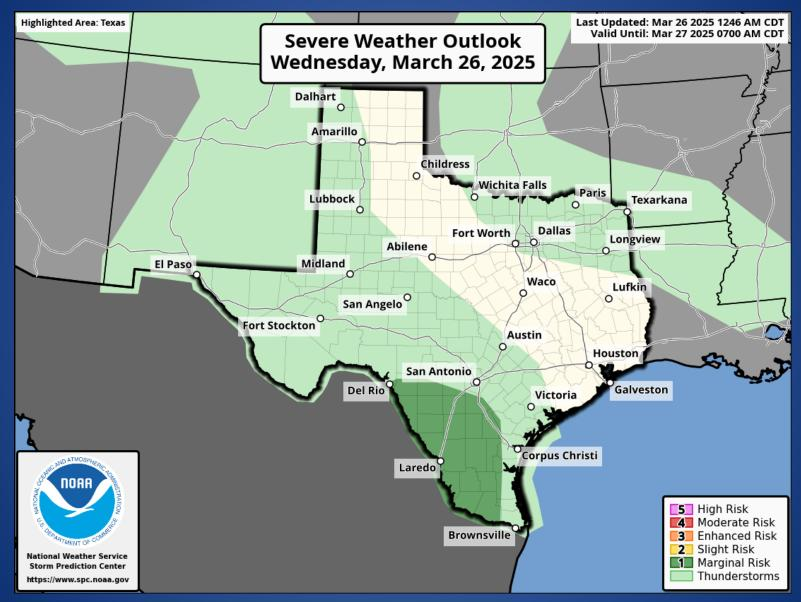


Wind Speeds





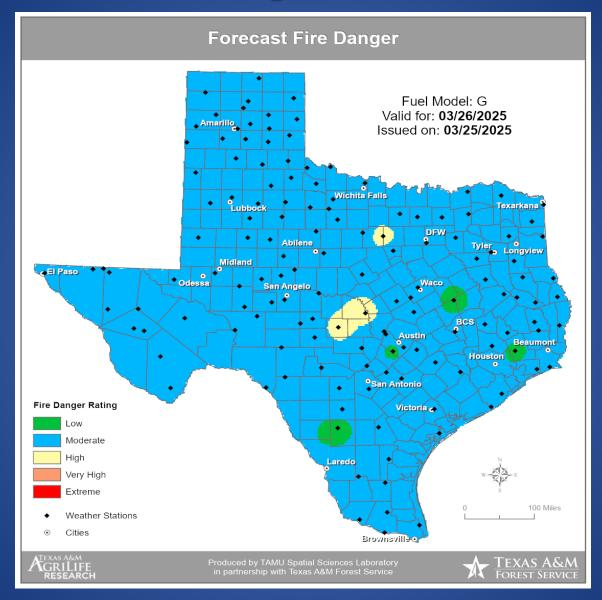
Hazardous Weather



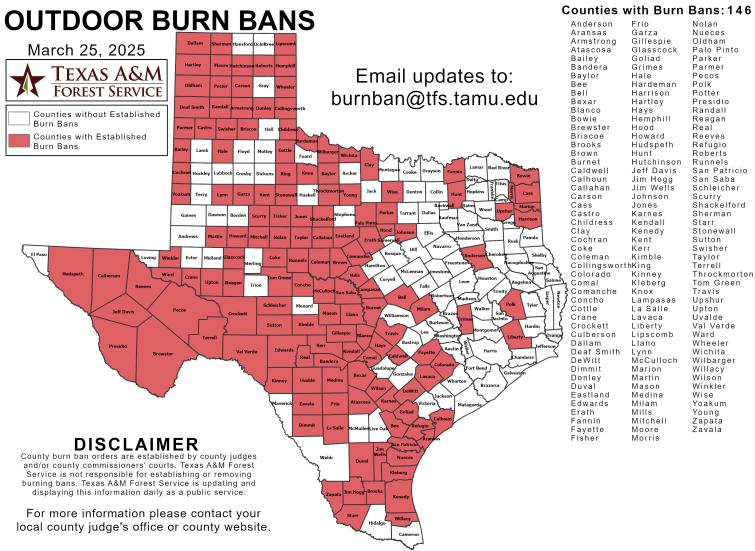
Weather Advisory/Statement/Watch/Warning Issued

DATE	WARNING TYPE	LOCATION
03/25/25	Flood Watch	Aransas, Bee, Calhoun, Duval, Goliad, Jim Wells, Kleberg, La Salle, Live Oak, McMullen, Nueces, Refugio, San Patricio, Victoria and Webb Counties
03/25/25	Special Weather Statement	Dallas, Johnson, Kaufman and Rockwall Counties
03/25/25	Severe Thunderstorm Warning	Collin, Cooke, Dallas, Ellis, Fannin, Grayson, Hunt, Johnson, Kaufman, Rockwall and Tarrant Counties
03/25/25	Airport Weather Warning	Dallas and Tarrant Counties
03/26/25	Special Weather Statement	Calhoun, Collin, Cooke, Delta, Denton, Fannin, Goliad, Grayson, Lamar, Refugio and Victoria Counties
03/26/25	Severe Thunderstorm Warning	Cooke and Grayson Counties
03/26/25	Flood Watch	Brazoria, Jackson, Matagorda, Wharton, Brooks, Jim Hogg, Kenedy and Zapata Counties
03/26/25	Dense Fog Advisory	Brazoria, Chambers, Galveston and Harris Counties

Fire Danger Forecast

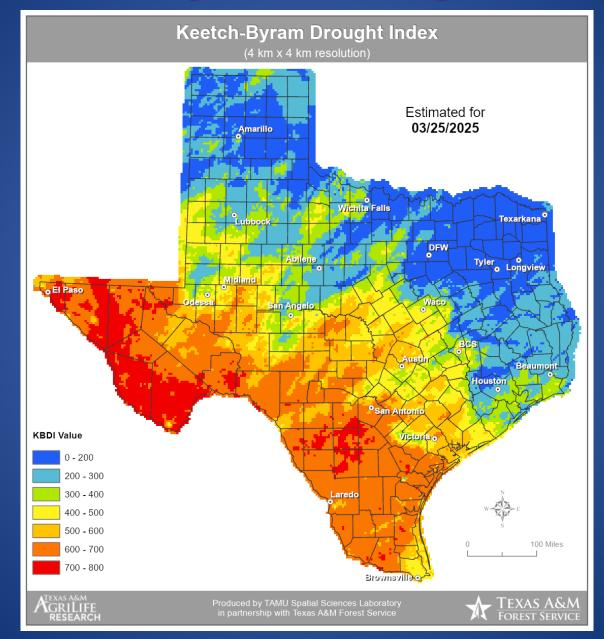


Burn Ban



RED FLAG WARNINGS: www.weather.gov Additional map formats available at https://tfsweb.tamu.edu/Burnbans/

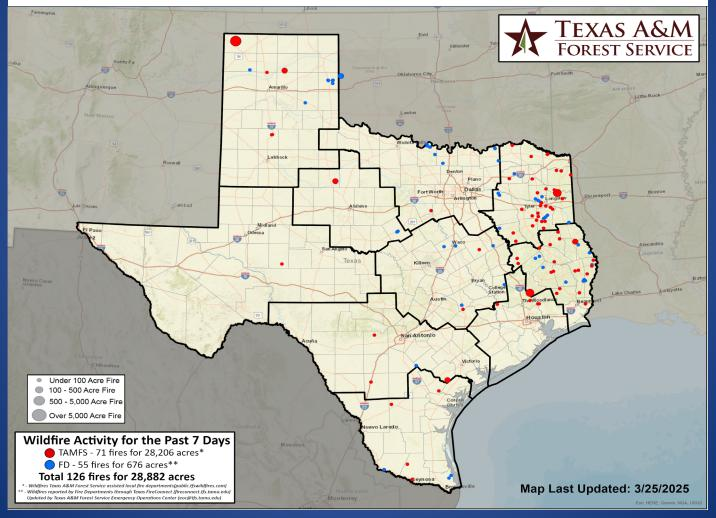
Keetch-Byram Drought Index





Fire Activity (*Last 24 Hours)

Report of 278 (+3) fires and 73,827 (+9,928) acres have been burned this year. There are 146 (+6) counties with burn bans. The Keetch–Byram Drought Index list contains 106 (+2) counties with an average over 400.





Training

Dates		TITLE	COURSE	LOCATION
03/24/25	03/26/25	Intermediate Incident Command System for Expanding Incidents	G-300 El Paso	
03/24/25	03/26/25	Intermediate Incident Command System for Expanding Incidents	G-300 Houston	
03/24/25	03/26/25	Community Emergency Response Team Basic Training	G-317 San Antonio	
03/24/25	03/26/25	Mitigation for Emergency Managers	G-393	Abilene
03/24/25	03/28/25	Incident Command System (ICS) Curricula	G-449	Austin
03/24/25	03/28/25	NIMS ICS All-Hazards Logistics Section Chief Course	L-967	Richmond
03/25/25	04/08/25	Intermediate Incident Command System for Expanding Incidents	G-300	Austin
03/25/25	03/26/25	Local Mitigation Planning Training	G-318	Austin
03/25/25	03/27/25	Public Information Basics	L-105	Abiline
03/25/25	03/27/25	Disaster Accounting Basics	T-ACC600	Bonham
03/25/25	03/27/25	Disaster Accounting Basics	T-ACC600	Sugarland



Training

Dates		TITLE	COURSE	LOCATION
03/26/25	03/27/25	Recovery from Disaster Local Community RolesG-205San		San Antonio
03/26/25	03/28/25	Intermediate Incident Command System for Expanding IncidentsG-300House		Houston
03/26/25	03/26/25	Rapid Needs Assessment G-557 San A		San Antonio
03/26/25	03/27/25	Medical Management of Chemical, Biological, Radiological, Nuclear, and Explosive (CBRNE) Events	PER-211	El Paso
03/27/25	03/27/25	Emergency Operations Center Incident Command System Interface	G-191	Houston
03/27/25	03/28/25	Advanced Incident Command System for Complex Incidents	G-400	Houston
03/27/25	03/28/25	Advanced Incident Command System for Complex Incidents	G-400 El Paso	
03/27/25	03/28/25	Advanced Incident Command System for Complex Incidents	G-400	Austin



Statewide Significant Events

DATES LOCATION		LOCATION	EVENT
03/24/25	03/30/25	Houston	Houston Open
Exercises			
Date		LOCATION	TYPE: EXERCISE NAME
03/26/25	N	Ione Scheduled	
03/27/25		McAllen	Tabletop: IWBC Dam TTX