





FEMA Region 6 Weather Threat Briefing Sunday, March 30, 2025

Disclaimer: The purpose of this briefing is to provide a <u>**Regional**</u> weather threat assessment and is meant as a general overview. County/Parish decision makers should consult their local NWS forecast offices for the latest detailed, local weather information. To find your local NWS forecast office, go to <u>www.weather.gov/srh</u>.



National Oceanic and Atmospheric Administration U.S. Department of Commerce

Prepared by Andy Bollenbacher



- Elevated to critical (levels I-2 of 3) fire weather conditions over NM, SWTX. Elevated to critical (levels I-2 of 3) fire weather conditions in parts of NE,TX, and W OK persist through the middle of next week.
- Slight to Enhanced risk (level 3 of 5) of severe storms over E OK, AR, ETX, N LA today and slight risk (level 2 of 5) SE LA tomorrow. Strong tornadoes possible this afternoon and evening in AR. Heavy rainfall may accompany these storms, especially in AR.
- Enhanced risk (level 3 of 5) of severe storms for OK, AR, NETX, N LA next Wednesday. Strong tornadoes possible Wednesday afternoon. Slight risk for severe storms Thursday in the MS valley. Heavy rainfall/flash flooding will be possible each afternoon, with the greatest chance of flooding in **AR.** Heavy rain looks to persist in OK, AR, NETX next weekend.
- Minor river flooding over ETX/W LA with mainly impacts to lowland areas and secondary roads.



FEMA Region 6 Threat Matrix

Next 7 days

	Sunday, Mar 30	Monday, Mar 3 I	Tuesday,Apr I	Wednesday, Apr 2	Thursday,Apr 3	Friday, Apr 4	Saturday, Apr 5
Severe Storms	E OK, AR, ETX, N LA	SE LA	C OK, N TX	E OK, AR, NE TX, N LA	SE OK, AR, NE TX, N LA		
Heavy Rain / Flash Flooding	AR, ETX, LA	NE LA		SE OK, AR, NE TX, N LA	NE AR SE OK, AR, NE TX, N LA	SE OK, AR, NE TX	OK,AR, NE TX, N LA
Fire Weather	NM, SW TX	NM,TX Panhandle	E NM,WTX, TX/OK Panhandle, W OK	E NM, W TX, TX Panhandle	E NM,WTX,TX Panhandle		
Winter							
River Flooding	ETX,W LA	ETX,W LA	ETX,W LA	ETX,W LA	ETX,W LA	AR ETX,W LA	AR ETX,W LA

Threat levels are based on FEMA Region 4 criteria. State or local threat level criteria may differ.

For more details on the colors in the threat matrix refer to the last slide in this briefing.

Risk Levels	Little to None	Minor	Moderate



National Oceanic and Atmospheric Administration

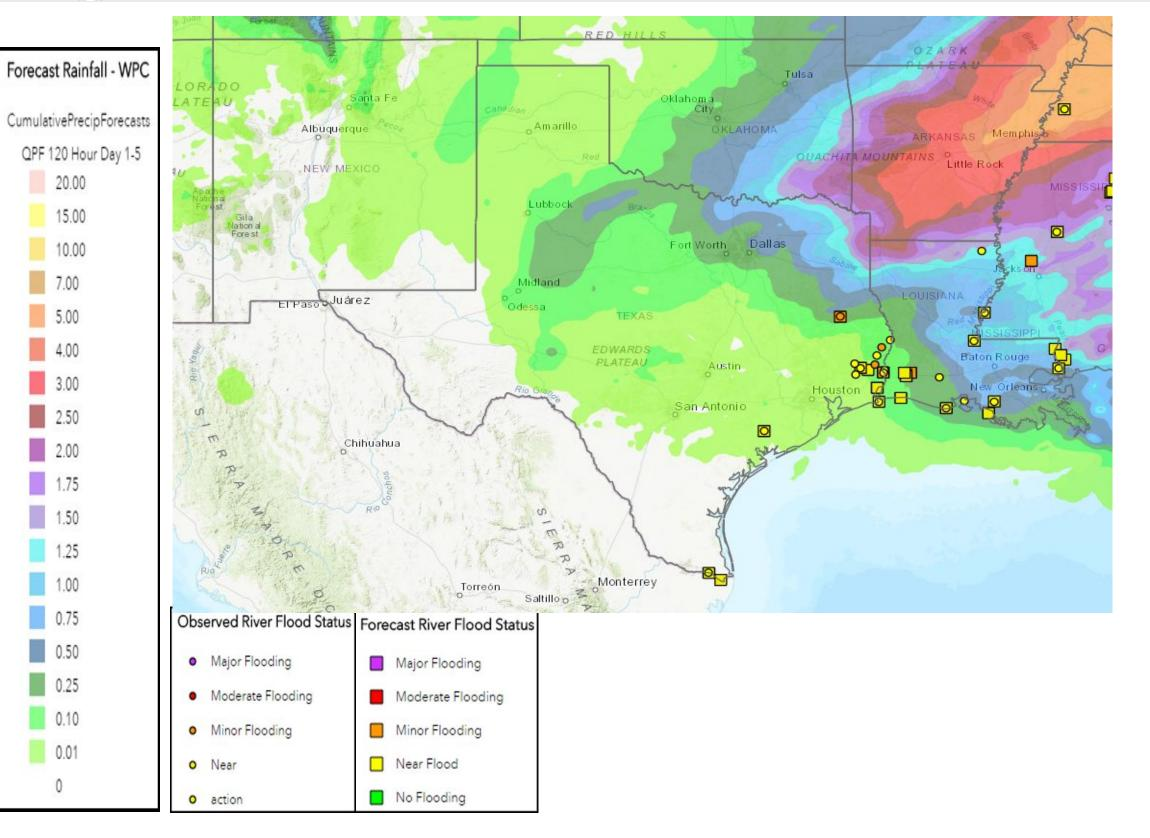
U.S. Department of Commerce

Major	Extreme	
Nation	al Weather Service Southern Region	



5-Day Precipitation Forecast & River Flood Status

Note: Even though the image displays 5 days of forecasted rainfall, river forecasts only include 1-2 days of rainfall





National Oceanic and Atmospheric Administration

See <u>https://water.noaa.gov/</u> for latest river flooding

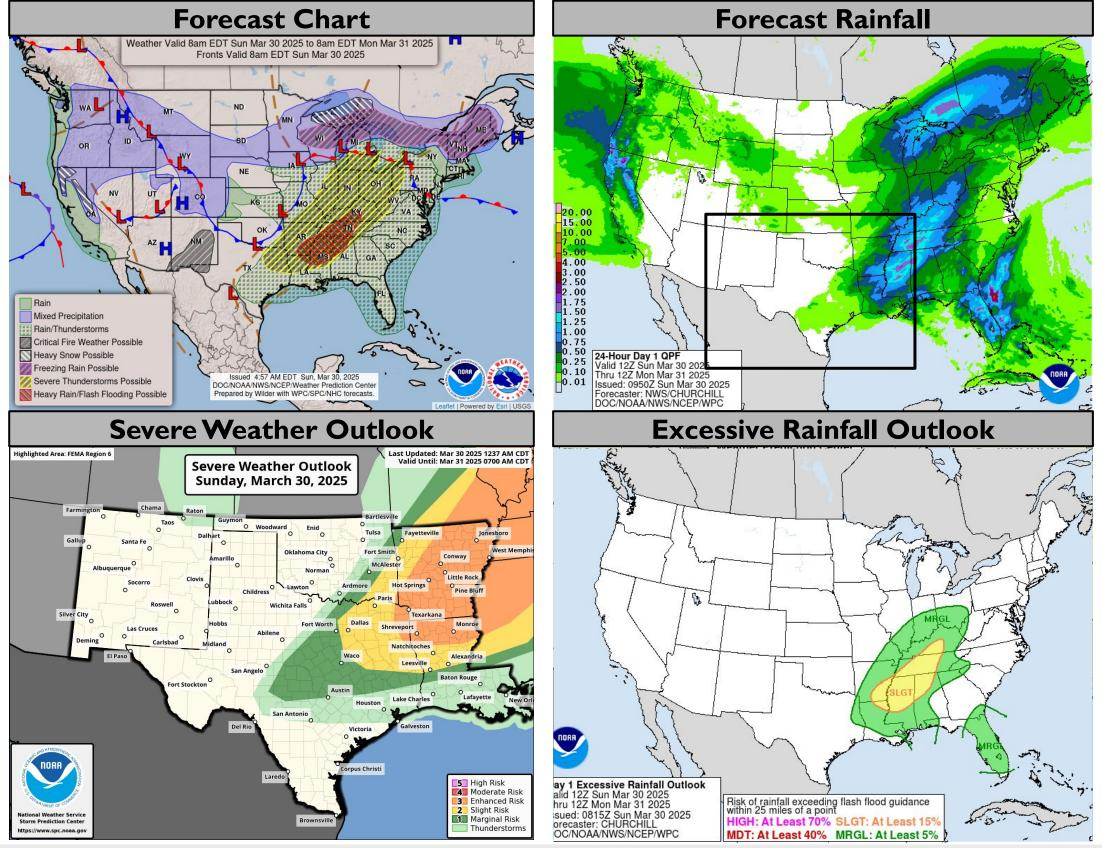
U.S. Department of Commerce

Minor river flooding will continue ETX,W LA with mainly impacts to lowland areas and secondary roads. Heavy rain in **AR** may lead to river rises next weekend.

Note: Numerical levels (e.g. level 1 of 4) will not be assigned to riverine flooding due to the varying levels of impacts across flood categories.



Today's Weather





National Oceanic and Atmospheric Administration

U.S. Department of Commerce

Enhanced Risk (level 3 of 5) over AR, NETX, and N LA. <u>Timing</u>: 2 PM through 10 PM (strong tors in AR possible)

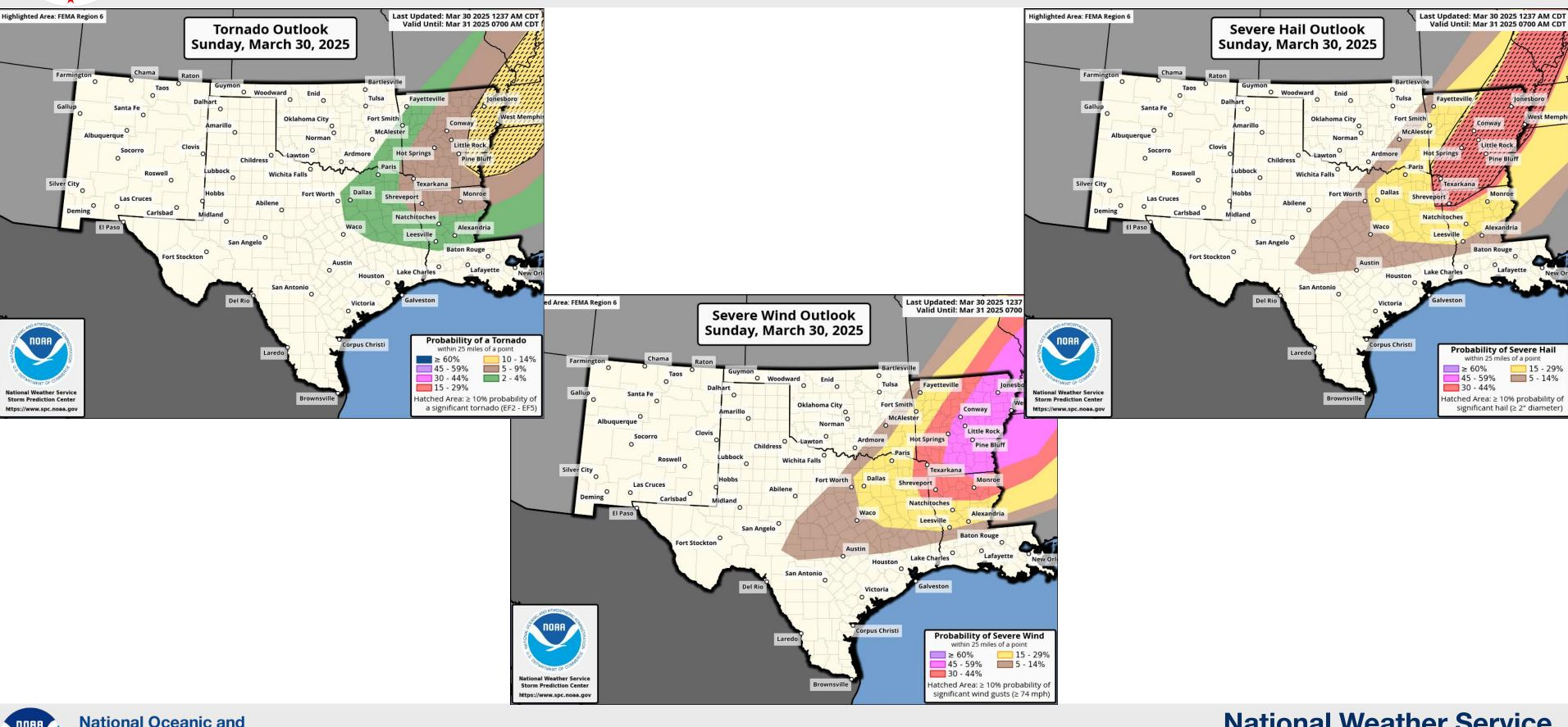
Slight risk (level 2 of 5) of severe storms over E OK, ETX and LA. <u>Timing</u>: 4 PM through 5 AM.

Elevated to critical (levels 1-2 of 3) fire weather threat over NM and SWTX.

Maringal to slight risk (level 2 of 4) of excessive rainfall over AR, E TX, LA.



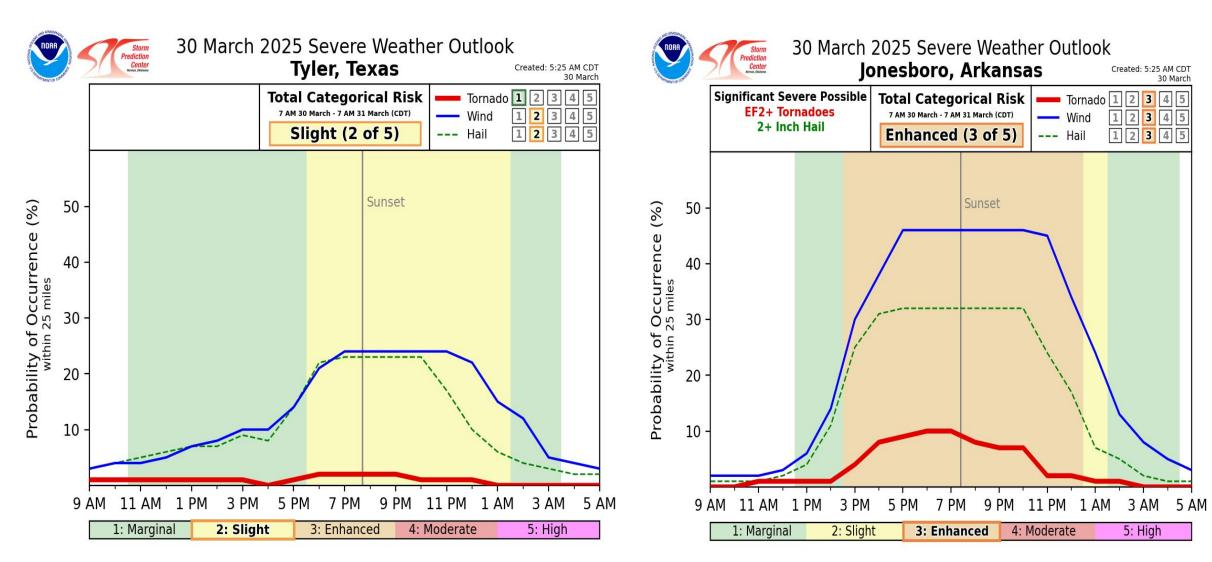
Today's Tornado & Severe Wind / Hail Probabilities



National Oceanic and Atmospheric Administration U.S. Department of Commerce



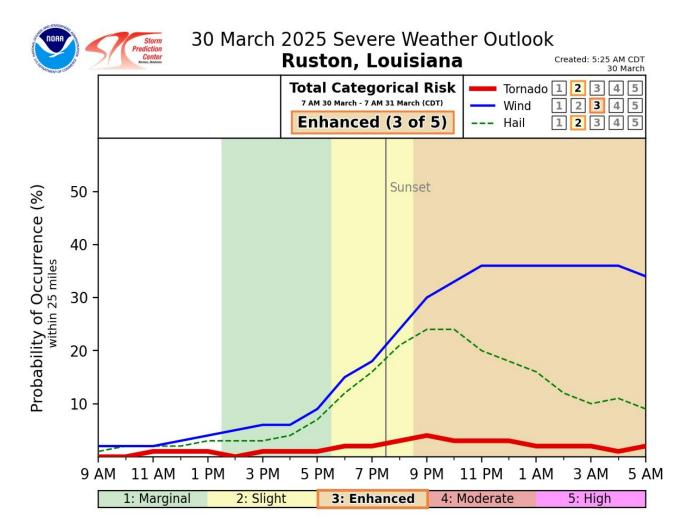
Today's Severe Thunderstorm Timing



AR Severe Window: 4 PM through I AM. Strong tors afternoon/evening cannot be ruled out TX: 5 PM through I AM. LA: 6 PM through Monday morning.

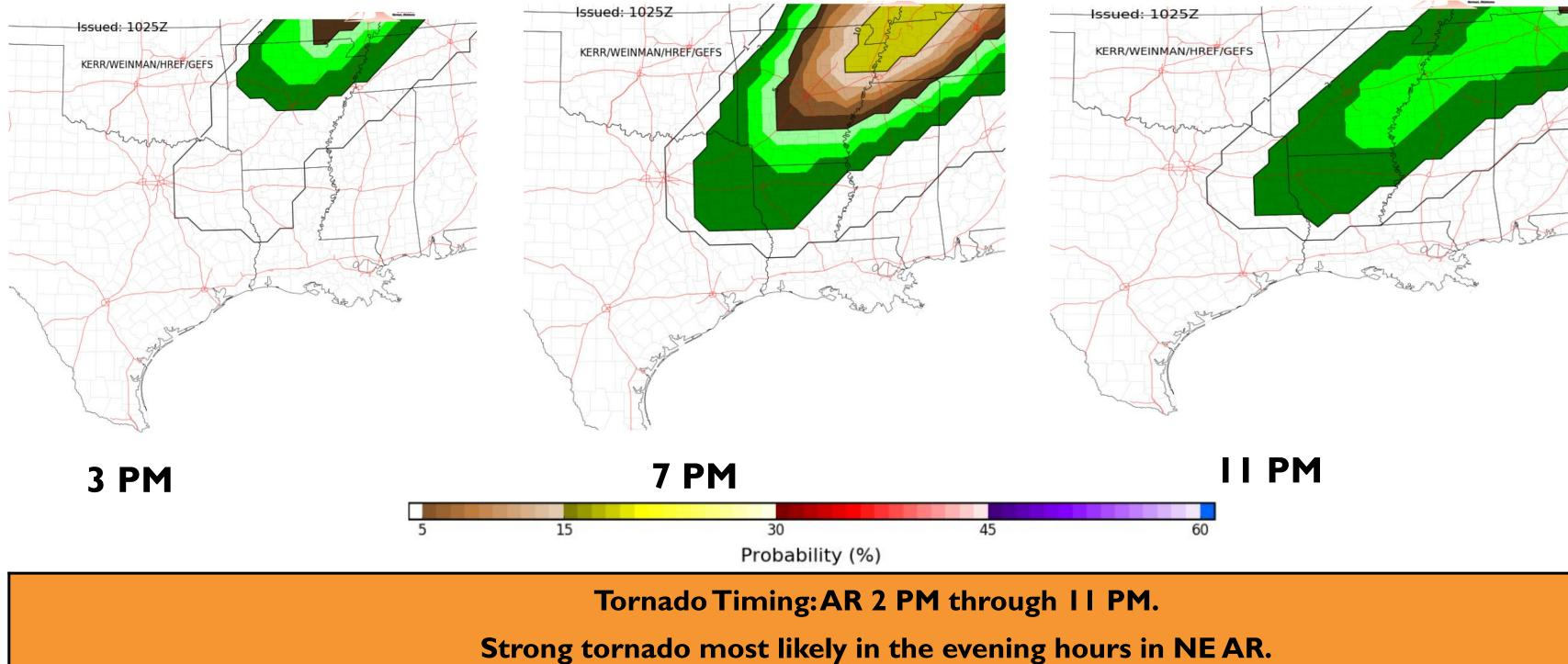


National Oceanic and Atmospheric Administration U.S. Department of Commerce



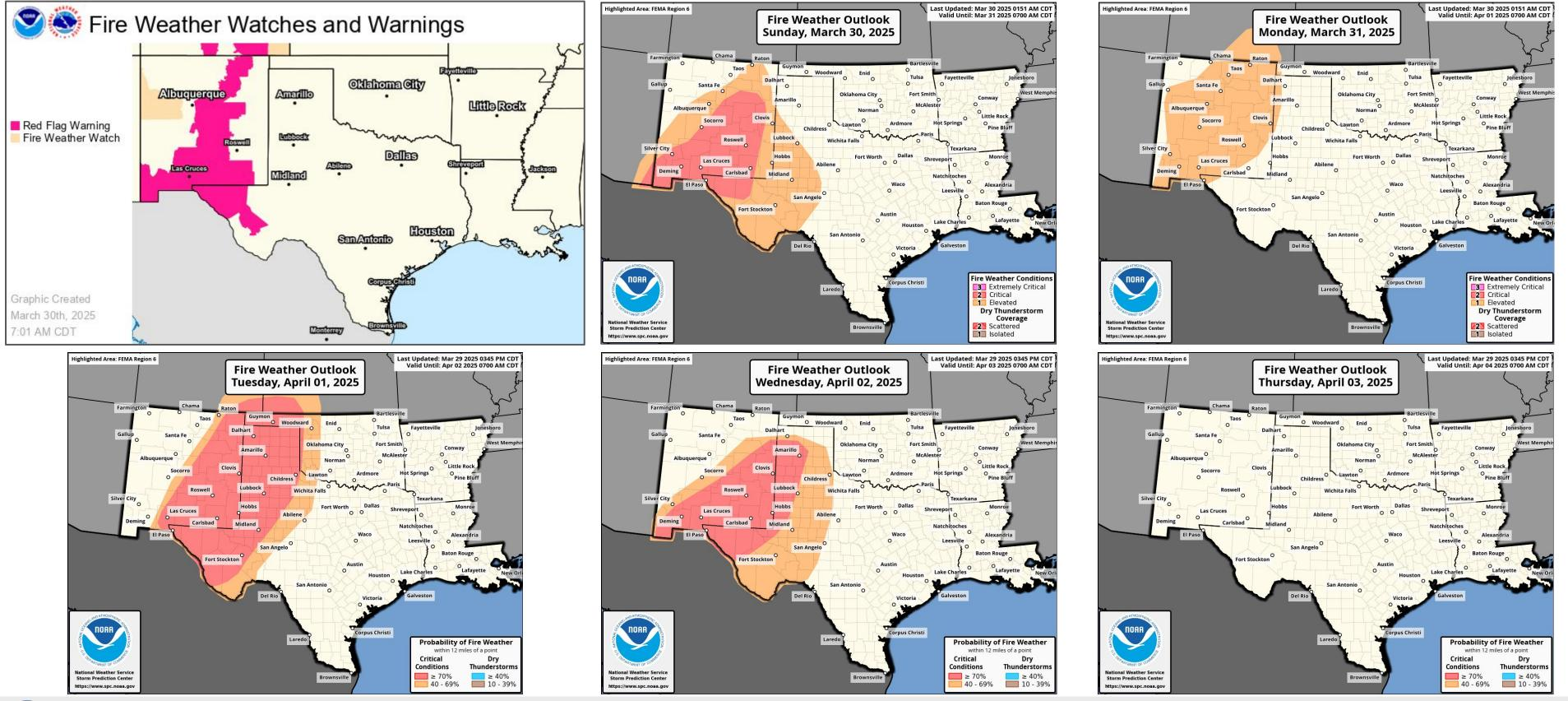


Today's Tornado Timing





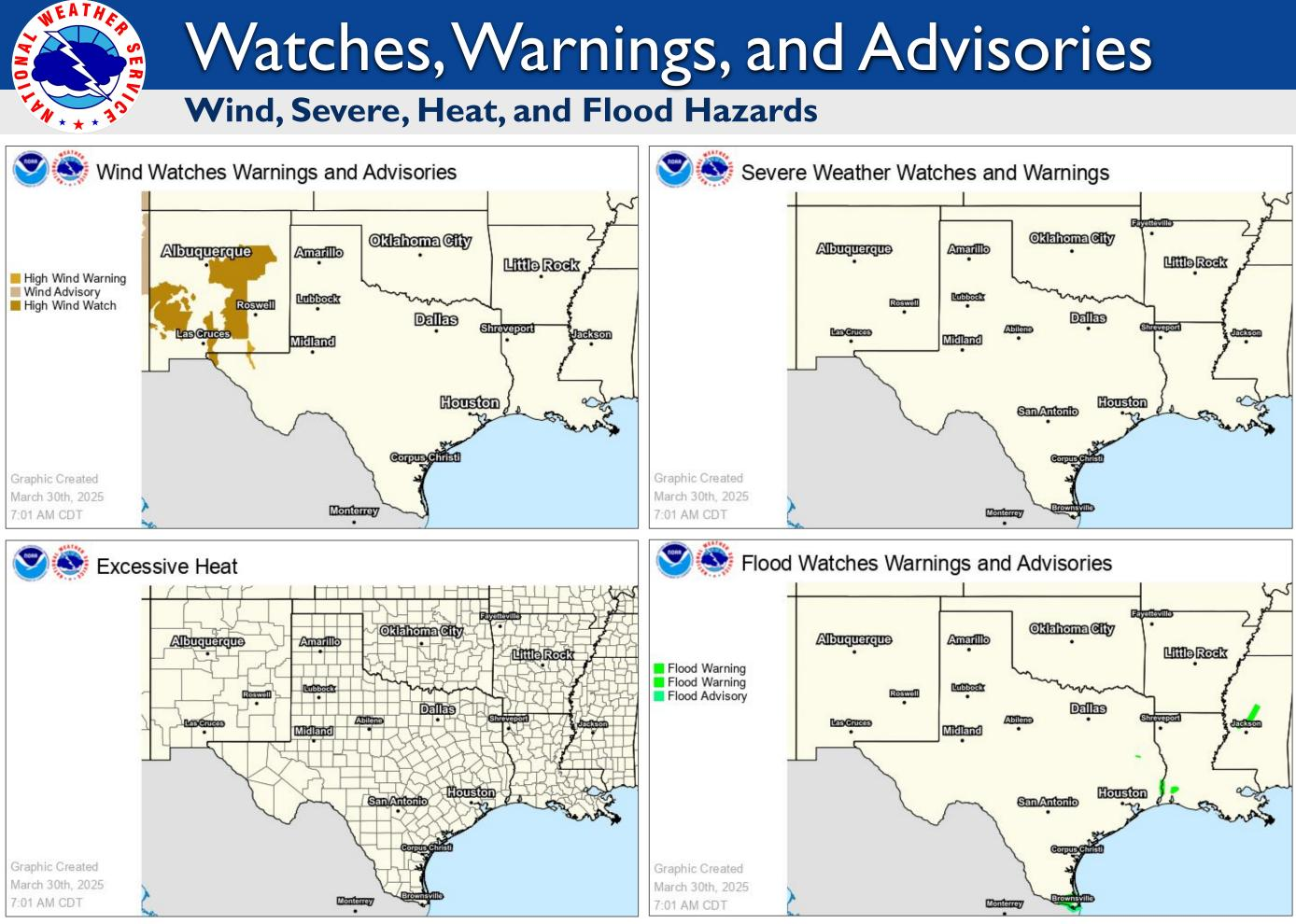
Fire Weather Outlooks





National Oceanic and Atmospheric Administration

U.S. Department of Commerce



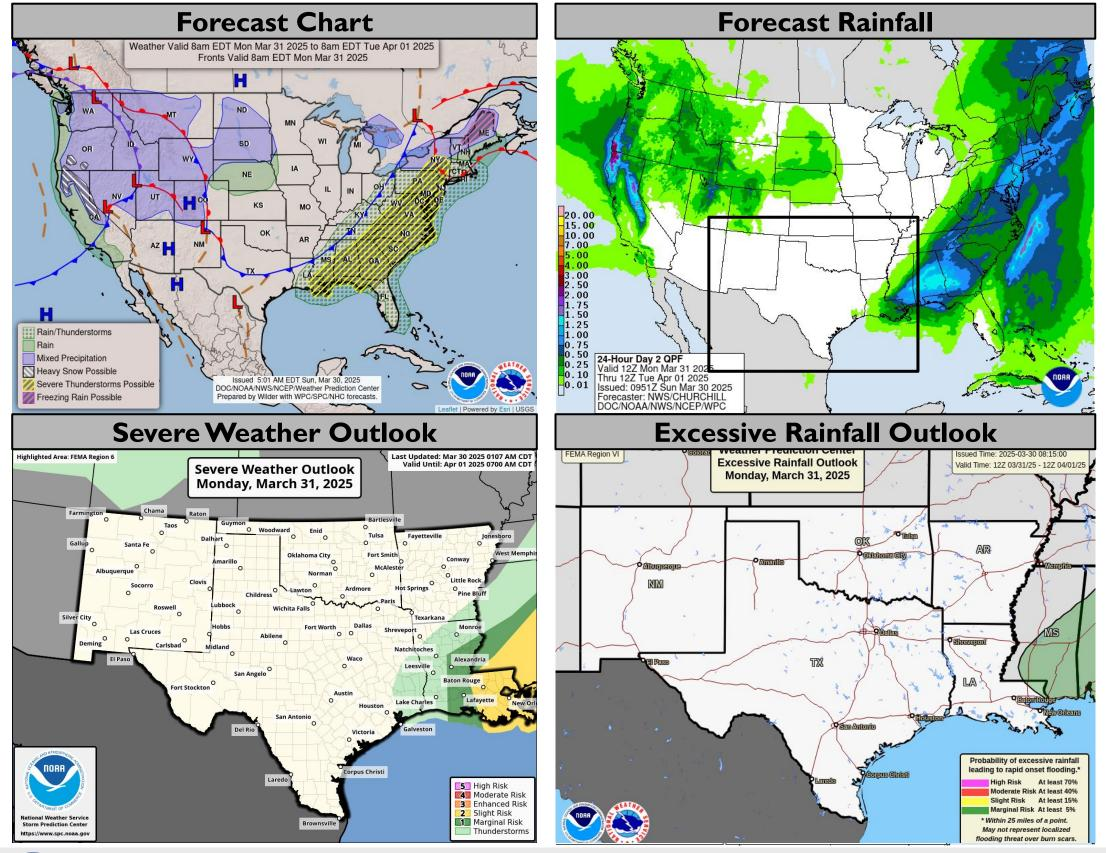


U.S. Department of Commerce

High wind watch across NM, WTX Tuesday. Wind gusts up to 65 mph. **Blowing dust possible.**



Tomorrow's Weather





National Oceanic and Atmospheric Administration

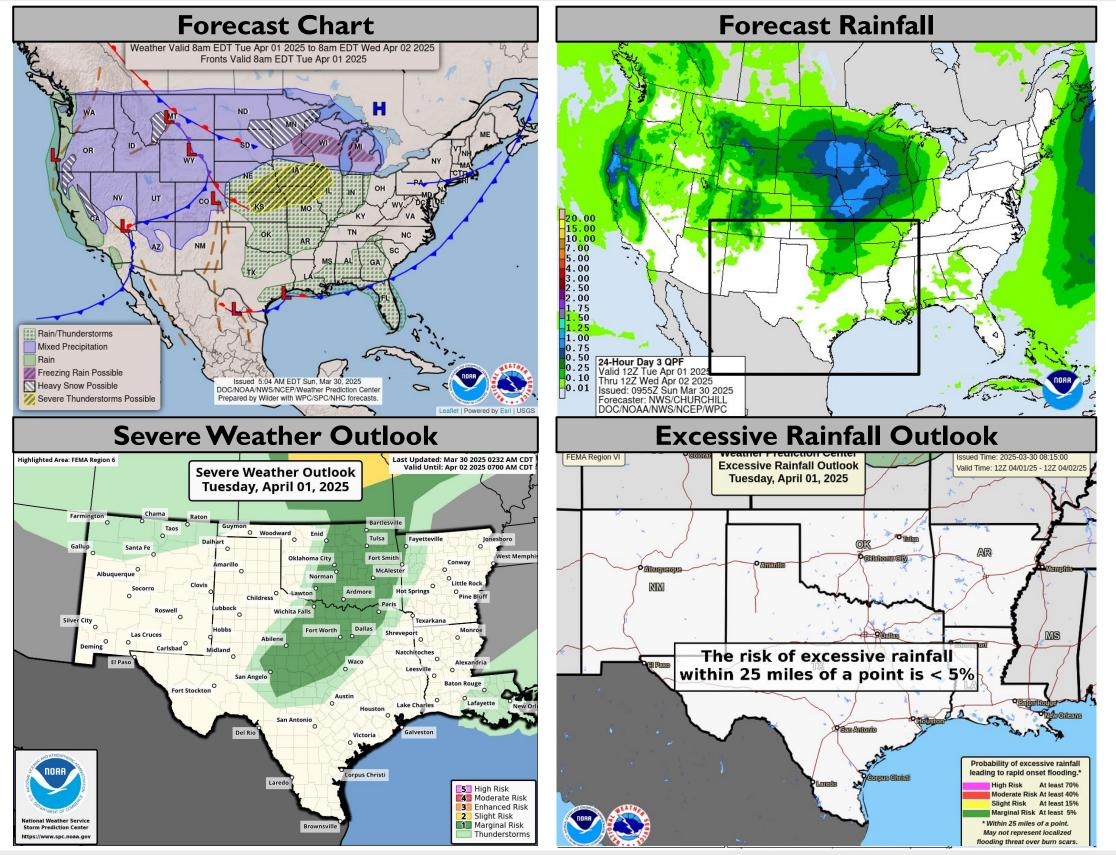
U.S. Department of Commerce

Slight risk (level 2 of 5) of severe storms over LA in the morning hours. Heavy rain possible.

Elevated (level 1 of 3) fire weather concerns in NM,TX Panhandle.



Tuesday's Weather





National Oceanic and Atmospheric Administration

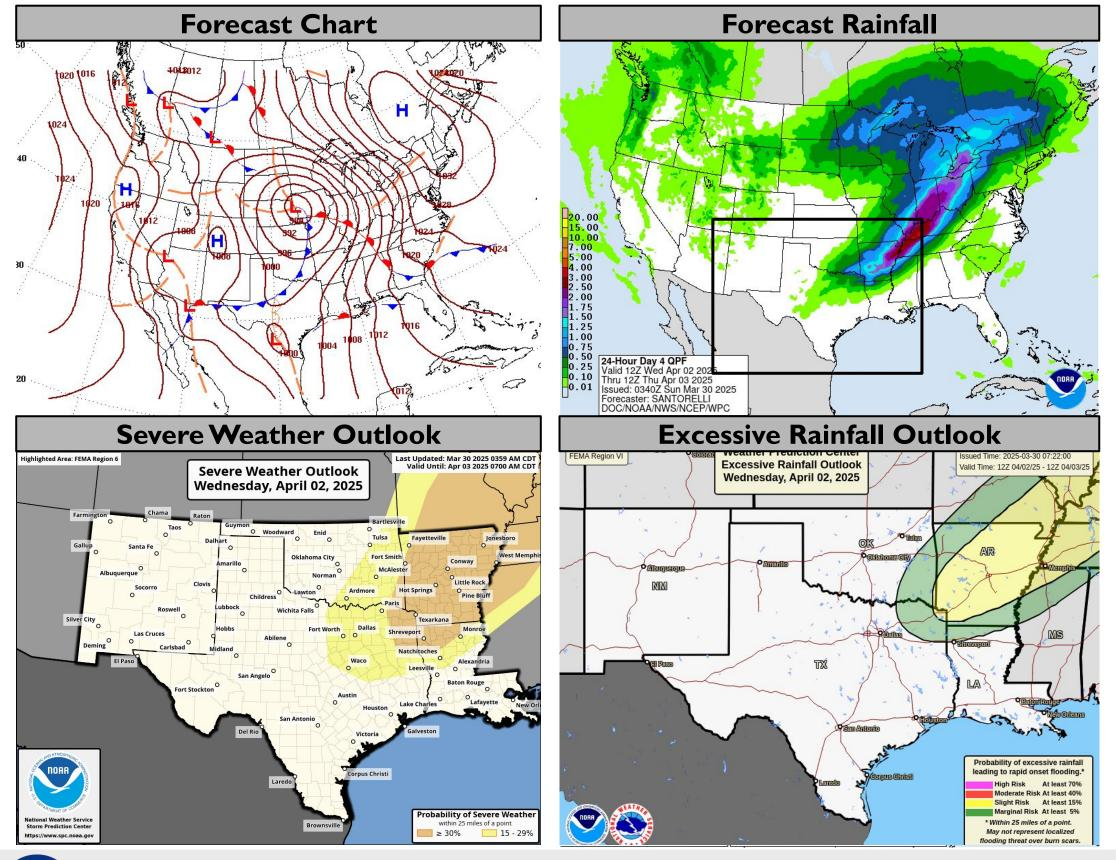
U.S. Department of Commerce

Elevated to critical (levels I-2 of 3) fire weather concerns for E NM, WTX,TX/OK Panhandle, WOK.

Marginal risk (level | of 5) for severe storms in C OK, N TX. Hail threat.



Wednesday's Weather



National Oceanic and Atmospheric Administration

U.S. Department of Commerce

Enhanced Risk (level 3 of 5) for severe storms in AR, NETX, NW LA.

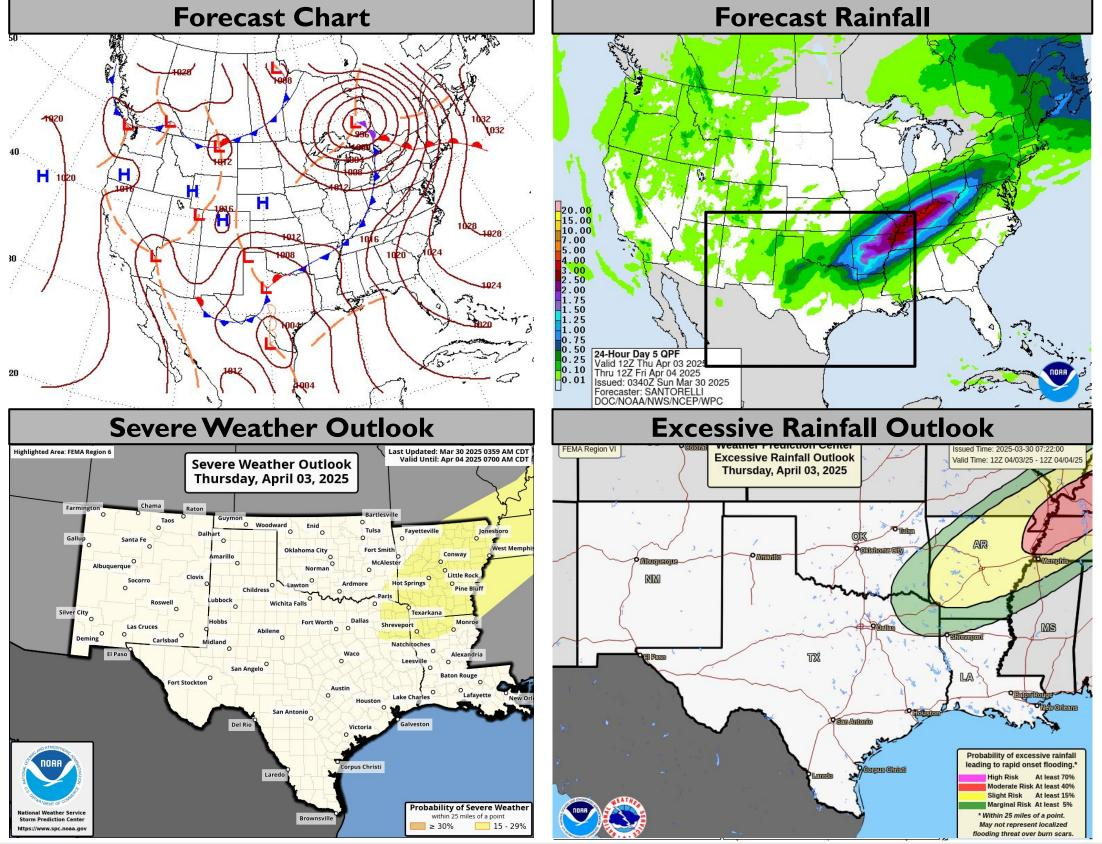
Slight risk (level 2 of 5) for severe storms in OK,AR, NETX, N LA.

Elevated to critical (levels I-2 of 3) fire weather concerns in E NM,W TX,TX Panhandle.

Slight risk (level 2 of 4) for heavy rainfall in AR.



Thursday's Weather





National Oceanic and Atmospheric Administration

U.S. Department of Commerce

Moderate risk (level 3 of 4) for heavy rainfall in NE AR.

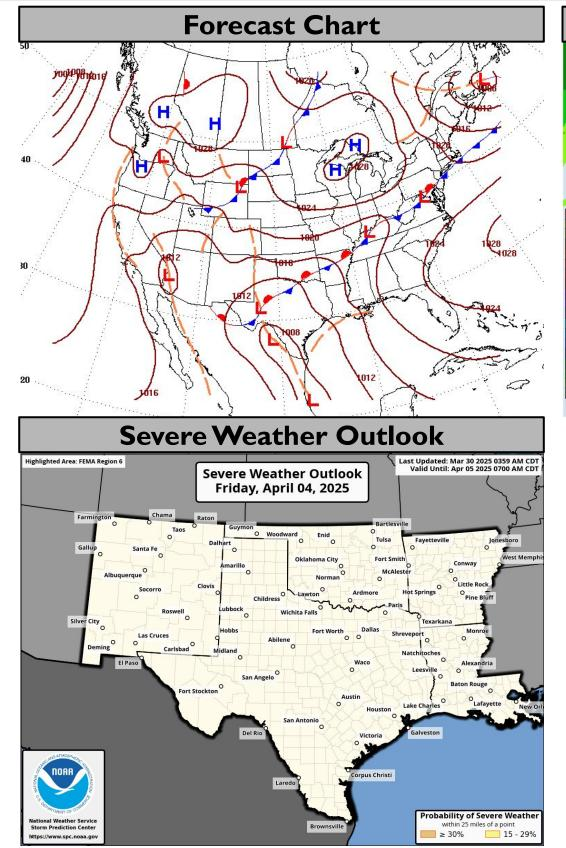
Slight Risk (level 2 of 5) for severe storms in AR, NETX, N LA.

Slight to risk (levels 2-3 of 4 for heavy rainfall in SE OK, AR, NE TX, N LA.

Monitoring for fire weather concerns in E NM,WTX,TX Panhandle.



Friday's Weather



National Oceanic and

U.S. Department of Commerce

Atmospheric Administration

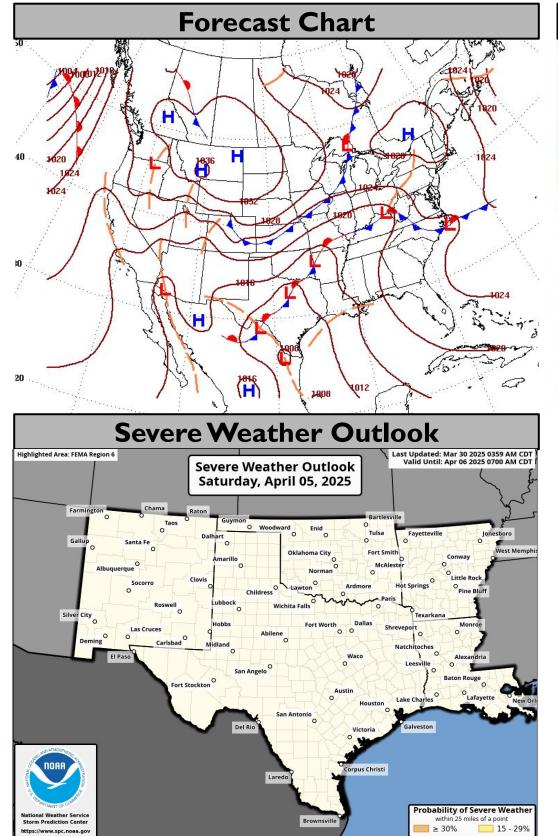
Forecast Rainfall

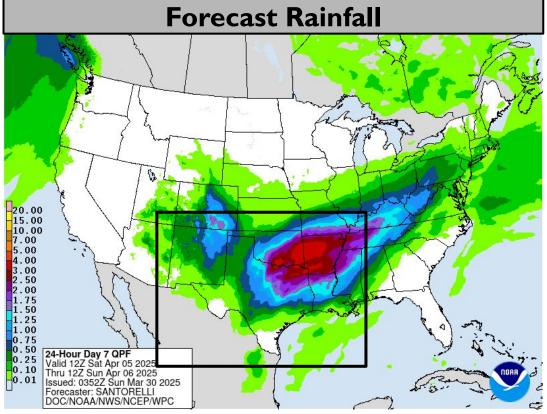
Excessive Rainfall Outlooks not available beyond Day 5

Monitoring for heavy rainfall in SE OK, AR, NETX.



Saturday's Weather





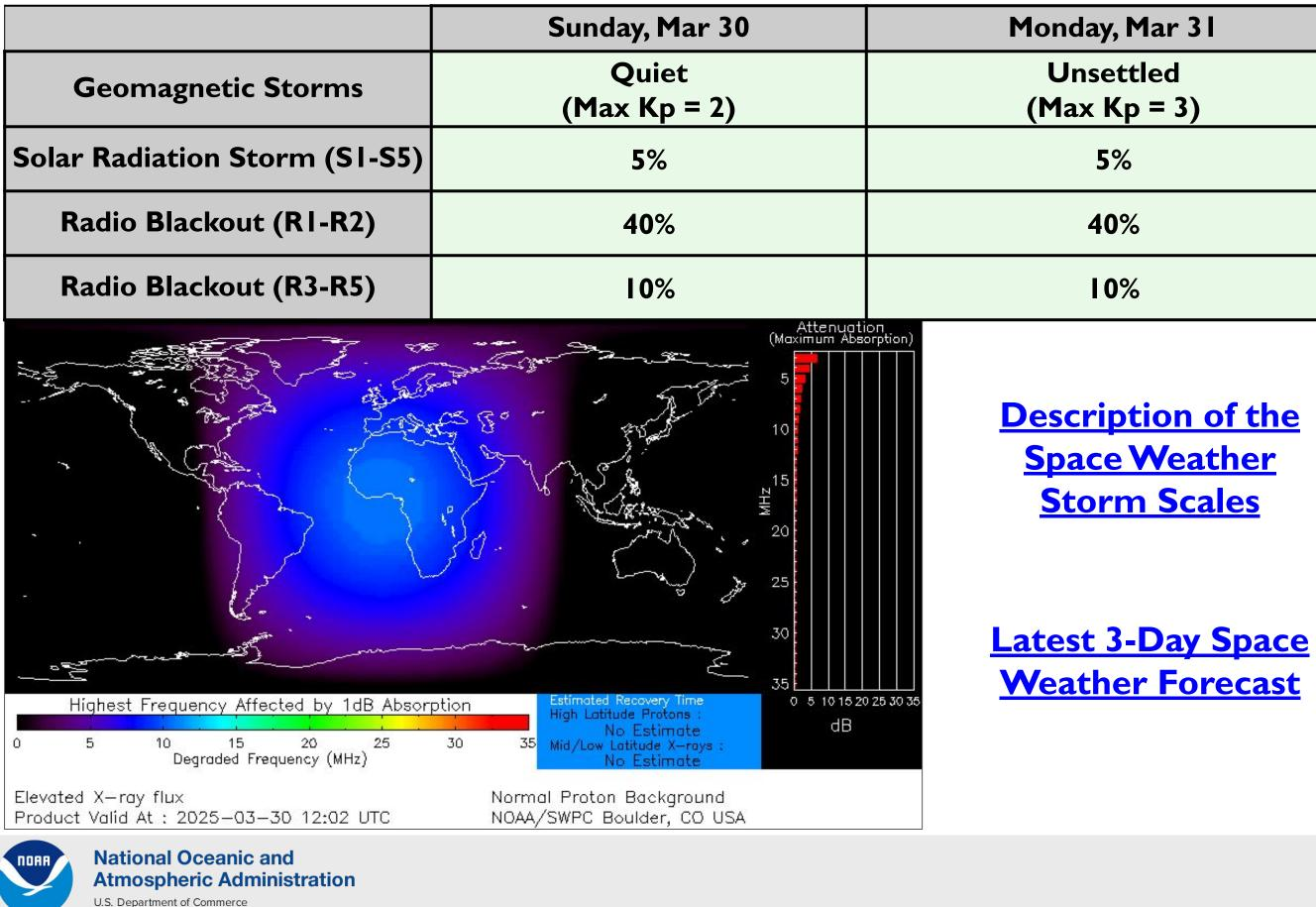
Excessive Rainfall Outlooks not available beyond Day 5




Monitoring for heavy rainfall in OK, AR, NETX, N LA.



Space Weather 3-Day Forecast



	-
31	Tuesday, Apr I
l 3)	Quiet (Max Kp = 2)
	5%
	40%
	10%



	Weather "Threat" Matrix for FEMA Region VI					
Color	Definition	Criteria				
Green	Little to None Safety: Rarely a Direct Threat to Life and Property Impact Potential: Typically Results in Little Inconvenience to Daily Routines	Severe: Marginal Risk from SPC Flooding: Minor flooding expected over localized areas Tropical: None Fire Weather: No Watches/Warnings, fuel moisture above 10% or green up active	 Thunderstore afternoon; knock down Something day in a particular seabreezed 			
Yellow	Minor Safety: Rarely a Direct Threat to Life and Property Impact Potential: Typically Results in Some Inconvenience to Daily Life	Severe: Slight Risk from SPC Flooding: Nuisance flooded expected for a widespread area, or Minor flooding expected over isolated areas Tropical: A weak tropical wave expected to move towards or near any coastline Fire Weather: Red Flag Watches/Warnings and/or SPC outlines enhanced or critical fire outlook	 2-3 inches of central AR (brief) streed (brief) streed streed streed streed two tornad reports of streed and ~1" hat 			
Orange	Moderate Safety: Often Threatening to Life and Property, Some Damage Unavoidable Impact Potential: Typically Results in Minor Disruption to Daily Life	Severe: Enhanced Risk from SPC Flooding: Minor flooding expected over a widespread area (including urban locations), or Moderate flooding expected over isolated areas Tropical: A Tropical Storm expected to move towards or near any coastline Fire: Critical fire outlook for more than 2 consecutive days, Warnings for 2 or more consecutive days, D3-D4 drought conditions	 A snow/sle through or morning; tr Numerous tornadoes reports of v damaging h Some large advertised, 			
Red	Major Safety: Extensive Property Damage Likely, Life Saving Actions Also will be Needed Impact Potential: Will likely result in Large Disruption to Daily Life	Severe: Moderate Risk from SPC Flooding: Moderate flooding expected over a widespread area (including urban locations) Tropical: A Hurricane expected to move towards or near any coastline Fire: Large areas of critical conditions for 2 or more days, Warnings for 3 or more days, Severe to extreme drought	 A Category towards the Widespread tornadoes, and destrue Large fires with critical expected to 			
Purple	Extreme Safety: Property Damage Unavoidable, Immediate Action to Save Life will be Needed Impact Potential: Typically Results in Long-Lived Widespread Major Disruption to Daily Life	Severe: High Risk from SPC Flooding: Major flooding expected over a widespread area (including urban locations) Tropical: A Major Hurricane (Cat3 or greater) expected to move towards or near any coastline Fire: Large area of critical conditions for 2 or more days, Warnings for 3 or more days, Long term (months) of severe to extreme drought	 A Category the SE LA; r and damag tomorrow Widespreat tornado ou lived, very intense sto 			

Example(s)

torms expected over LA this n; a few may produce winds to wn a few trees

ng that happens almost every particular season such as

e storms in coastal TX

s of rainfall expected over R today and tonight; some minor eet flooding possible

l severe storms possible, one or adoes expected, along with f strong winds/wind damage nail

leet mix is expected to move or near the DFW area tomorrow travel impacts likely

is severe storms possible, a few s possible along with several f wind damage along with g hail

ge fires reported, burn bans d, critical conditions expected

ry 1 hurricane will be moving the NW Gulf in the next few days ad severe storms likely, strong s, widespread wind damage, ructive hail

s ongoing throughout the area cal fire weather conditions to continue

ry 4 hurricane is headed towards ; major storm surge, flooding aging winds anticipated to begin v

ad severe storms expected, outbreak probable with longy widespread and particularly torms Criteria for the color codes in this briefing is to the left, please provide any feedback to

sr-srh.roc@noaa.gov