Texas Division of Emergency Hompin Management Texas State Color Control Cont



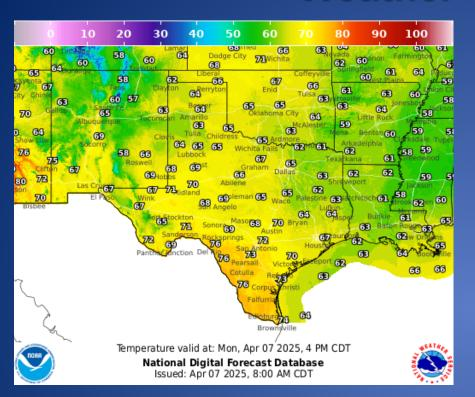


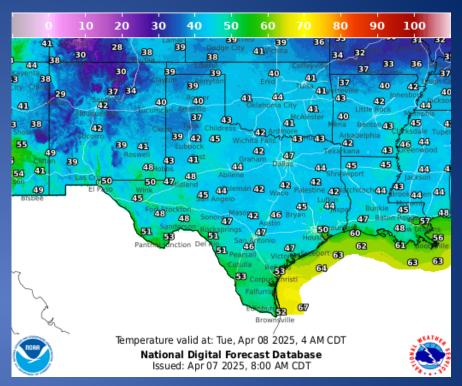
Monday, April 2025
As of 0900 Cimon

Informational Products Distributed by the State Operations Center

DATE	SUBJECT
04/07/23	NWS Brownsville: High Risk of Rip Currents
04/07/25	NWS El Paso, TX/Santa Teresa, NM: NWS Hazards Matrix
04/07/25	Daily NWS Threat Brief for FEMA Region 6

Weather Forecast

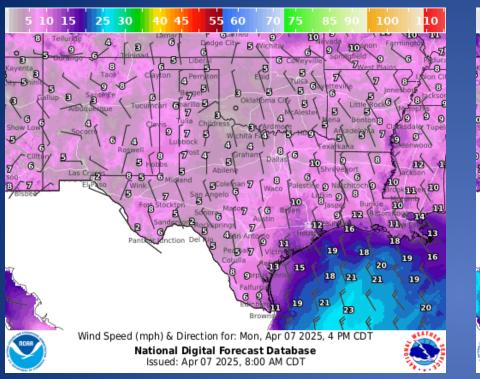


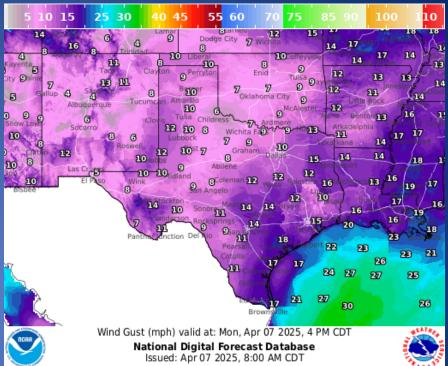


Highs

Lows

Weather Forecast

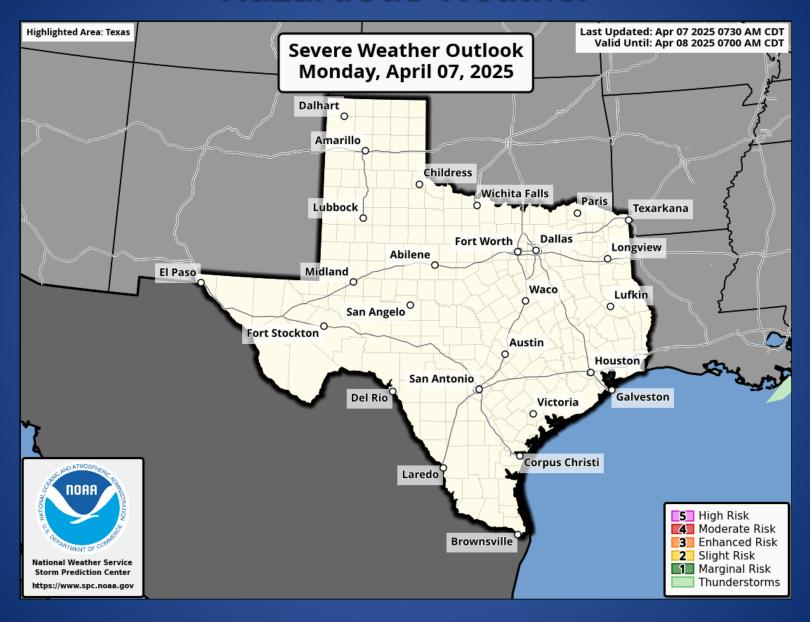




Wind Speeds

Gusts

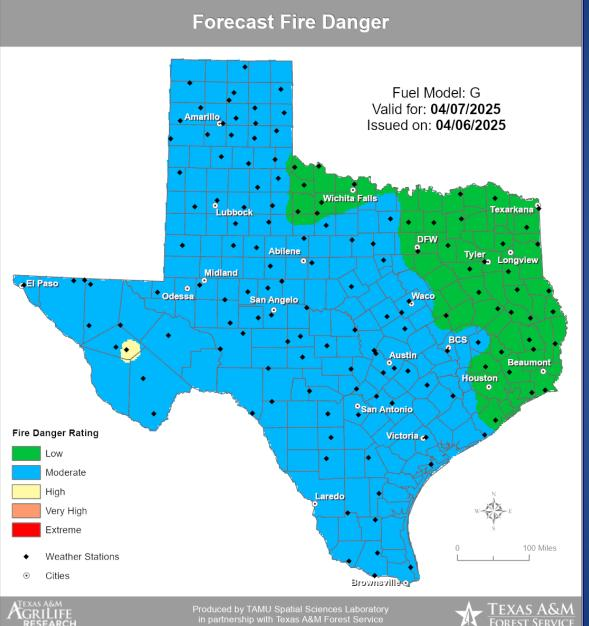
Hazardous Weather



Weather Advisory/Statement/Watch/Warning Issued

DATE	WARNING TYPE	LOCATION
04/06/25	Flood Warning	Angelina, Cass, Gregg, Harrison, Henderson, Houston, Hunt, Marion, Nacogdoches, Navarro, Polk, Rockwall, Rusk, Trinity, Tyler, Upshur and Wood Counties
04/06/25	Freeze Warning	Archer, Baylor, Brown, Callahan, Clay, Coke, Coleman, Comanche, Concho, Cooke, Denton, Eastland, Erath, Fannin, Foard, Grayson, Hardeman, Haskell, Hamilton, Hood, Irion, Jack, Kimble, Knox, Lampasas, Mason, McCulloch, Menard, Mills, Montague, Palo Pinto, Parker, Runnels, San Saba, Schleicher, Shackelford, Somervell, Sterling, Stephens, Sutton, Throckmorton, Tom Green, Wichita, Wilbarger, Wise and Young Counties
04/06/25	Frost Advisory	Bell, Bosque, Collin, Coryell, Crockett, Dallas, Delta, Denton, Ellis, Fannin, Falls, Fisher, Hill, Hood, Hopkins, Hunt, Johnson, Jones, Kaufman, Lamar, Limestone, McLennan, Milam, Navarro, Nolan, Robertson, Rockwall, Somervell, Tarrant and Taylor Counties
04/06/25	Special Weather Statement	Bandera, Blanco, Burnet, Edwards, Gillespie, Kendall, Kerr, Llano and Real Counties

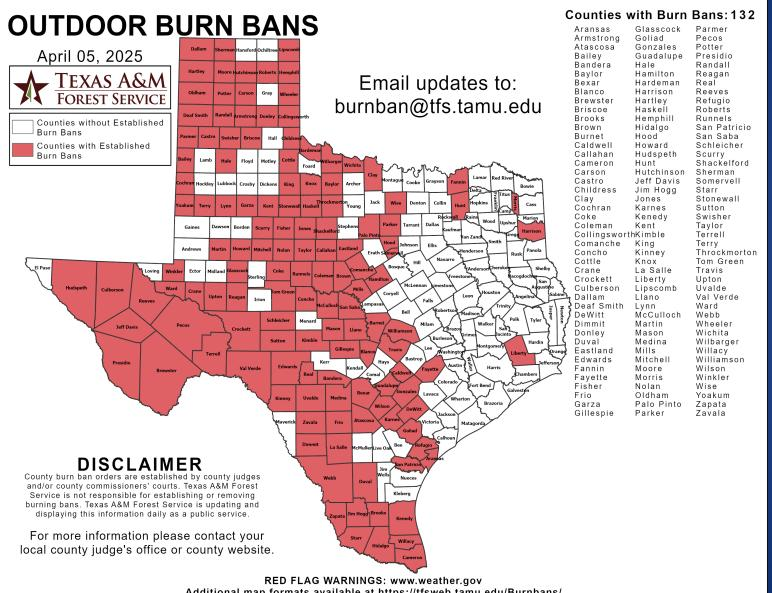
Fire Danger Forecast





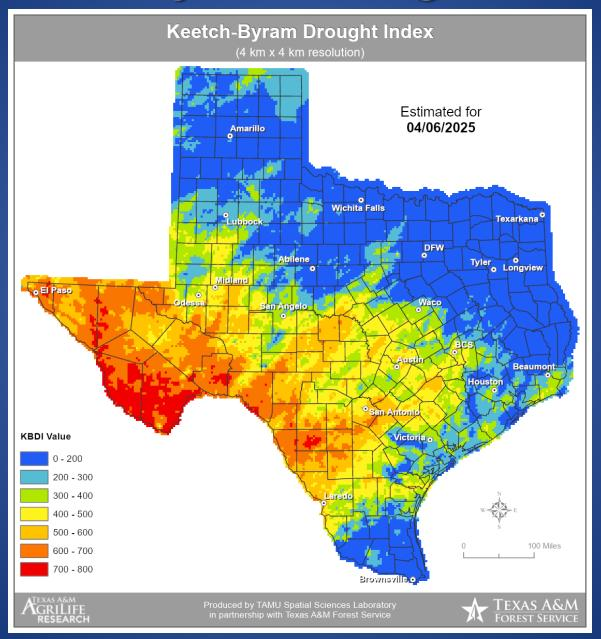


Burn Ban



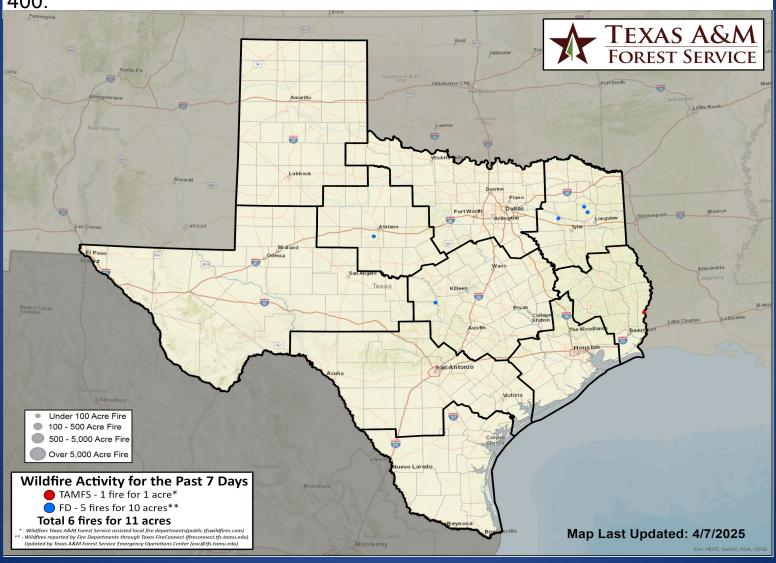
Additional map formats available at https://tfsweb.tamu.edu/Burnbans/

Keetch-Byram Drought Index



Fire Activity (*Last 24 Hours)

Report of 287 (No Change) fires and 73,985 (No Change) acres have been burned this year. There are 132 (No Change) counties with burn bans. The Keetch–Byram Drought Index list contains 67 (-1) counties with an average over 400.



Training

Dates		TITLE	COURSE	LOCATION
03/25/25	04/08/25	Intermediate Incident Command System for Expanding Incidents	G-300	Austin
04/07/25	04/09/25	NIMS ICS All-Hazards Finance/Administration Section Chief Course	L-973	Austin
04/07/27	04/10/25	Preventive Radiological Nuclear Detection Team Operations	PER-318	Fort Worth

Statewide Significant Events

DATES		LOCATION	EVENT
04/05/25	04/27/25	Dallas	Lone Star Classic
04/05/25	04/07/25	San Antonio	National Collegiate Athletic Association

Exercises

DATES		LOCATION	TYPE: EXERCISE NAME
04/07/25	04/11/25	College Station	Tabletop: Interop Exercise 2025