#### Texas Division of Emergency Inter Carson Ochitre Lipson Texas Sing inter Carson Of Texas Sing inter Carson Of Bearsman Harston Ochitre Lipson Texas Sing inter Carson Of Mapper Dear Sing inter Carson Of Mapper



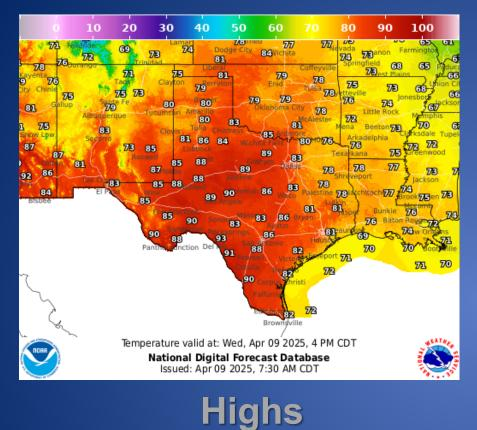
# Incidents Reported to the State Operations Center (last 24 hours)

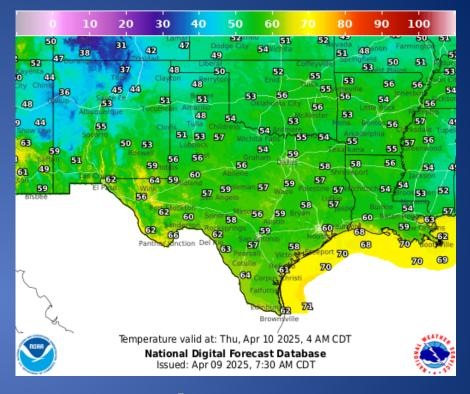
DATE	SUBJECT	LOCATION		
04/08/25	Initial Report of a Road Closure (US 90) Guadalupe C			
04/08/25	Final Report of the Road Closure (US 90) Guadalupe Cou			
04/08/25	/25Initial and Final Report of the Old Refugio Road FireVictoria County			
04/08/25	8/25 Initial Report of a Pipeline Fire Atascosa County			
04/08/25	25 Initial Report of the Aransas Woods Fire Aransas County			
04/08/25	04/08/25 Update Report of the Pipeline Fire Atascosa County			
04/08/25 Final Report of a Boil Water Notice Hardeman Count		Hardeman County		
04/08/25	Update Report of the Aransas Woods Fire Aransas County			

### Informational Products Distributed by the State Operations Center

DATE	SUBJECT	
04/09/25	Daily NWS Threat Brief for FEMA Region 6	

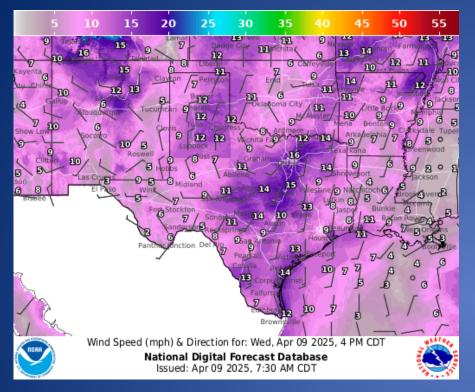
### **Weather Forecast**



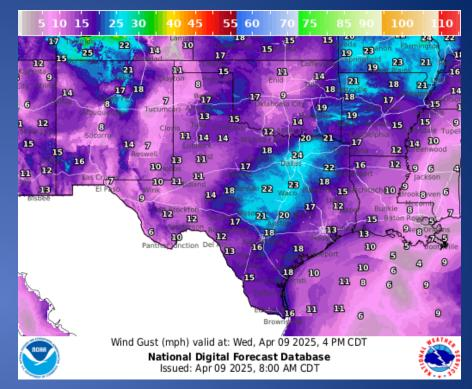


Lows

### **Weather Forecast**



#### Wind Speeds

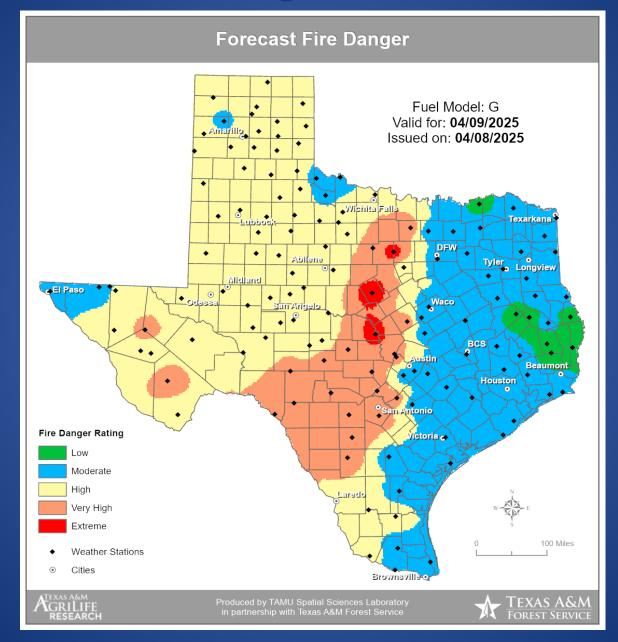


Gusts

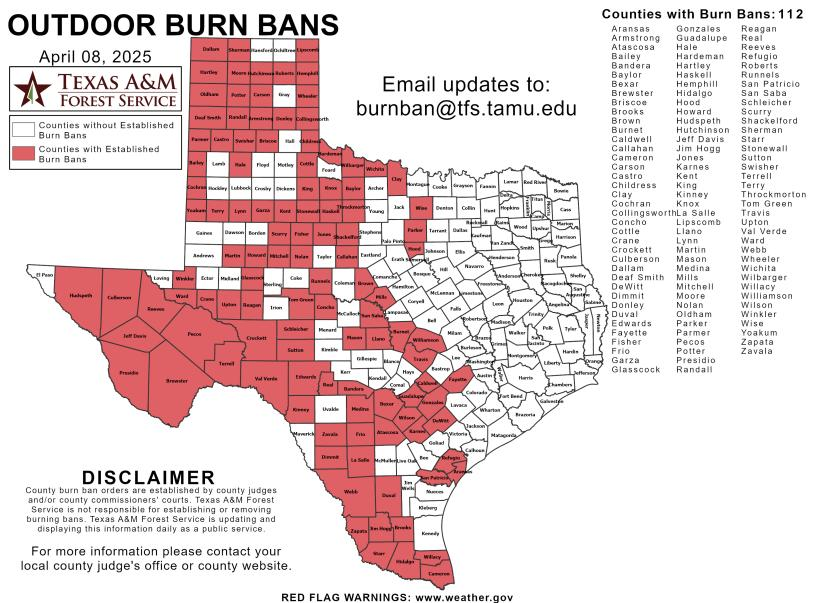
### Weather Advisory/Statement/Watch/Warning Issued

DATE	WARNING TYPE	LOCATION
04/08/25	Flood Warning	Angelina, Cass, Delta, Gregg, Harrison, Hopkins, Houston, Marion, Nacogdoches, Polk, Rusk, San Augustine, Shelby, Trinity, Tyler, Upshur and Wood Counties
04/08/25	Public Information Statement	Angelina, Bowie, Camp, Cass, Cherokee, Franklin, Gregg, Harrison, Marion, Morris, Nacogdoches, Panola, Red River, Rusk, Sabine, San Augustine, Shelby, Smith, Titus, Upshur and Wood Counties

### **Fire Danger Forecast**

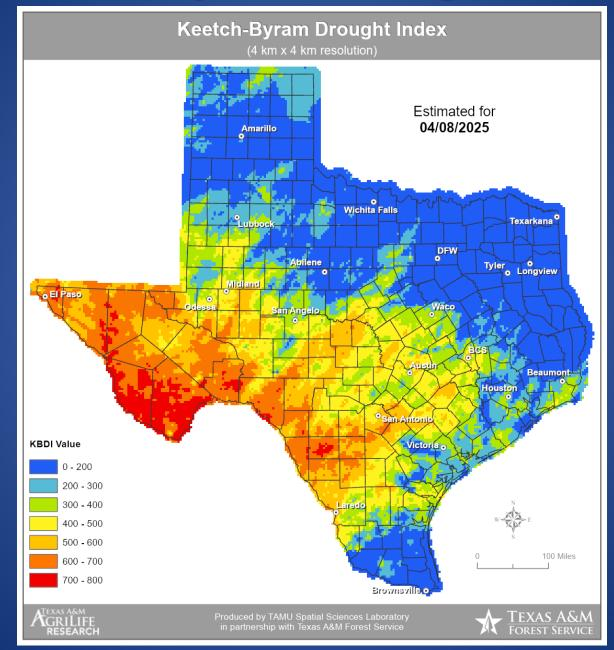


### **Burn Ban**



Additional map formats available at https://tfsweb.tamu.edu/Burnbans/

## **Keetch-Byram Drought Index**



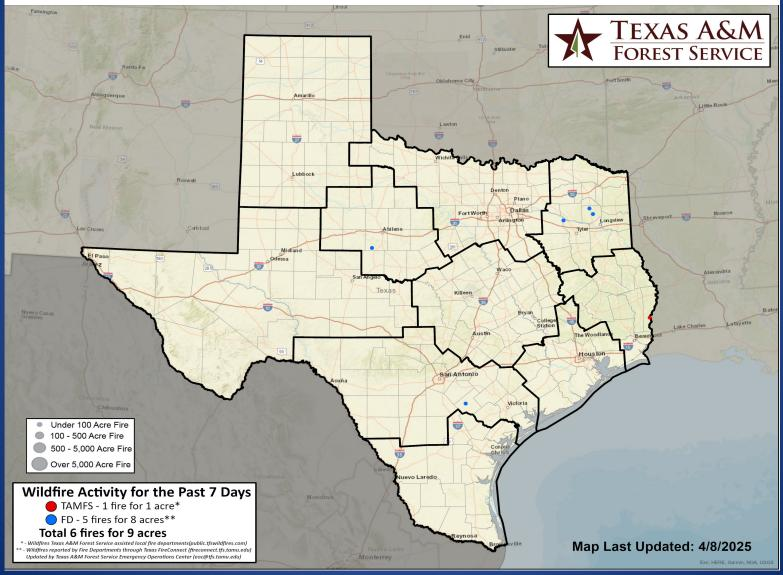
### Fire Weather

### Warnings/Watches/Statements

DATE	WARNING TYPE	LOCATION
04/10/25	•	Aransas, Bee, Calhoun, Duval, Goliad, Jim Wells, Kleberg, La Salle, Live Oak, McMullen, Nueces, Refugio, San Patricio, Victoria and Webb Counties

### Fire Activity (\*Last 24 Hours)

Report of 287 (No Change) fires and 73,985 (No Change) acres have been burned this year. There are 112 (-8) counties with burn bans. The Keetch–Byram Drought Index list contains 67 (No Change) counties with an average over 400.



### Training

Dates		TITLE	COURSE	LOCATION
04/07/25	04/09/25	NIMS ICS All-Hazards Finance/Administration Section Chief L-973 Au Course		Austin
04/07/27	04/10/25	Preventive Radiological Nuclear Detection Team Operations PER-318		Fort Worth
04/08/25	04/10/25	Intermediate Incident Command System for Expanding Incidents		
04/08/25	04/10/25	Public Information Basics	L-105	El Paso
04/08/25	04/11/25	NIMS ICS All-Hazards Planning Section Chief Course		Austin
04/08/25	04/11/25	NIMS ICS All-Hazards Planning Section Chief Course		Corpus Christi
04/08/25	04/11/25	NIMS ICS All-Hazards Planning Section Chief Course		Nacogdoches
04/08/25	04/09/25	Crowd Management for Sport and MGT-475 Special Events		New Braunfels
04/09/25	04/10/25	Recovery from Disaster Local Community RolesG-205		Richmond
04/09/25	04/10/25	Disaster Accounting Basics T-ACC600 Killeer		Killeen
04/09/25	04/10/25	5 Disaster Accounting Basics T-ACC600 LaPorte		LaPorte

### Training

Dates		TITLE	COURSE	LOCATION
04/09/25	04/09/25	TDEM Procurement Training	T-PRO700	Virtual

### **Statewide Significant Events**

DA	ſES	LOCATION	EVENT
04/05/25	04/27/25	Dallas	Lone Star Classic

#### Exercises

DATES		LOCATION	TYPE: EXERCISE NAME
04/07/25	04/11/25	College Station	Tabletop: Interop Exercise 2025
04/09/25	04/09/25	Sierra Blanca	Tabletop: Railroad 101 Workshop