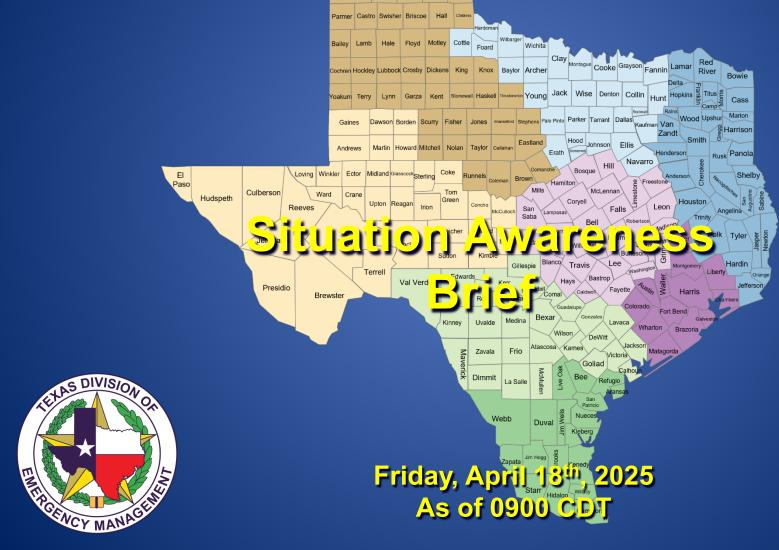
Texas Division of Emergine Sterran Harstor Ochitree Lipson Management Texas Sterran Letter Carson Dear String Texas Sterran Letter Carson Dear Sterran Letter Car



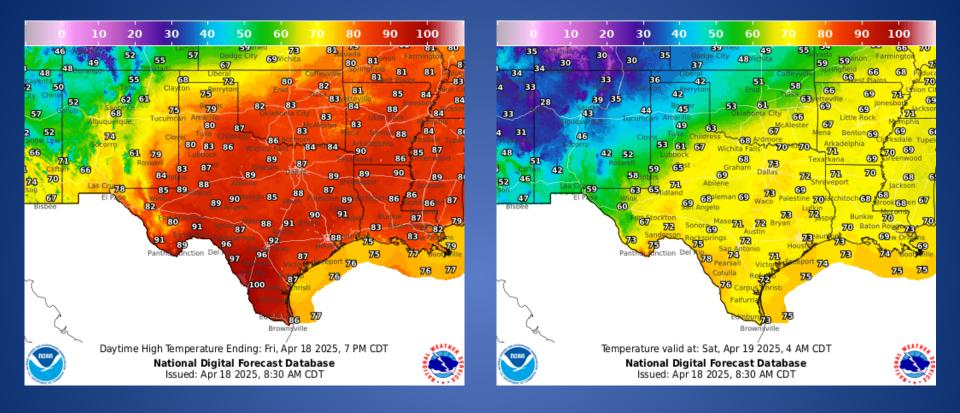
Incidents Reported to the State Operations Center (last 24 hours)

DATE	SUBJECT	LOCATION
04/17/25	Final Report of the Golden Eagle Fire Real County	
04/17/25	Initial Report of the Walker 2355 Fire	Walker County
04/17/25	Initial Report of the Walker 2367 Fire	Walker County
04/17/25	Final Report of the Walker 2355 Fire	Walker County
04/17/25	Final Report of the Walker 2367 Fire	Walker County
04/17/25	Initial Report of a Boil Water Notice	Hardeman County
04/18/25	Preliminary Earthquake Report (M3.3) Culberson County	

Informational Products Distributed by the State Operations Center

DATE	SUBJECT	
04/17/25	NWS Fort Worth: Severe and Heavy Rainfall Threat Sat-Sun	
04/17/25	Texas Special Events List for 04-17-2025	
04/18/25	NWS Austin/San Antonio: Severe Storm Risk Tonight and Saturday/Saturday Night	
04/18/25	NWS Shreveport, LA: Severe Thunderstorms possible across portions of the Four State Region this Easter Weekend	
04/18/25	Daily NWS Threat Brief for FEMA Region 6	
04/18/25	SOC Bulletins: NWS Brownsville: Wind Advisory and High Risk of Rip Currents	

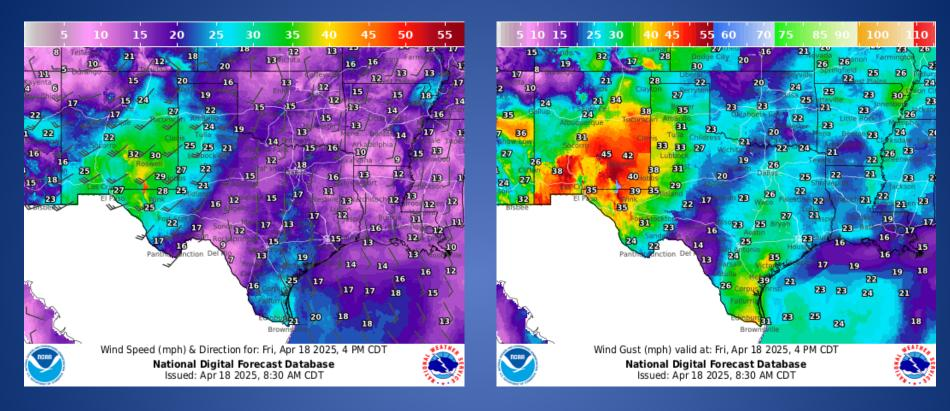
Weather Forecast



Highs

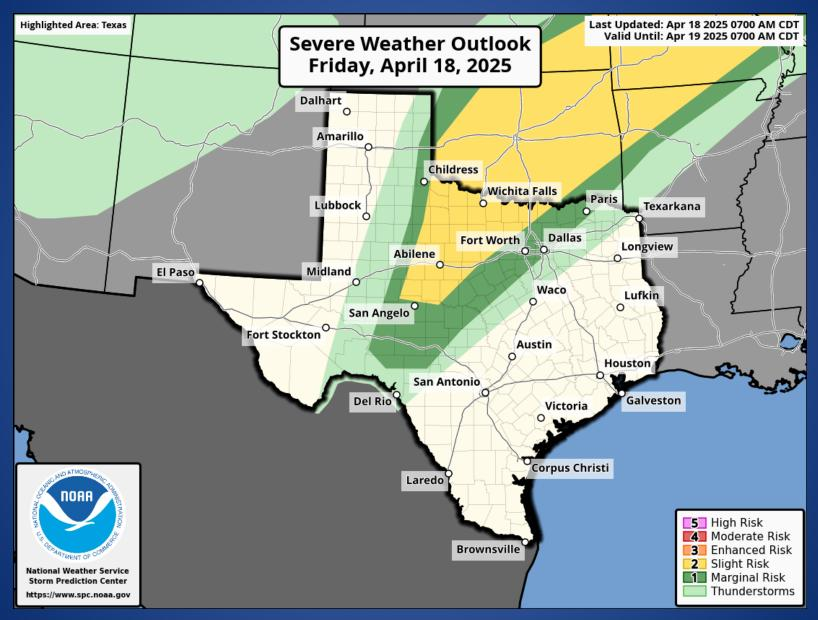
Lows

Weather Forecast



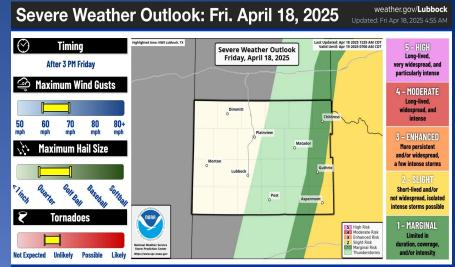
Wind Speeds







A few light showers or sprinkles will be possible this afternoon. Storms will develop west of our area this evening and slowly track east overnight. Some of the storms may be strong to severe capable of producing large hail and damaging winds. Otherwise, it will be warm and breezy on Friday with highs in the 80s and south winds at 15-25 mph and gusts to 35 mph.



NATIONAL WEATHER SERVICE LUBBOCK, TX
Follow: X G @NWSLubbock

Thunderstorms are expected to develop along a dryline that will be positioned across the Rolling Plains late this afternoon. Storms will be capable of large hail and damaging winds.



There is a slight risk of severe thunderstorms late Friday afternoon and Friday night. Large to very large hail, gusty winds, and flash flooding are possible.

Highest Local Risk: Slight (Risk Level 2 out of 5) Last Updated: Apr 18 2025 1235 AM Valid Until: Apr 19 2025 0200 AM Scattered thunderstorms are Severe Weather Outlook Ì Friday, April 18, 2025 expected across West Central Texas on Friday. Some of the storms may be strong to severe. Z $\langle \cdot \rangle$ Friday evening through Saturday morning **Potential Hazards:** Very Large Hail Damaging Isolated (2+ inches) Winds Tornadoes National Weather Service • San Angelo weather.gov/SJT

A weather system will bring scattered showers and storms to West Central Texas Friday night. Some of these storms may become strong to severe. The main threats are large hail and damaging winds.



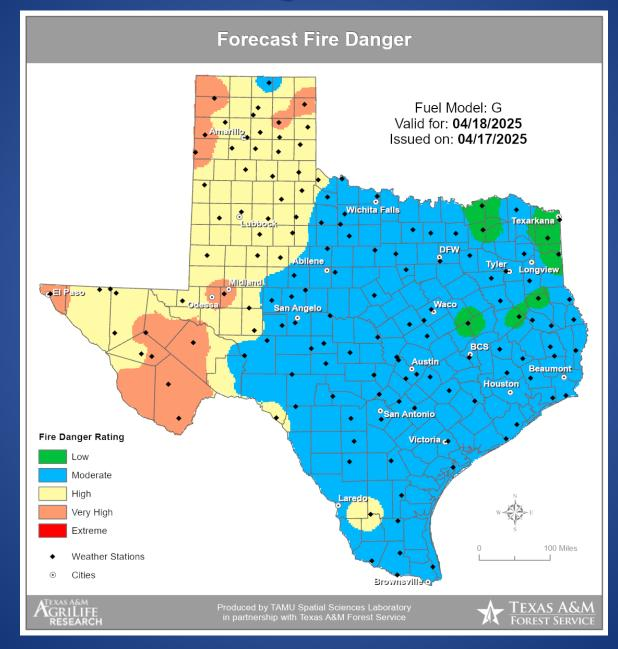
There is a Level 1 out of 5 risk for severe storms across the southern Edwards Plateau late tonight. Large hail, and damaging wind gusts are the primary threats with any isolated severe storms.

Weather Advisory/Statement/Watch/Warning

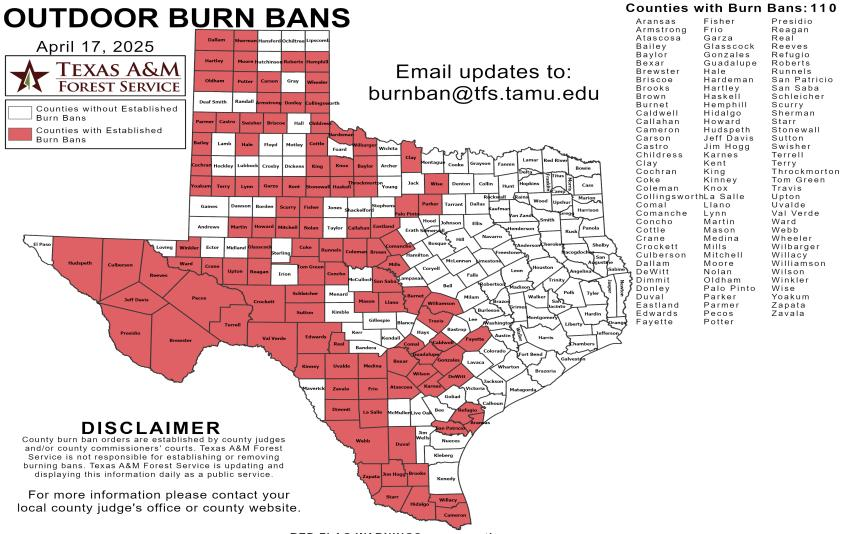
Issued

DATE	WARNING TYPE	LOCATION
04/17/25	Flood Warning	Angelina, Cherokee, Gregg, Nacogdoches, Newton, Orange, Smith, Upshur and Wood Counties
04/17/25	Airport Weather Warning	Nueces, Potter and Randall Counties
04/17/25	Small Craft Advisory	Brazoria, Calhoun, Cameron, Chambers, Galveston, Harris, Jackson, Kenedy, Matagorda, and Willacy Counties
04/17/25	Wind Advisory	Culberson County
04/17/25	Dust Storm Warning	El Paso and Hudspeth Counties
04/17/25	High Wind Warning	Moore and Sherman Counties
04/18/25	Wind Advisory	Aransas, Bee, Calhoun, Cameron, Duval, Goliad, Hidalgo, Jim Wells, Kenedy, Kleberg, Live Oak, Loving, Nueces, Patricio, Refugio, San Victoria, and Willacy Counties
04/18/25	Small Craft Advisory	Aransas, Calhoun, Cameron, Kenedy, Kleberg, Nueces, Refugio, San Patricio, and Willacy Counties
04/18/25	Rip Current Statement	Brazoeris, Galveston, and Matagorda Counties

Fire Danger Forecast

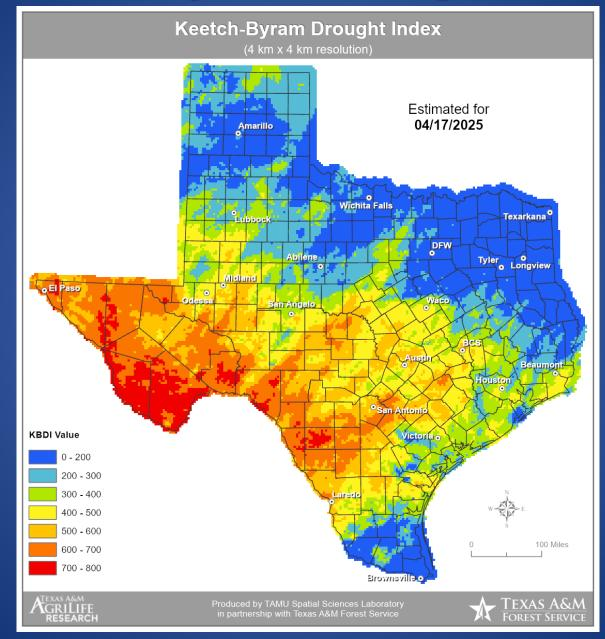


Burn Ban



RED FLAG WARNINGS: www.weather.gov Additional map formats available at https://tfsweb.tamu.edu/Burnbans/

Keetch-Byram Drought Index



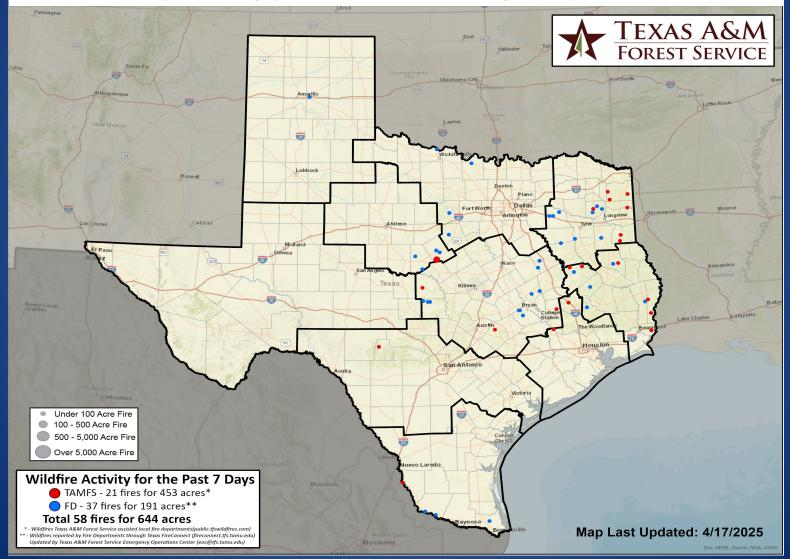
Fire Weather

Warnings/Watches/Statements

DATE	WARNING TYPE	LOCATION
04/17/25	Red Flag Warning	Bailey, Castro, Cochran, Hale, Hockley, Lamb, Lubbock, Lynn, Parmer, Swisher, Terry, and Yoakum Counties
04/18/25	Fire Weather Watch	Brewster, Crane, Culberson, Jeff Davis, Loving, Pecos, Presidio, Reeves, Ward, and Winkler Counties
04/18/25	Red Flag Warning	Andrews, Bailey, Borden, Castro, Cochran, Crane, Dawson, Ector, Gaines, Hockley, Howard, Lamb, Martin, Mitchell, Parmer, Scurry, Terrell, Terry, Upton, and Yoakum Counties
04/18/25	Fire Weather Warning	Deaf Smith, and Oldham Counties

Fire Activity (*Last 24 Hours)

Report of 314 (+3) fires and 74,666 (+8) acres have been burned this year. There are 110 (-1) counties with burn bans. The Keetch–Byram Drought Index list contains 91 (No Change) counties with an average over 400.



Training

Dates		TITLE	COURSE	LOCATION
04/17/25	04/18/25	Advanced Incident Command System for Complex Incidents	G-400	Pflugerville
04/17/25	04/18/25	Advanced Incident Command System G-400 San A		San Antonio
04/17/25	04/18/25	Advanced Incident Command System for Complex Incidents G-400		Wharton
04/18/25	04/22/25	Intermediate Incident Command System for Expanding Incidents	G-300	Houston
04/18/25	/18/25 04/27/25 Community Emergency Response Team Basic Training		G-317	Socorro

Statewide Significant Events

DATES		LOCATION	EVENT
04/05/25	04/27/25	Dallas	Lone Star Classic
04/18/25	04/20/25	Arlington	MLB: 2025 Texas Rangers Game
04/18/25	04/23/25	Houston	MLB: 2025 Houston Astros Game