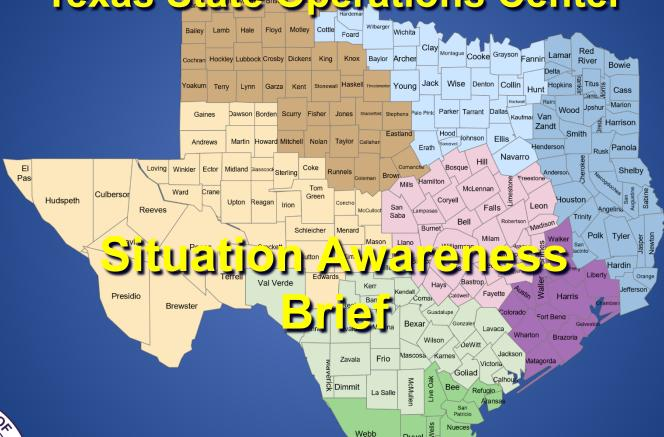
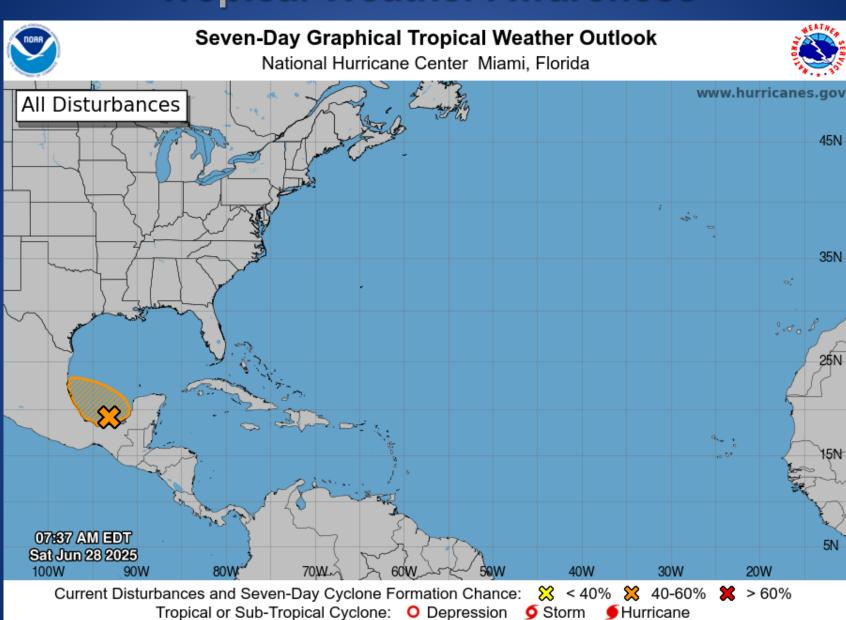
# Teal of More Hutchisson Roberts Hemphill Emerge of William agement Texas Silante Bris Digerations Center





Saturday, June 23 in 2025
As of 0900 CD a eron

### **Tropical Weather Awareness**



Post-Tropical Cyclone or Remnants

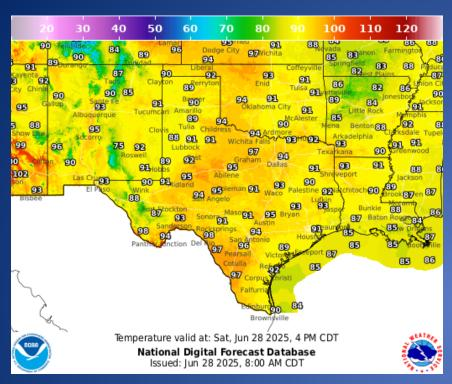
# Incidents Reported to the State Operations Center (last 24 hours)

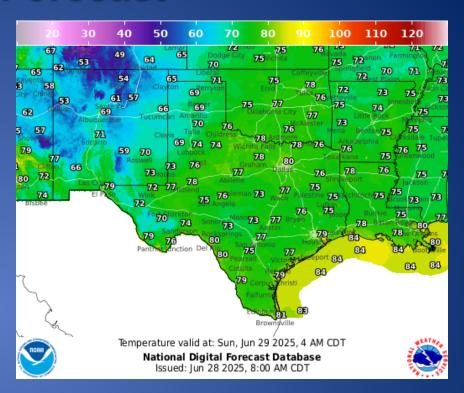
DATE	SUBJECT	LOCATION
06/27/25	Initial Report of a Water Outage	Freestone County
06/27/25	Update Report #3 of a Boil Water Notice	Mitchell County
06/27/25	I FINAL RANORI OI STORM LIAMANA	Freestone, Hill, and McLennan Counties

# Informational Products Distributed by the State Operations Center

DATE	SUBJECT	
06/27/25	NWS Lake Charles, LA: 18Z Upper Air Observation	
06/27/25	NWS Brownsville: Tropical Weather Outlook	
06/27/25	NWS Norman, OK: NWS Norman Summer 2025 Seasonal Outlook	
06/28/25	Daily NWS Threat Brief for FEMA Region 6	

### Weather Forecast

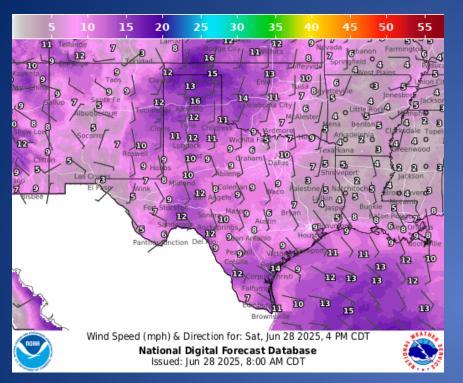


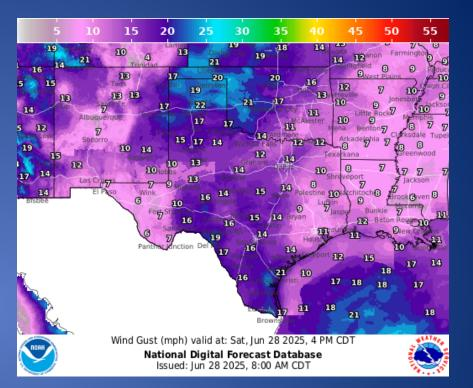


**Highs** 

Lows

#### Weather Forecast

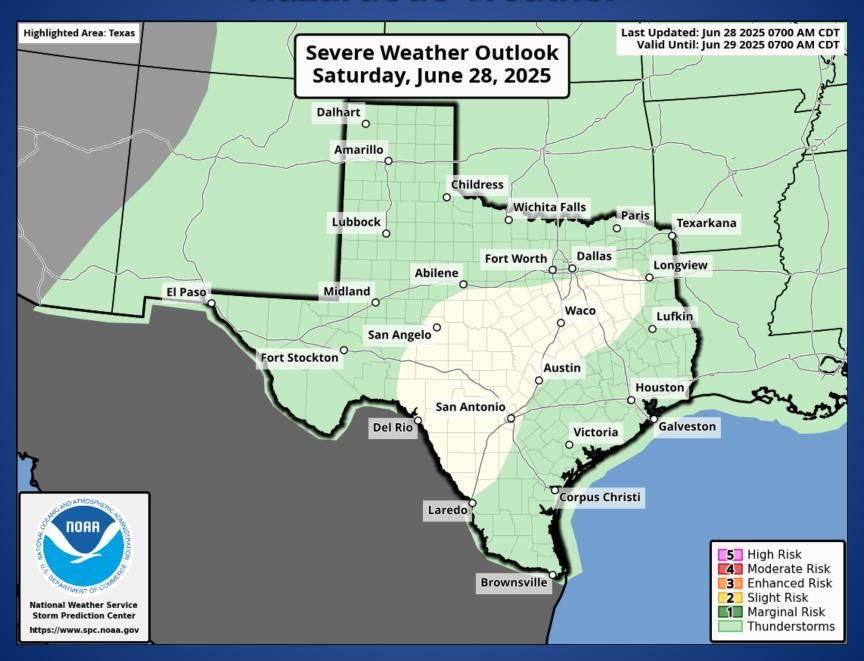




Wind Speeds

Gusts

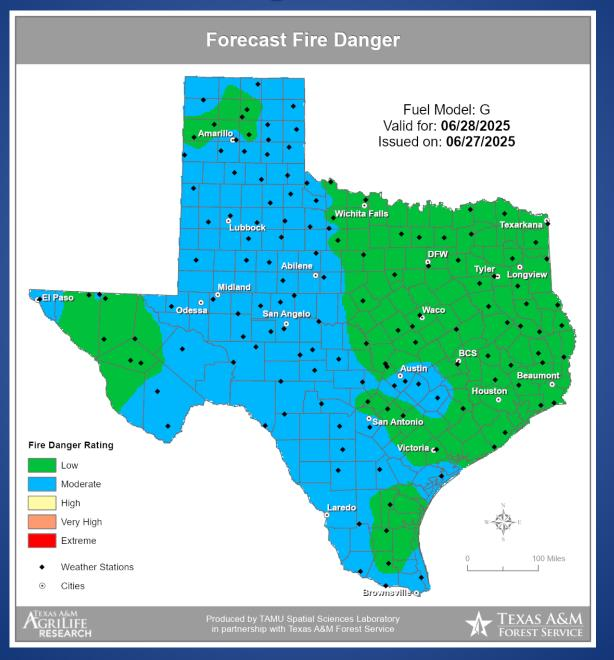
### **Hazardous Weather**



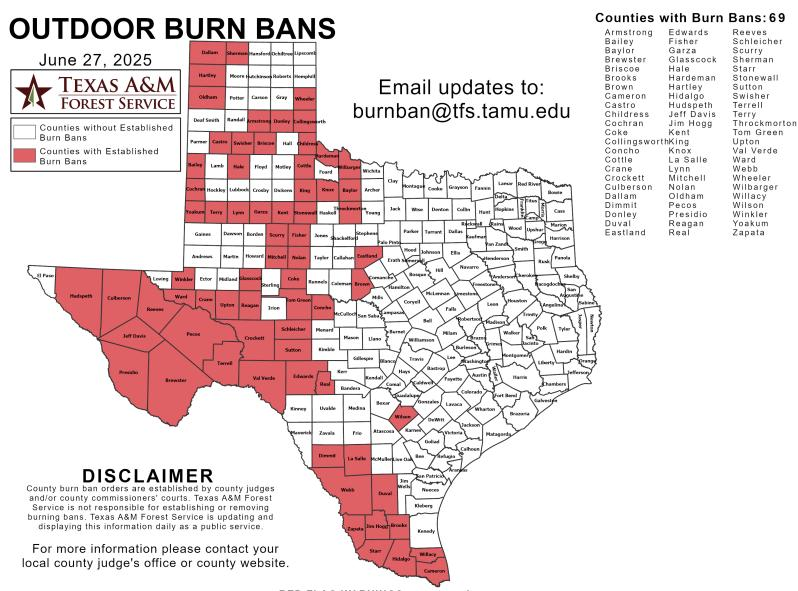
# Weather Advisory/Statement/Watch/Warning Issued

DATE	WARNING TYPE	LOCATION
06/27/25	Flood Warning	Anderson, Angelina, Cherokee, Gregg, Harrison, Houston, Polk, San Jacinto, Smith, Trinity, Upshur, and Walker Counties
06/27/25	Special Weather Statement	Angelina, Archer, Baylor, Clay, Grimes, Harris, Haskell, Hudspeth, Jeff Davis, Jefferson, King, Knox, Montgomery, Nacogdoches, Orange, Reeves, Sabine, San Augustine, Shelby, Waller, Wichita, Wilbarger Counties
06/27/25	Flash Flood Warning	Jeff Davis and Reeves Counties
06/27/25	Severe Thunderstorm Warning	Archer County
06/27/25	Flood Advisory	Archer, Baylor, Clay, Hansford, Harris, Hutchinson, Knox, Moore, Sherman, and Wichita County
06/27/25	Flood Watch	Brewster, Culberson, Jeff Davis, Presidio, and Reeves Counties

### **Fire Danger Forecast**

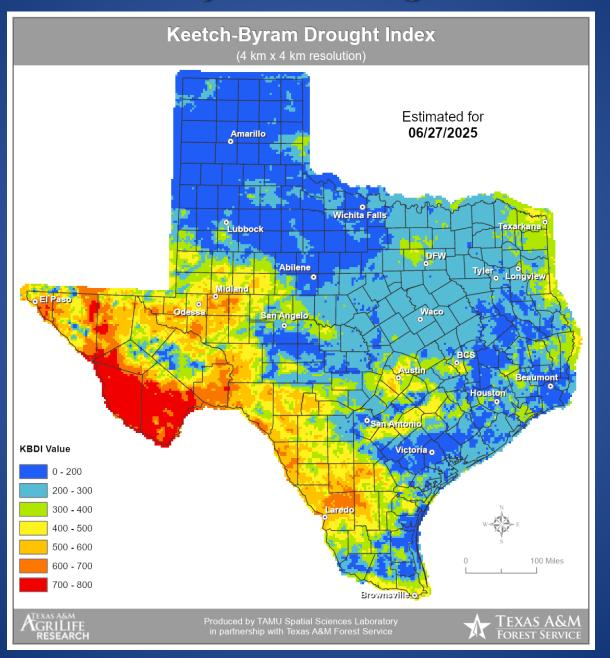


#### **Burn Ban**



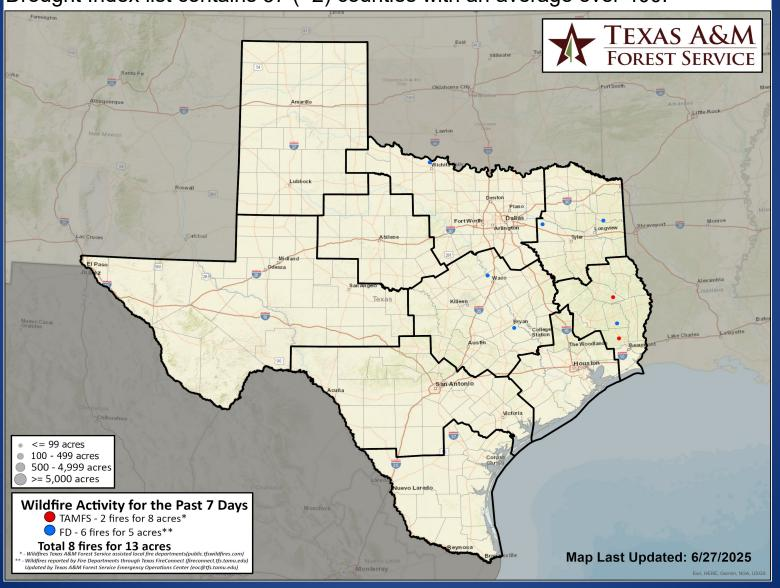
RED FLAG WARNINGS: www.weather.gov Additional map formats available at https://tfsweb.tamu.edu/Burnbans/

### **Keetch-Byram Drought Index**



### Fire Activity (\*Last 24 Hours)

Report of 346 (No Change) fires and 85,060 (No Change) acres have been burned this year. There are 69 (-1) counties with burn bans. The Keetch–Byram Drought Index list contains 37 (+2) counties with an average over 400.



## **Training**

DATES		TITLE	COURSE	LOCATION
06/27/25	06/29/25	Community Emergency Response Team Basic Training	G-317	Austin
06/27/25	06/29/25	Community Emergency Response Team Basic Training (Texas Park and Wildlife ACP)	d G-317 Austin	

# **Statewide Significant Events**

DATES		LOCATION	EVENT
06/25/25	07/03/25	Dallas	USA Girl's Volleyball Junior National Championship
06/28/25	06/28/25	Houston	Pride Houston 365 (Parade and Festival)
06/28/25	06/28/25	Houston	2025 Houston Astros Game 45